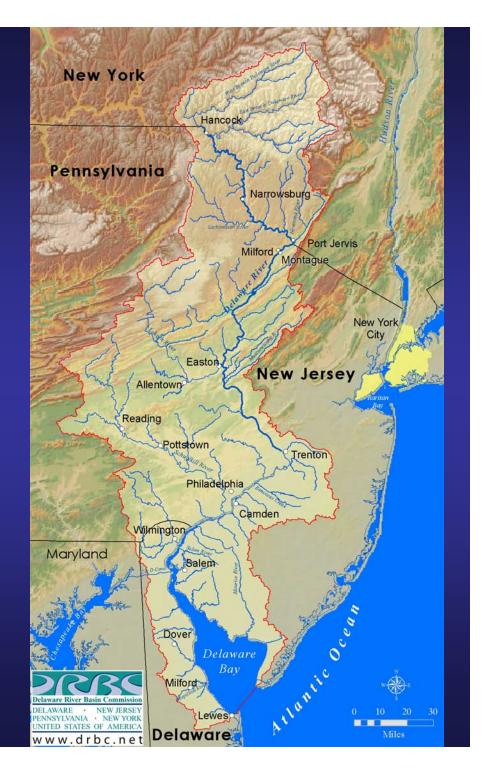
# Delaware River Basin Flood Mitigation Task Force: Progress to Date

- Governor's Charge
- Task Force Composition
- Report Development Timeline
- Report Architecture/Overview
- Flood Analysis Model
- Implementation Considerations
- Next Steps



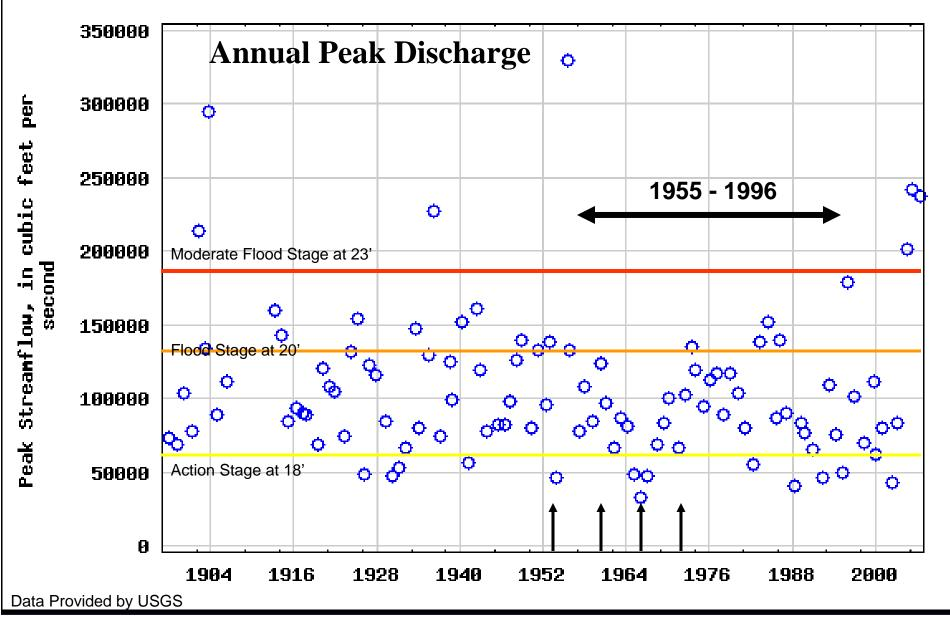


## Governor's Charge

- Form an Interstate Flood Mitigation Task Force
- Develop a Preliminary Action Plan (12/30/06)
- Develop a Flood Analysis Model
- ➤ Implement Short-Term Actions early 2007



#### USGS 01463500 DELAWARE RIVER AT TRENTON NJ



### Report Development Critical Path

- 9/21/06: Governor's Letter received
- 10/25/06: Organization/Steering Meeting
- 11/14/06\*: Technical Meeting #1
- 12/05/06\*: Technical Meeting #2
- Preliminary Action Plan, Draft 1
- 12/15/06: Preliminary Action Plan, Draft 2 Presented
- 12/20/06: Full Task Force Meeting Draft 2 Finalized
- January 2007: Final Public Review Draft
- Jan.-Mar. 2007: Public Comment Process
- \* Roll-up of Multiple Focus Area Committee Meetings and Conference Calls

### Report Architecture

- Guiding Principles
- 6 Priority Management Areas
- 44 Draft Recommendations
- Implementation Considerations

## Interstate Task Force Composition

(31 members)

Federal: USACE, NOAA/NWS, FEMA, USGS, USDA/NRCS

State Agencies: DNREC, NJDEP, PADEP, NYSDEC, NYCDEP, NJOEM, PEMA, NYSEMO, PA DCED

Elected Officials: Congress (Delaware River Basin Task Force Members), State Legislature (PA and NJ), County and Municipal (Delaware Co, NY and Yardley, PA)

Regional Agencies: NJ Water Supply Authority, Lehigh Valley Planning Commission, Delaware River Joint Toll Bridge Commission

Local Emergency Management: Sullivan Co. NY, Lambertville, NJ

Citizen/Academic Interests: Riverkeeper, Temple University

## Guiding Principles

- Preserve and Restore Floodplains Where Possible
- Be Prepared for Floods
- Help People Protect Themselves from Flood Hazards
- Prevent Adverse Impacts and Unwise Uses in the Floodplain
- Prevent Adverse Impacts from Development and Redevelopment
- Acknowledge the Values of Structural Flood Control Measures

### Priority Management Areas

- Reservoir Operations: Rick Fromuth (DRBC)
- <u>Structural and Non-Structural Measures:</u> David Dech (Warren Co., NJ) and Scott Steigerwald (PADEP)
- <u>Stormwater Management:</u> Amy Shallcross (NJ Water Supply Authority)
- Floodplain Mapping: Joe Ruggeri (NJDEP)
- Floodplain Regulations: Vince Mazzei (NJDEP)
- Flood Warning: Peter Gabrielsen (NOAA/NWS) and Laura Tessieri (DRBC)



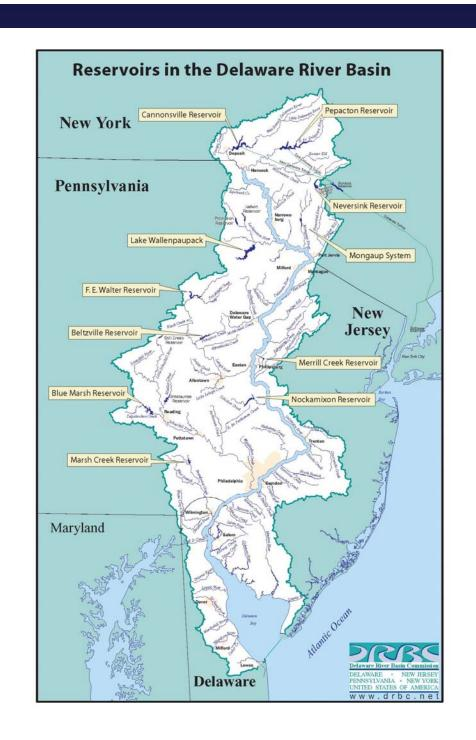


Photograph provided by U.S. Army Corps of Engineers

## Reservoir Operations

#### R-1: Develop a Flood Analysis Modeling Tool

- Show combined effects of reservoir operations
- Use as a basis for support of operating plans
- Experimental and educational tool
- Include pre-storm hydrologic conditions
- Allow for changes in operations prior to and during flood events



#### Percent of Drainage Area Impounded by Reservoirs

<b>Station</b>	Drainage Area	% Impounded (NYC)	% Impounded (All)	
Callicoon	1820	45	45	
Montague	3480	26	42	
Belvidere	4535	20	32	
Riegelsville	6328	15	29	
Trenton	6780	14	28	

Unregulated area increases as distance from dam increases.



## **R-3:** Evaluate Discharge Mitigation Programs for Reservoirs

- Analysis to include seasonal and snowpack based voids (In effect: Temporary Spill Mitigation Program)
- Potential release and diversion capabilities, as well as flood stages immediately downstream of dams, should be further evaluated. The maximum rate at which reservoirs can be lowered without adverse impacts on water supply or downstream flooding must be determined.

#### **Issues:**

The capacity of a reservoir's outlet valves and piping (release works) is a critical limiting factor in the ability to lower reservoir levels and maintain voids.

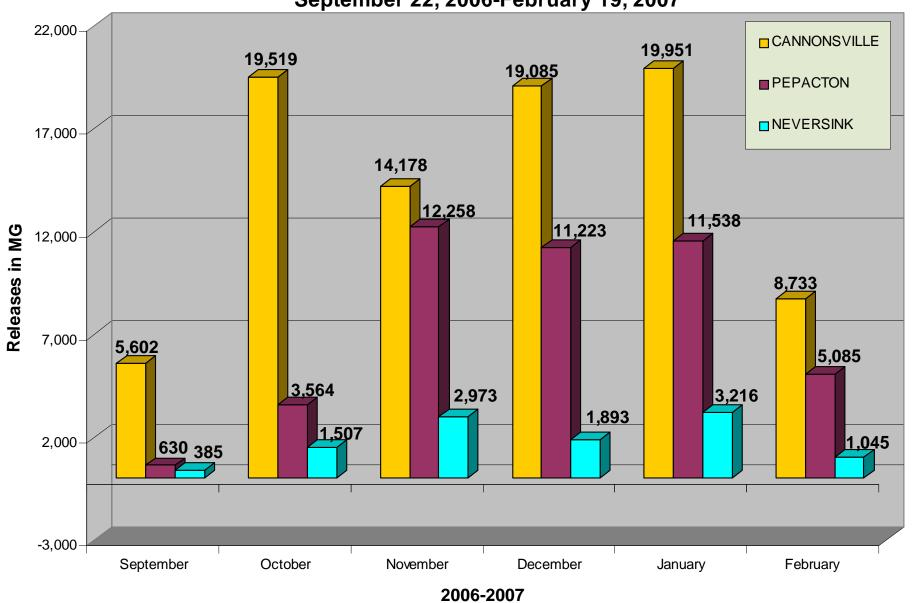
## Current Release Rates under the Temporary Spill Mitigation Program

Release	Release Rates (cfs)							
Level	Spring/Fall			Winter				
	Cannonsville	Pepacton	Neversink	Cannonsville	Pepacton	Neversink		
L1	1000	700	190	1000	700	190		
L2	275	200	85	250	185	85		
L3	140	100	75	110	85	65		

Spring/Fall: May 1 – May 31 and Sept 15 – Sept 30

Winter: October 1 – April 30

Temporary Spill Mitigation Program September 22, 2006-February 19, 2007



#### NYC DEP Temporary Spill Mitigation Program Releases: September 22, 2006 through February 19, 2007

In Millions of Gallons

CANNONSVILLE 87,068

**PEPACTON** *44,298* 

NEVERSINK 11,019

**Grand Total:** 

142,385 MG

**142 BG** 

Total Useable Storage in 3 Reservoirs = 271 BG 53% of Usable Storage has been released to date.

All Data is Provisional

Source: NYC DEP Daily Reservoir Reports

#### Structural and Non-Structural Measures

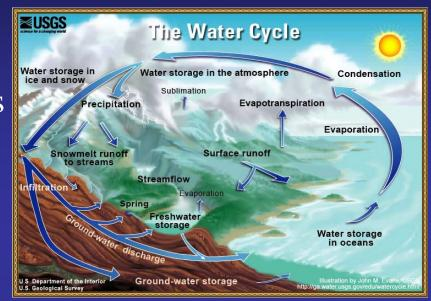
- Prioritize and Provide Greater
  Funding for Acquisitions,
  Elevations and Flood-proofing
  of Structures in the Floodplain
- Maintain Existing Flood Control Structures; Support State Dam Safety Programs
- Support a Comprehensive
   Basin-wide Flood Mitigation
   Study by the U.S. Army Corps
   of Engineers.



New Hope, PA; Photo provided by John Miller

#### Stormwater Management

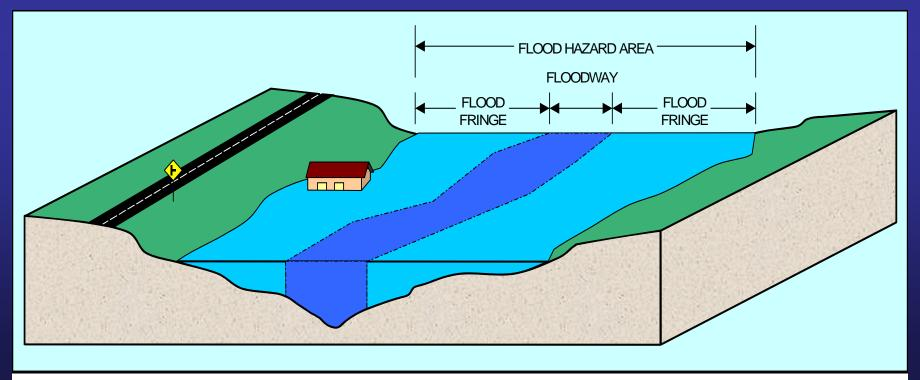
- Implement Watershed-based Stormwater Management Plans
- Provide for Long-term
   Maintenance of Existing
   Stormwater Infrastructure



- Encourage Non-structural Stormwater Management
- Evaluate, Expand Incentives and Encourage Enforcement of Existing Stormwater Regulations
- Develop Stream Restoration and Debris Removal Guidelines

#### Floodplain Mapping & Floodplain Regulations

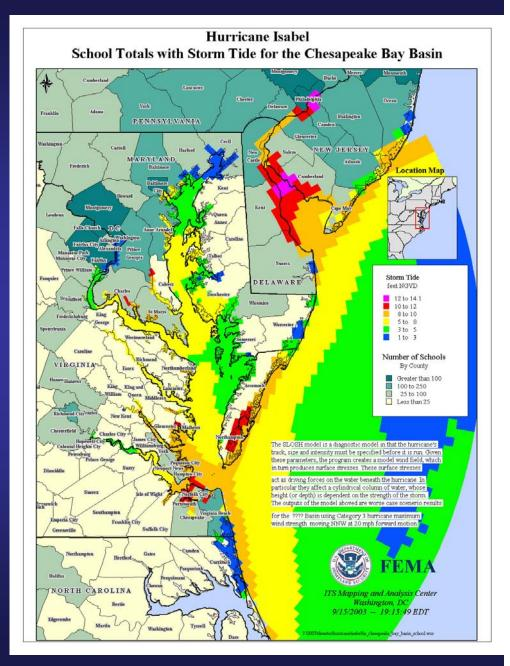
- Coordinate Flood Study and Map Updates; Incorporate Development and Residual Risk Zones
- Catalog, Evaluate and Update Existing State and Local Floodplain Regulations



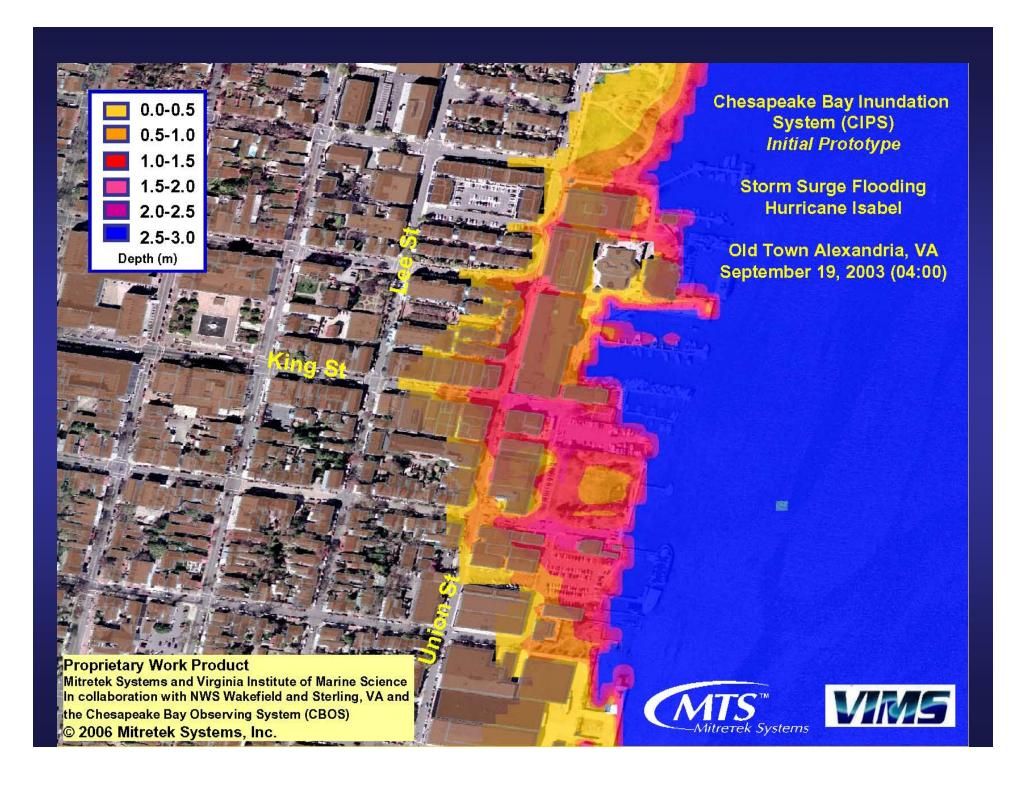
#### **Modeled Storm Surge from Category 3 Hurricane**

#### Flood Warning

- Evaluate Gage Network and Forecast Points
- Extend Rating Tables; Flood Harden Gages
- Flash Flood Forecasting
- Flood Inundation Maps
- Dam Emergency Action Plans
- Education/Outreach
- Coastal Flooding Impacts



Map provided by FEMA Mapping and Analysis Center



## Implementation Considerations

- Roles and Responsibilities of Agencies
- Implementation time frame; identification of short term actions
- Resource Identification: Staffing levels/Funding
- Interstate Coordination
- Local Support

### Next Steps

- Public Meetings: Comments and Response
- February 28th DRBC Commission Meeting
- Transmit Final Report to Governors
- Early Action Items
- Tracking Implementation Progress