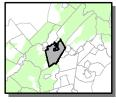


## **Roxbury Township**







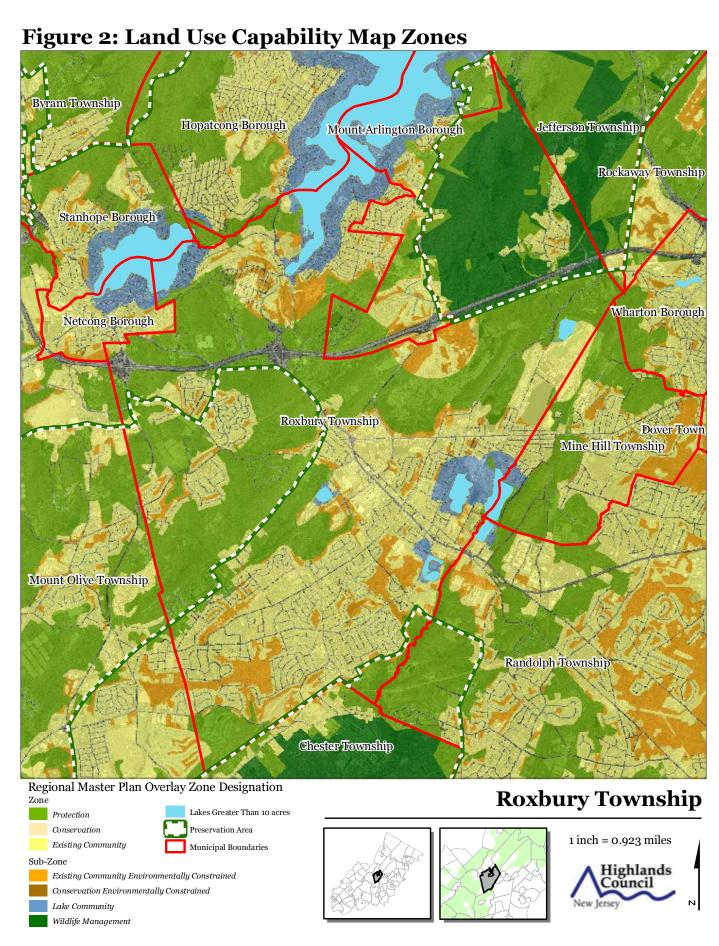
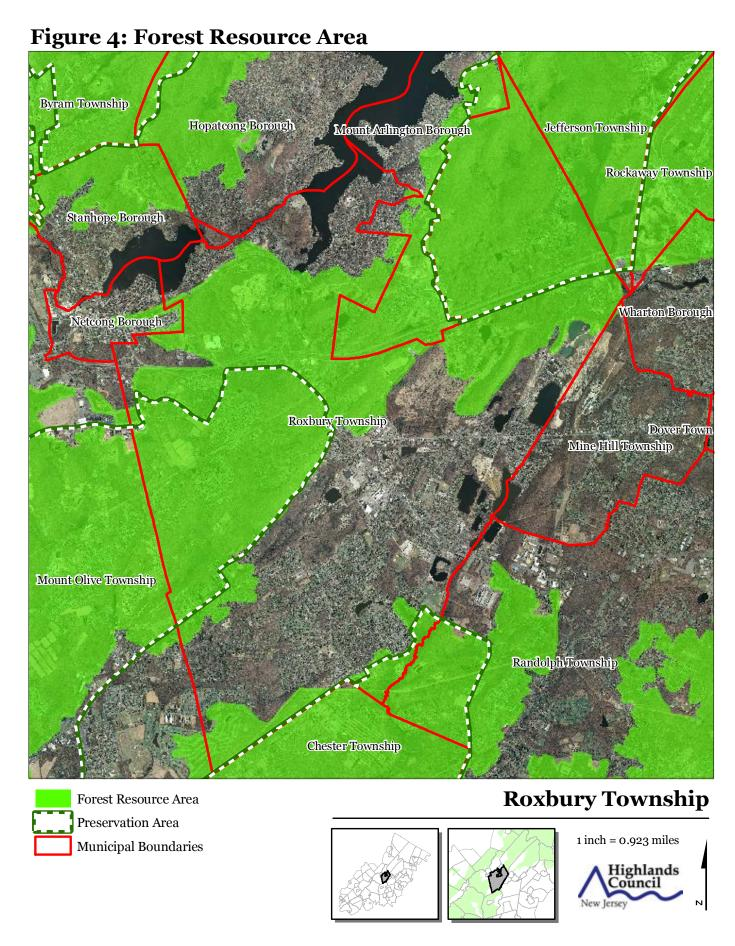


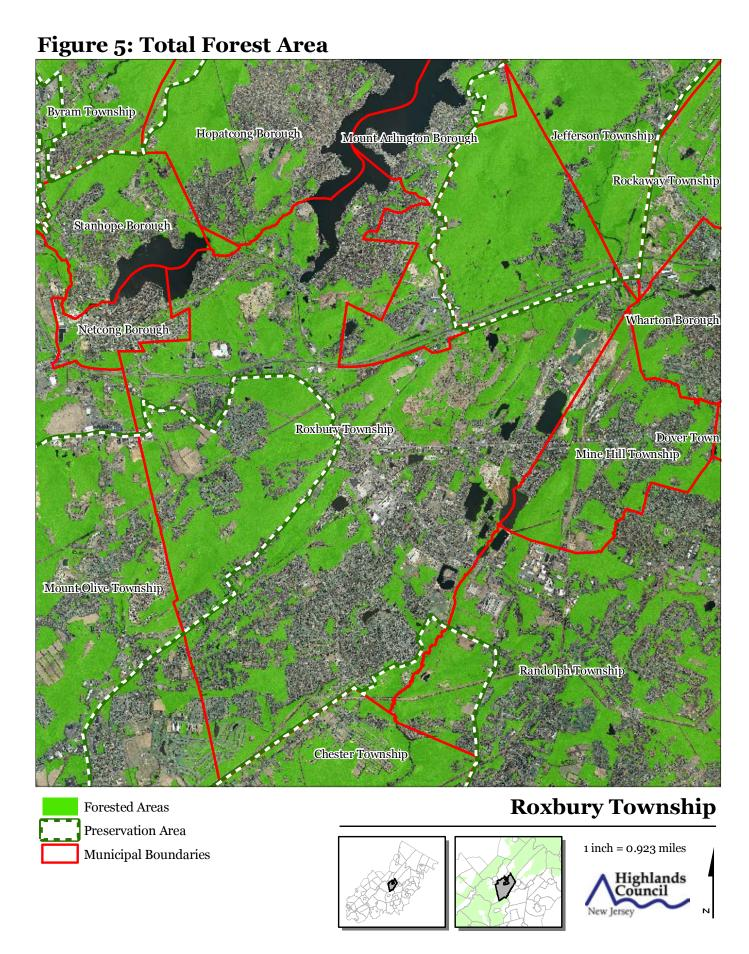
Figure 3: HUC 14 Boundaries Byram Township Hopatcong Borough Jefferson Township Mount Arlington Borough Stanhope Borough Netcong Borough Roxbury Township Mine Hill Township Mount Olive Township Randolph Township Chester Township **HUC 14 Subwatersheds Stream Centerlines** 

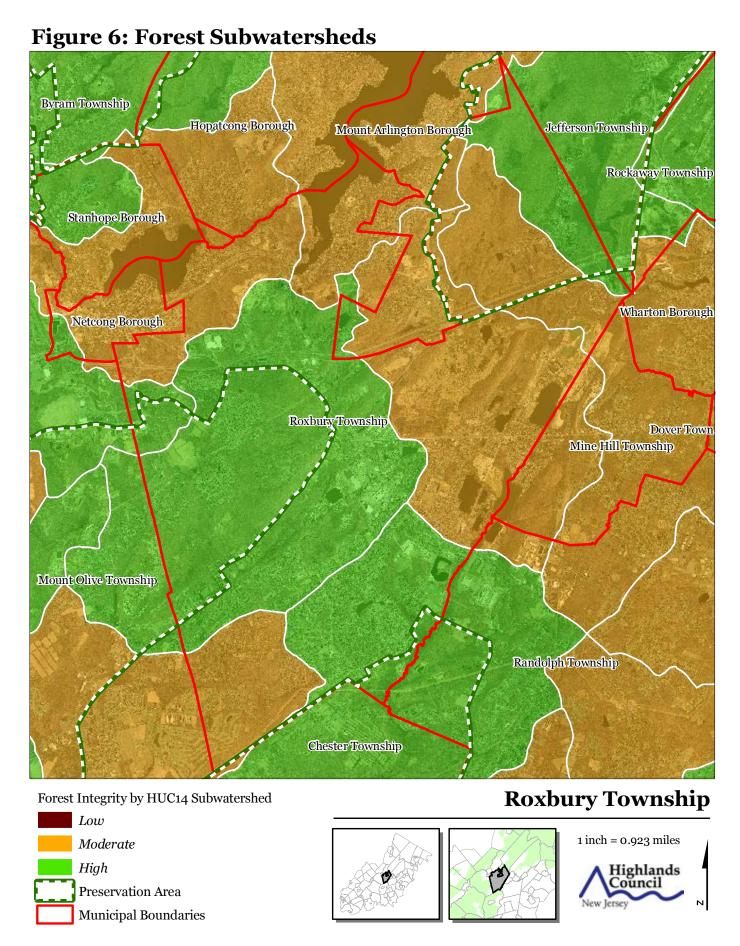
Preservation Area

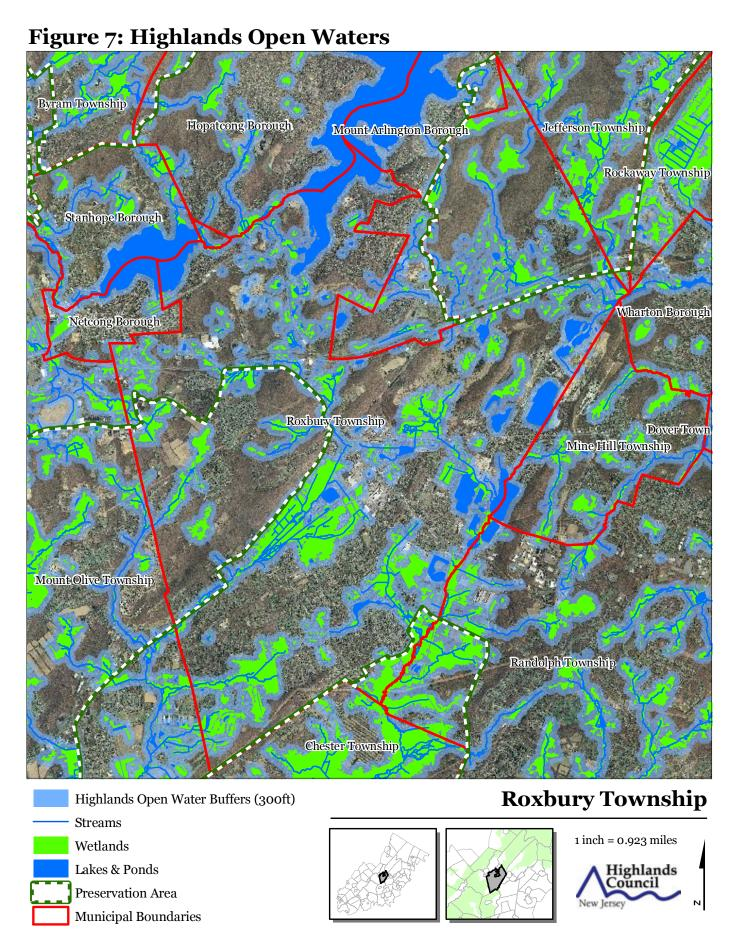
**Municipal Boundaries** 

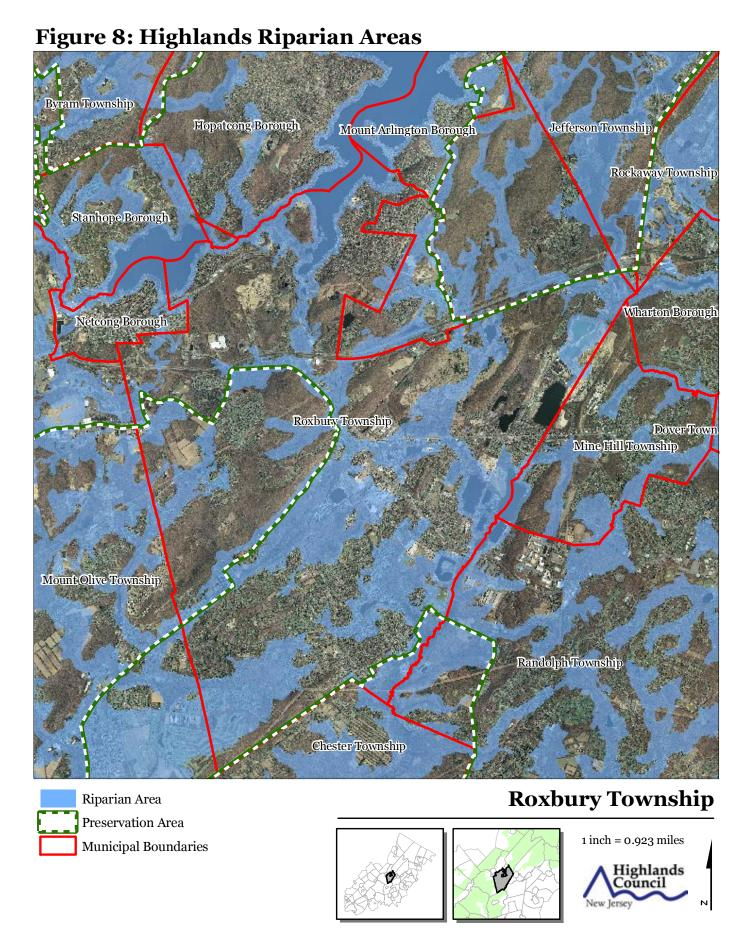
Rockaway Township Wharton Borough Dover Town **Roxbury Township** 



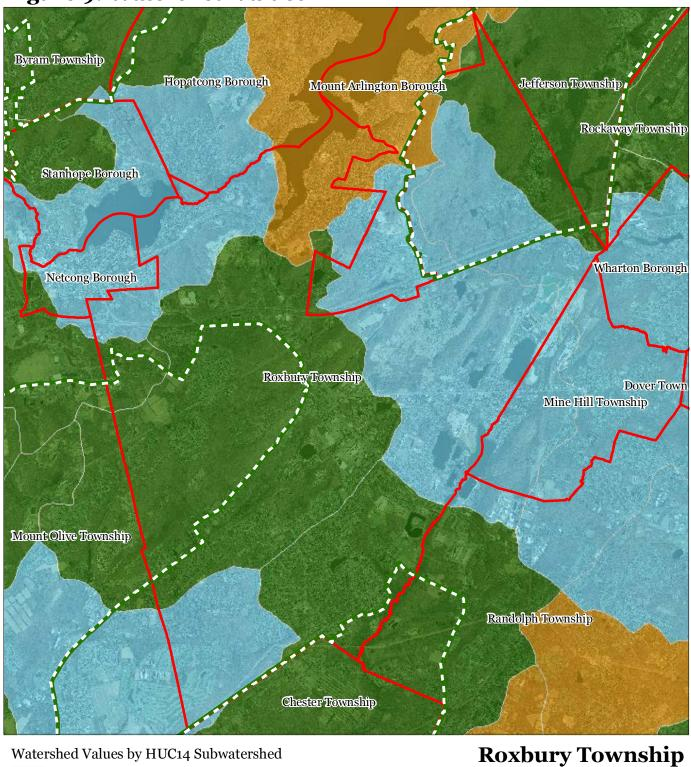












Watershed Values by HUC14 Subwatershed









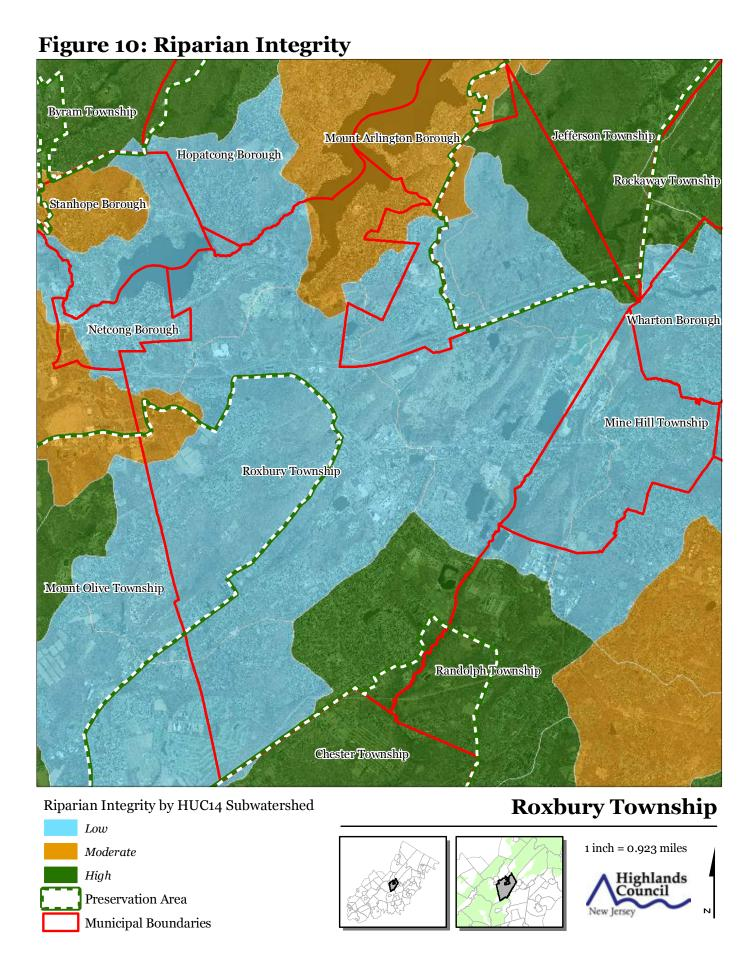
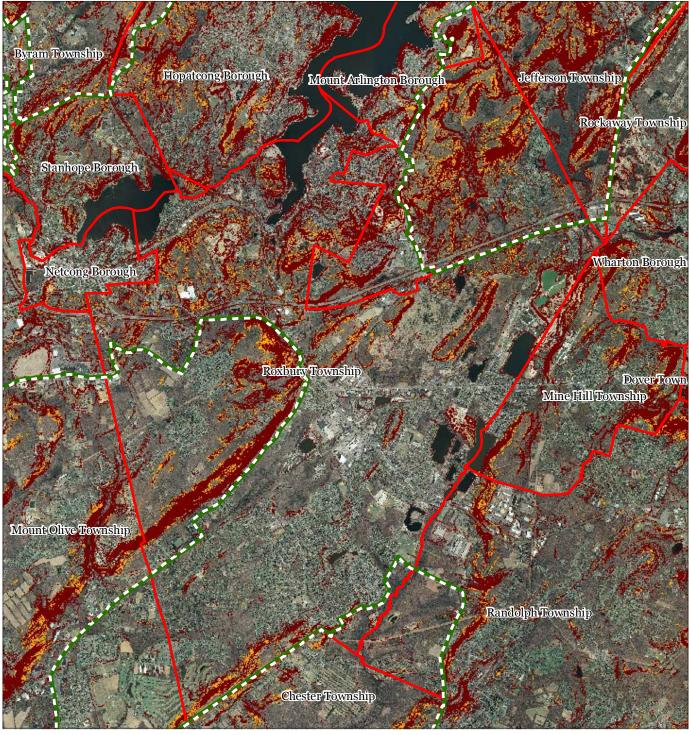
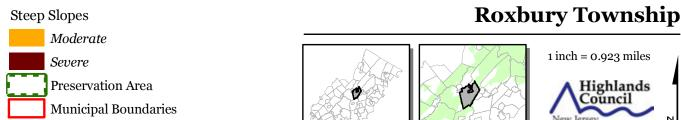


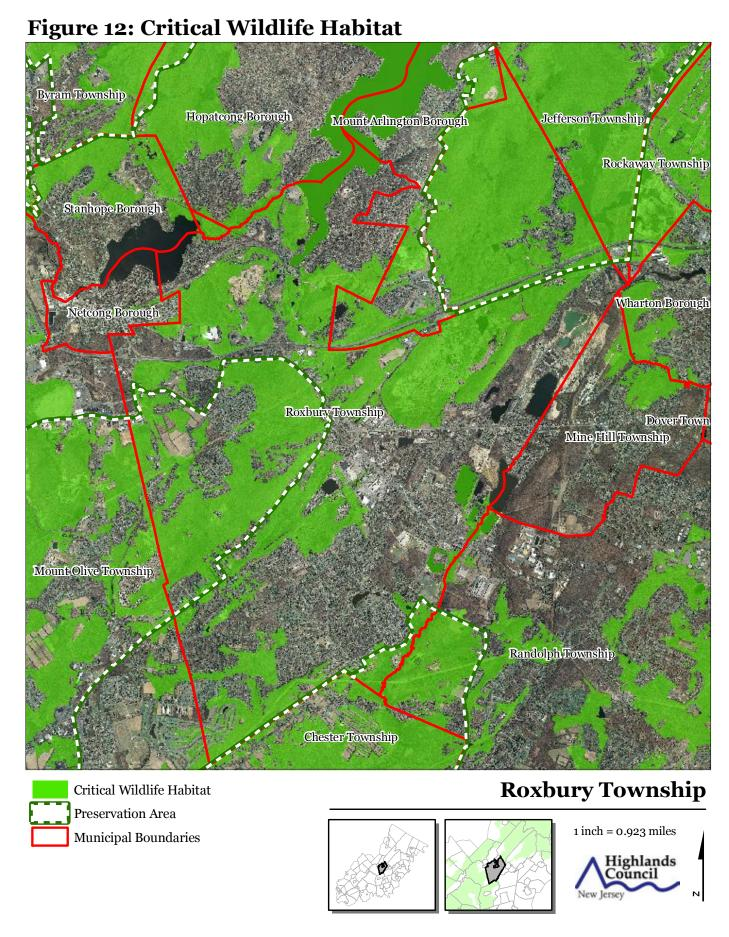
Figure 11: Steep Slope Protection Areas





Highlands Council

1 inch = 0.923 miles



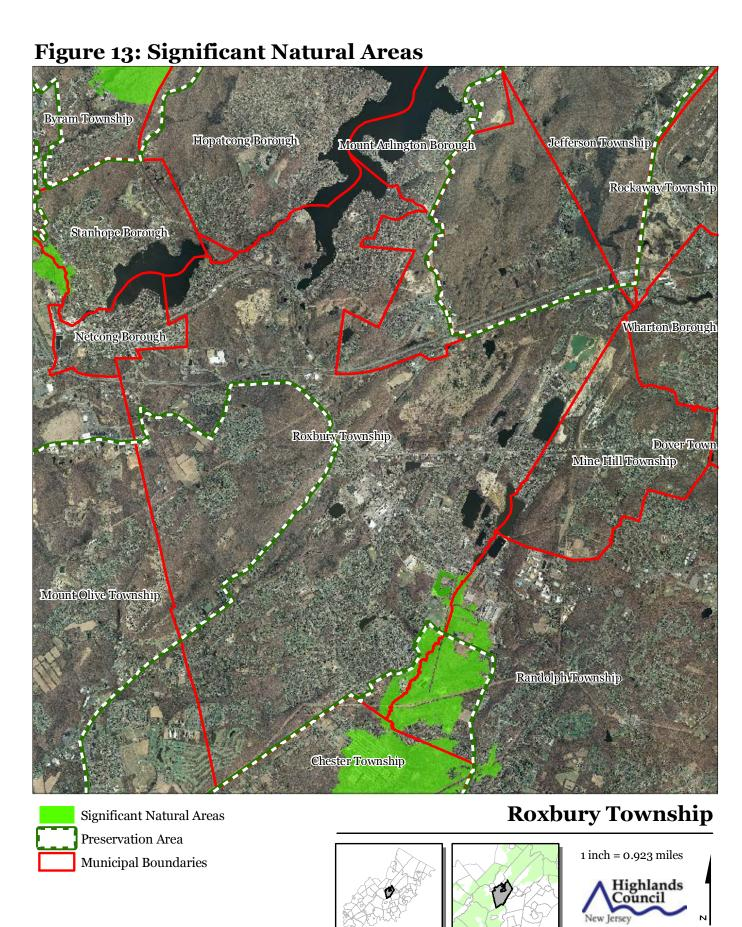
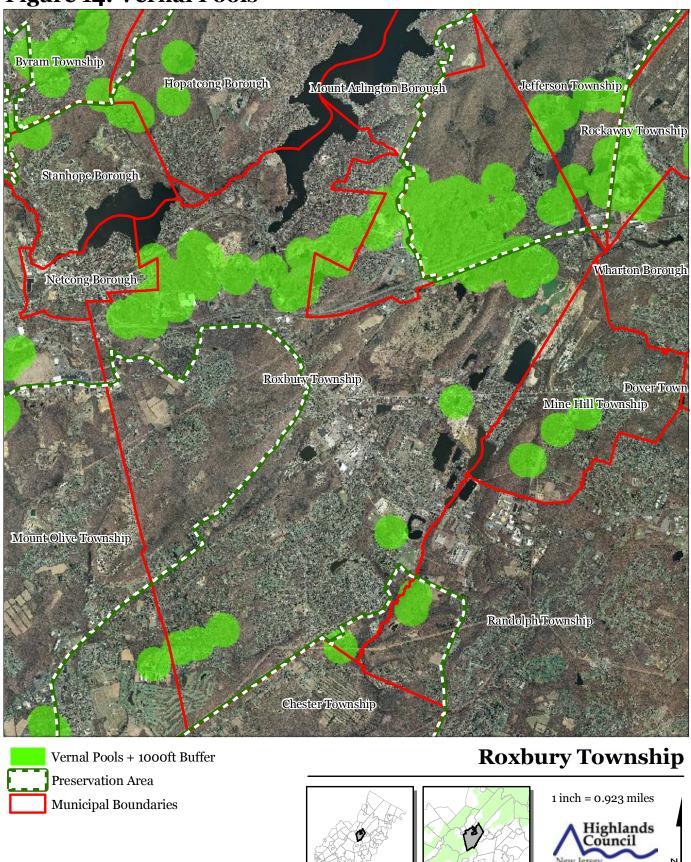
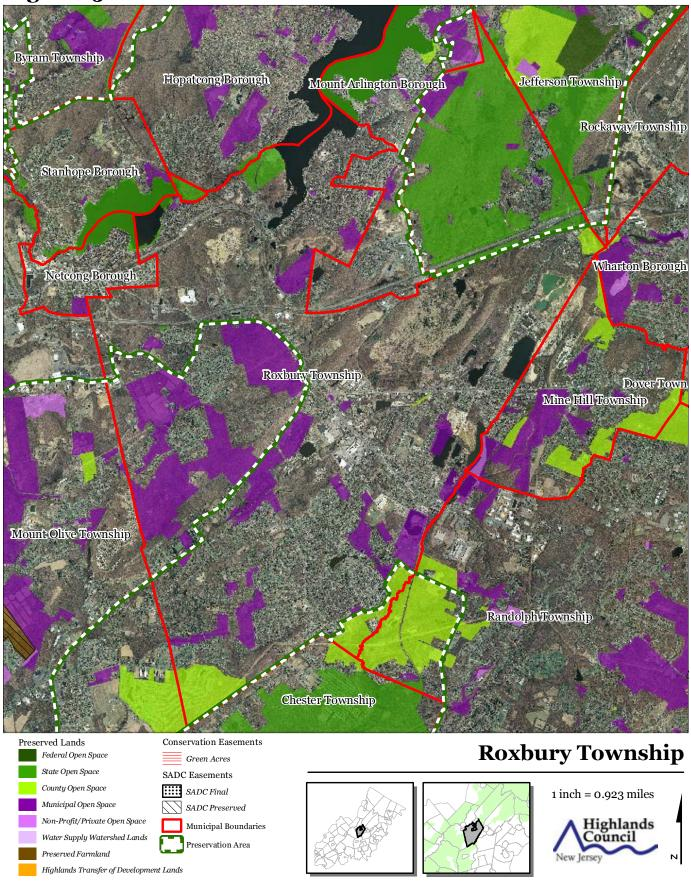


Figure 14: Vernal Pools







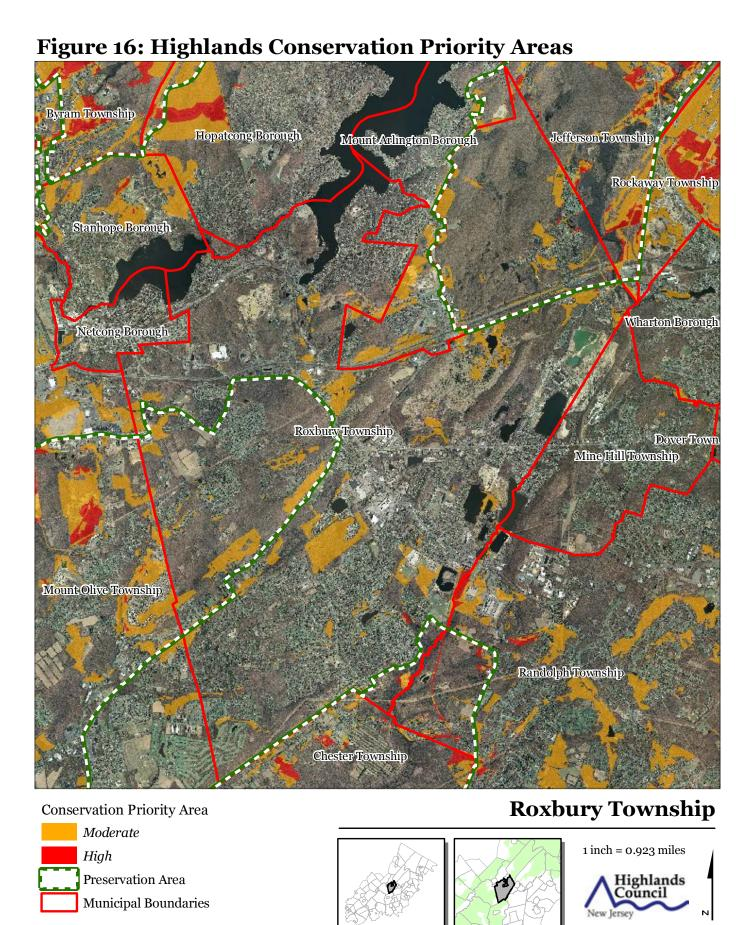
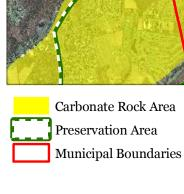


Figure 18: Carbonate Rock Area Byram Township Hopatcong Borough Mount Arlington Borough Jefferson Township Rockaway Township Stanhope Borough Wharton Borough Netcong Borough Roxbury Township Dover Town Mine Hill Township Mount Olive Township

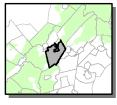


## **Roxbury Township**

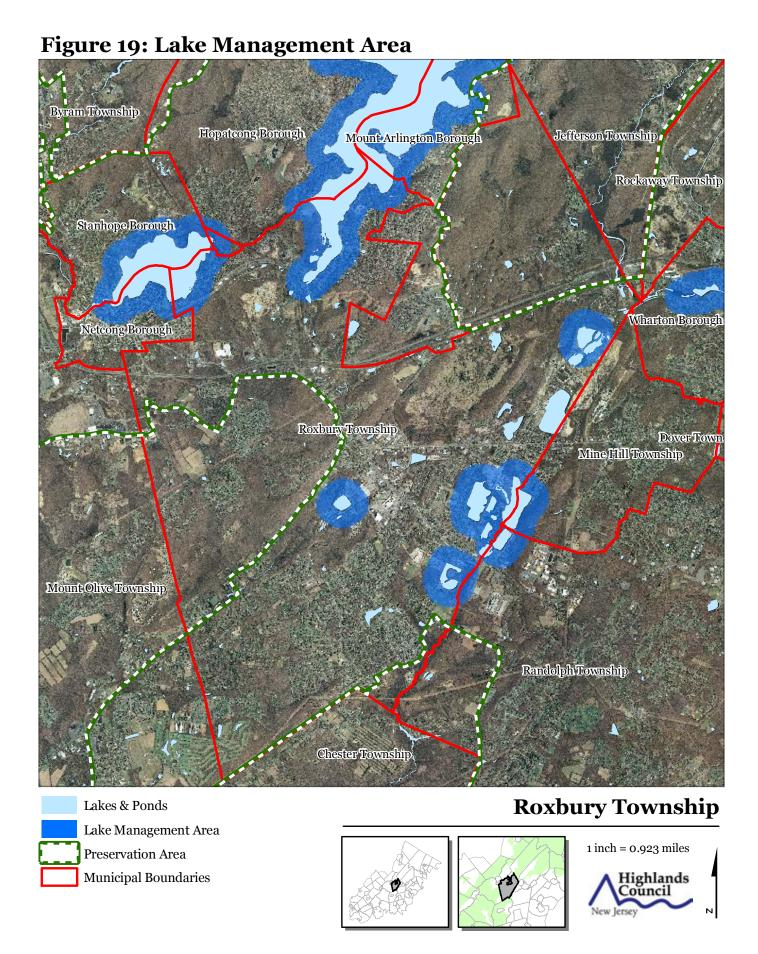
Randolph Township

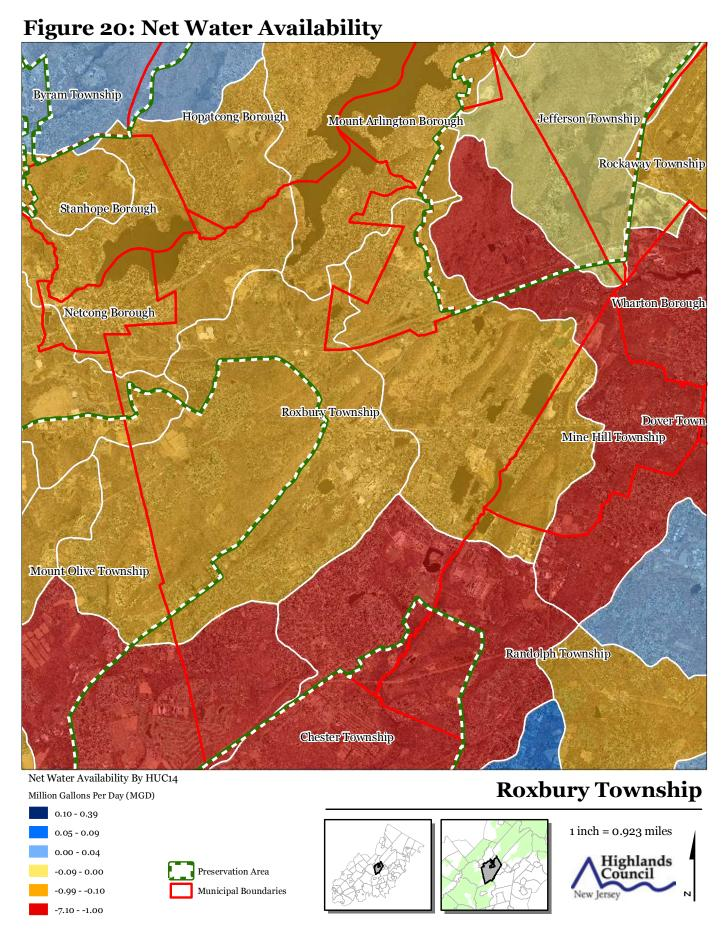


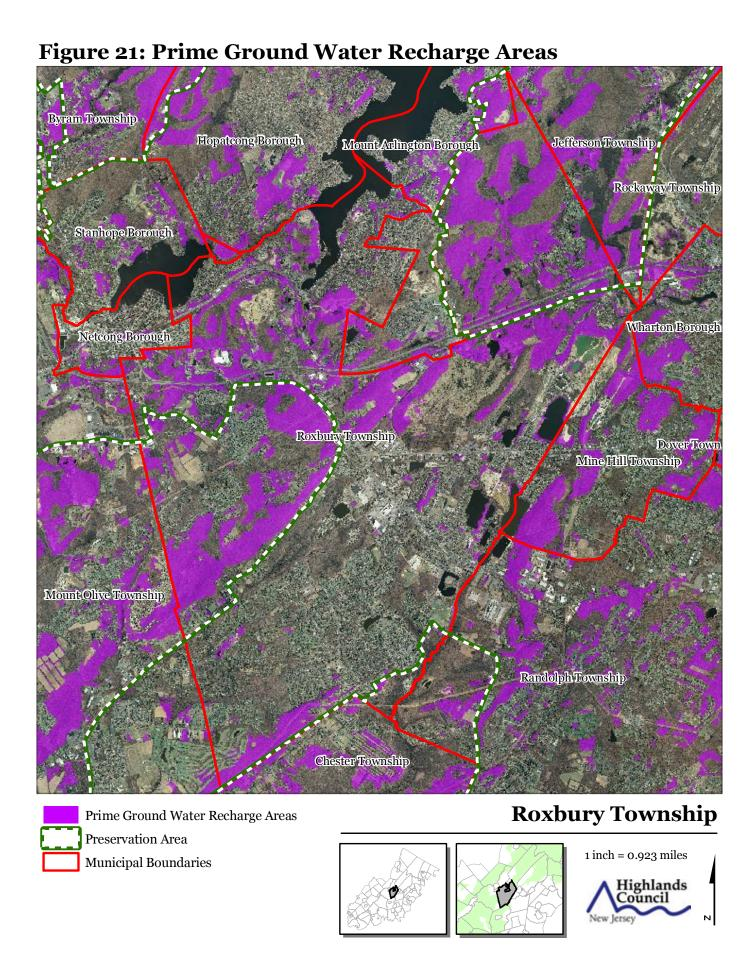
**Chester Township** 

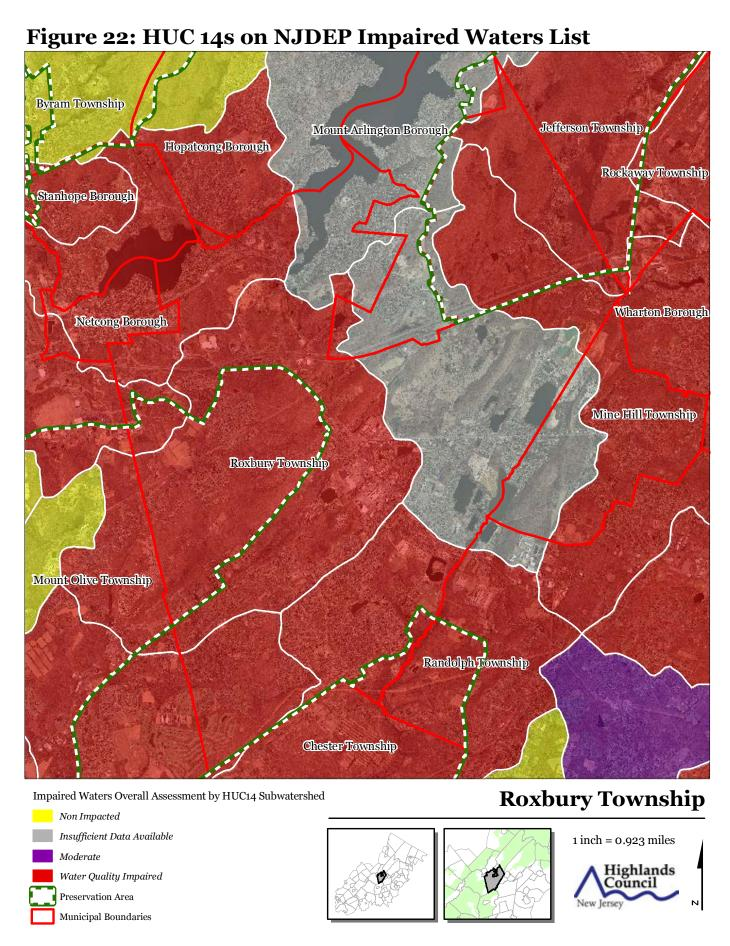


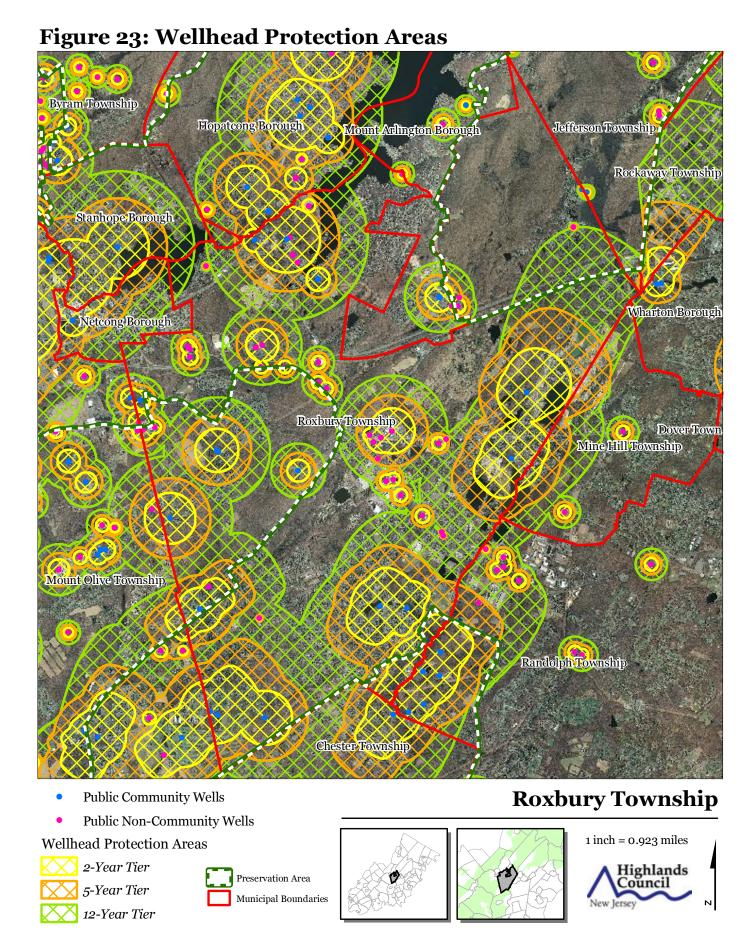












Byram Township Hopatcong Borough Mount Adington Borough Jefferson Township Rockaway Township Stanhope Borough Wharton Borough Netcong Borough Roxbury Township Dover Town Mine Hill Township Mount Olive Township Randolph Township Chester Township **Roxbury Township SADC Easements** SADC Final Preservation Area 1 inch = 0.923 miles Municipal Boundaries SADC Preserved Preserved Farmland Highlands Council **Agriculture Uses** 

Figure 26: Preserved Farms, SADC Easements, All Agricultural Uses

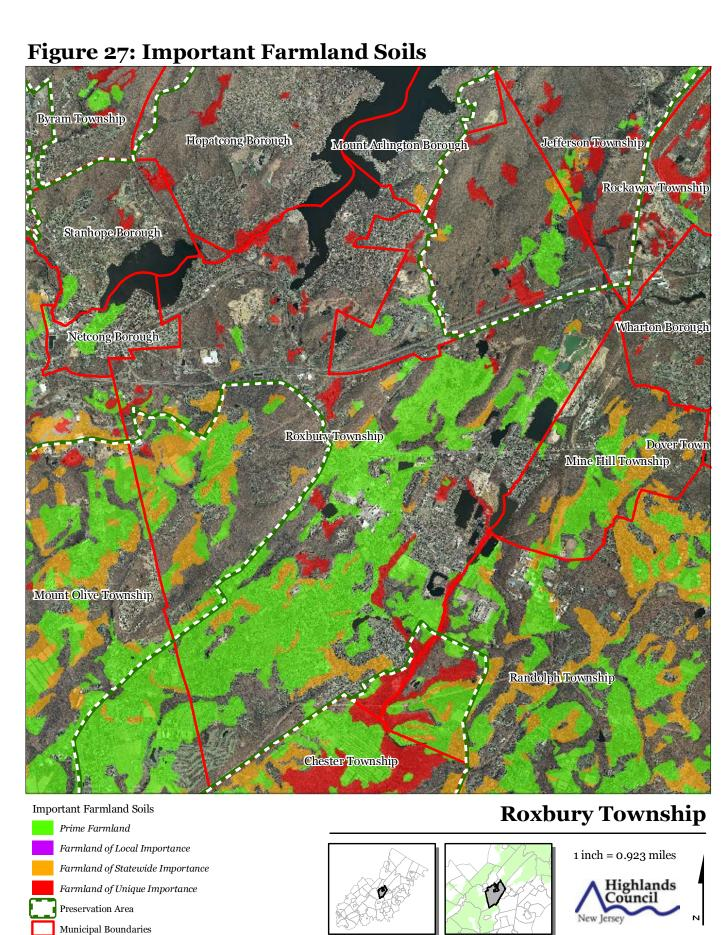
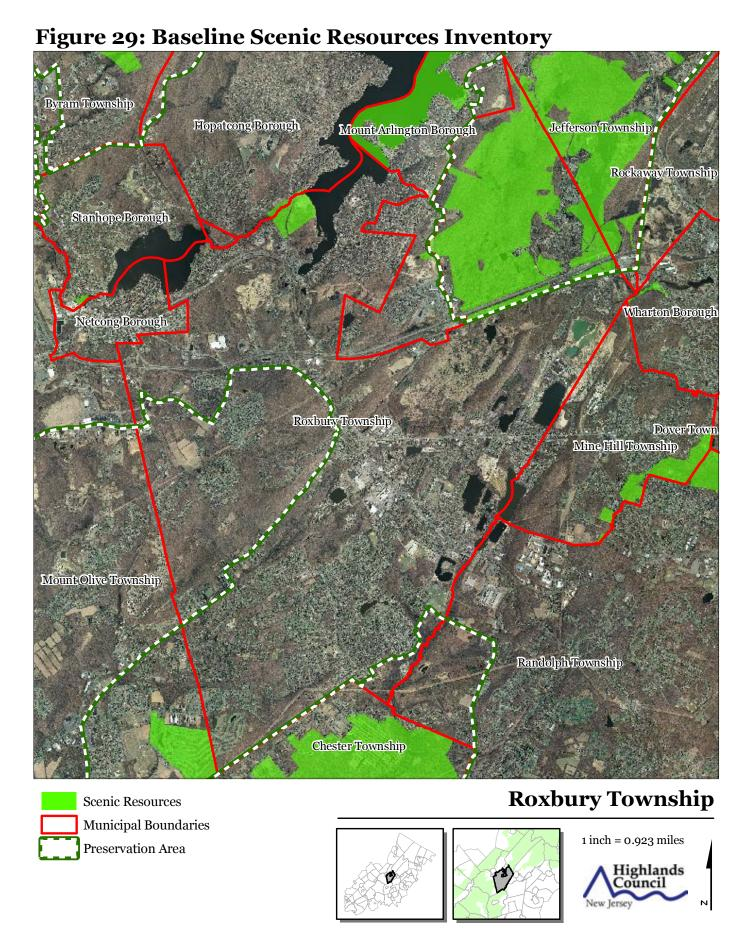
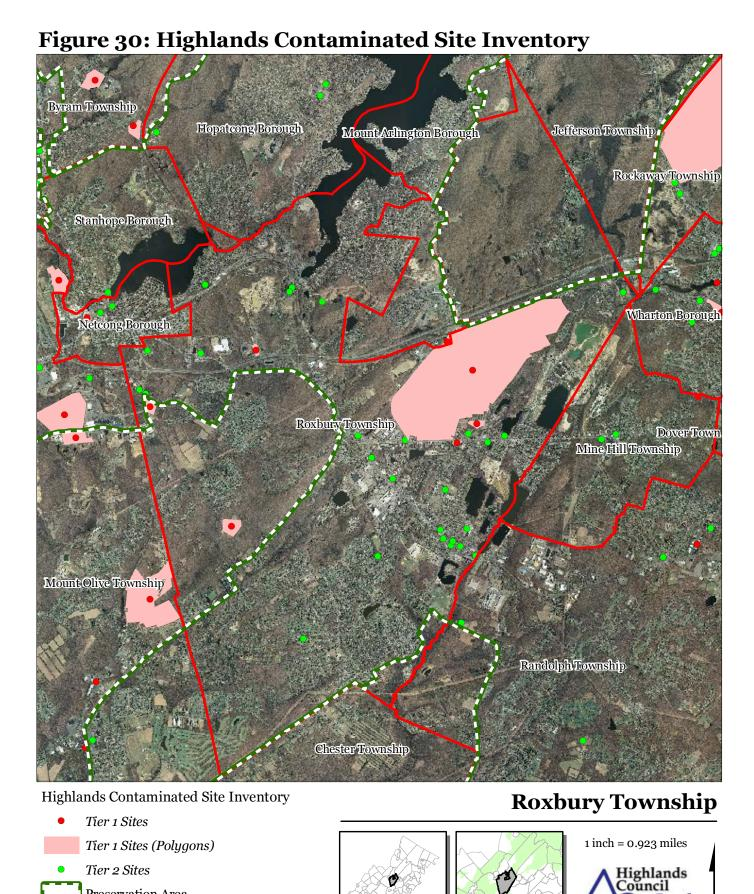


Figure 28: Historic, Cultural, and Archaeological Resources Inventory Byram Township Hopatcong Borough Jefferson Township Rockaway Township Stanhope Borough Wharton Borough Netcong Borough Roxbury Township Dover Town Mine Hill Township Mount Olive Township Randolph Township Chester Township **Roxbury Township** Preservation Area **Municipal Boundaries** 1 inch = 0.923 miles Archaeological Grids (1 sqmi) **NJ Historic Districts** Highlands Council **Historic Property Points Historic Property Polygons** 





Preservation Area Municipal Boundaries

