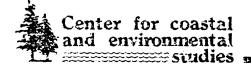


Compendium of New Jersey Pine Barrens Literature

Dr. Kenneth Buchholz Dr. Ralph E. Good

a state of the state of the state



Division of Pinelands Research

COMPENDIUM OF NEW JERSEY PINE BARRENS LITERATURE

Compiled By

Dr. Kenneth Buchholz


and

Dr. Ralph E. Good

Division of Pinelands Research, CCES

July 1982

Dr. Norbert P. Psuty, Director Center for Coastal and Environmental Studies Doolittle Hall - Busch Campus Rutgers, The State University New Brunswick, New Jersey 08903



•

COMPENDIUM OF NEW JERSEY PINE BARRENS LITERATURE

Compiled By

Dr. Kenneth Buchholz

and

Dr. Ralph E. Good

This compendium was prepared in the Division of Pinelands Research, Center for Coastal and Environmental Studies, with support from the Victoria Foundation and the Rutgers University Office of Community Affairs, and in cooperation with the New Jersey Pinelands Commission.

July 1982

81-5720 Victoria Foundation, Inc. Pinelands Scientific Research Program (Good)

PREFACE

The New Jersey Pine Barrens is the single largest tract of relatively undeveloped land in the northeast urban corridor. Covering more than 1 million acres in southern New Jersey's Outer Coastal Plain, the Pine Barrens represents one of the most extensive land resources of the region. The close proximity of the Pine Barrens to adjacent urban centers, especially the greater New York City and Philadelphia urban areas, has placed severe developmental pressures upon this land resource.

Biologically, the Pine Barrens is a mosaic of various upland and wetland communities supporting more than 500 species of animals and 800 species and varieties of plants. Some species are endemic to the Pine Barrens while other species attain either their northernmost or southernmost distribution in the Pine Barrens. This large, diverse assemblage of species makes the Pine Barrens one of the most unique biological systems in North America. Land use and concomitant problems associated with urbanization threaten the continued existence of this very valuable biological resource.

The Pine Barrens also represents an important water resource. Distinct from the glaciated region of northern New Jersey, the Pine Barrens has developed on unglaciated. unconsolidated marine guartzose sediments of Tertiary age. These (17 sands contain the largest unpolluted, freshwater aquifer trillion gallons) in the northeastern United States. The relationship between aquifer and biota is so intimate that even the slightest change in water quality or quantity may have severe impacts on the biological communities comprising the Pine Barrens. Yet the ever-increasing land and water resource demands of the adjacent urban centers jeopardize the continued existence and maintenance of this aquifer and the biota dependent on it.

Recognition of the importance of the Pine Barrens as a valuable and very limited natural resource, and the jeopardy with which its future is faced, has resulted in recent public efforts on the national, state and local levels to preserve the Pine Barrens. The National Parks and Recreation Act of 1978 created our Nation's first national reserve - The Pinelands National Reserve - within the New Jersey Pine Barrens. In compliance with the federal statute, the Pinelands Protection Act, enacted by the New Jersey State Legislature in June 1979, created the Pinelands Commission as the regional planning and management entity for the Pinelands National Reserve. The Comprehensive Management Plan developed by the Pinelands Commission recognizes that the Pine Barrens contains a multitude of unique natural, physical and cultural qualities, that these qualities are threatened by increasing residential, industrial and cultural developmental pressures, and that it is in the public interest to preserve all of these qualities. The Comprehensive Management Plan delineates the strategy to be employed for preservation of all Pine Barrens resources, including assessment of natural, cultural, commercial and industrial resources within the context of maximum public utilization.

Successful preservation of the Pine Barrens requires an active participation by a variety of interest groups including the scientific community. Rutgers University established a Division of Pinelands Research within its Center for Coastal and Environmental Studies with the encouragement of the New Jersey Pinelands Commission. One of the major functions of the Division of Pinelands Research will be to facilitate the flow of information between the scientific community and the Pinelands Commission, offering scientists an opportunity to significantly contribute to regional management of the Pinelands National Reserve by making their expertise available. The Pinelands Commission is very much cognizant that successful implementation of its management plan depends in large part on thoughtful application of scientific principles and knowledge. Some information is available from earlier studies but some of this will need re-analysis and/or elaboration for application to management objectives; other information is currently unavailable or incomplete and requires additional research.

One of the initial objectives of the Division of Pinelands Research was to provide a readily-accessable data base of New Jersey Pine Barrens literature as a tool to aid both the Pinelands Commission in its management policy-making decisions and the scientific community by providing a data base illustrating areas which identify where new or further research is warranted. This Compendium of New Jersey Pine Barrens Literature represents this data base.

ACKNOWLEDGEMENTS

Numerous individuals contributed to the production of this compendium. Robert Hastings, Leland Merrill Jr., Mark Morgan, Norbert Psuty and Beryl Robichaud reviewed and commented throughout the project, and Robert Zampella and Arvind Vyas aided in the literature search. Many others assisted in the literature search by providing information on many of the more obscure citations and their help is gratefully acknowledged. Norma Good contributed comments and suggestions during composition of the compendium and aided in editing the final manuscript. The Center for Computer and Information Services, Rutgers University, provided computer time and support facilities.

TABLE OF CONTENTS

	Page
Preface	
Acknowledgements	iv
Table of Contents	v
Introduction	1
Bibliographies:	3
General References	5
Botany	11
Geology and Soils	113
Hydrology and Water Chemistry	151
Meteorology	185
Zoology	189
Indices:	217
Author Index	219
Keyword Index	233
U.S.G.S. Topographic Map Index	309
Location Name - Map Number Cross Index	313

(

l;

v

INTRODUCTION

The Compendium of New Jersey Pine Barrens Literature was developed with two specific purposes in mind: (1) to provide an easy-access reference system as a tool for policy-makers as well as scientific researchers, and (2) to provide a means for identifying current research needs and thus directions for future scientific investigations.

----The Compendium is an annotated bibliography of literature on the New Jersey Pine Barrens. The primary source of information was an extensive literature search. using available bibliographies and reference citations from the literature. Many individuals contributed by providing information on more obscure literature. This information was compiled and edited using the DEC-20 computer network and support facilities of Rutgers University. Use of this computer system greatly facilitated compilation and continuous editing, and affords the capability for computer searches of the entire Compendium.

The Compendium contains information under six topic sections: 1) Botany, including agriculture, forestry, microflora and paleobotany; 2) Geology and Soils; 3) Hydrology, including surface water, ground water and water chemistry; 4) Meteorology, including microclimate; 5) Zoology, including soil microfauna and paleozoology; and 6) General References. The abundance of older and minor literature (e.g., notes on species occurrences, narrative magazine articles of general public interest, etc.) dictated limitations on the scope of the Compendium. The Compendium contains a complete bibliography of literature citations but is limited in annotations to more recent and major, substantive literature.

Each topic section is presented in standard scientific format: alphabetically by author's last name and chronologically by publication date. Each periodical citation contains:

Author(s) name(s). Publication date. Title of article. Publication vehicle name. Volume number: inclusive pages.

Each book citation contains:

Author(s) or editor(s) name(s). Publication date. Title of book. Publishers name and city address. Number of pages.

Citations for chapters in books are given as:

Author(s) name(s). Publication date. Chapter title. Book author(s) or editor(s) name(s). Publisher's name and city address. Chapter pages. Citations for reports published by various agencies contain:

Author(s) name(s). Publication date. Title of article. Agency name and city address. Number of pages.

Following each citation is a parenthetical annotation indicating whether the article is a presentation of original scientific research (D), an abstract of an oral presentation (A), a review article (R), or a narrative of general public interest (N). Annotated citations contain information on research site location(s), keywords, and an abstract summary of the article. Author and Keyword indices follow the bibliographic sections.

The Keyword annotation contains key words in addition to those in the article title. The Location annotation indicates the research site location by name (e.g., Lebanon State Forest) by an index number(s) (e.g., 8,9) referring to and numerically-coded U.S.G.S. 7.5 minute topographic map quadrats in which the research site(s) is(are) located. A numerical key to the U.S.G.S. topographic maps is presented after the Keyword Index, followed by a location name - map number crossindex. The Abstract annotation contains the abstract or summary presented by the author(s); when an abstract or summary was not presented by the author(s), an abstract was prepared by the compiler from appropriate statements made by the author(s) in their text. To preserve accuracy, every effort was made to quote the author (s), where possible, verbatim.

Citations for literature containing information on two or more topics are presented in full in the most appropriate topic section and cross-referenced in other topic sections by author, date and topic section in which the full citation is given.

The General References section contains citations which cover all five topics (e.g., Forman, R.T.T. (ed). 1979. Pine Barrens: ecosystem and landscape. Academic Press, New York. 601p.) or miscellaneous subjects.

During the year of compilation, approximately 900 Pine Barrens literature citations were encountered. The majority of citations were reviewed by the compiler and the citations presented are complete. Some citations were unavailable for review by the compiler, and the information presented is as complete as possible. The computerized Compendium will be continuously edited and updated and may be expanded to included other subject bibliographies (e.g., archeology and cultural history); future editions of the Compendium will reflect these additions.

BIBLIOGRAPHIES

Ć



GENERAL REFERENCES

ABBOTT, C. C. 1885. A naturalist's rambles about home. D. Appleton and Co., New York. (N)

ABBOTT, C. C. 1889. Days out of doors. D. Appleton and Co., New York. (N)

ABBOTT, C. C. 1890. Upland and meadow. Harper Bros., New York. (N)

ABBOTT, C. C. 1891. Outings at odd times. D. Appleton and Co., New York. (N)

BOLTON, F. E. 1963. Browns Mill Pond (Mirror Lake), Burlington County. N. J. Outdoors 14:16-17. (N)

BOUCHER, B. P. and H. C. BROOKS. 1962. Field trips in New Jersey. Phillips-Campbell Publ. Co., Cedar Grove, N.J. 180p. (N)

BRANDER, R. 1968. Wilderness island in megalopolis: the pine barrens of New Jersey. Anim. Kingdom 71:2-7. (N)

Location: General

Keywords: Flora; Fauna; Conservation

BREISKY, W. 1955. New Jersey's unknown wilderness. Sat. Evening Post 6 August 1955:228. (N)

BUCKLEY, P. A., J. J. FLORIO, E. B. FORSYTHE, R. PATRICK, J. McCORMICK, S. LITTLE and R. W. HASTINGS. 1978. The preservation of the New Jersey Pine Barrens. Frontiers 42:12. (N)

BUELL, M. F. 1955. Origin and development of the pine region hydrological research project. Proc. 85th Ann. Meet., Amer. Cranberry Growers Assoc. 3p. (N)

BUTLER, M. G. 1953. A field trip to the New Jersey Pine Barrens. Bartonia 27:59-61. (N) BUYUKMIHCI, H. S. and H. FANTEL. 1968. Unexpected treasure. M. Evans Co., New York. (N)

CAWLEY, J. and M CAWLEY. 1942. Exploring the little rivers of New Jersey. Rutgers Univ. Press, New Brunswick, N.J. (N)

CENTER FOR ECOLOGICAL RESEARCH IN PLANNING AND DESIGN. 1973. An ecological planning study of Medford Township. Tech. Rept. 3, Dept. Landscape Arch. Regional Planning, Univ. Penn., Philadelphia, Pa. (D)

CRANMER, C. B. 1952. Future of the Pine Barrens. Bartonia 26:53-60.

DEPARTMENT OF CONSERVATION AND ECONOMIC DEVELOPMENT. 1966. New Jersey's shore: an inventory and analysis of land use. Div. State Regional Plan., Trenton, N.J. (R)

EVERT, D. S. 1962. The Pine Barrens Conservationists. Bartonia 32:6. (N)

FISKLIN, R. J. and J. D. MONTGOMERY. 1971. An ecological survey of a stream in the New Jersey Pine Barrens. Bull. N. J. Acad. Sci. 16:8-13. (D)

Location: Oswego River

Keywords: Physical Parameters; Algae; Angiosperms; Invetebrates; Vertebrates

Abstract: The relationships between physical parameters and macrobiota were studied on the Oswego River in the Pine Barrens of southern New Jersey. The major limiting factor in the stream was the low pH of 3.5. Small numbers of species and of individuals were correlated with this condition. Communities are delineated based on biota, and physical factors such as current velocity and stream bottom composition.

FORMAN, R. T. T. (ed.). 1979. Pine Barrens: ecosystem and landscape. Academic Press, New York. 601p. (R)

Location: General

. Keywords: History; Industry; Geology; Soils; Hydrology; Climate; Aquatic Ecosystems; Nutrients; Flora; Fauna; Genetics

General References

·--•

Abstract: Complete state-of-the-knowledge review of the Pine Barrens utilizing an intergrated ecosystems approach.

McCORMICK, J. 1970. The Pine Barrens: a preliminary ecological inventory. N. J. State Museum Res. Rept. 2:1-103, Trenton, N. J. (D) (Originally issued as: McCormick, J. 1968. A study of significance of the Pine Barrens of New Jersey. Nat. Parks Serv., U. S. Dept. Interior, Washington, D. C.)

Location: Wading River Ecosystem (8,9,10,11,15,16,17, 18,24,25,26,27,32,33,34)

Keywords: Flora; Fauna; Hydrology; Geology; Soils

Abstract: This report summarizes results of an initial ecological inventory of the Wading River Ecosystem in the central portion of the New Jersey Pine Barrens.

McPHEE, J. A. 1968. The Pine Barrens. B. Farrar, Straus and Giroux Publ., New York. (N)

McPHEE, J. A. 1977. Pine Barrens. Horticulture 55:59. (N)

PARNES, R. 1977. Canoeing the Jersey Pine Barrens. East Woods Press, New York. 49p. (N)

P.B.C. CONSERVATION COMMITTEE. 1963. More orchid vandalism in New Jersey. Bartonia 33:12-13. (N)

PEEL, B. A. 1980. The Pine Barrens, a bibliography. Rept. 4:1-23, New Jersey State Museum, Trenton, N.J. (R) Pierson, G. 1977. N.J.'s Renewable Resources. N.J. Outboors 4:6-7,30-31.

PINELANDS COMMISSION. 1980. New Jersey Pinelands Comprehensive Management Plan for the Pinelands National Reserve (National Parks and Recreation Act, 1978) and Pinelands Area (New Jersey Pinelands Protection Act, 1979). New Jersey Pinelands Commission, P.O. Box 7, New Lisbon, N.J. 446pp. (D)

PINELANDS ENVIRONMENTAL COUNCIL. 1974a. Project review. Conserv. Environ. Studies Center, RD7, Box 2230, Browns Mills, N.J. 21p. (R)

PINELANDS ENVIRONMENTAL COUNCIL. 1974b. The West Plains and Oswego River Extension Tracts of the New Jersey Pinelands. Conserv. Environ. Studies Center, RD7, Box 2230, Browns Mills,

Page 7

N.J. 89p. (D)

Location: West Plains (17); Oswego River (25,26)

Keywords: Physiography; Climate; Regional Geology; Soils; Hydrology; Fauna; Flora; Historical Significance; Land Use

Abstract: An ecological inventory of the West Plains dwarf pine-oak forest and the Oswego River Extension Tract to the Wharton and Bass River State Forests is presented, including maps, various environmental data, and floral and faunal species lists.

PINELANDS ENVIRONMENTAL COUNCIL. 1974c. Bulltown and Friendship Bogs - non-public lands within Wharton State Forest. Conserv. Environ. Studies Center, RD7, Box 2230, Browns Mills, N.J. 59p. (D)

Location: Wharton State Forest (16,25,33)

Keywords: Physiography; Climate; Geology; Hydrology; Soils; Fauna; Flora; History; Land Use

Abstract: An ecological inventory of the Bulltown Bog and Friendship Bog, two privately owned tracts within the confines of Wharton State Forest, is presented, including maps, various environmental data, and floral and faunal species lists.

PINELANDS ENVIRONMENTAL COUNCIL. 1975. Plan for the Pinelands. Conserv. Environ. Studies Center, RD7, Box 2230, Browns Mills, N.J. 69p. (R)

Location: General

Keywords: Resources Description; Resources Evaluation; Cultural Resources; Land Uses; Political Considerations

Abstract: New Jersey's Pinelands represent a nationally and internationally significant cultural and natural resource. This study has investigated this statement thoroughly and offers evidence to substantiate the truth of that basic premise. Further, the study recommends that in the public interest, the United States Government, the State of New Jersey, county and municipal governments. should move cooperatively and immediately to create a Pinelands National Preserve consisting geographically of an Outer Protection an Inner Preservation Zone. The Outer or Zone and Protection Zone is congruent with the Cohansey aquifer (approximately 1.5 million acres including the Preservation Zone). In the Protection Zone, emphasis should rest on

protecting existing, or improving, any degraded quality in ground water, as its purity and volume are essential to the maintenance of ecosystems within the Preservation Zone. This quality control should be performed at the state and local level, working with a Pinelands Commission to be established, so that ground water quality degradation does not occur anywhere in the Cohansey Formation. The Inner or Preservation Zone is where essential preservation must be accomplished. In the Preservation Zone, coordinated land use must be achieved to see that both existing water quality subecosystems are preserved. Planned and future and not development must be resource-degrading nor resource-destructive. The present mix of private, public, state, federal, developed, agricultural, silvicultural, recreational and residential land uses are desirable so that the very essence of the Pinelands may be preserved.

ROBICHAUD, B. and M. F. BUELL. 1973. Vegetation of New Jersey: a study of landscape diversity. Rutgers Univ. Press, New Brunswick, N.J. 340p. (R)

SMALL, J. A. 1952. The Pine Barrens of New Jersey, Introduction. Bartonia 26:19. (R)

THOMAS, L. S. 1967 (Revised 1977). The Pine Barrens of New Jersey. Div. Parks, Forestry Recreation, Dept. Conserv. Econ. Develop., Trenton, N.J. 32p. (R)

Location: General; Batsto (24); Quaker Bridge (24); Martha Furnace (25); Atsion (24); Hampton Furnace (15); Forge Pond (24); Sims Place (26); Plains (17,26,27); Goose Ponds (32); MacDonalds Branch (8)

Keywords: Soils; Forests; Plains; Berry Culture; Waters; Industry; Settlements; Wildlife; Cedar Swamps; Flora; Fauna; Species Lists

TILDEN, P. M. 1971. Planning in the Pine Barrens. Nat. Parks Conserv. Mag. 45:22. (N)

U. S. DEPARTMENT OF INTERIOR. 1978. Planning Aid Report: Existing fish and wildlife resources related to the Southern New Jersey Water Resources Study, Burlington, Camden and Gloucester Counties, New Jersey. Fish and Wildlife Serv., Ecol. Serv., Absecon, N.J. 265pp. (D).

Location: General

Keywords: Geomorphology; Topography; Soils; Climate;

0)

Land Use; Habitat Types; Vegetation; Fish; Wildlife

WHERRY, E. T. 1956. Bennett Bog now a nature sanctuary. Bartonia 28:36-37. (N)

WHERRY, E. T. 1958. Goose Pond saved. Bartonia 29:2. (N)

BOTANY, AGRICULTURE AND FORESTRY

ANDRESEN, J. W. 1957. Precocity of <u>Pinus rigida</u> Mill. Castanea 22:130-134. (D)

Location: Lebanon State Forest (8,9)

Keywords: Flowering; Reproduction

Abstract: Flower production at very early ages by 55 species and varieties of nursery grown <u>Pinus</u> has been reported by Righter (1939). He observed ovulate and staminate flower formation on pitch pine (<u>Pinus rigida</u>) at a minimum of 4 years. Examples of precocious cone and seed production have also been cited by several other authorities. Data reported in the present paper demonstrate that the ages of initial flowering and fruiting in pitch pine occur several years earlier than previously reported.

ANDRESEN, J. W. 1959. A study of pseudo-nanism in <u>Pinus</u> rigida Mill. Ecol. Monog. 29:309-322. (D)

Location: Lebanon State Forest (9); Coyle Airfield (17)

Keywords: Growth; Sprouting; Phytometer; Soil; Aluminum; Plains; Plains-Barrens Transition

Abstract: Evidence of frequent fires and a study of the soils supporting stunted coppice-forests of Pinus rigida in the Plains indicated that the primary cause of the dwarfing is repeated burning and not toxic quantities of soluble aluminum in the soil. This assumption is made because similar soil conditions, even higher concentrations of soluble aluminum, and a lower frequency of fires were found in contiguous areas supporting <u>Pinus rigida</u> 30 to 40 ft. tall. Survival (89%) and growth rates of Pinus rigida seedlings planted on a Plains site were much higher than in a similar Barrens planting where survival was only 63.5%. Soluble aluminum in quantities of 200 ppm, which was five times the amount found in Barrens soil, exhibited no depressing effect upon the Plains seedlings. The poor growth and survival rates in the Barrens were attributed to droughty soil conditions due to a lack of sufficient soil Cutting and subsequent sprouting of colloids. 25 single-stemmed Pinus rigida trees ranging in age from 5 to 95 years indicated that greatest ultimate vigor and best form developed in the younger trees. Although the initial number of collar sprouts was as high as 330 on a stump 32 years old, this number was reduced to 195 within a year. Three years later sprouts of trees 8 to 11 years old exhibited the best form. A sowing of Pinus rigida and Avena sativa in crocks containing B horizon soils collected from

12 Plains and 12 Barrens stations revealed no marked growth differences between the two soils. Wide differences were exhibited within areas indicating a mosaic of soil types. Soluble aluminum played no consistent role in depressing growth of either species. Fertilizer tests with <u>Avena sativa</u> showed no significant differences in yield between Plains or Barrens soils. There were marked increases in oven dry weight and number of seed with increasing quantities of fertilizer and lime regardless of soil source. <u>Pinus rigida</u> is also classed as an aluminum accumulator.

ANDRESEN, J. W. 1963. Germination characteristics of <u>Pinus</u> <u>rigida</u> seed borne in serotinous cones. Broteria, Ser. Cienc. Nat. 32:151-178. (D)

ANDRESEN, J. W. and J. MCCORMICK. 1956. The root system of pitch pine sprouts. Bull. Ecol. Soc. Amer. 37:95. (A)

ANONYMOUS. 1874. Forest fires. First Annual Report Appendix:60-62, N. J. State Bd. Agr., Trenton, N. J. (N)

ANONYMOUS. 1907. The Pine Barrens of New Jersey. Amer. Bot. 12:103-108. (N)

ANONYMOUS. 1930. Fighting forest fires. N. J. Dept. Conserv. Develop., Trenton, N. J. 41p. (N)

ANONYMOUS. 1966. Wharton Tract plants. N. J. Dept. Conserv. Develop., Trenton, N. J. 22p. (D)

Location: Wharton State Forest (14,15,26,27)

Keywords: Flora

ARCHARD, H. O. and M. F. BUELL. 1954. Life-form spectra of four New Jersey pitch pine communities. Bull. Torrey Bot. Club 81:169-175. (D)

Cocation: Lebanon State Forest (8,9)

Keywords: Fire; Floristic Relationships

Abstract: The life-form spectra of four New Jersey communities in which pitch pine is important are compared and found to be in agreement with Raunkiaer's hypothesis that a correlation exists between the predominance of protected life-forms and the degree of climatic severity. (

The phanerophytes predominate in each of these pitch pine communities, but an increasing proportion of hemicryptophytes and cryptophytes, the more protected life-forms, are found in the more severe climatic area. The successional changes from pine to oak dominance have a minor effect on the life form spectra.

AURISANO, R. W. 1980. Upper Cretaceous subsurface dinoflagellate stratigraphy and paleoecology of the Atlantic Coastal Plain of New Jersey. Ph.D. Thesis, Rutgers Univ., New Brunswick, New Jersey. 204pp. (D)

Location: Toms River (11); Transcontinential Gas Pipeline Wells (14,15,23)

Keywords: Plankton; Dinoflagellate Zonation; Palynology; Sediment Deposition Phases

Abstract: Upper Cretaceous sediment from seven wells were examined for palynomorphs. Four species of dinoflagellates are described as new. Twenty-four stratigraphically important species are systematically described. A list of all dinoflagellate species recognized is presented; more acritarchs common sporomorphs and are illustrated. Biostratigraphic control is provided by the planktonic foraminiferal zonation recognized by Petters. A dinoflagellate zonation is proposed based upon boundaries defined by first and last appearances of stratigraphically significant species whose stratigraphic ranges are consistently correlated with foraminiferal zones. Seven zones and three subzones are distinguished. Data from this study show changes in the dinoflagellate cyst assemblages which correspond to alternations of transgressive and regressive depositional phases. In addition, comparison of coeval cyst assemblages from well to well show differences which correspond to different conditions of deposition such as proximity to source and paleobathymetric differences. Paleoecologic factors are considered to be a prime control of the dinocyst distributions which may have been modified more or less by sedimentologic factors. The dinoflagellate data suggest more open marine conditions or deeper water conditions in the Raritan Embayment than in the South Jersey High. This is considered to be the first evidence of paleobathymetric contrast between the South Jersey High and the Raritan Embayment. Fluctuations in palynofacies corresponds to fluctuations in transgressive and regressive phases of deposition. It appears that there is a direct palynofacies relationship between and distance from terrigenous source of sediments.

BAILEY, J. S. and A. P. FRENCH. 1946. Identification of blueberry varieties by plant characteristics. Mass. Agr. Expt.

Sta. Bull. 431. (D)

BAKER, W. M. 1921. One cord and acre per year. Forestry 19:754-758. (N)

BAKER, W. M. 1922. Forestry for profit. N.J. Dept. Conserv. Develop., Trenton, N.J. (N)

BALLARD, J. and M. F. BUELL. 1975. The role of lowland vegetation communities in the evapotranspiration budget of the New Jersey Pine Barrens. Bull. N. J. Acad. Sci. 20:26-28. (D)

Location: Lebanon State Forest (8,9)

Keywords: Shrub Community; Cedar Swamp Community; Water Table; Hardwood Swamp Community

Abstract: Evapotranspiration from three lowland vegetation communities (shrub, hardwood swamp, cedar swamp) of the New Jersey Pine Barrens was measured by volumetric lysimeters in the shrub community, and water table fluctuation analysis in the swamp communities. Potential evaporation estimates were obtained for the shrub community from meteorological data collected at the site. Shrub community evapotranspiration averaged 31 cm/yr. Tree swamp community evapotranspiration total was 75 cm/yr. Analysis of the pine barrens evapotranspiration budget showed that the lowland about 12% of communities account for the area's evapotranspiration.

BAMFORD, G. T. and S. LITTLE. 1960. Effects of low thinning in Atlantic white-cedar stands. For. Res. Notes 104:1-4, N.E. For. Expt. Sta., U.S.D.A. For. Serv., Upper Darby, Pa. (D)

Location: Lebanon State Forest (8,9)

Keywords: Selective Harvest

Abstract: Low thinning (21-49% total basal area removed) of Atlantic white-cedar was conducted in pure stands. Mortality was much less in thinned than in unthinned plots, and basal area growth, with one exception, was substantially greater in thinned plots. However, growth of larger "crop" trees was not markedly or consistently increased by thinning. Trees in thinned plots did not suffer greater wind-throw damage than unthinned plots. Since low thinning did not appreciably increase production of merchantable timber, but did have the undesirable effect of stimulating the growth of hardwood understories, such thinnings are not

Ć

recommended in white-cedar management.

BANKS, W. G. and S. LITTLE. 1964. The forest fires of April 1963 in New Jersey can point the way to better protection and management. Proc. Soc. Amer. For. 1963:140-144. (N)

Location: General

Keywords: Weather Conditions; Fire Behavior; Fire Suppression; Prescribed Burning

Abstract: Emphasis should be placed on preventing the occurrence of fires during periods of critical weather. Restrictions on burning and camping permits - accompanied by newspaper, television and radio warnings of the potentially dangerous fire conditions - should help. Reduction of fuel, for instance through prescribed burning in types where it is silviculturally desirable, and other presuppression measures are recommended, both to facilitate the control of fires under more normal conditions and to help in reducing suppression problems and damage in extreme periods like 1963.

BASSETT, F. L. 1897. Some rare New Jersey plants. Garden and Forest 10:68. (N)

BATES, M. E. and M. F. BUELL. 1969. Measurement of evapotranspiration in lowland vegetation. Bull. N. J. Acad. Sci. 14:6-7. (D)

Location: General; MacDonald's Branch, Lebanon State Forest (8,9)

Keywords: Instrumentation; Water; Bog Vegetation

Instrumentation is described Abstract: whereby the evapotranspiration from bog vegetation can be measured under natural conditions. The instrumentation is automatic, measuring the input and output of water of a system necessary to maintain the same water table within as that prevailing outside the system. The system consists of a six foot square tank containing a unit of vegetation sunk into a \odot bog of the same vegetation and monitored by a pumping and measuring station. The latter is connected through an underground pipe to an irrigation system in the bottom of the tank. The specific environment in the New Jersey Pine Barrens for which it is designed is described. The questions concerned with the Pine Barrens vegetation water relations which it is expected to answer are discussed.

Botany

BECKWITH, C. S. 1922. Cranberry growing in New Jersey. Circular 144:1-39, N. J. Agr. Expt. Sta., New Brunswick, N. J. (N)

BECKWITH, C. S. 1940. See ZOOLOGY citation.

BECKWITH, C. S. 1943. See ZOOLOGY citation.

BECKWITH, C. S. and J. G. FISHE. 1925. Weeds of cranberry bogs. Circular 171:1-22, N. J. Agr. Expt. Sta., New Brunswick, N. J. (D)

BELLING, A. J. 1977. Postglacial migration of <u>Chamaecyparis</u> <u>thyoides</u> (L.)B.S.P. (southern white cedar) in the northeastern United States. Ph.D. Thesis, New York Univ., New York. (D)

BENEDICT, R. C. 1913. <u>Schizaea</u> <u>pusilla</u> in its natural surroundings. Amer. Fern Jour. 3:11-13. (D)

Location: Tom's River (11)

Keywords: Species Location

BERNARD, J. M. 1960. The forest floor of the New Jersey pine barrens and its role in the hydrologic cycle. M.S. Thesis, Rutgers Univ., New Brunswick, N. J. (D)

Location: Middle Branch and McDonalds Branch, Lebanon State Forest (8,9)

Keywords: Litter; Soil Moisture Holding Capacity

Abstract: Differences in the litter of different forest types are not significant, varying in depth from 0.5 to 0.9 in, and the water retention of the litter is equivalent to approximately 0.05 in and of the 1 in layer of soil immediately below the surface 0.44 in. Thus the forest floor can hold approximately 0.5 in water based on overdry These relationships hold true for litter condition. accumulated in stands control-burned as recently as 10 years previously as well as in stands unburned for several Lichen ground cover develops as a result of a decades. persistent control-burn program that keeps litter cover at a minimum. The litter layer of the forest floor may be 2-3 times as effective in intercepting moisture in unburned forest than in control-burned areas.

BERNARD, J. M. 1963a. Forest floor moisture capacity of the New

(

Jersey pine barrens. Ecology 44:574-576. (D)

Location: MacDonalds Branch/Middle Branch, Lebanon State Forest (8,9)

Keywords: Soils; Litter; Mosses

Abstract: The significant facts that emerge from this study are that the differences in the litter of different forest types of the area are not significant, that the depth of the litter varies from 0.5 to 0.9 inches, and that the water retention of the litter is equivalent to approximately 0.05 inch and of the 1-inch layer immediately below it to 0.44 inch. Thus the forest floor can hold approximately 0.5 inch of water, based on its ovendry condition. These relationships hold true for litter accumulated in stands control-burned as recently as 10 years previously as well as in stands unburned for several decades. Of some interest is the comparative influence of the litter in interception relative to moss and lichen ground cover. The latter develops as a result of a persistent control-burn program that keeps the litter cover at a minimum. Moul and Buell (1955) have shown that moss mats that develop under such circumstances can intercept as much as 0.62 inch of precipitation and lichen mats as much as 0.22 inch. Since the mosses and lichens were found to cover only 33% of the ground in the burned areas while the litter in unburned areas usually covers from 90 to 100% of the ground, it would seem that the litter layer of the forest floor may be from 2 to 3 times as effective in intercepting moisture in unburned forest than in control-burned areas.

BERNARD, J. M. 1963b. Lowland forests of the Cape May Formation in southern New Jersey. Bull. N. J. Acad. Sci. 8:1-12. (D)

Location: Cape May County (42,43,44,45,47,48,49,50); Lower Cumberland County (36,37,42,43,46,47)

Keywords: Soils; Geology; Meteorology; Vegetation

Abstract: A vegetation study was conducted in the lowland forests on the Cape May Formation of southern New Jersey. The primary objective of the study was to describe the vegetation of these forests. The vegetation was sampled in 10 stands using nested quadrats. The hydroperiod was determined by making periodic trips to the sampled stands. Soils were collected and analyzed. There appeared to be three distinct types of forest communities based on the important trees found in the stands. They were the <u>Acer</u> <u>rubrum</u> type, the <u>Chamaecyparis</u> thyoides - <u>Acer</u> <u>rubrum</u>, and the mixed forest type. The former two stands were found on peat deposits which had a high water table and were wet throughout the year. The latter forest type was found on mineral soil which dried out to at least two feet below the soil surface by mid-July.

BERNARD, J. M. 1965. The status of <u>Taxodium</u> <u>distichum</u> L. Richard (Bald Cypress) in New Jersey. Bull. Torrey Bot. Club 92:305-307. (R)

Location: Cape May County

Keywords: Distribution

BERNARD, J. M and F. A. BERNARD. 1971. Mature upland forests of Cape May County, New Jersey. Bull. Torrey Bot. Club 98:167-171. (D)

Location: Cape May County (43,48,50)

Keywords: Floristic Diversity; Southern Hardwoods

Abstract: The mature upland forests of Cape May County, the most southerly county in New Jersey, show a decided southern affinity. The floristic diversity is not as great as areas to the south but the major species on a vegetational basis are clearly important members of the southern mixed hardwood forest. These mature stands have little in common with the vegetation of the New Jersey Pine Barrens. The Cape May forest are here considered to be outliers of the southern mixed hardwood forests.

BERRY, E. W. 1897. The Pine Barren plants of New Jersey. Asa Gray Bull. 5:71-75. (D)

BERRY, E. W. 1902. Notes on the local flora. Torreya 2:103-105. (D)

BLATT, R. 1964. Nutritional studies with pitch pine (<u>Pinus</u> rigida Mill.). Bull. N. J. Acad. Sci. 9:42. (A)

Location: General

Keywords: Nitrogen

Abstract: Growth did not increase significantly on pitch pine seedlings in the Pine Barrens following fertilization with N, P, K (rate 0.05 lb/tr.), Ca, Mg (1.0 lb. dolomitic limestone/tr.) and trace elements (19 g/tr.). The treatments, in a fractional factorial, were replicated once; the seedlings were growing in a loamy sand of low fertility.

Ĺ

It is suggested that a balance exists between the nutrient requirements of the species and the fertility level of the soil. Fertilization with N in the field resulted in significantly high mortality except when combined with superphosphate. Greenhouse experiments have shown that increased growth attributable to N only can be achieved at levels of N lower than that used in the field. Experiments are being continued to explore the N-superphosphate interaction.

BOERNER, R. 1981. Forest structure dynamics following wildfire and prescribed burning in the New Jersey Pine Barrens. Amer. Midl. Natur. 105:321-333. (D)

Location: Mays Landing (38); Lebanon State Forest (8,9)

Keywords: <u>Pinus</u> <u>rigida</u>; <u>Quercus</u>; Upland Forest; Fire; Community Structure

Abstract: The New Jersey Pine Barrens mosaic is made up of species exhibiting numerous adaptations to wildfire, including the dominants Pinus rigida and several species of Quercus. To evaluate community change and recovery from two disturbance intensities (wildfire and prescribed burning), a site unburned for 53 yrs., two sites burned by wildfire in 1977 and 1978 and two sites burned by prescription in 1977 and 1979 were examined for species composition, horizontal and vertical structure and biomass relations. Wildfire killed the aboveground portions of oaks and removed needle and branch tissue from pines, but almost all individuals of trees and shrubs resprouted to form a dense canopy ca. 1 m high after one growing season. While biomass and canopy height recovered slowly, total cover > 100% was established in 1.5 growing seasons, effectively eliminating gaps for pioneering tree species. Prescribed burning had little effect on community structure other than opening areas in the dense heath-shrub layer, where herbaceous species could establish themselves for one to two growing seasons before the resprouting heath cover eliminated light gaps. Few tree seedlings were observed. Adaptations to a regime of frequent disturbance have resulted in a species assemblage that minimizes both species turnover and the period of time necessary to reestablish the predisturbance community structure.

BOERNER, R. 1982. An inexpensive, tension-free lysimeter for use in sandy soils. Bull. Torrey Bot. Club 108:80-83. (D)

Location: Lebanon State Forest (8,9)

Keywords: Method; Water Flux

BONES, J. T. 1973. The timber industries of New Jersey and Delaware. U.S.D.A. For. Serv. Res. Bull. NE-28:1-17, Upper Darby, Pa. (D)

BOYD, H. P. and P. E. MARUCCI. 1979. See ZOOLOGY citation. BOYD, W. M. 1953. See ZOOLOGY citation.

BOUCHER, B. P. and H. C. BROOKS. 1962. See GENERAL REFERENCES citation.

BRITTON, N. L. 1880. On the northward extension of the N. J. Pine Barren flora on Long and Staten Islands. Bull. Torrey Bot. Club 7:81-83. (N)

Location: General Keywords: Soils

BRITTON, N. L. 1881a. A preliminary catalogue of the flora of New Jersey. [publisher unknown] New Brunswick, N.J. 233p. (D)

BRITTON, N. L. 1881b. List of New Jersey flora and lists. Bull. Torrey Bot. Club 8:81. (D)

BRITTON, N. L. 1884. The range of <u>Phoradendron</u> (in New Jersey). Bull. Torrey Bot. Club 11:76. (D)

Location: Lakewood (4a)

Keywords: Nyssa; Distribution

BRITTON, N. L. 1887. Proceedings of the Club. Bull. Torrey Bot. Club 14:153-154. (N)

Location: Cedar Bridge (18)

Keywords: Corema conradii

BRITTON, N. L. 1889. Catalogue of plants found in New Jersey. N.J. Geol. Surv. 2:27-642. (D)

BROWN, A. 1880. Notes on the New Jersey flora. Bull. Torrey Bot. Club 7:115. (D) BROWN, H. P. 1912. Growth studies in forest trees. I. <u>Pinus</u> <u>rigida</u>. Bot. Gaz. 54:386-401. (D)

BROWN, O. H. and E. T. WHERRY. 1970. Checklist of the vascular flora of Cape May County, New Jersey. Bartonia 40:1-18. (D)

BROWN, S. 1910. <u>Helonias</u> <u>bullata</u> Linnaeus. <u>Bartonia</u> 3:1-6. (D)

BROWN, S. 1912. Lophiola aurea (Ker.). Bartonia 5:1-5. (D)

Location: Atco (13); Hammonton (23); Atsion (24); Batsto (24); Egg Harbor (45); Chatsworth (16); Speedwell (16)

Keywords: Bogs

BRDWN, S. 1914. <u>Corema conradii</u> Torrey. Bartonia 6(1913):1-7. (D)

Location: Plains (17,26,27); Pemberton (8); Cedar Bridge (18)

Keywords: <u>Quercus marilandica; Quercus ilicifolia;</u> <u>Arctostaphylos uva-ursi; Pinus rigida; Empetrum</u> <u>conradii</u> (?)

BUCHHOLZ, K. 1979. The effects of fire-associated high temperatures on the germination of seeds from serotinous cones of <u>Pinus rigida</u> Mill. from the New Jersey Pine Barrens Pitch Pine Plains. Bulletin of the New Jersey Academy of Science 24:91. (A)

Location: Plains (17)

Keywords: Seasonal Simulations; Seedling Competitive Ability

germination Abstract: The effects on seed of high temperature in cone opening were fire-associated examined on serotinous Pinus rigida from the Plains of the New Jersey Pine Barrens under simulated seasonal conditions. Germination was unaffected by cone-opening high temperature autumn and winter conditions, enhanced in spring in conditions and inhibited in summer conditions. The hypothesis presented is that Plains P. rigida may use fire-associated high temperature as an indication of probability of seedling success, which may be a function of: (1) the competitive ability of the seedlings relative to that of root crown sprouts, and (2) the probability that the seedlings will not be subjected to fire. The probability of seedling success appears to shift during the growing season.

BUCHHOLZ, K. 1980. Mineral nutrient accumulations in Plains and Barrens populations of <u>Pinus</u> <u>rigida</u> Mill., and an analysis of density, standing biomass and net annual aboveground productivity of Plains <u>P.</u> <u>rigida</u>. Ph.D. Thesis, Rutgers Univ., New Brunswick, N. J. 185p. (D)

Location: Plains (17, 26, 27); Barrens (17)

Keywords: Vegetative Reproduction; Nitrogen; Phosphorus; Potassium; Calcium; Magnesium; Iron; Zinc; Sodium; Copper; Soil Composition

Abstract: Density, aboveground standing biomass and net annual aboveground productivity of New Jersey Pine Barren Plains populations of Pinus rigida Mill. (pitch pine) were characterized and observed to be highly variable on a quadrat (25 m-sq) level. The mean stem density of Plains P. rigida of 24,900 + 12,000 stems/ha supported a mean standing above ground biomass of 9020 + 3240 kg/ha and had a mean net annual aboveground productivity of 1780 + 533 kg/ha/yr. Plains <u>P. rigida</u> had a high proportion of total standing biomass allocated to needles and current twigs (20.7%) and reproductive structures (6.83), indicative of both the juvenility of the stems and precociousness of reproduction. Bolebark, bolewood, rootwood, current twigs, branches. needles, cones and seeds of Plains dwarfed and Barrens normal-growth P. rigida were analyzed for tissue concentrations of Ca. Cu. Fe. Mg. N. Na, P and Zn. Plains P. rigida rootwood had significantly higher tissue Fe and Na concentrations and significantly lower tissue Ca, K, Mg, N, P and Zn concentrations than Barrens Ρ. rigida suggesting that an Fe:P:K interference interaction exists in Plains P. rigida rootwood. Such an elemental interference interaction in Plains rootwood may reduce nutrient uptake and/or translocation of nutrients from roots to shoots and thereby reduce shoot growth. Plains P. rigida aboveground vegetative tissues had significantly higher tissue K and Na concentrations than Barrens Ρ. rigida aboveground vegetative tissues. This suggests that some other factor (s) is (are) limiting growth of Plains P. rigida. Such limiting factors may include other nutrients or water. Analysis of relative nutrient abundances in Plains P. rigida suggests that Ca may be limiting for Plains P. rigida. Comparison of nutrient standing crops of Plains P. rigida to Long Island Barrens P. rigida and other Pinus spp. further suggests that Ca may be limiting for Plains P. rigida.

BUCHHOLZ, K. and M. GALLAGHER. 1982. Initial mycorrhizal density responses to wildfire in the New Jersey Pine Barren

ĺ

Plains. Bull. Torrey Bot. Club 109: (in press).

Location: West Plains (17)

Keywords: Fire; Nutrient Stress; Pinus rigida

Abstract: The New Jersey Pine Barren Plains are three distinct, dwarfed, upland pine-oak forests characterized by very high tree population and sprouts/genet densities and canopy height typically less than 3 m. Recent investigations suggest that nutrients may be more limiting for growth in the Plains than in non-dwarfed upland Pine Barrens pine-oak forests. We have initiated a long-term investigation of ectomycorrhizal density responses to fire in recently-burned Plains areas to determine fire effects on ectomycorrhizal communities and therefore on nutrient dynamics. Our initial data suggest that, following a short period, ectomycorrhizal hyphal densities decrease laq following fire in the Plains in contrast to the expected increase.

BUCHHOLZ, K. and R. E. GOOD. 1980. Productivity and nutrient analysis of Plains populations of <u>Pinus rigida</u> from southern New Jersey. Bull. Ecol. Soc. Amer. 61(2):93. (A)

Location: Plains (17,26,27)

Keywords: Tissue Elements; Fire Frequency; Biomass Allocations

Abstract: Three areas of dwarfed pitch pine (<u>Pinus rigida</u>) known as the Plains from the New Jersey Pine Barrens were sampled for density and productivity. Tissues of pitch pine from the Plains and normal Barrens trees (and soils from the sites) were analyzed for elemental content of Ca, Cu, Fe, K, Na, N, Mg, P and Zn. Density is locally high variable and negatively correlated with stand age. The East Plains has the greatest mean stand stem density (29,400/ha), the lowest mean age (7.7 yr), lowest mean standing biomass (6973 kg/ha) and the lowest mean net annual aboveground productivity (1507 kg/ha/yr) of the three Plains areas. Differences in these parameters are attributed to differences in fire frequency. Plains <u>P</u>. <u>rigida</u> have a greater proportion of their biomass distributed in reproductive structures, current needles and current twigs than Barrens pitch pine.

BUCHHOLZ, K. and R. E. GOOD. 1982. Density, age structure, standing biomass and net annual aboveground productivity of <u>Pinus</u> <u>rigida</u> Mill. from the New Jersey Pine Barren Plains. Bull. Torrey Bot. Club 109(1):24-34. (D)

Location: Plains (17,26,27)

Keywords: Fire; Vegetative Reproduction

Abstract: The New Jersey Pine Barren Plains are three distinct areas of dwarfed (3 m tall) Pinus rigida-dominated forests. In addition to differing from normal-growth Pine rigida in stature, Plains P. Barrens Ρ. rigida is characterized as having predominantly serotinous cones, precociousness in reproduction and a predominance of vegetative reproduction. The density, age structure. aboveground biomass and net annual aboveground productivity of Plains P. rigida stems were determined. The mean stem density of 24,900 stems/ha supported a mean aboveground biomass of 9020 kg/ha and had a mean net annual aboveground productivity of 1780 kg/ha/yr. Plains P. rigida had a high proportion of biomass allocated to foliage and current twigs (20.7%) and reproductive structures (6.8%), indicative of stem juvenility and precociousness of reproduction. Age structure of stems indicated that following fire there was an immediate burst of sprout production and that sprout production continued at a relatively high though reduced rate for at least 15 years following the fire. The biomass accumulation ratio of Plains P. rigida indicated that the proportion of standing biomass which is new production each year is approximately twice that reported for normal-growth P. rigida. We feel that the density, age structure, and biomass annual aboveground productivity net characteristic of Plains Ρ. rigida increase their flammability and thereby increase fire frequency and severity of the Plains communities of which they are members.

BUCHHOLZ, K. and H. MOTTO. 1981. Abundance and vertical distributions of mycorrhizae in Plains and Barrens forest soils from the New Jersey Pine Barrens. Bull. Torrey Bot. Club 108(2):268-271. (D)

Location: Plains (17); Barrens (17)

Keywords: Fire; Charcoal; Fungi; Nutrient Cycling

Abstract: Soil cores were extracted from Plains and Barrens forest soils, divided into top, middle and lower 7.0 cm subsamples, and examined for total numbers of active Plains mycorrhizal hyphal tips. soils had active mycorrhizal hyphal densities approximately five times greater than Barrens soils. Active hyphal tips were more evenly distributed throughout the soil profile in Plains soils than in Barrens soils. More than 70% of the active hyphae in Barrens soils were found in the top 7.0 cm soil. The observed differences in density and vertical distribution of soil mycorrhizal hyphae between Plains and Barrens forest soils may indicate differences in numbers and distribution of active sites (litter and charcoal) between (

the sites, and suggest that differences in mineral cycling may exist between Plains and Barrens communities.

BUELL, M. F. 1955. New botanical problems in the New Jersey Pine Barrens. Bull. Torrey Bot. Club 82:237-241. (R)

Location: General

Keywords: Fire Management; Fire Effects

BUELL, M. F. 1970. Time of origin of the New Jersey Pine Barrens bogs. Bull. Torrey Bot. Club 97:105-108. (N)

Location: McDonald's Branch, Lebanon State Forest (8); Oswego River, Penn State Forest (17)

Keywords: Radiocarbon Dating; Cedar Swamp Forests; Vegetation History

Abstract: The radiocarbon dates of bottom samples from McDonald's Branch bog and a bog in a meander scar of the Oswego River are given. The former was determined as 9125 ± 195 B.P. and the latter as $10,485 \pm 240$ B.P. The impact of these dates on the interpretation of the published pollen diagrams for the area is discussed.

BUELL, M. F. and J. T. BALLARD. 1972. Evaporation from lowland vegetation in the New Jersey pine barrens. Water Resources Research Institute, Rutgers Univ., New Brunswick, N. J. 84p. (D)

BUELL, M. F. and J. E. CANTLON. 1950. A study of two communities of the New Jersey Pine Barrens and a comparison of methods. Ecology 31:567-586. (D)

Location: Lebanon State Forest (8,9)

Keywords: Upland Forest Vegetation; Pinus rigida; Quercus

Abstract: The structure of the vegetation of two upland forest communities occurring near the center of the Pine Region is compared. Frequency, basal area and cover data are presented. The two communities occur in the same general area and on similar soil types. The major causal factor in determining the difference in community composition seems to be age as influenced by fire history. The younger community is composed primarily of <u>Pinus rigida</u> and <u>P. echinata</u> with smaller amounts of <u>Quercus velutina</u>, <u>Q. stellata</u> and <u>Q. marilandica</u>. The understory is a mixture of ericaceous shrubs and scrub oaks. The older community is composed primarily of Q. montana and Q. velutina with smaller amounts of P. rigida, Q. stellata and Q. marilandica. The understory is composed primarily of ericaceous shrubs. The two communities seem to represent two stages in the succession toward the climax vegetation of the light Coastal Plain soils of the region. Their present status is probably a result of differential disturbance due to fire.

BUELL, M. F. and J. E. CANTLON. 1953. Effects of prescribed burning on ground cover in the New Jersey Pine Region. Ecology 34:520-528. (D)

Location: Lebanon State Forest (8,9)

Keywords: <u>Gaylussacia</u>; Herb Cover; Mosses; Lichens

Abstract: The effect of prescribed burning on shrub cover is to greatly reduce it. The practice affects all species but not all to the same extent. Gaylussacia species show the most pronounced changes. The herbs and mosses in general increase in cover with increased frequency of burning. Cutting the trees results in an increase in cover for the shrub, herb and moss layers whether the areas have been burned or not, but the effects are greatest where the burning has been most frequent. In the moss layer, it is the lichens rather than the mosses that increase with the increased light. Cutting the trees causes a decrease in litter cover and cover of Gaylussacia baccata. The importance of the changes in the lower layers of vegetation resulting from prescribed burning lies in their effect on: rainfall tree reproduction (pine being favored); interception; animal populations; changed habitat for insect fauna; plant disease reservoir; and the problem of fire control.

BURNS, P. Y. 1952. Effect of fire on forest soils in the Pine Barren Region of New Jersey. Yale Univ. School For. Bull. 57:1-80. (D)

Location: Mt. Misery and Lebanon Experimental Forest, Lebanon State Forest (8)

Keywords: Soil Productivity

Abstract: Controlled burning is used as a silvicultural measure in several forest types. In the New Jersey Pine Barrens light winter fires have been recommended because they furnish protection from wildfires, produce favorable seedbeds for pines, and retard hardwood reproduction. The purpose of this investigation was to study effects of such controlled burns on the soil in oak-pine stands of the

Two experimental areas in the Pine Barrens were region. available for study. Both were characterized by flat temperate climate. small topography, trees. and well-drained, sandy, acid soil. One area, located on soil of the Lakewood series, showed the effect of periodicities of burning varying from every year to every fifteen years. The other area, located on soil of the Evesboro series. exhibited the effects of annual burning for periods ranging from one to fifteen years. The data indicated that moderate burning treatments, that is, burning every four years or two annual burns, had much less effect on the soil than did annual burning for long periods. Moderate burning had the following effects on unincorporated organic matter: (1) the weight per unit area was slightly decreased, (2) the total thickness of the L layer was substantially reduced, (3) the thickness of the F and H layers was slightly decreased. (4) the proportion of area covered with forest-Floor material was appreciably reduced, and (5) the percentage of nitrogen and weight of nitrogen per unit of area were slightly The chemical and physical preperties of the reduced. mineral soil were not appreciably modified by moderate burning treatments. Annual burning for long periods caused: (1) almost complete destruction of the forest floor, with consequent exposure of mineral soil and loss of nitrogen contained in the unincorporated organic matter, (2) increases in pH, organic matter, nitrogen, exchangeable calcium, and exchangeable potassium in the A horizon, (3) a substantial decrease in rate of inflitration, (4) slight increases in field capacity and pore volume of the mineral soil, and (5) slight decreases in volume weight and air No appreciable change in capacity of mineral soil. phosphorus content as a result of this treatment could be detected. A consideration of the results leads to the following conclusions as to the effect of controlled burning on the soil characteristics investigated: (1) Moderate burning treatments benefit the mineral soil chemically and probably have favorable effects on the forest floor: (2) Annual burning for long periods has unfavorable effects on the forest floor but benefits the mineral soil chemically; and (3) Controlled burning is of little or no importance from the standpoint of the physical properties of the mineral soil.

BUTLER, G. G. 1956. The blueberry and cranberry industries in New Jersey. Circular 400:1-27, N. J. Dept. Agr., Trenton, N. J. (N)

CAMP, W. H. 1945. The North American Blueberries with notes on the other groups of Vacciniaceae. Brittonia 5:203-275. (R)

CANTLON, J. E. 1951. A preliminary investigation of the

Botany

- 4

influence of prescribed burning on soil water supplies in South Jersey. Amer. Cranberry Growers Assoc. Proc., pp.18-26. (D)

CANTLON, J. E. and M. F. BUELL. 1952. Controlled burning: its broader aspects. Bartonia 26:48-52. (N)

Location: General

Keywords: Vegetation; Hydrology; Soils; Animals

CHAPMAN, H. H. 1952. The place of fire in the ecology of pines. Bartonia 26:39-40. (R)

Location: General

Keywords: <u>Pinus</u> Reproduction

CHRYSLER, M. A. and J. T. EDWARDS. 1947. The ferns of New Jersey, including fern allies. Rutgers Univ. Press, New Brunswick, N. J. 201p. (D)

CLAUSEN, R. T. 1939. Contributions to the flora of New Jersey. Torreya 39:125-132. (D)

Location: General

Keywords: Pinus rigida serotina

CLEMENTS, F. E. 1934. The relict method of dynamic ecology. Jour. Ecology 22:39-68. (R)

CLUTE, W. N. 1914. An elfin wood. Amer. Bot. 20:14-15. (N)

COGGINS, H. L. 1902. The heart of the New Jersey Pine Barrens Cassinia 6:26-31. (N)

COMAN, C. W. 1892. Oak-land and pine-land belts and their relation to agriculture. Ann. Rept. State Geol. 1891:111-140, N.J. Geol. Surv., Trenton, N.J. (R)

COMANOR, P. L. 1968. Forest vegetation and the pollen spectrum: an examination of the usefulness of the R-value. Bull. N. J. Acad. Sci. 13(1):7-19. (D)

Location: Middle Branch Watershed, Lebanon State Forest

(8,9)

Keywords: Cedar Swamp; Pollen Profiles

Abstract: The recent pollen spectrum from Middle Branch Watershed and the profile resulting from the application of R values to his forest genera pollen spectrum do not support Potzger's (1952) hypothesis that the Pine Barrens area was a refugium for northern species during the time above the Picea - Abies levels of his profiles.

CONNOR, P. 1957. See ZOOLOGY citation.

COOPERATIVE EXTENSION SERVICE. 1969. List of New Jersey's biggest trees. Leaflet 440:1-7, N. J. Agr. Expt. Sta., New Brunswick, N. J. (D)

COTTRELL, A. T. 1930. Thinning white cedar in New Jersey. Jour. For. 28:1157-1162. (D)

COTTRELL, A. T. 1937. Unused South Jersey: its vast latent possibilities. Jour. Industry Finance 11(9):7-12. (N)

DIX, W. L. 1938. Trip of April 10 to the Pine Barrens of New Jersey. Torreya 38:99-100. (N)

Location: Cedar Bridge (18)

Keywords: <u>Corema; Pyxidanthera; Arctostaphylos; Hudsonia</u> ericoides; <u>Dendrium buxifolium</u> (Leiophyllum)

DOYLE, J. A. 1969a. Cretaceous angiosperm pollen of the Atlantic Coastal Plain and its evolutionary significance. Arnold Arbor. Jour. 50:1-35. (D)

DOYLE, J. A. 1969b. Angiosperm pollen evolution and biostratigraphy of the basal Cretaceous formations of Maryland, Delaware and New Jersey. Geol. Soc. Amer. Abstr. Program 1:51. (A)

ECK, P. and N. F. CHILDERS (eds.). 1968. Blueberry culture. Rutgers Univ. Press, New Brunswick, N. J. (N)

EHRENFELD, J. G. and M. GULICK. 1981. Structure and dynamics of hardwood swamps in the New Jersey Pine Barrens: contrasting

patterns in trees and shrubs. American Journal of Botany 68(4):471-481. (D)

Location: Muskingum Brook (15); Clark Branch (14); Wesickaman (15); Friendship Creek (7); Hampton (24)

Keywords: Biomass; Density; Age Structure; Dominance Patterns; Flooding Gradients

Abstract: The biomass, density, age structure and dominance patterns of the tree and shrub populations in hardwood swamps of the New Jersey Pine Barrens are described and contrasted with each other. The total biomass of individual swamps ranges from 92,000 kg/ha to 194,000 kg/ha, depending on the age of the stand. These biomass values are similar to those reported for southern hardwood swamps. The Pine Barrens swamps are distinguished by very large populations of ericaceous and other shrubs, which range up to 13% of the total aboveground biomass. The tree populations, composed principally of Acer rubrum, Nyssa sylvatica and Magnolia virginiana, are even-aged: Acer is strongly dominating, with a minimum of 73% of the biomass, and species richness the availability of different is associated with microhabitats. The shrub populations, by contrast, are all-aged, with the dominance patterns among the species and the stand biomasses varying with the degree of flooding of the stand. Differences in size and growth rate among the shrub species parallel their evident response to the flooding gradient. The shrub stratum has lower species richness than the comparable southern swamps and floodplains, but ranges up to the higher biomass values.

ELMER, C. E. 1874. Forest fires and the means for diminishing or preventing them. Appendix, First Ann. Rept.:62-64, N. J. State Bd. Agr., Trenton, N. J. (N)

EPSTEIN, C. M. and G. SAWHILL. 1977. Changes in the ground cover of a New Jersey Pine Barrens woodland resulting from spray irrigation of sewage effluent. Bull. N. J. Acad. Sci. 22:6-11. (D)

Location: Pomona (39)

Keywords: Oak-Pine Forest; Pitch Pine Lowland Forest; Biomass Response

Abstract: The construction of a 150,000 GPD aerobic-treatment plant and effluent sprayfield followed by three years of effluent irrigation has greatly altered the ground cover composition of a New Jersey Pine Barrens oak-pine forest and pitch pine lowland forest. The original canopy, ground cover and forest soil were removed from nine 6 by 207 m areas, and chlorinated effluent sprayed into these areas and adjoining woodlands. The volume of effluent increased from 25 to 369 mm/month. The original ground cover plants were replaced by sedges (Carex sp., Scirpus rubricosus), grasses (Digitaria sp., Panicum sp., Andropogon virginicus, Phragmites communis), rushes (Juncus effusus), reeds (Typha latifolia) and various forbs (Phytolacca americana, Erechtites hieracifolia, Solanum nigrum, Solidago spp., <u>Viola</u> <u>lanceolata</u>, and <u>Rumex</u> <u>acetosella</u>). These varieties replaced most of the commonly occurring native ground cover species present prior to construction and spray irrigation (Pteridium aquilinum, Kalmia angustifolia, Gaultheria procumbens, Gaylussacia baccata, G. frondosa. and <u>Vaccinium</u> vacillans). The ground cover became lusher and larger with effluent irrigation than in non-irrigated woodlands.

EPSTEIN, C. M., M. L. WEEKS and G. SAWHILL. 1976. The effects of land application of effluent on woodland communities of the New Jersey Pine Barrens. Bull. N. J. Acad. Sci. 21:21. (A)

Location: Pomona (39)

Keywords: Sewerage; Species Compositions; Oak-Pine Forest; Pitch Pine Lowland Forest

Abstract: The composition and structure of "Pine Barrens" woodland communities has, over a four year period, been altered due to the excessive application of sewerage effluent and to the faulty construction of the effluent sprayfield. The sprayfield is located in an Oak-Pine Forest on the Downer loamy sand only in its higher elevations. Most of the sprayfield is either in an Oak-Pine Forest on the Hammonton loamy sand at intermediate elevations or in a Pitch Pine Lowlands Forest on the Atsion sand at lower elevations. Greater, deeper sunlight penetration resulted from removal of vegetation and upper soil horizons during the installment of the nine, parallel 10 X 700 foot, rectangular plots which make up the sprayfield and from subsequent moving of these plots. Non-woodland species, typical of lake margins and early old field succession, "invaded" the sprayfield and spread into the surrounding Oak-Pine Forest, and, to a lesser extent, Pitch Pine Lowland forming five zones following the change from high sunlight, high dosage conditions to "normal" woodland conditions: 1) Typha latifolia, Phragmites australis, Scirpus eriophorum, and Juncus effusus dominate the standing water where dosage sunlight are greatest; 2) Several grass genera and (Panicum, Digitaria, Andropogon) and the sedge Carex scoparia dominate the nearby drier areas; 3) Erechites hieraicifolia, Phytolacca americana, Solanum nigrum and Scirpus eriophorum dominate drier, shadier areas adjacent to the woodland margins; 4) Vegetation characteristic of Oak-Pine Forests and Pitch Pine Lowlands occurs with comparable numbers of <u>Erechites hieraicifolia</u>, <u>Phytolacca</u> <u>americana</u> and <u>Solanum nigrum</u>; 5) Characteristic Oak-Pine and Pitch Pine Lowland Forests occur undisturbed beyond the spray radius.

EVANS, A. W. 1935. The Cladoniae of New Jersey. Torreya 35:81-109. (D)

EVANS, A. W. 1938. The Cladoniae of New Jersey - supplement. Torreya 38:137-149. (D)

EVANS, A. W. 1940. The Cladoniae of New Jersey - second supplement. Torreya 40:141-165. (D)

EVERT, D. S. 1957. <u>Dionaea</u> transplants in the New Jersey pine barrens. Bartonia 29:3-4. (D)

Location: Oceanville Bog (40); Webbs Mill (9,10)

Keywords: <u>Chamaecyparis</u> <u>thyoides</u>; <u>Schizaea</u> <u>pusilla</u>; <u>Lycopodium</u> <u>carolinianum</u>; <u>Pinus</u> <u>rigida</u>; <u>Sarracenia</u> <u>flava</u>; Bog Forests

EVERT, D. S. 1969. Ferns of the Pine Barrens. Plants Garden 25:29-30. (N)

FABLES, D. G. 1948. Field trip reports. April 4, 1948. Pine Barrens. Bull. Torrey Bot. Club 75:582. (N)

Location: <u>Sim Place</u> (26); West Plains (17)

Keywords:	Corema	<u>conradii</u> ;	<u>Pinus</u>	<u>echinata;</u>	Carex
<u>umbellata</u> ;	Pyxi	danthera	barbulata	a; <u>Cha</u>	maedaphne
<u>calyculata</u> ;	Epigaea	<u>repens</u>			

FABLES, D. 1960. Plant succession in the New Jersey Pine Barren wetlands. Bull. N. J. Acad. Sci. 5(1):9. (A)

Location: General

Keywords: Flora

Abstract: The ponds are universally shallow with almost uniform depth of 15 in. to 20 in. At first they are invaded by green algae, subsequently by Floating Heart,

White Water Lily and Yellow Pond Lily. Following this sedges of several species appear: Dulichium arundinaceum, Rhynchospora inundata, Eleocharis trichostata and Cladium mariscoides. Subsequently, in some instances, Willow-herb Crowding out from shore at a later time are occurs. Vaccinium corymbosum and V. atrococcum as well as Kalmia angustifolia. With the gradual filling in of the ponds by decaying leaves, the Pitch Pine becomes an important invader rather than Red Maple or Coast White Cedar as one might expect. The savanah-like areas are fading rapidly from the New Jersey scene. Witmer Stone (1910) describes extensive stands of sedge-grass bordering the river courses. Destruction of many of these is traceable to cranberry culture. Prolonged summer drought during the past decade seems to have favored elimination of the savanah-like areas. They are characterized by Abama, Tofieldia and Lophiola, but as the land becomes drier invasion by Red Maple, Coast White Cedar and Tall Blueberry occurs. Considerable time was spent in search of evidence to support the generally accepted idea that hardwood forests (namely Red Maple) supplant Coast White Cedar. Thus far, no direct evidence has been found which substantiate this claim. Where Coast White Cedar remains uncut the dark stands seem to preclude the dominance of hardwoods.

FABLES, D. 1961. Caesarian flora and fauna: 20 "lost" plants. Bartonia 31:7-10. (D)

FABLES, D. 1962. Caesarian flora and fauna. Bartonia 32:7-14. (D)

FAIRBROTHERS, D. E. 1979. Endangered, threatened and rare vascular plants of the Pine Barrens and their biogeography. Chapter 22 <u>In</u> Forman, R. T. T. (ed.). Pine Barrens: ecosystem and landscape. Academic Press, New York. pp.395-405. (R)

Location: General

Keywords: Flora

Abstract: Botanical explorations made over the course of 230 years in New Jersey and the Pine Barrens provide an excellent opportunity to trace floristic changes, including introductions, rare species, and species threatened with extinction. Species have become rare in the Pine Barrens as a result of both natural events and human activities. Approximately 580 native species and 270 introduced species grow within the region; thus, one-third of the present flora has been introduced. Five species are endemic to the Pine Barrens. Seventy-one of the 580 native species are classified as rare, endangered, threatened or undetermined. Thus, 12% are in jeopardy, in contrast to 10% for the United States and 8% for all of New Jersey. Of the species in jeopardy, 55% have southern geographical affinities. Thus, the Pine Barrens is a significant region within both the state and the nation, with respect to the number of species in danger of extinction.

FAIRBROTHERS, D. E. and M. Y. HOUGH. 1973. Rare or endangered vascular plants of New Jersey. N. J. State Museum Sci. Note 14:1-53, Trenton, N. J. (D)

Location: General

Keywords: Flora

FAIRBROTHERS, D. E., E. T. MOUL, A. R. EFFBACH, D. N. RIEMER and D. A. SCHALLOCK. 1965. Aquatic vegetation of New Jersey. Extension Buil. 382:1-107, N. J. Agr. Expt. Sta., New Brunswick, N. J. (D)

Location: General

Keywords: Species Keys; Ecology; Management Methods

FENTON, R. H. 1962. Forest Service research in New Jersey. Bull. N.J. Acad. Sci. 7:23. (A)

FENTON, R. H. 1964. Production and distribution of sweetgum seed in 1962 by four New Jersey stands. USDA For. Ser. Res. Note NE-18:1-6, Upper Darby, Pa. (D)

Location: Burlington County

Keywords: Reproduction; Seed Dispersal; <u>Liquidambar</u> <u>styraciflua</u>

FERGUSON, R. E. and C. E. MAYER. 1974. The timber resources of New Jersey. U.S.D.A. For. Serv. Res. Bull. NE-34:1-58, Upper Darby, Pa. (R)

FERREN, W. R., J. W. BRAXTON and L. HAND. 1979. Common vascular plants of the Pine Barrens. Chapter 21 <u>In</u> Forman, R. T. T. (ed.). Pine Barrens: ecosystem and landscape. Academic Press, New York. pp.373-393. (R)

Location: General

Keywords: Species Keys

Botany

Abstract: The common trees (19 species), shrubs (53 species) and some herbaceous plants (44 genera) of the Pine Barrens of New Jersey have been identified with the aid of keys. Additional descriptive information was provided for trees and shrubs in the form of illustrative figures.

FERREN, W. R., R. E. GOOD, R. WALKER and J. ARSENAULT. 1981. Vegetation and flora of Hog Island, a brackish wetland in the Mullica River, New Jersey. Bartonia 48:1-10. (D)

Location: Hog Island (33)

Keywords: Salinity; <u>Spartina patens; Spartina</u> <u>alterniflora; Distichlis spicata; Peltandra virginica;</u> <u>Phragmites australis; Typha angustifolia; Eleocharis</u> <u>parvula</u>; Floristic Transitions

Abstract: The vegetation and vascular flora of river and estuary systems of the Outer Coastal Plain of New Jersey have not been investigated extensively. In these systems three types of tidal wetlands occur: saltwater, brackish and freshwater. An unusual convergence of these three wetland types takes place in the Mullica River - Great Bay Estuary system of southern New Jersey. Saltwater species extend far upriver and freshwater species extend far downriver, converging in the narrow brackish water zone. The area of convergence is at Hog Island, an island of about 52 ha, located approximately 17 km upriver from the mouth of Island displays the estuary. Hog vegetational characteristics of each marsh type and supports narrowly restricted plants and plant associations. The floristic diversity is accompanied by floristic instability because the transition zone is subjected to periodic drastic changes in salinity which eliminate some species but provide suitable habitats for others. in contrast to the almost annual change in the flora because of the presence or absence of some species of peripheral occurrence, other changes occur gradually and represent a change in the relative frequency of various species. In example, an emergent, nonpersistent estuarine wetland dominated by a species with freshwater affinities is being replaced by an emergent, persistent estuarine wetland dominated by a species with saltwater affinities.

FISKLIN, T. J. and J. D. MONTGOMERY. 1971. See GENERAL REFERENCES citation.

FLORER, L. E. 1972. Palynology of a postglacial bog in the New Jersey Pine Barrens. Bull. Torrey Bot. Club 99:135-138. (D)

Location: Oswego River (25)

Keywords: Pollen Records

Abstract: Pollen analysis of a section of peat from a bog in a meander sear in the Oswego River, New Jersey, indicates that pine-oak communities have dominated the vegetation of the Pine Barrens since 10,000 B.P. With the exception of minor amounts of spruce pollen, evidence of boreal or southern broadleaf communities in the Pine Barrens was not found in the pollen record of the Oswego River site.

FOGG, J. M. 1934. <u>Lilaeopsis</u> <u>chinensis</u> in southern New Jersey. Bartonia 16:51-56. (D)

FOGG, J. M. 1935. <u>Lophotocarpus</u> <u>spongiosus</u> in Salem County, New Jersey. Bartonia 17:21-22. (D)

FOREST PARKS RESERVATION COMMISSION. 1906-1915. Annual Reports for years 1905-1914. Trenton, N. J. (R)

Location: General

Keywords: Forest Management; Forest Inventories; Forest Types; Fire; Maps.

FORMAN, R. T. T. 1979. Common bryophytes and lichens of the New Jersey Pine Barrens. Chapter 23 <u>In</u> Forman, R. T. T. (ed.). Pine Barrens: ecosystem and landscape. Academic Press, New York. pp.407-424. (R)

Location: General

Keywords: Fire; Soil Moisture

Abstract: Bryophytes and lichens are exceptionally prominent in Pine Barrens ecosystems, yet ecologically are little known, with even dominant species rarely recognized. Eight of the most common mosses, three liverworts, and six lichens are illustrated and briefly described to aid in field recognition. Common species in cedar and hardwood swamps are several Sphagnum species, Odontoschisma Dicranum flagellare, D. prostratum, Leucobryum spp., scoparium, Pallavicinia lyellii, Cladonia calycantha, С. bacillaris, <u>C</u>. incrassata, <u>C</u>. santensis, <u>C</u>. squamosa, <u>C</u>. cristalatella, and C. conjocraea. In the pine and oak uplands, common species are: <u>Polytrichum juniperinum</u>, Dicranum scoparium, D. flagellare, Leucobryum albidum, <u>Ceratodon</u> purpureus, <u>Cladonia squamosa</u>, <u>C</u>. <u>cristatella</u>, <u>C</u>. <u>grayi, C</u>. <u>uncialis</u>, <u>C</u>. <u>subtenuis</u>, <u>C</u>. <u>atlantica</u>, <u>C</u>. <u>C. chlorophaea, C. clavulifera,</u> <u>C</u>. sylvatica, caroliniana, <u>Parmelia</u> <u>rudecta</u>, and other foliose and crustose lichens. With increasing fire frequency, bryophyte communities increased in cover and in diversity of common species, but decreased in total diversity. With increasing soil moisture, the same patterns were observed, although with a spectacular increase in cover and more variability in diversity. Species composition changes also were marked, and overall bryophyte and vascular plant communities appear to change differently but equivalently along environmental gradients. The bryophyte community of the dwarf Pine Plains woodland is the most depauperate, although the dominant species, <u>Dicranum</u> condensatum, is the species most favored by fire.

FORMAN, R. T. and R. BOERNER. 1981. Fire frequency and the Pine Barrens of New Jersey. Bull. Torrey Bot. Club 108:34-50. (D)

Location: General

Keywords: Meteorology; Fire - Human Effects

Abstract: State fire records and literature citations were examined to estimate both regional fire frequency and point fire frequency. The number of annual wildfires in the 550,000 hectare Pine Barrens has remained at approximately 1100 since 1940 when fire control became effective. The total area burned annually dropped sharply from about 22,000 ha during 1906 - 1939 to 8,000 ha in the past four decades. Extensive wildfires of 8,000 - 16,000 ha each are common. Since 1838, about every two decades on the average, ten percent or more of the predominant pine and oak forest burns in a single year (50,000 ha). An average point in the pine and oak forest burns currently at about 65 year intervals, compared with 20 year intervals earlier this century. The number of wildfires in the region correlates linearly with the number of dry months in a year. However, the area burned annually is constant with up to four dry months during the January - September period; both average and variability of area burned increases with five or more dry months. The results suggest the upland Pine Barrens are a mosaic of fire-caused patches at two levels of scale: a fine-grained scale of small (averaging 6 ha) young patches imprinted on a coarse-grained scale of large (several tens of ha), variable-sized patches more than four decades old. The drop in point fire frequency favors (a) non fire-adapted populations, (b) hardwoods swamp replacing cedar swamp, and (c) loss of the coarse-grained landscape mosaic.

FOX, H. 1949. On the occurrence of <u>Franklinia</u> in Cape May County, New Jersey. Bartonia 25:69. (D) FRASCO, B. and R. E. GOOD. 1976a. Cone, seed and germination characteristics of several pitch pine populations. Bull. N. J. Acad. Sci. 21:18. (A)

Location: General

Keywords: Pinus rigida; Cone Opening Temperatures

Abstract: Cone, seed and germination characteristics were studied in several pitch pine (Pinus rigida Mill.) populations from the Pine Barrens of New Jersey. Trees were divided into four populations based on growth form and cone serotiny: Plains closed cone, Barrens open cone, Barrens closed cone. and Barrens intermediate cone. Approximately 10 ripe first year cones were collected from each of 10 trees from each population. Length, width and weight measurements were made for each cone as well as temperature and time requirements for cone opening. There appears to be significant differences in cone size and weight, as well as differences in temperature requirements for cone opening among the four populations with the Plains requiring the greatest time and temperature. The number of seeds per cone, seed size and weight, and seed germination percentage from each population have also been determined.

FRASCO, B. and R. E. GOOD. 1976b. Cone, seed and germination characteristics of pitch pine (<u>Pinus rigida</u> Mill.). Bartonia 44:50-57. (D)

Location: West Plains (17); Lebanon State Forest (8,9)

Keywords: Serotiny; Fire

Abstract: Cone and seed characteristics of the four visually distinctive pitch pine groups (Barrens open cone, Barrens intermediate cone, Barrens closed cone, Plains cone) were significantly different for most closed characters studied. The groups differed mainly in regard to cone weight but also differed in cone length and width. Cone size and weight were not correlated with number of seeds per cone. Each of the three populations with closed cones had a different minimum temperature for maximum cone Plains closed cones required more heat to induce opening. opening than Barrens closed cones. Plains seeds did not germinate as quickly as farrens seeds. It is concluded that significant variation in cone and seed characters exist in these Plains and Barrens populations. Fire is generally regarded as the major selective force favoring serotinous populations.

FRAZEE, V. L. 1935. Trip of April 7. Torreya 35:72. (N)

Location: Warren Grove (26)

Keywords: <u>Pyxidanthera</u>; <u>Dendrium</u> (<u>Leiophyllum</u>); <u>Leucothoe</u>; <u>Orontium</u>

FRAZEE, V. L. 1949. Field trip reports. Bull. Torrey Bot. Club 76:367-369. (N)

Location: Sim Place (26); West Plains (17)

Keywords: <u>Corema</u> <u>conradii</u>; <u>Pyxidanthera</u> <u>barbulata</u>; <u>Hudsonia</u> <u>ericoides</u>; <u>Dendrium</u> <u>buxifolium</u> (<u>Leiophyllum</u>); <u>Epigaea</u> <u>repens</u>

FURGESON, R. H. and C. F. MAYER. 1974. The timber resources of New Jersey. U.S.D.A. For. Serv. Res. Bull. NE-34:1-58, Upper Darby, Pa. (R)

GASKILL, A. 1906. Why prairies are treeless. Proc. Soc. Amer. For. 1:158-178. (N)

GASKILL, A. 1911. Forest fires of 1910. For. Park Reserv. Comm. N. J. Sixth Ann. Rept.: 16-50, Trenton, N. J. (R) SEE Forest Parks Reservation Commission 1906-1915.

GASKILL, A. 1913. Forest planting in New Jersey. Dispatch Printing Co., Union Hall, N. J. 31p. (N) See FOREST PARKS RESERVATION COMMISSION 1906-1915, BOTANY Citation.

GASKILL, A. 1921. Report of the state forester. The Plains. N. J. Dept. Conserv. Develop. Ann. Rept. 1921:53-70, Trenton, N. J. (R)

GIFFORD, J. 1895a. A preliminary report on the forest conditions of South Jersey. Ann. Rept. State Geol. 1894:245-286, N. J. Geol. Surv., Trenton, N. J. (R)

GIFFORD, J. 1895b. Autumn meeting of the N. J. Forestry Association. Forest Leaves 5:92-93. (N)

GIFFORD, J. 1896. Report on forest fires for the season 1895. Ann. Rept. State Geol. 1895:157-182, N. J. Geol. Surv., Trenton, N. J. (R) GIFFORD, J. 1900. Forestral conditions and silvicultural prospects of the coastal plain of New Jersey. Ann. Rept. State Geol. 1899:233-318, N. J. Geol. Surv., Trenton, N. J. (R)

GILL, D. E. 1975. Spatial patterning of pines and oaks in the New Jersey Pine Barrens. Jour. Ecology 63:291-298. (D)

Location: Plains (17); Wharton State Forest (24)

Keywords: <u>Pinus rigida; Quercus marilandica; Quercus</u> <u>prinus; Pinus echinata</u>; Plains; Upland Forest; Soil Gradients

Abstract: Pitch pine has strikingly different spatial patterns in the two localities. In the Plains, pitch pine exhibits uniform spacing within clumps. In contrast, Wharton Tract pitch pines were clumped significantly. Shortleaf pines in the Wharton Tract were as strongly clumped as the pitch pines; however, the clumps of the two pine species were significantly overlapping. The dispersion patterns of blackjack oak in the two sites were similar: very large clumps (400 m-sq.) with random patterns within clumps. The fact that patterns of clumping of pitch pine in the two sites are very different suggests that soil heterogeneity probably underlies the gross structure of the two forests. Certainly the large-scale gradient in density of pitch pines in the Plains is best explained by a gradient in soil conditions because no correlated change in the species compositions across the grid was observed. Although previous empirical and experimental efforts to demonstrate chemical differences in the soils of the Plains and neighboring tall forest which would explain the stunted growth of the Plains vegetation have failed or remain controversial; unfortunately, none of the previous investigations documented the microgeographical variation in soil chemistry on the scale of the guadrats, gradients or clump sizes measured in this investigation.

GIVNISH, T. 1971. A study of the New Jersey Pine Barrens Cedar Swamps. Princeton Univ., Princeton, N. J. 82p. (D)

Location: General

Keywords: Hydrology; Geology; Water Chemistry; Vegetation; <u>Chamaecyparis</u> thyoides

Abstract: We studied seventeen transect lines at nine sites. Along each transect the team mapped plant species as a function of such environmental gradients as water table depth, light intensity, peat depth, pH and chemical groundwater makeup. Cation concentrations determined included sodium, potassium, calcium, magnesium and iron.

Samples were also analyzed for chloride and silicia content. We also studied plant banding on hummocks. Rising as much as three feet above the generally low relief of the swamp floor, these convex mounds of sphagnum moss and peat represent the sharpest gradients of groundwater depth, evaporative potential and chemical composition to be found within the swamp. Water table depth stongly controls the dissolved oxygen gradient in partially saturated peat. Below the water table, the metabolic processes of bacteria involved in peat decomposition and humification rapidly exhaust oxygen reserves. While the principal re-oxygenating process is diffusion toward wetted surfaces, diffusion transport is far exceeded by biological demand. Atlantic white cedar does not possess air channels in its root system. Root cell metabolism, and hence tree growth and survival, are controlled by water table levels through its effect on soil oxygen content. As a result, water table level is a sere-maintaining factor for savannas, sphagnum and other treeless lowlands. bogs, We found chemical concentrations in the peat waters of sites in the Pine Barrens proper to have seemingly little effect on species distributions. Swamp species were found to be differentially adapted to low and moderate salinities induced by salt water intrusion. Cedar growth was stunted by relatively low salt concentrations; all swamp plants perished following an intrusion by bay water (11,000 ppm chloride).

GIVNISH, T. 1981. Serotiny, geography and fire in the Pine Barrens of New Jersey. Evolution 35:101-123. (D)

Location: General; Plains (17,26,27)

Keywords: <u>Pinus</u> <u>rigida</u>; Gene Flow Hypothesis; Clinal Variation; Selection Hypothesis

Abstract: Evidence from 274-vegetation samples of pitch pine in the central Pine Barrens of New Jersey suggests that local fire frequency plays a predominant role in setting local levels of serotiny, contrary to an earlier suggestion by Ledig and Fryer (1972). Data from transect studies show that gene flow from the Pine Plains, an area of fire-swept pygmy forests with a high incidence of serotiny, is not important in setting the frequency of serotiny in other Barrens areas more than 3-5 km away. Significant differentiation occurs between frequently burnt upland sites and rarely burnt lowland sites less than 100 m apart. 1 analyzed the relation between serotiny and fire frequency in upland forests by constructing of inferred fire frequency from an ordination of 168 vegetation samples and 14 tree species. Serotiny correlates in a highly significant manner with the inferred fire frequency. After using this relation to remove the effects of differential fire history across

sites at various distances from the Plains, I found gene flow to have a significant effect on the frequency of serotiny only within 2.5-3.0 km of the Plains. These data are related to a model that predicts fire frequency should increase from the edge to the center of the Pine Barrens, based on the premise that the sands underlying the Barrens are the ultimate cause of frequent fires there. This model is validated by an analysis of the geographic distribution of oak- and pine-dominated forests in the Pine Barrens, using the fact that arborescent oaks are less fire-tolerant than pitch pine. As expected, the inferred frequency of fires is greatest in the broadest gap between the firebreaks caused by large rivers and swamps in the Barrens. The Pine Plains occur in the largest area free of major barriers to The rarity of serotiny on the northern Coastal Plain fire. and in the hybrid zone between pitch pine and pond pine may physiographic constraints on fire also result from frequency, and appears to be a consequence of the low incidence of fires expected near the geographic limits of Coastal Plain soils. In light of data suggesting а selective advantage of serotinous trees following wildfires, | propose a model whereby serotinous and non-serotinous forms can be maintained in a population. This analysis relates fire frequency to the fraction of seeds dispersed to a burnt patch by trees within that patch; the lower the frequency of fires, the fewer are the number of patches with enough pitch pine to saturate the seedbed available after a fire within that patch, and the greater the reproduction within the patch by non-serotinous trees outside the patch. Highly similar patterns of seedling establishment may partly explain the high degree of non-overlap in the ranges of serotinous species or geographic variants of Pinus. The association of serotinous Pinus and Cupressus with highly infertile soils suggests that soil infertility may favor serotiny by dwarfing the vegetation and making it more arid, thus favoring fires, and by increasing the advantages of seeding into an ashen, fertilized seedbed. Throughout, the synergistic effects of fire, soil and physiography on serotiny are emphasized.

GOLDSTEIN, R. F. 1973. See GEOLOGY AND SOILS citation.

GOLDSTEIN, R. F. and H. L. COUSMINER. 1973. See GEOLOGY AND SOILS citation.

GOOD, R. E. and N. F. GOOD. 1975. Growth characteristics of two populations of <u>Pinus rigida</u> Mill. from the Pine Barrens of New Jersey. Ecology 56:1215-1220. (D)

Location: West Plains (17); Lebanon State Forest (8,9)

Keywords: Germination; Seedlings; Temperature Responses;

Biomass; Population Differences

Abstract: The Outer Coastal Plain of New Jersey is largely dominated by pitch pine (Pinus rigida) forests. Most of the area supports trees of normal stature (Barrens) but fairly extensive areas of pygmy forest (Plains) also are present. We compared germination and growth characteristics of two populations representing these types. Seeds derived from trees of the contrasting forms were arown under greenhouse-nursery and phytotron conditions for periods up to 5.5 years. Height, growth form and biomass comparisons Significant height differences were found in were made. both studies while significant biomass differences were found primarily in the greenhouse-nursery study. Where significant differences existed, Plains progeny were shorter and lighter than their Barrens counterparts. Height and biomass differences were greater in older plants but statistical differences were present in seedlings less than 1 year old. Plains progeny also included a larger percentage of poor, shrubby growth forms and were markedly more precotious in regard to cone production. We conclude that inherent characteristics of Plains trees, whether physiological or genetic, contribute in part to the stunted nature of the Plains.

GOOD, R. E. and N. F. GOOD. 1976. Growth analysis of pitch pine seedlings under three temperature regimes. For. Sci. 22:445-448. (D)

Location: Lebanon State Forest (8,9)

Keywords: Pinus rigida; Allometry; Biomass Distribution

Abstract: Pinus rigida seedlings were grown under three temperature regimes (17/11 C, 26/23 C, 32/29 C) in a phytotron for 14.5 months. Heights of the three groups were virtually identical at the end of this period although cool temperatures initially retarded seedling development. Biomass of both the cool and warm temperature regime plants was approximately one-half that of the moderate temperature regime plants at 14.5 months. Cool temperatures depressed needle biomass most while warm temperatures depressed root biomass most. Allometric analysis indicated similar relative growth rates of organs at the warm and cool temperatures but dissimilar proportions of stem, root and needle. Despite biomass depression at warm and c001 temperatures, pitch pine grew relatively well at unfavorable temperatures compared to other conifers.

GOOD, R. E., N. F. GOOD and J. W. ANDRESEN. 1979. The Pine Barren Plains. Chapter 16 <u>In</u> Forman, R. T. T. (ed.). Pine Barrens: ecosystem and landscape. Academic Press, New York. Botany

pp.283-295. (R)

Location: Plains (17,26,27)

Keywords: <u>Pinus</u> <u>rigida</u>; Fire; <u>Pyxidanthera</u> <u>barbulata</u>; Adaptive Hypothesis

Abstract: Three areas totalling approximately 4950 hectares (12,400 acres) of pygmy pine forest or "Plains" occur within the Pine Barrens of New Jersey and are dominated by pitch pine (Pinus rigida) 3 m (10 ft) high and shrubby oaks (Quercus marilandica, Q. ilicifolia). No plants are endemic to the Plains, but several species, such as pyxie moss (Pyxidanthera barbulata), broom crowberry (Corema conradii), and bearberry (Arctostaphylos uva-ursi), are more abundant than in the Barrens. Lengthy seed viability, asynchronous germination, and frequent habitat disturbance are suggested as important in the success of pyxie moss. Pitch pine has few seedlings but has many old root crowns, producing numerous young stems; sprouting from root crowns is important in recovery following fire. High fire frequency is considered the most significant factor in the development of the Plains vegetation. However, the roles of genetic and physiological factors also are considered important in its perpetuation. Plains pitch pine has almost only serotinous cones, appears to be slower growing, and is more precocious in seed production than typical Barrens pitch pine. The Plains, along with other pygmy conifer forests, are regarded as a product of selection for characters enhancing survival under severely limiting environmental conditions, such as frequent fires and (or) unfavorable soil. These conditions prevent the successful both normal-sized forests and other establishment of vegetation types such as low shrubland or grassland. Thus, Plains trees will remain dwarf even if fire is the eliminated.

GURIES, R. P. and F. T. LEDIG. 1982. Genetic diversity and population structure in pitch pine (<u>Pinus rigida</u> Mill.). Evolution 36:387-402.

Location: Lebanon State Forest (8,9); West Plains (17); East Plains (26)

Keywords: Allozymes; Genetic Distance; Population Differentiation

Abstract: Genic diversity and the organization of genetic variability in pitch pine were examined in 11 populations across the species range. Pitch pine is genetically variable; 76.2% of the loci studied were polymorphic and the average individual heterozygosity was 14.6%, but this is less than that exhibited by several other woody species.

Ę

The contrast may reflect differences among species in their evolutionary history, or may be an artifact relating to the choice of enzyme systems analyzed. Only a small percent of the observed genic diversity in pitch pine appears to be interpopulation, the remainder is due to differences between individuals within populations, in agreement with results for other tree species. Central populations seem to be more variable than those near the species border. An isolated population at the northern extreme of the species range has a heterozygosity of 13.8% and an average of 15.0% for central populations. The dwarf forest populations of the New Jersey Pine Plains are essentially identical in genic constitution to tall forest of the New Jersey Pine Barrens, at least for the allozyme loci we sampled. Whatever factors are responsible for the dwarf stature of these populations, they have not resulted in detectable changes in allozyme frequencies among populations. In general, results of allozyme analysis are not in agreement with previously reported patterns for morphological and growth traits, emphasizing the need to sample several types of loci to adequately understand the genetic structure of populations.

GRAY, T. C. and J. J. GROOT. 1966. Pollen and spores from the marine Upper Cretaceous formations of Delaware and New Jersey. Palaeontographica B117:114-134. (D)

GROOT, J. J. et al. 1961. See GEOLOGY AND SOILS citation.

HANKS, J. P. 1971. Secondary succession on the inner coastal plain of New Jersey. Bull. Torrey Bot. Club 98:315-321. (D)

Location: Bordentown (all sites within 24 miles)

Keywords: Floristics; Life-form; Vegetation Dominance; Vegetation Cover; Soils

Abstract: Old field succession on the inner coastal plain of New Jersey was investigated in one- to two-year-old fields and through the forest stage. The number of introduced species decreases through older age-groups. The number of native species shows a reciprocal increase through older age-groups. One- to two-year-old fields are dominated by Conzya canadensis and Anthemis arvensis. Tento 15-year-old fields are dominated by Solidago juncea and Andropogon virginicus. Rubus spp. are the most important shrubs in the 10- to 15-year-old fields. The 25- to 40-year-old fields are young forests, dominated by Liquidambar styraciflua and Acer rubrum. The forest stands are dominated by Fagus grandifolia, Liriodendron tulipifera and Acer rubrum. The area will probably support a mixed beech-oak forest given a suitable period of time for

stabilization. Selected soil characteristics including pH, organic matter, magnesium, phosphorus, calcium, and potassium content differed among successional age-groups. These differences are almost certainly the result of agricultural practices on the inner coastal plain. A considerable interrelationship among land use history, soil parameters, and old field succession exists on the area.

HANKS, S. L. and D. E. FAIRBROTHERS. 1969. Habitats and associations of <u>Opuntia</u> <u>compressa</u> (Salisb.) Macbr. in New Jersey. Bull. Torrey Bot. Club 96:592-596. (D)

Location: Atsion (24); Mays Landing (38); Pleasant Mills (24)

Keywords: Ecological Variability; Soil Nutrients; Importance Value Index

Abstract: The study describes ecological variation found in eleven New Jersey populations of <u>Opuntia compressa</u> (Salisb.) Macbr. Ecological and pedological parameters are evaluated and an Importance Value Index was determined for the ecological data. Ecological data indicate that the occurrence of <u>O</u>. <u>compressa</u> is not associated with the presence of any one species or group of species. The soil data indicate no positive correlation between amounts of minerals and the presence of <u>O</u>. <u>compressa</u>.

HARKNESS, B. 1932. Plant notes from the New Jersey Pine Barrens. Nat. Hort. Mag. 11:34-36,50. (R)

HARPER, R. M. 1918. A sketch of the forest geography of New Jersey. Bull. Geogr. Soc. Philadelphia 16:107-125. (D)

HARSHBERGER, J. W. 1913. The excursion of the international phytogeographers about New York City. Amer. Geogr. Soc. Bull. 45:847-848. (N)

HARSHBERGER, J. W. 1914. Plant life seen between Philadelphia and Atlantic City. Old Penn Weekly Rev. (Univ. Pa.), April 25.

HARSHBERGER, J. W. 1916. The vegetation of the New Jersey Pine Barrens: an ecological investigation. Christopher Sower Co., Philadelphia, Pa. (D)

Location: General

Keywords: Physiography; Soils; Geography; Plains; Pinus

....

rigida Reproduction; Community Types

HARSHBERGER, J. W. 1917. The New Jersey Pine Barrens. Jour. Amer. Museum Nat. Hist. 17:244-252. (D)

HARSHBERGER, J. W. Undated. American heaths and pine heaths. Brooklyn Bot. Gardens Memoirs 1:175-186. (R)

HARSHBERGER, J. W. 1925. The differentials effective in the distribution of plants in the coastal plain. Science 61:529-531. (R)

HART, R. 1976. Revegetation of a 70 year old sandpit in southern New Jersey. Bartonia 44:37-43. (D)

Location: Downer (21)

Keywords: Succession; Soil Development; Water Table; <u>Pinus rigida; Acer rubrum; Hypericum canadense;</u> <u>Andropegon scoparius; Panicum virgatum;</u> Soil Chemistry

Abstract: Notably absent from the pit are the introduced ruderals usually present in recently disturbed sites. The necessary seed source is not lacking because these weeds are abundant in adjacent roadsides and fields. The sandpit does not differ in pH or nutrient content from these adjacent sites, and it seems most likely that establishment of these plants can not occur in the shifting dry sands of the newly abandoned pit. However, most species in the pit do not establish until the sand is stabilized by the roots of Panicum virgatum and various trees. Yet even in these stabilized areas, introduced weeds are absent. Almost all plants present are typical native Coastal Plain species. It is encouraging that sandpit operations, unlike much other commercial mining, do not permanently scar the landscape. In less than half a century the regional vegetation has moved in and completely covered the area.

HASTINGS, G. T. 1931. Week end of September 25-27. Torreya 31:179-182. (N)

Location: West Plains (17)

Keywords: Flora; Soils; <u>Corema</u>; <u>Pinus rigida</u>; <u>Hudsonia</u> <u>ericoides</u>; <u>Leiophyllum</u>; <u>Schizaea</u>; <u>Drosera</u>

HAZEN, J. F. and O. M. WOOD. 1935. Animal damage in relation to size of planting stock. Allegheny For. Expt. Sta. Tech.

Note 4:1-4, USDA For. Serv., Upper Darby, Pa. (D)

HEUSSER, C. J. 1979. Vegetational history of the Pine Barrens. Chapter 12 <u>In</u> Forman, R. T. T. (ed.). Pine Barrens: ecosystem and landscape. Academic Press, New York. pp.215-227. (R)

Location: General

Keywords: Palynology; Geology; Quaternary Vegetation; Vegetation Origin; Chronosequence

Abstract: Some taxa in the vegetation of the Pine Barrens occupied the Coastal Plain during Cretaceous time, while the remainder are Tertiary or younger in age. The development of the Coastal Plain by marine and fluvial processes during and since the Cretaceous has influenced the past vegetation greatly. The major changes influencing the plant communities occurred during Quaternary time. Boreal forest species appear to have been prevalent in the region in late galcial time. Oaks and pines reinvaded subsequently, although the time of establishment of the present species is speculative. Atlantic white cedar appears to be a relatively recent arrival. The plant record shows many gaps in time, and future investigations should include Quaternary fossils of continental plants in marine sediments.

HICKMAN, J. C. and J. A. NEUHAUSER. 1978. Growth patterns and relative distribution of <u>Chamaecyparis</u> thyoides and <u>Acer</u> rubrum in Lebanon State Forest, New Jersey. Bartonia 45:30-36. (D)

Location: Lebanon State Forest (8,9)

Keywords: Ecology; Logging; Slash Burning; Seedling Establishment

HOLLICK, A. 1892. Paleobotany of the yellow gravel at Bridgeton, New Jersey. Bull. Torrey Bot. Club 19:330-333. (D)

Location: Bridgeton

Keywords: <u>Magnolia; llex; Liquidambar; Asiminia;</u> Amelanchier; Nyssa; Viburnum; Quercus

HOLLICK, A. 1899. The relation between forestry and geology in New Jersey. 1. Present conditions. Amer. Nat. 33:1-14. (D)

HOLLICK, A. 1900. The relation between forestry and geology in

(

New Jersey. Ann. Rept. State Geol. 1899:173-201, N. J. Geol. Surv., Trenton, N. J. (R)

HOLLINSHEAD, M. H. 1938. Ferns of the New Jersey Pine Barrens. Torreya 38:63-66. (D)

Location: Quaker Bridge (24)

Keywords: Pteris; Woodwardia

JOHNSON, A. H., T. G. SICCAMA, D. WANG, R. S. TURNER and T. H. BARRINGER. 1981. Recent changes in patterns of tree growth rate in the New Jersey Pinelands: a possible effect of acid rain. Jour. Environ. Quality 10:427-430. (D)

Location: General

Keywords: Forest Productivity; Acid Precipitation; <u>Pinus</u> rigida; <u>Pinus echinata; Pinus taeda</u>

Abstract: Increment cores from pitch pine (<u>Pinus rigida</u>), shortleaf pine (<u>P. echinata</u>) and loblolly pine (<u>P. taeda</u>) indicate an abnormal decrease in growth rates over the past 25 years. Stream pH, a reliable index of precipitation pH, and a strong statistical relationship between stream pH and growth rates suggests that acid precipitation may have been a growth-limiting factor for the past two decades. Other factors such as drought, fire, pests and atmospheric oxidants do not appear to be responsible for the two decades of abnormally slow growth.

KELLER, I. A. and S. BROWN. 1905. Hand book of the flora of Philadelphia and vicinity. Philadelphia Bot. Club, Philadelphia, Pa. 360p. (D)

KIMYAI, A. 1966. New plant microfossils from the Raritan Formation (Cretaceous) in New Jersey. Micropaleontology 12:461-476. (D)

Location: General

Keywords: Paleoecological Factors; Botanical Affinities; Geology

Abstract: In an investigation of plant microfossils from the Raritan Formation of New Jersey, U.S.A., two new genera and thirty-six new species are described. The climate during the Raritan time ranged from subtropical to temperate. The age of the Raritan Formation is considered to be the earliest Late Cretaceous. The presence of marine microfossils suggests a shallow-water marine environment for this formation.

KNIESKERN, P. D. 1856. A catalogue of plants growing without cultivation in the counties of Monmouth and Ocean. Ann. Rept., N. J. State Geol., N. J. Geol. Surv., Trenton, N. J. (D)

KOCH, R. C. 1975. See GEOLOGY AND SOILS citation.

KOCH, R. C. and R. K. OLSSON. 1977. See GEOLOGY AND SOILS citation.

KODAMA, D. R. and R. T. T. FORMAN. 1977. Bryophyte community changes along fire frequency and moisture gradients in the New Jersey Pine Barrens. Bull. N. J. Acad. Sci. 22:41. (A)

Location: Lebanon State Forest (8,9)

Keywords: <u>Sphagnum</u>; Hardwood Swamps; Cedar Swamps; Pitch Pine Swamps; Plains; Prescribed Burn

Abstract: Twenty-one sites representing seven major vegetation conditions in the Lebanon State Forest area were sampled with transects and reconnaissance. Annual burn sites had greater than 4X the bryophyte cover of old burn sites, reflecting a small increase in number of common species but a decrease in number of uncommon species. Six patchily-distributed acrocarpous mosses shared dominance in the annual aburns, while no dominants emerged in the old Along the soil moisture gradient cedar swamps burns. dominated by Sphagnum and two leafy hepatics had greater than 15X the cover of old burn sites, but with little change in diversity. Hardwood swamps were dominated by Sphagnum and other mosses, but pine plains and pitch pine swamps had negligible bryophyte cover. Bryophyte patterns, thus, are very distinct, and in some respects opposite, from patterns of vascular plant communities along the two environmental gradients.

KOSTER, H. 1948. Field trip report of August 30 - September 1. Mullica River valley, New Jersey. Bull. Torrey Bot. Club 75:234-235. (N)

Location: Greenbank (33); Weekstown (33); Bulltown (25); Batsto (24); Pleasant Mills (24)

Keywords: Telaranea; Flora

L

KUMMEL, H. B. 1902. Forestry. Ann. Rept. State Geol. 1901:xx-xxii, N. J. Geol. Surv., Trenton, N. J. (N)

KUMMEL, H. B. 1903. Forestry. Ann. Rept. State Geol. 1902:12-21, N. J. Geol. Surv., Trenton, N. J. (N)

KUMMEL, H. B. 1904. Forestry work. Ann. Rept. State Geol. 1903:xxvii-xxxii, N. J. Geol. Surv., Trenton, N. J. (N)

KUMMEL, H. B. 1910. Forest fires for 1909. Fifth Ann. Rept. For. Park Reserv. Comm. 1909:11-39, For. Park Reserv. Comm., Trenton, N. J. (D)

LAYCOCK, W. A. 1967. Distribution of roots and rhizomes in different soil types in the pine barrens of New Jersey. Prof. Paper 563-C:C1-C29, U.S. Geol. Surv., Washington, D. C. (D)

Location: Lebanon State Forest (8,9)

Keywords: Soil Profiles; Shrubs; Water Table; Fire Effects

Abstract: The Pine Barrens, which consist of upland forests and lowland swamps, covers approximately 2,000 square miles of the Coastal Plain of New Jersey. The root and rhizome systems of selected shrubs of this region were studied as part of the New Jersey Pine Barrens Hydrologic research project to determine the effects on the present and future ground-water supplies of changes in forest composition caused by controlled burning. The form, depth and lateral extent of the root and rhizome systems of 20 species of shrubs which grow in the upland forest and in the transition zone between the upland and lowland areas of the region are described. Two species of shrubs (Kalmia angustifolia and Lyonia mariana) in the transition zone have phreatophytic characteristics. The roots of these two species penetrate as deep as 40-58 inches to reach the underlying water table. Roots of the other species of shrubs may or may not extend to the water table. The A-O soil horizon contains the highest number of tree and shrub roots per square foot, and the A-1 horizon contains the next highest number. In upland soils, numbers of roots decrease sharply from the A-1 to the A-2 horizon, increase slightly in the B-1 horizon, and then decrease with depth below the B-1 horizon. The increase in the B-1 horizon does not occur in the poorly drained soils. The highest total numbers of roots in the entire profile were found in soils having thin, imperfectly leached A-2 horizons. Sites with shrubs had significantly more roots, especially in the A-0 and A-1 horizons, than similar sites having no shrubs. A decrease in shrub cover caused by controlled burning, and the resultant decrease in roots, might permit more water to reach the water table.

LEDIG, F. T. and J. H. FRYER. 1972. A pocket of variability in <u>Pinus rigida</u>. Evolution 26:259-266. (D)

Location: General

Keywords: Serotiny; Genetics; Fire

Abstract: The frequency of serotinous-coned pitch pine is highest in the New Jersey Pine Plains, an area of dwarf vegetation, and the immediately surrounding area in the Pine Barrens. There is evidence to suggest that serotinous-coned trees are homozygotes for a single gene controlling the Under this assumption, gene frequency declines trait. rapidly to zero within at least 200 miles in all directions, decreasing logarithmically as the distance from the Pine Plains increases (r = -0.86). The distribution suggests a very high selective advantage for serotinous-coned trees in the vicinity of the Pine Plains and a selective disadvantage for the trait away from this area, creating a pocket of variability. A steady state pocket-of-variability is considered more likely than a transitory pocket. The factors important in the establishment and maintenance of the cline are probably 1) an environmental pattern of fire occurrence and severity and 2) gene flow through pollen and The alternative hypothesis that the seed dispersal. occurrence of serotinous cones is pitch pine is directly related to active intergradation from the serotinous-coned pond pine taxon is rejected because the frequency of serotinous-coned trees is low in the transition area between the two taxa.

LEDIG, F. T. and J. H. FRYER. 1974. Genetics of pitch pine. NE. For. Expt. Sta. Res. Paper WO-27:1-14, U.S.D.A. For. Serv., Upper Darby, Pa. (R)

Location: General

Keywords: <u>Pinus</u> <u>rigida</u>; Tree Improvement; Geographic Variation; Racial Variation; Hybridization

Abstract: Although the relative importance of genetic and environmental effects has scarcely been tested, pitch pine, <u>Pinus rigida Mill.</u>, appears to be an extremely variable species. In colonial times, intensive utilization may have resulted in dysgenic selection. Natural hybrids with pond, loblolly and shortleaf pines are suspected, and controlled crosses have been successful with these and several other species. The major role of pitch pine in tree improvement has been as a source of cold resistance in crosses with less hardy pines.

LEDIG, F. T. and S. LITTLE. 1979. Pitch Pine (<u>Pinus rigida</u> Mill.): ecology, physiology and genetics. Chapter 20 <u>In</u> Forman, R. T. T. (ed.). Pine Barrens: ecosystem and landscape. Academic Press, New York. pp.347-371. (R)

Location: General; Plains (17,26,27)

Keywords: Habitat; Associated Flora; Associated Fauna; Seed Viability; Vegetative Reproduction; Growth; Root Development; Nanism; Reproductive Strategy; Photosynthesis; Serotiny; Cytogenetics

Abstract: Pitch pine is a hardy species which is adapted to poor soils with a severe fire history. Its adaptations to fire are its most striking characteristics, namely, the production of dormant buds that permit sprouting from the root crown, trunk and branches, the development of a basal crook and of thick bark to protect buds from fire, and the production of serotinous cones. Other characteristics make it a common invader of cleared sites and enable it to thrive on both droughty and wet sites. Its physiology, however, is not well understood. Although its seedlings are capable of the highest photosynthetic rates on record for conifers, its photosynthesis and productivity in the forest are not outstanding. Geographical variation is slight for both physiological characteristics and gene frequency in several relation enzyme systems. However, perhaps in to photoperiodic response, populations differ substantially in growth in uniform garden culture. There also are geographical trends in wood properties and other characteristics, but the only distinct ecotype is the dwarf tree pyrotype of the Pine Plains, a tree which may reach only one-half the height of "normal" pitch pine at 50 years. Pitch pine readily hybridizes with related species. Based on the presence of nine polymorphic genes and eight others with rare variants, plus knowledge of its Mendelian genetics and the demostration of linkage, pitch pine is suggested as an incipent "Drosophila tree" for forest genetics research.

LEE, L. L. and F. H. MILLEN. 1920. The New Jersey Plains (sic) survey and preliminary report. Unpubl. boundard typescript dated 14 February 1920, Div. Parks Forests Recreation, N. J. Dept. Conserv. Econ. Develop., Trenton, N. J. 4p. (D)

LEIPZIG. 1911. The vegetation of the New Jersey pine barrens: an ecological investigation. (Publ. unknown), Philadelphia, Pa. 329p. (D) (Manuscript cited in McCormick and Buell 1968) LEVIN, M. H. 1962. A comparative floristic study of early succession on the Outer Coastal Plain of New Jersey. Bull. N. J. Acad. Sci. 7:22. (A)

Location: Batsto (24); Atsion (24); New Lisbon (7); Plains (17,26); Millville (35); Tuckahoe (43); Manahawkin (27)

Keywords: Vascular Plants; Bryophytes

Abstract: Sites for studying secondary succession of fields 1 and 2 years of age have been established in the following areas of the New Jersey coastal plain: 1) Pine Barrens at Batsto, Atsion and New Lisbon, 2) Pine Plains at Warren Grove, 3) Gravel Section at Millville, 4) Cape May Terrace at Tuckahoe and Manahawkin. The general characteristics of each site are: approximately one acre. well-drained soil. prior cultivation at some previous time; exceptions are New Lisbon and Warren Grove. One half of each site is being denuded and the vegetation which returns will be analyzed and compared with the unplowed half of the same field, and with plowed portions of the other fields. Methods of quantitative plant analysis, and total survey are being employed to study the selected fields. Emphasis is being placed on identification of vascular plants and bryophytes. The goals of the project are to describe early secondary succession on the outer coastal plain, obtain data which indicate diversity or uniformity in the flora of the fields, determine geographic affinities of the flora, and to investigate the role of climate, disseminules, geological substrate and soil. The results of the study will have application in at least three ways: 1) add to floristic and ecological knowledge of coastal plain vegetation, 2) desirability of early successional vegetation to wildlife, 3) agriculture.

LEVIN, M. H. 1966. Early stages of secondary succession on the coastal plain, New Jersey. Amer. Midl. Nat. 75:101-131. (D)

Location: Manahawkin (27); Tuckahoe (43); Millville (35); Warren Grove (26,27); New Lisbon (7); Atsion (24); Batsto (24)

Keywords: Life Form Spectra; Environmental Effects; Geology; Native Species; Naturalized Species

Abstract: A study of the flora and vegetation associated with early secondary succession was initiated in March 1961, and concluded in October 1963. The year prior to site clearing was devoted to reconnaissance of selected sites, collection of flora, and examination of soil morphology. First and second years after clearing were devoted to floristic survey, and quadrat studies of vegetation of the

seven cleared sites. Four of the sites (Warren Grove, New Lisbon, Atsion and Batsto) lie in the vegetation region known as the Pine Region or Pine Barrens. The remaining three sites (Manahawkin, Tuckahoe and Millville) are on the Pine Region fringe. A total of 198 species of vascular plants were found during the first year and 127 during the second year. Of these, 24% of the first year and 23% of the second year flora were naturalized species. Hemicryptophyte (45, 48%) was the leading life form category and the therophytes (30, 24%) were of second importance. Herbaceous vegetation of the cleared sites was separable into five categories: (1) dominance by annuals during the first and second year (Tuckahoe), (2) dominance by annuals first year and by perennials the second year (Manahawkin), (3) dominance by perennials first year and by annuals the second year (Millville and Batsto), (4) dominance by perennials first and second year (New Lisbon and Atsion), and (5) no dominance (Warren Grove). No first year field in the Pine Region supported an annual "weed" stage; two of the three Pine Region fringe sites on heavier soils with better moisture relations and recent agriculture history did have an annual "weed" stage during the first year. It appeared that land use was the factor primarily responsible for the vegetation patterns. Since all but three woody species had developed from residual vegetative parts, no generalization could be made regarding the importance of woody species that invade by seed. Each community appeared to represent a special example made possible by the species present prior to clearing and the degree of clearing disturbance to the vegetation.

LITTLE, S. 1937. Deer damage to pine reproduction in southern New Jersey. Allegheny For. Expt. Sta. Tech. Note 19, U.S.D.A. For. Serv., Upper Darby, Pa. (D)

LITTLE, S. 1940a. Seed fall of Atlantic white cedar. Allegheny For. Expt. Sta. Tech. Note 26, U.S.D.A. For. Serv., Upper Darby, Pa. (D)

LITTLE, S. 1940b. Seed fall of shortleaf pine. Allegheny For. Expt. Sta. Tech. Note 27, U.S.D.A. For. Serv., Upper Darby, Pa. (D)

LITTLE, S. 1941. Calender of seasonal aspects for New Jersey forest trees. Penn. For. Leaves 31 (4):1-2,13-14. (D)

LITTLE, S. 1942. Progress report on thinning plots in a south Jersey oak-pine stand. Unpubl. ms., U.S.D.A. For. Serv. NE. For. Expt. Sta., Upper Darby, Pa. (D) LITTLE, S. 1945. Influence of fuel types on fire danger. Jour. For. 43:744-749. (D)

Location: General

Keywords: Fuel Moisture; Wind; Oak-Pine; Pine-Oak; White Cedar; Hardwood Swamps

LITTLE, S. 1946. The effects of forest fires on the stand history of New Jersey's Pine Region. NE. For. Expt. Sta. Management Paper 2:1-43, U.S.D.A. For. Serv., Upper Darby, Pa. (D)

LITTLE, S. 1947. Ecology and silviculture of whitecedar and associated hardwoods in southern New Jersey. Ph.D. Thesis, Yale Univ., New Haven, Conn. (D)

Location: Lebanon State Forest (8,9)

Keywords: <u>Chamaecyparis</u> <u>thyoides</u>; Distribution; Associated Species; Silvical Habits; Ecological Relations; Succession; Fire; Management

LITTLE, S. 1950. Ecology and silviculture of white cedar and associated hardwoods in southern New Jersey. Yale Univ. School Forestry Bull. 56:1-103. (D)

Location: Lebanon State Forest (8,9)

Keywords: <u>Chamaecyparis</u> <u>thyoides</u>; Distribution; Associated Species; Silvical Habits; Ecological Relations; Succession; Fire; Management

Abstract: Although it occupies only a small proportion of the forest area, white cedar is one of the most important timber trees of southern New Jersey and of certain other It occurs on poorly sections along the Atlantic Coast. drained peat or sandy soils in which the organic matter may range in depth from only a few inches to over 30 feet. The soils are acid, the pH ranging from 2.0 to 5.5. Associated hardwoods in southern New Jersey are principally maple, blackgum and sweetbay; all are common associates in many parts of the range of white cedar. The hardwoods are of little or no value. White cedar has several characteristics favoring successful management. Seed is first borne at an early age and later fair crops are produced annually, with heavy crops at intervals of 2 to 3 years. Viability of the seed varies greatly, but a large amount of seed may remain viable in the forest floor for at least 1 to 2 years. Although the seed falls throughout the year, 60% is disseminated between October 15 and December 15, and 93% by

March 1. White cedar seed is distributed by the wind, and the distance to which it is carried depends greatly on the extent of obstructions by surrounding vegetation. As a result of the influence of weather conditions, 80-85% of the seeds borne by isolated trees fall on the east side of the source. The establishment of natural reproduction is greatly affected by moisture and light relations. Excessive water prevents germination or kills seedlings; too little moisture also has unfavorable effects. White cedar, pitch pine, gray birch and red maple are all common invaders of open areas. White cedar is subclimax to the hardwoods other birch. In southeastern New Jersey the than gray physiographic climax on swamp sites is an all-aged stand composed predominantly of red maple and sweetbay, but locally containing a high proportion of blackgum and occasional trees of holly and sassafras. Clear-cuttings have tended to favor the perpetuation of white cedar stands, but partial cuttings of white cedar alone and the lack of slash disposal have aided the succession to hardwoods. Fires in recent years have had a dual role, favoring in some places the perpetuation of white cedar, although more usually conversion to hardwoods.

LITTLE, S. 1951. Observations on the minor vegetation of the Pine Barren swamps in southern New Jersey. Bull. Torrey Bot. Club 78:153:160. (D)

Location: Lebanon State Forest (8.9)

Keywords: Lichens; <u>Sphagnum</u>; Liverworts; <u>Chamaecyparis</u> <u>thyoides</u>; <u>Acer</u> <u>rubrum</u>; Nonarborescent Vegetation; Cedar Swamp Forests

Abstract: The purpose of this paper is to record observations on the occurrence of nonarborescent species in some swamps in southern New Jersey and to describe the conditions under which they were found. Information about these species was collected during a study of the successional trends in stands of white cedar and associated hardwoods (see Little 1947, 1950).

LITTLE, S. 1952a. Effects of forest fires on upland sites in the pine region of southern New Jersey. Leaflet 100:1-8, N. J. Coll. Agr. Ext. Serv., New Brunswick, N. J. (R)

Location: General

Keywords: Fire Frequency; Fire Intensity; Productivity; Succession

LITTLE, S. 1952b. Silvicultural objectives and methods on

upland sites in the New Jersey Pine Region. Bartonia 26:44-47. (N)

Location: General

Keywords: Growth Potential; Management; Prescribed Burning

LITTLE, S. 1953. Prescribed burning as a tool of forest management in the Northeast States. Jour. For. 51:496-500. (N)

Location: General

Keywords: Forest Composition; Forest Succession; Species Characteristics; Fire Effects

Abstract: One advantage in using prescribed burning is its low cost compared to other methods for accomplishing the same amount of seedbed preparation and hardwood control. A second advantage from periodically prescribed burning is in fuel reduction. This not only facilitates the suppression of wild fires, but greatly reduces their damage. Already these highly important benefits have been observed on a few areas in New Jersey. Disadvantages in using prescribed burning are chiefly (1) in educating people to understand the varying results from fires and (2) in accomplishing the job correctly. Experience has been that the good and bad effects of fire form no more difficult and complex problem in education than similar effects from cutting. Problems in accomplishing the job of prescribed burning are (1) organizing and training crews, (2) developing experienced, qualified leaders, and (3) selecting proper conditions. Unfortunately the fire-danger meter is not a sufficiently accurate guide and the selection of proper conditions is still a matter of experience and judgement, aided by actually setting a small test fire. But experience has been that the job of prescribed burning can be done properly if adequately organized.

LITTLE, S. 1954. Coastal Oak-Pine Research Center Quartnary Report, Oct. - Dec. 1953. Lebanon Expt. For. (New Lisbon, N. J.), NE. For. Expt. Sta., U.S.D.A. For. Serv., Upper Darby, Pa. (R)

LITTLE, S. 1958. Forests and deer in the pine region of New Jersey. U.S.D.A. For. Serv., Upper Darby, Pa. (R)

LITTLE, S. 1964. Fire ecology and forest management in the New Jersey Pine Region. pp. 34-59 <u>In</u> Proc. Third Ann. Tall

Ĺ

Timbers Fire Ecology Conf., Tallahassee, Fla., April 9-10, 1964. U.S.D.A. For. Serv., Washington, D. C. (R)

LITTLE, S. 1965. Direct seeding in southern New Jersey and the Pennsylvania Poconos. Proc. Direct Seeding in the Northeast Symposium, Univ. Mass. Expt. Sta. Bull. pp.64-68. (R)

Location: General

Keywords: Soils; Germination; Growth; Pinus

Abstract: The Northeastern Forest Experiment Station has made several trials of direct seeding in southern New Jersey and the Pennsylvania Poconos in the last 24 years. In southern New Jersey some of the trials with shortleaf pine and Atlantic white cedar were made in 1941 and 1942, while those with pitch pine were mostly between 1955 and 1961. Tests of direct-seeding red and jack pines in the Pennsylvania Poconos have extended over a four-year period, beginning in 1961. Even though the trials have been on a small scale, they have shown, in my opinion, the techniques that will or will not give success, and the importance of conditions during seed germination and early weather establishment of seedlings. From the direct-seeding tests we have also gained appreciable knowledge on the role of this method in establishing desired coniferous reproduction in these two sections. This paper will describe briefly what we have learned. The discussion will deal first with Atlantic white cedar on swamp sites in the New Jersey Pine Region, then with pitch and shortleaf pine on upland sites in that section, and finally with red and jack pines in the Pennsylvania Poconos.

LITTLE, S. 1967. Treatments needed to regenerate yellow-poplar in New Jersey and Maryland. N.E. For. Expt. Sta. Res. Note NE-58:1-8, U.S.D.A. For. Serv., Upper Darby, Pa. (D)

Location: General

Keywords: <u>Liriodendron</u> <u>tulipifera</u>; Prescribed Fire; Seedbed Treatments

Abstract: In 17 areas, mostly in the Coastal Plain and Piedmont sections of New Jersey and Maryland, treatments were made to favor the establishment and growth of yellow-poplar reproduction. Results emphasize the importance of fairly large overstory openings (preferably 1 acre or more) and of reductions in understories by mistblowing, burning or disking, but show that seedbed preparation is needed only in areas borderline because of deep litter, scant seed supply, or dense herbaceous growth. LITTLE, S. 1969. Local seed sources recommended for Loblolly Pine in Maryland and Shortleaf Pine in New Jersey and Pennsylvania. For. Serv. Res. Paper NE-134, N.E. For. Expt. Sta., U.S.D.A. For. Serv., Upper Darby, Pa. 16p. (D)

Location: Green Bank State Forest (33)

Keywords: Pinus echinata; Management; Pinus taeda

Abstract: Local seed should be used in establishing shortleaf pine stands in southern New Jersey or southeastern Pennsylvania. Local sources provide trees adapted to the local climates, and these trees usually grow much faster in the Northeast than stems that originate from seed collected farther south.

LITTLE, S. 1972a. Eighteen-year changes in the composition of a shortleaf - pitch pine stand of southern New Jersey. Bull. N. J. Acad. Sci. 17:2. (A)

Location: Not given

Keywords: Pine Mortality; Seedlings; Fire

Abstract: In 1953, the stand overstory was composed of shortleaf and pitch pines about 22 yrs old. Understory trees were inconspicuous: 2 to 24 hardwood stems per acre larger than 0.5 in dbh, although there were about 3,000 smaller hardwoods per acre. In the following 18 yrs many of the yellow pines died, so the number larger than 0.5 in dbh fell from about 700 to 300-350 stems per acre. Understory hardwoods grew to 600 to 1,000 stems larger than 0.5 in dbh per acre. Many more became established, so the number of smaller hardwoods increased by 2,600 to 6,200 per acre. White pines also became established, seed coming from a nearby plantation. Oaks were the most common members of the understory, with black and southern red oaks being far more numerous than post or white oaks. Black cherry and sassafras were also common, but only occasional stems were hickory, red maple, holly or blackgum. A light thinning of the pine overstory in 1954 increased the number of hardwoods larger than 0.5 in dbh in 1971, while three winter fires between 1954 and 1962 decreased that number. However, the burns favored the subsequent establishment of oaks, black cherry and sassafras. Changes described herein and observed in similar stands indicate the successional trend toward a hardwood climax, if not interrupted by severe disturbances.

LITTLE, S. 1972b. Growth of planted white pines and pitch seedlings in a south Jersey Plains area. Bull. N. J. Acad. Sci. 17(2):18-23. (D)

Location: West Plains (17)

Keywords: Productivity; Pinus rigida; Pinus strobus

Abstract: In 1954 a study was started to determine the productivity of Plains sites in southern New Jersey for tree growth. The initial treatments were designed to favor 400 selected pitch pine sprouts per acre or to convert to pitch pine stands of seedling origin. After 6 years some of the treatments were disrupted by cutting of the selected sprouts by cone collectors, but the results obtained by then indicated that such sprouts cannot be expected to develop into normal-sized trees. In 1960, white pine seedlings were planted in the plots of the disrupted treatments. Although parts of some of these plots were damaged by a wildfire in 1963, the white pines by 1971 had grown markedly more than pitch pine seedlings of Plains origin. The slow height growth, crooked stems and appearance of early maturity seemed to indicate a genetically different race of pitch pines than found in some other sections of the Barrens. In contrast, white pines 11 years after planting had growth rates that would produce trees 18 to 24 meters tall in 50 years. Thus, the 1971 results indicate that Plains sites are potentially as productive as other upland sites in the Pine Barrens, but that the fire history may have favored a special race of pitch pine in the Plains vegetation.

LITTLE, S. 1972c. Eighteen-year changes in the composition of a shortleaf - pitch pine stand of Southern New Jersey. Bull. N. J. Acad. Sci. 17:41. (A)

Location: Greenbank State Forest (25)

Keywords: Forest Succession; Prescribed Burning; Selective Harvest; Reproduction

Abstract: In 1953 the stand overstory was composed of shortleaf and pitch pines about 22 years old. Understory trees were inconspicuous: 2 to 24 hardwood stems per acre larger than 0.5 inch d.b.h., although there were about 3,000 smaller hardwoods per acre. In the following 18 years many of the "yellow pines" died, so the number larger than 0.5 inch d.b.h. fell from about 700 to 300-350 stems per acre. Understory hardwoods grew to 600 to 1,000 stems larger than 0.5 inch d.b.h per acre. Many more became established, so the number of smaller hardwoods increased by 2,600 to 6,200 per acre. White pines also became established, seed coming from a nearby plantation. Oaks were the most common members of the understory, with black and southern red oaks being far more numerous than post or white oaks. Black cherry and sassafras were also common, but only occasional stems were hickory, red maple, holly or blackgum. A light thinning of the pine overstory in 1954 increased the number of hardwoods

larger than 0.5 inch d.b.h. in 1971, while three winter fires between 1954 and 1962 decreased that number. However, the burns favored the subsequent establishment of oaks, black cherry and sassafras. Changes described herein and observed in similar stands indicate the successional trend toward a hardwood climax, if not interrupted by severe disturbances.

LITTLE, S. 1973a. Eighteen-year changes in the composition of a stand of <u>Pinus echinata</u> and <u>P. rigida</u> in southern New Jersey. Bull. Torrey Bot. Club 100:94-102. (D)

Location: Green Bank State Forest (25)

Keywords: Forest Succession; Prescribed Burning; Selective Harvest

Abstract: In recent years, some ecologists have questioned the applicability of the succession concept to the New Jersey Pine Barrens. The data presented in this paper cover the 18-year changes in composition of one old-field pine stand and changes in three other pine stands monitored for 7 to 21 years. Reported changes validate the concept of directional and predictable succession in the Pine Barrens.

LITTLE, S. 1973b. Establishment of selected clones of pitch and loblolly pines in an orchard, controlled breeding and early results from field tests of clonal crosses between species. Bull. N. J. Acad. Sci. 18:17. (A)

Location: Lebanon State Forest (8)

Keywords: Pine Hybrids; Growth; <u>Pinus rigida</u>; <u>Pinus</u> <u>taeda</u>

Abstract: In 1964 apparently superior trees of pitch pine and of loblolly pine were selected, and that fall the Station began establishment of a 5-acre orchard of grafted pines in New Jersey. Today the orchard has 31 clones of loblolly pines from trees selected mostly in Maryland and 32 clones of pitch pines (from eight geographic sources in Virginia, West Virginia and northeastward). By 1968 there was sufficient flowering so 109 pollination bags were mounted, and the number has increased each year, up to 719 in 1972. Field tests of interspecific hybrids have started. Progeny of certain crosses are growing slower than regular pitch pines; some other progenies slower than loblolly pines; but certain progenies have seedlings 50 percent taller than lobiolly at 2 years from seed in some tests. In West Virginia the maximum individual height of hybrids is 4.8 feet at 3 years.

(

LITTLE, S. 1973c. Fire in wildland management. Use of fire: comments from the northeast. Jour. For. 71:378-379. (R)

Location: General

Keywords: Prescribed Burn; Fuel Reduction; Succession

LITTLE, S. 1973d. Survival, growth of loblolly, pitch, shortleaf pines established by different methods in New Jersey. Tree Planters Notes 23:1-5. (D)

Location: Wharton State Forest (14,15,23,24); Lebanon State Forest (8,9)

Keywords: Root Systems; Direct Seeding; Stock Planting; Management

Abstract: Direct seeding in the New Jersey Pine Barrens can provide good stocking of pine seedlings in years with favorable soil moisture for germination, for initial establishment, and for survival through the second growing season. Under unfavorable moisture conditions, and especially on sites where competing sedges or other plants have not been eliminated, direct seeding will not provide as good stocking of pine seedlings as planting.

LITTLE, S. 1974a. Effects of fire on temperatate forests: northeastern United States. pp. 225-250 <u>In</u> T. T. Kozlowski and C. E. Ahlgren (eds.). Fire and Ecosystems. Academic Press, New York. (R)

LITTLE, S. 1974b. Wildflowers of the Pine Barrens and their niche requirements. N. J. Outdoors May/June:16-18. (R)

Location: General

Keywords: Flora; Disturbances; Wildfire

Abstract: Many of the interesting flowering plants of the New Jersey Pine Barrens have niches determined not only by soil and moisture, but also by the amount of overhead light, and in some cases, the type of forest floor. Certain kinds of disturbances, sometimes severe ones, are needed to provide the light and forest-floor conditions that these plants require. While further ecological studies are necessary to determine what the proper conditions are for each of these interesting plants, it is apparent that exclusion of fires (wild or prescribed), cessation of timber cutting, and prevention of other disturbances associated with moderate use of the Barrens would favor shade tolerant shrubs and not the herbs and subshrubs (such as

golden-heather) that have aroused so much interest in the Pine Barren flora.

LITTLE, S. 1978. Fire effects in New Jersey's Pine Barrens. Frontiers 42:29-32. (R)

Location: General

Keywords: Succession; Species Susceptibility; Fire Frequency; Fire Intensity

Abstract: On upland sites, all of the various combinations of species occur on a wide variety of soils, so fire history has been more important in shaping the present-day forest than soil differences. Though the organic content and drainage has created differences in the vegetation of the pinelands and swamps here, too, fire has been the overriding factor in shaping both the lowlands and swamps.

LITTLE, S. 1979. The Pine Barrens of New Jersey. <u>In</u> R. L. Specht (ed.). Heathlands and related shrublands. Elsevier Press, Amsterdam. (In press). (R)

Location: General

Keywords: Fire History; Vegetative Composition; Upland Succession; Lowland Succession; Reproduction; Wood Production

Abstract: The present Pine Barrens vegetation has been shaped in large part by extensive wildfires and heavy cuttings, and locally by disturbance. Abandoned upland fields progress, in order of dominance, from grass to pine to oak, but the shrub layer develops slowly. Abandoned swamp sites, invaded by shrubs, Atlantic white cedar, or hardwoods, also tend toward hardwoods. Cutting may hasten succession toward hardwoods is both uplands and lowlands. Successional rates vary enormously: whereas an upland field become a thicket of pine saplings in 15 years, may leatherleaf shrubs may dominate a lowland spot for 50 years before trees begin to dominate. Different fire frequencies and intensities interrupt succession, thus accounting for most of the current variations in forest composition, and largely obscuring the effects of soil differences. In swamps, fire may favor the reproduction of white cedar or hardwoods; if fire consumes enough of the organic soil, quaking bogs, meadows, or leatherleaf areas may be favored. On uplands and lowlands, many pines are sprouts from old root crowns, or have recovered from the last fire by trunk sprouts. Fire kills oak stems more readily than pines, but most oaks sprout. Periodic wildfires at possibly forty-year intervals have produced oak-pine mixtures over extensive areas of upland, while more frequent fires have created mixtures of pitch pine and shrub oaks, and the most frequent fires created the Pine Plains.

LITTLE, S. 1981. Implications from the growth of <u>Pinus</u> rigida and planted <u>P. strobus</u> in the Pine Plains of southern New Jersey. Bull. Torrey Bot. Club 108:85-94. (D)

Location: West Plains (17)

Keywords: Fire; Growth; Plains Development; Plains Maintenance; Soils

Abstract: In the Pine Plains of southern New Jersey, dominant <u>P</u>. <u>rigida</u> sprouts reached heights of 5 to 6 m at 50 years of age; in plots cleared of existing trees, <u>P</u>. <u>rigida</u> seedlings reached about the same height in 22 years, and planted <u>P</u>. <u>strobus</u> seedlings 5 to 9 m in 17 years. Results substantiate other studies that repeated wildfires, not soils, are the primary cause of the low stature of <u>P</u>. <u>rigida</u> in Plains areas, and that genetic composition of the <u>P</u>. <u>rigida</u> is a contributing factor. To maintain typical Plains sprouts less than 2 m tall, as well as many of the associated non-arborescent species, fires that kill back woody stems are needed at about 10-year intervals.

LITTLE, S. and J. P. ALLEN. 1952. Choosing suitable times for prescribed burning in southern New Jersey. U.S.D.A. For. Serv. N.E. For. Expt. Sta. Paper 51:1-7. (D)

LITTLE, S., J. P. ALLEN and E. B. MOORE. 1948. Controlled burning as a dual-purpose tool of forest management in New Jersey's Pine Region. Jour. For. 46:810-819. (R)

Location: General

Keywords: Applicable Sites; Methods; Management Practices

LITTLE, S., J. P. ALLEN and H. A. SOMES. 1948. More about the 'technique of prescribed burning. NE. For. Expt. Sta., U.S.D.A. For. Serv., Upper Darby, Pa. 4p. (R)

LITTLE, S., C. B. CRANMER and H. A. SOMES. 1958. Direct seeding of pitch pine in southern New Jersey. NE. For. Expt. Sta. Paper 111:1-14, U.S.D.A. For. Serv., Upper Darby, Pa. (D)

Location: Chatsworth (16); Penn State Forest (17); Speedwell (16) Keywords: <u>Pinus</u> <u>rigida</u>; Germination; Seedbed Treatment

LITTLE, S. and A. N. LENTZ. 1952. Effects of forest fires on upland sites in the Pine Region of southern New Jersey. Rutgers Univ. Coll. Agr. Ext. Serv. Leaflet 100:1-8, New Brunswick, N. J. (R)

Location: General

Keywords: Growth; Fire Intensity; Fire Frequency; Pine Plains; Vegetative Composition

LITTLE, S., J. McCORMICK and J. W. ANDRESEN. 1970. A selected and annotated bibliography of pitch pine (<u>Pinus rigida</u> Mill.). NE. For. Expt. Sta., U.S.D.A. For. Serv., Upper Darby, Pa. 103p. (R)

LITTLE, S. and F. MERGEN. 1966. External and internal changes associated with basal-crook formation in pitch and shortleaf pines. For. Sci. 12:268-275.

Location: Burlington County

Keywords: <u>Pinus rigida;</u> <u>Pinus echinata</u>; Seedling Growth

Abstract: Successive sketches show changes in basal form of 10 Pinus rigida Mill. and 22 P. echinata Mill. seedlings through their first 6 years, or until the seedling died. Only two of the 21 seedlings surviving 6 years (one of each species) did not form a typical basal crook. Many seedlings formed incipient crooks during the first summer; others a year or more later. Shortleaf pines usually formed shorter crooks and in less time than pitch pines. Open-grown seedlings formed crooks in less time than shade-grown ones. Stem form continues to change for a period of 2 to 10 years. Changes in stem form can be explained on the basis of (1) weak stems, (2) usually upright direction of apical growth, and (3) formation of compression wood and eccentric growth These wood features were clearly evident in stem rings. sections. Sections also showed heterogeneous alignment of the wood fibers, but revealed no ruptures in cell walls or between growth rings.

LITTLE, S. and E. B. MOORE. 1945. Controlled burning in South Jersey's oak-pine stands. Forestry 43:499-506. (D)

Location: Lebanon State Forest (8,9)

Keywords: Fire; Pine Reproduction

Abstract: Data obtained in this study, combined with more extensive observations of controlled burning made throughout this section, suggest that prescribed burning in the form of light winter fires may be used advantageously in the oak-pine stands of New Jersey's pine region. The role of these fires seems to be partly in preparation of the seedbed for pine reproduction and later, when the seedling pines have reached 3 inches in diameter, in control of the hardwood element. This latter function appears to have a definite further value of so reducing the fuel accumulations as to lessen the danger of severe spring fires.

LITTLE, S. and E. B. MOORE. 1949. The ecological role of prescribed burns in the pine-oak forests of southern New Jersey. Ecology 30:223-233. (R)

Location: General

Keywords: Fire; Management; Reproduction; Succession

LITTLE, S. and E. B. MOORE. 1950. Effects of prescribed burns and shelterwood cutting on reproduction of shortleaf and pitch pine. NE. For. Expt. Sta. Paper 35, U.S.D.A. For. Serv., Upper Darby, Pa. (D)

LITTLE, S. and E. B. MOORE. 1952. Mechanical preparation of seedbeds for converting oak-pine stands to pine. Jour. For. 50:840-844. (D)

Location: Lebanon State Forest (8,9)

Keywords: Cutting Treatments; Slash Disposal; Mechanical Treatments; Seed Production; Seedbed Conditions; <u>Pinus</u> <u>rigida; Quercus</u>

LITTLE, S. and E. B. MOORE. 1953. Severe burning tested on lowland pine sites. NE. For. Expt. Sta. Paper 64:1-11, U.S.D.A. For. Serv., Upper Darby, Pa. (D)

Location: Not Given

Keywords: Prescribed Burning; Reproduction; Productivity

LITTLE, S., G. R. MOOREHEAD and H. A. SOMES. 1958. Forestry and deer in the pine region of New Jersey. NE. For. Expt. Sta. Paper 109:1-4, U.S.D.A. For. Serv., Upper Darby, Pa. (R)

LITTLE, S. and H. A. SOMES. 1949. Slash disposal in oak-pine

Ă.

stands of southern New Jersey. NE. For. Expt. Sta. Paper 31:1-12, U.S.D.A. For. Serv., Upper Darby, Pa. (D)

Location: General

Keywords: Pine Reproduction; Prescribed Burn

LITTLE, S. and H. A. SOMES. 1951a. Deer browsing in New Jersey handicaps pine seedlings. NE. For. Expt. Sta. Res. Note 2:3-4, U.S.D.A. For. Serv., Upper Darby, Pa. (D)

LITTLE, S. and H. A. SOMES. 1951b. Age, origin and crown injuries effect growth of South Jersey pines. NE. For. Expt. Sta. Res. Note 8:1-4, U.S.D.A. For. Serv., Upper Darby, Pa. (D)

LITTLE, S. and H. A. SOMES. 1951c. No exceptional vigor found in hybrid pines tested. NE. For. Expt. Sta. Res. Note 10, U.S.D.A. For. Serv., Upper Darby, Pa. (D)

LITTLE, S. and H. A. SOMES. 1952. Poisoning hardwoods in southern New Jersey. NE. For. Expt. Sta. Res. Note 16:1-4, U.S.D.A. For. Serv., Upper Darby, Pa. (D)

LITTLE, S. and H. A. SOMES. 1956. Buds enable pitch and shortleaf pines to recover from injury. NE. For. Expt. Sta. Paper 81:1-14, U.S.D.A. For. Serv., Upper Darby, Pa. (D)

Location: General

Keywords: Pinus rigida; Pinus echinata

LITTLE, S. and H. A. SOMES. 1961. Prescribed burning in the Pine Regions of southern New Jersey and Eastern Shore Maryland a summary of present knowledge. NE. For. Expt. Sta. Paper 151:1-21, U.S.D.A. For. Serv., Upper Darby, Pa. (R)

LITTLE, S. and H. A. SOMES. 1964a. Releasing pitch pine sprouts from old stools ineffective. Jour. For. 62:23-26. (D)

LITTLE, S. and H. A. SOMES. 1964b. Root systems of direct-seeded and variously planted loblolly, shortleaf and pitch pines. U.S.D.A. For. Serv. Res. Paper NE-26:1-13, N.E. For. Expt. Sta., Upper Darby, Pa. (D) Location: Lebanon State Forest (8,9); Wharton State Forest (14,15,23,24)

Keywords: <u>Pinus rigida;</u> <u>Pinus echinata;</u> <u>Pinus taeda;</u> Root Growth

Abstract: A study was started in 1960 to compare the development of direct-seeded and planted pitch, shortleaf and loblolly pines in southern New Jersey. The planting included 1-0 and 2-0 stock; and center-hole, good-slit, and poor-slit planting. All seeds and seedlings of each species came from one lot of seed. The direct seeding and planting 1-0 stock were done in the spring of 1961; and 2-0 stock was put in 1 year later. In November 1962, one seedling from each plot (four for each species-treatment combination) excavated to determine early effects of was the establishment methods on root systems. Seedlings starting in place from direct seeding had normal root systems; taproots usually penetrated vertically; laterals grew away from taproots almost at right angles and on all sides. Seedlings planted in slits usually had one-plane root systems. Those in poor slits, which had been planted with J-, L- or U-shaped taproots, had reacted either by the new growth of the taproot turning abruptly downward, or by another root developing to replace the taproot. Seedlings planted in good slits exhibited much less distortion of root systems, but this method did not provide the spreading root systems of center-hole planting. In all planting methods, intertwined roots were found near the soil surface. This condition was especially conspicuous on stock planted in poor slits. Presumably some of these intertwined root will strangle each other to death and thus provide entry for wood-decaying fungi. Root systems of 1-0 stock showed much greater recovery from planting distortions than did those of 2-0 stock. In establishing plantations by planting, carefully planted 1-0 stock would seem to offer the most promise of developing into stands that would be relatively safe from root-rot damage. Whether they would be as resistant as stands from direct seeding is still an unresolved question.

LITTLE, S. and H. A. SOMES. 1965. Atlantic White-Cedar being eliminated by excessive animal damage in south Jersey. U.S.D.A. For. Serv. Res. Note NE-33:1-3, Upper Darby, Pa. (D)

Location: General

Keywords: Deer

LITTLE, S., H. A. SOMES and J. P. ALLEN. 1952. Choosing suitable times for prescribed burning in southern New Jersey. NE. For. Expt. Sta. Paper 51:1-7, U.S.D.A. For. Serv., Upper Darby, Pa. (D)

Location: General

Keywords: Weather

LLOYD, H. C. 1955. A preliminary report, the New Jersey Plains. Unpubl. ms. dated 28 Jan. 1955. Div. Parks Forests Recreation, N. J. Dept. Conserv. Econ. Develop., Trenton, N. J. (D)

LONG, B. 1909. <u>Pinus serotina</u> Michx. in southern New Jersey and other local notes. Bartonia 2:17-21. (D)

Location: Gloucester County; Salem County

Keywords: <u>Pinus rigida;</u> <u>Pinus taeda;</u> <u>Andropogon</u> <u>elliottii;</u> <u>Psilocarya nitens;</u> <u>Scirpus</u> spp.; <u>Carex harpeii</u>

LONG, B. 1911. Some results of recent field work in the Cape May Peninsula. Bartonia 4:14-19. (N)

LONG, B. 1928. Some noteworthy indigenous species new to the Philadelphia area. Bartonia 10:30-52. (D)

LULL, H. W. and J. H. AXLEY. 1958. Forest soil-moisture relations in the Coastal Plain sands of southern New Jersey. For. Sci. 4(1):2-19. (D)

Location: Lebanon State Forest (8,9)

Keywords: Evapotranspiration

Abstract: Soil moisture measurements during the growing season on upland sites in the New Jersey Pine Barrens indicated that stands of shortleaf pine and oak scrub used about the same amount of water at about the same rate from the upper five feet of soil. Both removed moisture to a depth of at least 12 feet, the lowest depth sampled. Evapotranspiration from 7 year old pine seedling - oak sprout stands was governed largly by the sprouts, which removed moisture as rapidly and from the same depth as older oak stands. A 15 year old stand of shortleaf pine saplings utilized moisture to a depth of 8 feet; this was about 4 feet less than depths utilized by the pine-pole and oak stands, indicating withdrawal of a smaller amount of moisture. Soil moisture evaporated from the bare area to a depth of 6 feet, the smallest depletion of soil moisture. In respect to water supply, this is of little practical

(

importance because bare areas do not occur naturally in this region. Within the 0- to 5-foot depth, soil moisture depletion proceeded simultaneously within each foot-depth and tended toward the same rate. During the period of record, 30% of moisutre removed came from the upper foot, 22% from the second foot, and 16% from each of the next three feet.

LUTZ, H. J. 1934a. Concerning a geologic explanation of the origin and present distribution of the New Jersey pine barren vegetation. Ecology 15:399-406. (R)

LUTZ, H. J. 1934b. Ecological relations in the pitch pine plains of southern New Jersey. Yale Univ. School Forestry Bull. 38:1-80. (D)

Location: General

Keywords: Geology; Soils; Fire; Nutrients

LYON, G. E. 1910. New Jersey forests and forestry. Forest Quarterly 8:450-461. (R)

MARTIN, G. W. 1929. Dinoflagellates from marine and brackish waters of New Jersey. Univ. Iowa Studies 12. (D)

MARUCCI, P. E. 1947. See ZOOLOGY citation.

MARUCCI, P. E. 1966. See ZOOLOGY citation.

MAY, F. E. 1976. Dinoflagellates: fossil motile - stage tests from the Upper Cretaceous of the northern New Jersey Coastal Plain. Science 193:1128-1130.

McCLENNEN, F. H. 1939. Further notes on seed productivity of chestnut oak in southern New Jersey. Allegheny For. Expt. Sta. Tech. Note 24:1-2, U.S.D.A. For. Serv., Upper Darby, Pa. (D)

McCORMICK, J. 1955. A vegetation inventory of two watersheds in the New Jersey Pine Barrens. Ph.D. Thesis, Rutgers Univ., New Brunswick, N. J. 126p. (D)

Location: MacDonalds Branch (8)

Keywords: Vegetation Complexes; Fire History

Abstract: The vegetation of two watersheds in the New Jersey Pine Barrens was found to be separable into at least 9 lowland and 8 upland communities. The lowland areas are occupied by 4 forest and 5 non-forest communities. The forest communities recognized are the cedar swamp, the hardwood swamp, the pine-transition, and the pine lowland types. Their canopies are comprised of various combinations of Chamaecyparis thyoides, Pinus rigida, Acer rubrum var. trilobum, Nyssa sylvatica, Betula populifolia and Magnolia virginiana. The most widespread of the eight upland forest communities are the pine - black oak - scrub oak and the oak - pine types. Pinus rigida, P. echinata and several arboreal species of oaks comprise the canopies of the upland forests. A comparison of the vegetation complexes of the two watersheds indicated a pronounced difference between them, especially in the upland portions of the areas. Approximately 76% of one watershed is occupied by predominantly pine communities. Over 60% of the other watershed is occupied by predominantly oak communities. Many features of the vegetation of the watersheds are related to the intensive exploitation and to the fire histories of the areas. It is suggested that the differences between the vegetation complexes of the watersheds are, at least in part, a reflection of differences in the fire histories of the watersheds.

McCORMICK, J. 1968a. A study of signifance of the Pine Barrens of New Jersey. Nat. Parks Serv., U. S. Dept. Interior, Washington, D. C. 75p. (D) (SEE McCormick, J. 1970 GENERAL REFERENCES Citation.)

McCORMICK, J. 1968b. Vegetation of the Wading River Ecosystem complex and adjacent areas, New Jersey Pine Barrens. Bull. N. J. Acad. Sci. 13:98. (A)

Location: Burlington County; Ocean County

Keywords: Vegetation Types; Areal Coverage

Abstract: A vegetation type survey was made on an area in Burlington and Ocean Counties, which included the region occupied by the 250 square mile Wading River Ecosystem complex. The WRE complex consists of the Wading River basin and those parts of Bass River, Tuckerton Creek, Westecunk Creek and Cedar Run basins situated west of the Garden State Parkway. Elevations in this Coastal Plain area range from 0 to 215 feet above mean sea level. Nine cover types were recognized. Brackish marsh, fresh marsh, swamp shrubs, southern white cedar swamp forests, red maple - black gum sweetbay magnolia (hardwood) swamp forests, and pitch pine lowland forest were considered in low ground. In upland

areas, pine - blackjack oak, pine - oak, and oak - pine forest types were mapped. Survey traverses along roads and trails were made from March through August 1967. Typing for the Wharton Tract State Forest and Park was adapted from a map by James Cummins. Pine - blackjack oak vegetation, including the East and West Plains, formed 46% of the WRE complex. Pine - oak forests composed 7° and oak - pine forests composed 5% of the complex. The most extensive lowland ground type, the pitch pine lowland forest, covered 3% of the WRE area. White cedar forests and brackish marshes each occupied 1.5% of the area. Other low ground types have not been mapped in sufficient detail to permit estimation of their areas. Approximately 35% of the WRE area has not yet been typed owing to difficulty of access and to human activities. Air photographs and additional ground checks will be used to complete this study.

McCORMICK, J. 1970. See GENERAL REFERENCES citation.

McCORMICK, J. 1978. Vegetation of the Pine Barrens. Frontiers 42:22-28. (R)

Location: General

Keywords: Pine-Oak Forest; Oak-Pine Forest; Wetland Herb Communities; Wetland Shrub Communities; Wetland Forests; Species List; Vegetation Map

Abstract: Regardless of the inordinate cutting and largely because of the frequent fires, the vegetation of the New Jersey Pine Pine Barrens is unique in the world. Owing to this vegetation and to the area's sparse settlement, the Pine Barrens is of formidable significance as a natural open space and recreation source to the people of New Jersey, of the Eastern Seaboard's megapopulation and of the Nation.

McCORMICK, J. 1979a. The vegetation of the New Jersey Pine Barrens. Chapter 13 <u>In</u> R. T. T. Forman (ed.). Pine Barrens: ecosystem and landscape. Academic Press, New York. pp.229-243. (R)

Location: General

Keywords: Floristic Complexes; Fire; Lowlands; Uplands

Abstract: The vegetation of the Pine Barrens is composed of two relatively distinct floristic complexes, namely, lowlands on soil saturated for prolonged periods, and uplands with a water table generally >0.7 m (2 ft) below the soil surface. Lowland vegetation includes swamp forests and relatively small freshwater marshes. Although southern white cedar forests are considered characteristic of the region, broadleaf swamp forests of trident red maple, blackgum, and sweetbay now are more widespread than white cedar forest. Upland vegetation includes two shrub types, i.e., the heath type, in which lowbush blueberry and black huckleberry are predominant, form a nearly continuous cover throughout the uplands, and the scrub oak type, in which scrub oak projects above the heaths. The upland canopy layer is divided into two broad groupings, depending on the relative abunadnce of pitch pine and several oak species (particularly chestnut, scarlet, white, black to the north. and southern red to the south). The (a) Pine-oak forest are pine-blackjack oak, pine-post oak and types pine-black oak; (b) the Oak-pine forest types are oak-pine, chestnut oak, and scarlet oak-shortleaf pine. Except for chestnut oak forest with a depauperate heath the undergrowth, the shrub and canopy layers appear to be distributed independently, producing at least eight combinations in the changing mosaic of the upland Pine Barrens vegetation.

McCORMICK, J. 1979b. Water, vegetation, fire and man in the Pine Barrens: vegetation of two watersheds in Lebanon State Forest, New Jersey, and a consideration of the origin and nature of the Pine Barrens. Prof. Paper 563-b, U. S. Geol. Surv., Washington, D. C. (D)

McCORMICK, J. and J. W. ANDRESEN. 1960a. Some effects of animals on the vegetation of the New Jersey Pine Barrens. Bull. Torrey Bot. Club 87:375-385. (D)

Location: Middle Branch and McDonald's Branch, Lebanon State Forest (8,9)

Keywords: Insects; Defoliation; Mammals

Abstract: Numerous examples of the direct influences exerted by animals on the vegetation of the Pine Barrens were noted during the course of studies in the West Plains (Andresen, 1959) and on Middle Branch and McDonald's Branch watersheds in Lebanon State Forest, Burlington and Ocean Counties, New Jersey. This paper contains data on each type of animal influence that was observed, but no attempt is made to list influences which have been cited by other authors. Neither is there any suggestion that the effects chronicled here are of equal importance. Some have a very minor impact on the regional vegetation; others have widespread and enduring impacts and may contribute significantly to the faunal control of vegetation.

McCORMICK, J. and J. W. ANDRESEN. 1960b. Infestations of pitch

and shortleaf pines by the red pine sawfly in southern New Jersey. Amer. Museum Novitates 2032:1-6. (D)

McCORMICK, J. and J. W. ANDRESEN. 1963. The role of <u>Pinus</u> <u>virginiana</u> Mill. in the vegetation of southern New Jersey. N. J. Nature News 18:27-38. (D)

Location: Millville (35)

Keywords: Secondary Succession

Abstract: <u>Pinus virginiana</u>, the Virginia or scrub pine, is the potential old field forest tree on some 50,000 acres of the New Jersey Coastal Plain. Small, scattered stands occur from New Brunswick, Middlesex County, southwestardly in a narrow belt along the western margin of the Pine Barrens to Delaware Bay. In Cumberland County, between the cities of Bridgeton and Millville, the Virginia pine occupies several hundred acres of old farmland and is a conspicuous component of the vegetation of the region.

McCORMICK, J. and J. W. ANDRESEN. 1975. New Jersey Pine Barrens shrub cover: stable for 42 years. Bull. N. J. Acad. Sci. 20:18-19. (D)

Location: Lebanon State Forest (8,16)

Keywords: Wildfire; Species Composition; Upland Pine-Oak Forest

McCORMICK, J. and M. F. BUELL. 1957. Natural revegetation of a plowed field in the New Jersey pine barrens. Bot. Gaz. 118:261-264. (D)

Location: Mount Misery (8)

Keywords: Secondary Succession; Flora

Abstract: The vegetation on a formerly cultivated field in the New Jersey Pine Barrens was surveyed 5 and 13 months after abandonment. Both surveys indicated that <u>Panicum</u> <u>virgatum</u>, <u>P. capillare</u> and <u>Cyperus filiculmis</u> var. <u>macilentus</u> were the most important components of the vegetation. The second survey revealed 53 species not encountered in the first survey. The total vascular flora of the 1-acre field was found to consist of 113 species. This is an extremely diverse flora for an area of this size in the Pine Barrens.

McCORMICK, J. and M. F. BUELL. 1968. The Plains: pigmy forest

of the New Jersey Pine Barrens, a review and annotated bibliography. Bull. N. J. Acad. Sci. 13:20-34. (R)

Location: Plains (17,26,27)

Keywords: Locations; Topography; Land Use; Geology; Map; Plains Vegetation Defined; Plains Development Hypotheses; Fire

Abstract: The loction, size, topography, land use, geology and soils and definition of Plains forest communities is presented, including a map of the Plains areas as mapped by Harshberger, and Lee and Millen. A historical review of proposed explanations for Plains vegetation development is presented along with an annotated bibliography of Plains literature.

McCORMICK, J. and L. JONES. 1973. The Pine Barrens vegetation geography. N. J. State Museum Res. Rept. 3:1-71, Trenton, N. J. (D)

Location: General

Keywords: Vegetation Maps

McCORMICK, J. et al. 1957. Resurveys of permanently marked quadrats following a severe wildfire in the New Jersey pine barrens. Ecol. Soc. Amer. Bull. 38:98. (A)

McNAMARA, J. H. 1976. Population biology of <u>Amphicarpum purshii</u> in the New Jersey Pine Barrens. M.S. Thesis, Rutgers University, New Brunswick, N.J. 32pp. (D)

Location: Atsion (24); Hampton Furnace (15); Cedar Bridge (17,18); Lacey Road (8,9)

Keywords: Peanutgrass; Soils; pH; Reproduction

Abstract: Five New Jersey populations of <u>Amphicarpum</u> <u>purshii</u> (an annual panicoid grass) were investigated as to total allocation of biomass to reproduction and its distribution between aerial chasmogamous and subterranean cleistogamous inflorescences. Germination of both types of seed was documented, for the first time, in not only the field but under three laboratory temperature regimes. Overall, approximately 29% of the biomass was allocated to reproduction. On a population basis, subterranean inflorescences accounted for 37 to 100% of the reproductive basis, and these seed (five times heavier but fewer in number) were the source of most surviving seedlings. Cleistogamous spikelets contained caryopses significantly more frequently than chasmogamous spikelets. The ratio of the number of viable aerial seed to the number of viable subterranean seed increased from 0/4 to 4/2 with recentness and/or frequency of disturbance. As the pioneer species in secondary succession, <u>Amphicarpum purshii</u> thus produces a larger subterranean propagule, with greater seedling vigor and a higher probability of local reproductive success, and also a smaller aerial propagule in larger numbers with potentially greater genetic variability.

McQUILKEN, W. E. 1935. Root development of pitch pine, with some comparative observations on shortleaf pine. Jour. Agr. Res. 51:983-1016. (D)

Location: Lebanon State Forest (8,9); Ockanickon Forest, Medford (6)

Keywords: Seedlings; Saplings; Secondary Branches; Lateral System; Mature Root Systems; Branch Origin; Heavy Soils; Absorption; <u>Pinus rigida; Pinus echinata</u>

Abstract: The root system of Pinus rigida was studied by the direct, dry method in the pine-barren section of New Jersey. It attains a moderately extensive development both vertically and horizontally. The basic plan consists of a taproot from which 15 to 30 horizontal branches originate and extend radially in the surface layers of soil. From these primary branches horizontal and vertical secondary branches develop; these in turn give off tertiary branches, and so on. Normally the root system occupies a roughly circular area of topsoil; in all of this area except the marginal parts it has extensive contacts with the subsoil through the development of vertical, or sinker, roots. Seedlings are predominantly taprooted. They reach depths varying from 3-12 inches during the first season of growth. The taproots of seedlings 4-5 years old reach depths of 15-24 inches, and the strongest laterals approximate the same length. Plants of this age are semidecumbent; a permanent crook persists at the ground line long after they have become rigidly erect. The taproots of plants 8-9 years old reach depths of 1.5-2.5 feet, and the strongest laterals approximate the same length. Plants of this age usually are erect. Saplings 12 years of age are beginning to display regular whorls of stem branches, and are assuming the aspect of a tree. Taproots reach depths of 3-4 feet, and the strongest laterals extend 6-8 feet. (in mature trees) lateral roots function mechanically as props or braces, and only incidentally as guy wires. Thickening is stimulated by compression. and not by tensile strain. This is conclusively demonstrated by the eccentric development of the root systems of leaning trees. Poor development of tops is associated with inferior root systems. Replacement tips develop following the death of the terminal portion of a root only when death has not extended back into the region where secondary wood completely encircles the primary xylem. Pitch pine is capable of extensive root growth below the water table in saturated soils. The descending branches of taproots under water sometimes are arranged in a peculiar and characteristic fan-shaped mass, the explanation of which is obscure. Trees growing on saturated soils appear to be in full health and vigor. On sloping sites, the primary lateral branches generally parallel the soil surface, both uphill and downhill. On heavier soils, root development tends to be less extensive, both horizontally and vertically, than it is in the sandy soils of the Coastal Plain. Root fusions occur occasionally, on both Pinus rigida and P. echinata, between roots of the same or of different systems. The fine roots of the higher orders, through which most absorption presumably occurs, are most profusely developed in the upper soil layers, and frequently extend into the raw surface humus. The ultimate branches of vertical roots are generally coarser and are produced in much less profusion. Nearly all root tips become dormant, and many die, during the dry periods of midsummer. Growth takes place mostly in spring and fall. Mycorrhizae are a conspicuous feature of pitch pine roots. Their period of growth coincides with that of nonmycorrhizal tips. They are found at all depths on both drained and saturated soils, but attain their greatest profusion in the surface organic layer. With respect to adaptations to xeric sites, the root systems of pitch pine show no apparent superiority over those of many other species of trees.

McQUILKEN, W. E. and S. LITTLE. 1952. Deer repellent fails to protect pine seedlings. NE. For. Expt. Sta. Res. Note 15:1-4, U.S.D.A. For. Serv., Upper Darby, Pa. (D)

MEIER, F. R. 1903. Forest fires in New Jersey during 1902. Ann. Rept. State Geol. 1902:99-107, N. J. Geol. Serv., Trenton, N. J. (D)

MEIER, F. R. 1904. Forest fires in New Jersey during 1903. Ann. Rept. State Geol. 1903:47-71, N. J. Geol. Surv., Trenton, N. J. (D)

MEIER, F. R. 1905. Forest fires in New Jersey during 1904. Ann. Rept. State Geol. 1904:275-289, N. J. Geol. Surv., Trenton, N. J. (D)

MIRICK, S. M. and J. A. QUINN. 1976. Pollination in <u>Gaultheria</u> procumbens. Bull. N. J. Acad. Sci. 21:21. (A) Location: Not given

Keywords: <u>Bombus;</u> Seed Production

Abstract: Pollination mechanisms in <u>Gaultheria</u> procumbens were studied at three sites in the New Jersey Pine Barrens. Pollinator exclusion methods produced no appreciable difference in seed set between experimental plants and controls at all three sites, indicating that <u>G</u>. procumbens is autogamous. However, insect visitors were common. Captured individuals belong almost exclusively to the genus <u>Bombus</u>. Bee species identification will be presented as well as an analysis of pollen loads. In general, at least under prevailing conditions at the study sites, the number of fruits produced in the fall comprise a small percentage of buds set in the spring.

MITCHELL, J. G. 1977. Its not so barren in the pines. Sierra Club Bull. 62(7):4-5,26-27. (N)

MOLDENKE, H. N. 1935. A list of plants observed at and near The Pines, Branchville, N. J., during the Branchville Nature Conference, May 24-26, 1935. (Privately printed, no address given) (N)

MONTGOMERY, J. 1961. Comparative floristic study of two New Jersey bogs. Bull. N. J. Acad. Sci. 6:13. (A)

Location: Bennett Bog (43,44)

Keywords: Ericads; Vegetative Distribution

Abstract: A comparative floristic study of two bogs in the state of New Jersey was made with the emphasis on the geographical affinities of the bog flora. Bennett Bog, in Cape May County, is an example of a southern type bog; Uttertown Bog, in Passaic County, is an example of a northern type bog. The two bogs differ as to geology, glacial history and soils. The flora of the two bogs was found to be nearly distinct. Bennett Bog is a bog of grasses and sedges and composites, while Uttertown Bog is a bog of ericaceous plants and sedges. Several plants reach their northern limit at Bennett Bog, other species of the bog reach their northern limit of the New Jersey Pine Barrens. Several northern species approach their southern geographical limit in the latitude of northern New Jersey. Thus we have in two bogs, located 150 miles from each other, southern plants reaching their northern limit in bogs in southern New Jersey and northern plants reaching their southern limit in bogs in northern New Jersey.

MONTGOMERY, J. D. 1963. Flora of the Bennett Bog Wildlife Sanctuary, N.J. N.J. Nature News 18:111-124. (D)

Location: Bennett Bog (43,44)

MOORE, E. B. 1936. Seedling-sprout growth of shortleaf and pitch pine in New Jersey. Jour. For. 34:879-882. (D)

Location: (Inferred) Lebanon State Forest (8,9); Wharton State Forest (14,15,16,17,23,24,25,26)

Keywords: Reproduction; Fire; Clear-cutting; Management

MOORE, E. B. 1939. Forest management in New Jersey. N. J. Dept. Conserv. Develop., Trenton, N. J. (N)

MOORE, E. B. 1940. Forest and wildlife management in South Jersey Pine Barrens. Jour. For. 38:27-30. (D)

MOORE, E. B. 1943. Practical forestry in New Jersey. N. J. Dept. Conserv. Develop., Trenton, N. J. (N)

MOORE, E. B. and A. F. WALDRON. 1938. Southern white cedar. Div. Forests Parks, N. J. Dept. Conserv. Develop., Trenton, N. J. 4p. (R)

MOORE, E. B. and A. F. WALDRON. 1940a. A comparison of the growth of oak and pine in southern New Jersey. Tech. Note 10:1-6, Div. Parks Forests, N. J. Dept. Conserv. Develop., Trenton, N. J. (D)

MOORE, E. B. and A. F. WALDRON. 1940b. Growth studies of southern white cedar in New Jersey. Jour. For. 38:568-572. (D)

Location: Lebanon State Forest (8,9)

Keywords: Site Quality; Thinning; Mortality; Economic Aspects; <u>Chamaecyparis</u> thyoides

MOORE, E. B., G. E. SMITH and S. LITTLE. 1955. Wildfire damage reduced on prescribe-burned areas in New Jersey. Jour. For. 53:339-341. (D)

MOORE, E. B. et al. 1942. Forest fuel types of New Jersey.

Allegheny For. Expt. Sta., U.S.D.A. For. Serv., Upper Darby, Pa. 56p. (D)

MOUL, E. T. and H. F. BUELL. 1979. Algae of the Pine Barrens. Chapter 24 <u>In</u> Forman, R. T. T. (ed.). Pine Barrens: ecosystem and landscape. Academic Press, New York. pp.425-440. (R)

Location: General

Keywords: Habitats; Ecology; Flora; Species Key; Chlorophyta; Euglenophyta; Chrysophyta; <u>Sphagnum</u>

Abstract: The composition of the algal flora is strongly linked to the acid waters of three major habitat types present in the New Jersey Pine Barrens, i.e., slowly moving streams, ponds and lakes with dams, and poorly drained lowlands with Sphagnum moss present. Green algae are common and well represented by an abundance of desmids, plus other members of the Zygnematales. Yellow-green algae. particularly diatoms, are abundant. Euglenoids are common, and of the red algae, Batrachospermum species and Audouinella are present. In species number and biomass, blue-green are unimportant. A list of all of the 360 known algal taxa is given, together with available information on sites of collections, habitats, seasonality and abundance of each species.

MOUL, E. T. and M. F. BUELL. 1955. Moss cover and rainfall interception in frequently burned sites in the New Jersey Pine Barrens. Bull. Torrey Bot. Club 82:155-162. (D)

Location: Mt. Misery, Lebanon State Forest (8)

Keywords: Prescribed Burning; Bryophytes; Lichens; Water Relations

Abstract: Prescribed burning, while removing the litter layer, favors development of a bryophyte-lichen layer. This layer may cover as much as 48% of the ground. Three species of turf type represent 98% of the moss cover, one species of cushion type little over 1%, and three species of mat type cover about 0.5%. Lichens cover nearly as much area as bryophytes. Under laboratory conditions, well developed moss mats of the kind studied when air dried may absorb an average of 0.62 inches of rainfall, ranging from 0.52 (Dicranum) to 0.68 (<u>Ceratodon</u> and <u>Leucobryum</u>). Well developed lichen mats may absorb from 0.15 inches to 0.28 inches depending on the species. Assuming the mosses dry out completely between storms, they may intercept as much as 50% of the throughfall where they occur. Lichens may intercept about half as much as the mosses. As an interceptor of precipitation, the bryophyte layer, even at its maximum, is, on an area basis, probably never as important as the thick, continuous litter layer of areas not subjected to prescribed burning.

MUNTZ, J. P. 1959. The changing geography of the New Jersey 1600-1900. Ph.D. Thesis, Rutgers Univ., woodlands. New Brunswick, Ν. J. 287p. (D) OLSSON. H. 1976. Α phytosociological classification of the New Jersey Pine Barrens. Bull. N. J. Acad. Sci. 21:18. (A)

Location: New Lisbon (7); Browns Mills (8); Whiting (9); East Plains (26,27)

Keywords: Floristic Composition; Habitats

Abstract: Within the area defined by New Lisbon, Browns Mills. Whiting and East Plains the vegetation has been classified into plant communities with respect to floristic composition and habitat, e.g. microclimate, soil and nutrients. Forests occupy a main part of the area studied, 26 stands. Pine- and oak forests occur in drier sites with distinct podzols or disturbed soil profiles due to fire effects and fluctuations in the water table. In a Pinus rigida - Quercus ilicifolia community temperature, light and humidity can be 90F, 800 ft-c and 75% respectively on the ground in summer. The heliophilous <u>Cladonia</u> <u>caroliniana</u> -Breweria pickeringii community shows 110F, 12,000 ft-c and 40% respectively. Cedar swamps, red maple swamps with Nyssa sylvatica and sweet gum stands growing on richer soils are found in wet and moist habitats. In contrast to the closed cedar swamps poor in species, lumbered sites, wood edges and seep, adjacent to thickets, include a large number of species. In periodically inundated places Sphagnum pulibrum and S. tenellum are reported. The natural bogs often with a homogeneous vegetation of Chamaedaphne calyculata differ from the artifical cranberry bogs containing several plant communities due to water gradients and stages of succession in the abandoned fields. The vegetation of the dikes is favored by regular cutting. A Polygala lutea - Habenaria blephariglottis community occurs in disturbed sites, where <u>Sphagnum</u> <u>compactum</u> and <u>S</u>. <u>strictum</u> are preserving the soil Old fields, wheel-tracks and roadsides moisture. are examples of very unstable habitats, often rich in species. Diodea teres and Aristida spp. are found in the driest places.

OLSSON, H. 1979. Vegetation of the New Jersey Pine Barrens: a phytosociological classification. Chapter 14 <u>In</u> Forman, R. T. T. (ed.). Pine Barrens: ecosystem and landscape. Academic Press, New York. pp.245-263. (R)

Location: General

Keywords: Forests; Thicket-bogs; Marsh-sod; Stream-pond; Floristics; Releves

Abstract: The vegetation of the New Jersey Pine Barrens was analyzed using European phytosociological methods to show the floristic diversity of, and the relationships within, the vegetational pattern. Trees, shrubs, herbs, bryophytes. and lichens sampled in 247 releves formed the basis of a hierarchial classification. Six major vegetation types, (1) pine-oak forest, (2) white cedar-red maple swamp, (3) thicket-bog, (4) marsh-sod, (5) stream-pond, and (6) old field (including roadsides), comprised 19 distinct vegetational entities. Fifty-one finer subdivisions of the vegetational entities were delineated. Human activities, including drainage and the development of lakes, roads, sand and turf removal, abandoned agriculture, and cranberry bog development, are responsible mainly or entirely for a third of the types of vegetation at all three levels of classification. Human-caused fires, fire control, and cutting are significant in several additional types. The number of plant species in most open unstable environments exceeds that in closed shady sites.

OLSVIG, L. S. 1980. A comparative study of northeastern Pine Barrens vegetation. Ph.D. Thesis, Cornell Univ., Ithaca, N.Y. 479p. (D)

Location: General

Keywords: Ordination; Productivity Analysis; Nutrients; Fire; Genetics; Drought

OLSVIG, L. S., J. F. CRYAN and R. H. WHITTAKER. 1979. Vegetational gradients of the Pine Plains and Barrens of Long Island, New York. Chapter 15 <u>In</u> Forman, R. T. T. (ed.). Pine Barrens: ecosystem and landscape. Academic Press, New York. p.265-282. (R)

Location: Westhampton, Long Island, New York

Keywords: Ordination; Soils; Vegetative Compositions; Disturbances; Plains; Uplands; Lowlands

Abstract: The relationship of the Long Island pine plains, a forest of dwarf pitch pine (<u>Pinus rigida</u>), to surrounding pine barrens communities and to the New Jersey Pine Plains is examined. Three ordination techniques were applied to vegetation samples from 42 Long Island and three New Jersey stands. Soil texture and nutrients were measured, and degree of disturbance was estimated. The sample Long Island communities relate to one another along a primary vegetational gradient from oak-pine forests through pine barrens (pine forests with shrub oak and heath undergrowth) and transitional scrub (dominated by scrub oak <u>Quercus</u> <u>ilicifolia</u>) to pine plains. Along this primary gradient, soil nutrient content and the percentage of silt and clay decrease. A secondary vegetational gradient leads from the pine plains to heaths (dominated by vaccinioid heath shrubs about 0.5 m tall) and is correlated with increasing disturbance. The New Jersey Pine Plains appear more mesic and less disturbed than the Long Island Pine Plains. The Long Island pine plains are interpreted as a distinctive plant community adapted to a combination of interrelated environmental factors, including soil texture, drought stress, low soil fertility and frequent fire.

PATRICK, R., B. MATSON and L. ANDERSON. 1979. See HYDROLOGY citation.

PEEL, B. A. 1980. See GENERAL REFERENCES citation.

PETERS, J. E. 1893. Notes on the flora of southern New Jersey. Bull. Torrey Bot. Club 20:294-295. (D)

Location: Atlantic County (23,24,30,31,32,33,34,36,37, • 38,39,40,41,43,44,45)

PETERSON, G. A. 1949. Keys to the herbaceous dicotyledons of New Jersey: based on vegetation structure. Ph.D. Thesis, Rutgers Univ., New Brunswick, N. J. p. (D)

PHILLIPS, J. J. 1963. Advance reproduction under mature oak stands of the New Jersey coastal plain. U.S.D.A. For. Serv. Res. Note NE-4:1-5. (D)

PINCHOT, G. 1899a. A study of forest fires and wood production in southern New Jersey. Ann. Rept. State Geol. 1898:1-102 (Appendix), N.J. Geol. Surv., Trenton, N.J. (D)

PINCHOT, G. 1899b. The relation between forestry and geology in New Jersey. Ann. Rept. State Geol. 1899: Rept. on Forests pp.103-172, Trenton, N.J. (D)

PINCHOT, G. 1900. The Plains. Ann. Rept. State Geol. 1899:125-130, N.J. Geol. Surv., Trenton, N.J. (R)

(

PINELANDS COMMISSION. 1980. See GENERAL REFERENCES citation.

PINELANDS ENVIRONMENTAL COUNCIL. 1974. See GENERAL REFERENCES citation.

PINELANDS ENVIRONMENTAL COUNCIL. 1975. See GENERAL REFERENCES citation.

PITT, D. T., C. S. BECKWITH and C. J. GRANT. 1933. A survey of the cranberry and blueberry industries in New Jersey. Circ. 232:1-34, N.J. Dept. Agr., Trenton, N.J. (R)

POTZGER, J. E. 1945. The Pine Barrens of New Jersey, a refugium during Pleistocene times. Butler Univ. Bot. Studies 7:1-15. (D)

POTZGER, J. E. 1952. What can be inferred from pollen profiles in the New Jersey Pine Barrens. Bartonia 26:20-27. (D)

Location: Bidwell Marsh (42); North Branch Bog (8); Tuckerton (35);

Keywords: Peat; Bog Forests; Succession; Plant Distributions; Geologic History

PRICE, T. P. 1895. Short sketch of a forest fire. Forester 1:60-61. (N)

PRICE, T. P. 1907. Report of state fire warden. 2nd Ann. Rept. 1906:19-21, Forest Park Reservation Commission, Trenton, N.J. (R)

PRICE, T. P. 1908. Report of state fire warden. 3rd Ann. Rept. 1907:49-74, Forest Park Reservation Commission, Trenton, N.J. (R)

PRICE, T. P. 1909. Report of forest fire service. 4th Ann. Rept. 1908:42-54, Forest Parks Reservation Commission, Trenton, N.J. (R)

PURVIS, E. R. 1964. Crop production on high water table soils of the New Jersey Pine Barrens. N.J. Agr. Expt. Sta. Bull. 806:1-15, New Brunswick, N.J. (D)

RACHELE, J. D. 1976. Palynology of the Legler lignite: a

deposit in the Tertiary Cohansey Formation of New Jersey, U.S.A. Rev. Palaeobot. Palynol. 22:225-252. (D)

Location: Legler (4)

Keywords: Kirkwood Formation; Beacon Hill Formation; Bridgeton Formation; Pensauken Formation; Cape May Formation; Vegetation; Climate; Physiography; Lithology

Abstract: Six measured sections of lignite and related Cohansey formation sediments of the were studied palynologically reconstructing the vegetation and environment of the time of deposition and ascertaining the age of the deposit. Sections were exposed in a pit located Legler, New Jersey, approximately 3.2 km north of at Lakehurst. This is the first reported study of pollen of this formation. Pollen and spores of 40 taxa, consisting of 5 cryptograms, 4 gymnosperms and 31 angiosperms were encountered in the lignite. Quercus and associates, Gordonia, Rosaceae, <u>llex</u> and <u>Clethra</u>, form the lowermost stratigraphic assemblage. A middle assemblage consists of Quercus-Nyssa in association with the Ericaceae and Quercus-Pinus makes up the uppermost Polypodiaceae: assemblage. Several, now predominantly warm-temperate to genera, for example, <u>Cyrilla</u>, tropical Jussiaea, Englehardia, Gordonia and Cyathea, are also represented. Dinoflagellates in the upper portions of the sections indicate a transitory estuarine setting. The dominant vegetation of <u>Quercus</u>, <u>Pinus</u>, <u>Carya</u> and the warm-temperate genera, depict a climate generally warmer and wetter than at present. Pollen assemblages reflect a local environment that was subject to marine transgression and subsequent regression. The age of the deposit is believed to be late Miocene or early Pliocene.

REASONER, A. 1940. Jersey bogs yield sphagnum moss. Penn Farmer (November 16). 5p. (N)

REDFIELD, J. H. 1869a. On the occurrence of <u>Corema</u> <u>conradii</u> in New Jersey. Proc. Acad. Nat. Sci. Philadelphia 21:91-92. (D)

Location: Cedar Bridge (18)

REDFIELD, J. H. 1869b. <u>Corema conradii</u> (Torrey). Amer. Nat. 3:327-328. (D)

Location: Cedar Bridge (18); Pemberton (7)

REDFIELD, J. H. 1869c. Note on the first discovery of Schizaea

0

pusilla. Proc. Acad. Philadelphia 21:13. (D)

Location: Quaker Bridge (24)

REDFIELD, J. H. 1876. Dr. Torrey's first trip to the Pines. Bull. Torrey Bot. Club 6:82-84. (N)

Location: Quaker Bridge (24)

Keywords: Schizaea

REDFIELD, J. H. 1884. <u>Corema conradii</u> and its localities. Bull. Torrey Bot. Club 11:97-101. (D)

Location: Pemberton Mills (7); Cedar Bridge (18); Plains (17,26,27)

Keywords: Empetrum; Pinus rigida

REDFIELD, J. H. 1889a. Notes on <u>Corema conradii</u>. Proc. Acad. Nat. Sci. Philadelphia 41:135-136. (D)

Location: General; Plains (17,26,27)

Keywords: Pinus rigida

REDFIELD, J. H. 1889b. <u>Corema</u> in New Jersey. Bull. Torrey Bot. Club 16:193-195. (D).

Location: West Plains (17)

Keywords: <u>Corema conradii; Pinus rigida; Quercus</u> <u>ilicifolia</u>; <u>Arctostaphylos uva-ursi; Pyxidanthera</u>

REDFIELD, R. W. 1961. Flowering plants of New Jersey: Pyxie (<u>Pyxidanthera barbulata</u>). N. J. Nature News 16:29. (N)

REDFIELD, R. W. 1962. The ferns of New Jersey: Curly Grass Fern (<u>Schizaea pusilla</u>). N. J. Nature News 17:120. (N)

REDFIELD, R. W. 1963. Flowering plants of New Jersey: Arethusa (<u>Arethusa bulbosa</u>). N. J. Nature News 18:158. (N)

REDFIELD, R. W. 1964. Flowering plants of New Jersey: Swamp Pink (<u>Helonias bullata</u>). N. J. Nature News 19:145. (N) REDFIELD, R. W. 1965. Flowering plants of New Jersey: Spreading Pogonia (<u>Cleistes divaricata</u>). N. J. Nature News 20:20. (N)

REIFSNYDER, W. E. and J. W. LULL. 1965. Radiant energy in relation to forests. U.S.D.A. Tech. Bull. 1344, Washington, D.C. (D)

RENLUND, R. N. 1950. Aquatic vegetation of some New Jersey freshwater lakes. Lakes and Ponds:165-171, N.J. Fisheries Surv. Rept. 1, Trenton, N.J. (D)

Location: Colliers Mills (3)

Keywords: Flora

REYNOLDS, P. A., K. A. GIGLIELLO, T. W. FROMM, K. G. CARLSON, R. J. KAMINSKI and M. K. REYNOLDS. 1978. Nutrient biomass for the tree stratum of New Jersey Pine Barrens hardwood swamp. Plant Physiol. 61 (Supplement 4):79.

Location: Pomona (39) Keywords: <u>Acer rubrum; Chamaecyparis thyoides</u>; Minerals

RIEMER, D. N. and S. J. TOTH. 1968. A survey of the chemical composition of aquatic plants in New Jersey. N.J. Agr. Expt. Sta. Bull. 820:1-14, New Brunswick, N.J. (D)

Location: Tom's River (11); Chatsworth (16); Cape May (51)

Keywords: Water Chemistry

RIGGS, G. B. 1940a. The development of sphagnum bogs in North America. Bot. Rev. 6:666-693. (R)

Location: Buckingham (9); Ong's Hat (8); Forked River (18,19)

Keywords: pH; Flora; Peat; Convex Bogs; Flat Bogs

RIGGS, G. B. 1940b. Comparisons of the development of some sphagnum bogs of the Atlantic Coast, the interior, and the Pacific Coast. Amer. Jour. Bot. 27:1-14. (D)

Location: Buckingham (9); Ong's Hat (8); Forked River

.

Botany

(

(18,19)

Keywords: <u>Chamaecyparis;</u> <u>Vaccinium;</u> <u>Kalmia</u>; Peat Cores

RIGGS, G. B. 1951. The development of sphagnum bogs in North America. II. Bot. Rev. 17:109-132. (R)

Location: General

Keywords: pH; Flora; Peat; Habitats; Convex Bogs; Flat Bogs; <u>Chamaecyparis</u>

ROBICHAUD, B. 1971. Diversity in vegetation of New Jersey. Ph.D. Thesis, Rutgers Univ., New Brunswick, N.J. (D)

ROBICHAUD, B. and M. F. BUELL. 1973. See GENERAL REFERENCES citation.

RUE, L. L. 1964. New Jersey out-of-doors: a history of its flora and fauna. Hicks Printing, N.J. (N)

SAUNDERS, C. F. 1898. Some Pine Barrens Carices. Asa Gray Bull. 6. (R)

SAUNDERS, C. F. 1900a. New Jersey Pine Barrens in July. Plant World 3:1-4. (N)

SAUNDERS, C. F. 1900b. The Pine Barrens of New Jersey. Proc. Acad. Nat. Sci. Philadelphia 52:544-549. (R)

Location: General

Keywords: Flora; Plains; Species Distributions

SAWHILL, G. S. 1977. The effect of the spray irrigation of secondary treated effluent on the vegetation, soils and groundwater quality in a New Jersey Pine Barrens habitat. Ph.D. Dissertation, Rutgers University, New Brunswick, N.J. 182pp. (D)

Location: Stockton State College, Pomona (39)

Keywords: Pine-Oak Forest; Soil Chemistry; Vegetation Composition

Abstract: The chemical and physiochemical characteristics

U

of effluent, groundwater, soils and vegetation of the Stockton State College spray disposal system and control area at Pomona, New Jersey were monitored to evaluate the physical and chemical capabilities of the sandy soils of the pine barrens region to renovate secondary treated effluent. The area is characterized by a pine-oak ecosystem. continential climate with prevailing land and sea breezes, and acid. sandy soils. Initial construction errors resulted in the removal of vegetation in the irrigation area and the application of a portion of the effluent to an area with a seasonally high water table approaching the surface. Seasonal samples of effluent and groundwater were collected October 1973 to June 1975. Monthly effluent from applications averaged 21.3 ha-cm/ha (8.3 ac-in/A). With the exception of Si and Ni, the monitored chemical constituents in the effluent showed significant seasonal variations. The electrical conductivity, pH and the concentrations of Ca, Mg, K, Na, NH4(N), NO3(N), C1, and SO4 were significantly higher in the renovated groundwater than in the groundwater of the control area. Average NO3(N) concentrations of the renovated water showed dramatic increases over those of the groundwater in the control areas and exceeded EPA standards for potable water. Vegetation samples were collected during the winter and summer of 1974. The developing flora of the laterals was primarily composed of species not normally associated with the previously undisturbed pine-oak. oak-pine woodland communities. Significant increases, as the result of treatment, in the percentage of total N, crude protein, Ca, Mg, Na, K, P, Cl and Cu were noted in both the winter and summer vegetation. Soil samples analyzed for physical and chemical properties showed an increase in the base saturation, a significant increase in sand at a profile depth of 0 to 8 cm (0-3.2 in) and clay at a profile depth of 12 to 25 cm (4.7 to 9.8 in), and a significant decrease in the hydraulic conductivity at a profile depth of 12 to 25 cm⁻ (4.7 to 9.8 in). Cations principally responsible for the increased base saturation of the treated soils were Na and Ca. Groundwater levels were not significantly affected by effluent applications.

SCHWEITZER, D. F., T. M. PELCZAR and R. W. FREDRICKSON. 1972. Post-fire recovery in the New Jersey Pine Barrens. Amer. Jour. Bot. 59:677. (A)

Location: Not Given

Keywords: <u>Vaccinium</u> <u>vacillans</u>; <u>Gaylussacia</u> <u>frondosa</u>; <u>Pinus rigida; Quercus coccinea</u>; <u>Quercus velutina</u>

Abstract: First-season recovery after a fire was studied in a pine-oak association in the Pine Barrens of New Jersey. This stand has a known fire history. Quadrats and transects were used to determine survival rates for various plants and

the manner in which survival occurred. Analysis of shrubs shows that the blueberry (Vaccinium vacillans) sprouts relatively more vigorously than the huckleberry (Gaylussacia baccata) or dangleberry (Gaylussacia frondosa), the only other major understory species. Data in the literature indicate that blueberry declines in importance more rapidly than the others as the New Jersey Pine Barren forests Thus, blueberry seems to be essentially an early mature. successional species in the region. Among the trees, virtually all hardwoods had been killed to the ground and had sprouted back from the base or root. Most pines were damaged but sprouting anew either from the base, trunk, or limbs, or two or all three sources. However, a considerable escaped injury althogether, and others were number completely killed. Pitch pine (Pinus rigida) was the only woody plant found reproducing by seed. It is believed to be largely fire dependent in this area, as it does not seem to persist well in more mature stands. It has been suggested in the literature that the potential climax species for the region would be scarlet oak (Quercus coccinea) or black oak (Quercus velutina). However, frequent fires maintain a perpetual disclimax. Nonwoody plants were not important on the study area.

SEIFRITZ, W. 1953. The oecology of thicket formation. Vegetatio 4:155-164. (N)

Location: Plains (17,26,27)

Keywords: Wind; Krumholtz

Abstract: Descriptions and discussion of nine dwarfed plant communities, including the New Jersey Pine Plains. Concluded that there is one climatic factor common to all nine of these communities, and that that factor, dessicating wind, is responsible for the development and continued maintenance of these krumholtz communities by the repeated killing back of new growing tips of shoots.

SMALL, J. A. 1937. Joint trip of the Southern Appalachian Botanical Club and the Torrey Botanical Club in southern New Jersey, June 17-20, 1937. Castanea 2:88-93. (N)

SMALL, J. A. 1952. The Pine Barrens of New Jersey. Bartonia 26:19. (N)

SMALL, J. A. 1959. Guest editorial: The New Jersey Pine Region. Bull. N. J. Acad. Sci. 4:1. (N) SMITH, A. P. 1972. Survival and seed production of transplants of <u>Dionaea</u> <u>muscipula</u> in the New Jersey Pine Barrens. Bull. Torrey Bot. Club 99:145-146. (D)

Location: Oceanville (40)

Keywords: Sarracenia purpurea; Vaccinium macrocarpon

Abstract: Transplants (and/or their descendants) of <u>Dionaea</u> <u>muscipula</u> (Venus fly trap) have survived for at least 22 years and have produced viable seed in the New Jersey Pine Barrens in a bog approximately 528 km north of the species' natural northern limit.

SNYDER, D. B. and V. E. VIVIAN. 1981. Rare and endangered vascular plant species in New Jersey. Conserv. Environ. Studies Center, Browns Mills, N. J. 98pp. (D)

SDMES, H. A. 1951. Cost of prescribed burning continues to go down. NE. For. Expt. Sta. Res. Note 2:1-4, U.S.D.A. For. Serv., Upper Darby, Pa. (D)

SOMES, H. A. and G. R. MOOREHEAD. 1950. Prescribed burning does not reduce yield from oak-pine stands of southern New Jersey. NE. For. Expt. Sta. Paper 36:1-19, U.S.D.A. For. Serv., Upper Darby, Pa. (D)

SOMES, H. A. and G. R. MOOREHEAD. 1954. Do thinning and prescribed burning affect the growth of shortleaf pine? NE. For. Expt. Sta. For. Res. Note 34:1-2, U.S.D.A. For. Serv., Upper Darby, Pa. (D)

STEBBINS, G. L., E. B. MATZKE and C. EPLING. 1947. Hybridization in a population of <u>Quercus marilandica</u> and <u>Quercus</u> ilicifolia. Evolution 1:79-88. (D)

Location: Plains (17,26,27); Lakehurst (4)

Keywords: Morphology; Population Differentiation

Abstract: Population samples of <u>Quercus marilandica</u> and <u>Q</u>. <u>ilicifolia</u>, gathered at Lakehurst, N.J., were compared with herbarium sheets of these two species collected for most part outside of the region of their geographical and ecological overlap. The following characters especially were studied: leaf width, number of veins on lower part of leaf, character of leaf base, pubescence of under surface of leaves, length of mature terminal buds of adult twigs, and depth of acorn cups. Hybrid indices were computed; the Cliffwood material had the same general range of scores as the standard of \underline{Q} . <u>marilandica</u>; in the Lakehurst population approximately 37% of the individuals collected were \underline{Q} . <u>marilandica</u>, approximately 28% were \underline{Q} . <u>ilicifolia</u>, and the remainder showed varying degrees of intermediacy, the gene flow in this particular sampling being predominantly from \underline{Q} . <u>ilicifolia</u> into \underline{Q} . <u>marilandica</u>.

STEPHENSON, S. N. 1963. Vegetation change on upland sites in the Pine Barrens of New Jersey. Bull. N. J. Acad. Sci. 8:30-31. (A)

Location: Lebanon State Forest (8,9)

Keywords: Shrub; Community Compositions

Abstract: Permanent vegetation sampling units have been established in Lebanon State Forest, New Jersey. The sample sites were established in 1951 and a vegetation survey finished in 1953. A resurvey of the upland sites was conducted in 1962 with the purpose of comparing data derived from the two surveys. Before valid comparisons could be made, however, comparability of the two independently conducted surveys had to be demonstrated. Accordingly, replicate sampling was conducted during the resurvey, with results illustrating the method of sampling repeatable. Comparisons of data from the two surveys indicate the major vegetation change as taking place in the shrub stratum.

STEPHENSON, S. N. 1965a. Structure and development of the New Jersey Pine Barrens heath synusia. Bull. N. J. Acad. Sci. 10:33. (A)

Location: Not given

Keywords: Shrubs; Post-fire Revegetation; <u>Gaylussacia</u> <u>baccata; Vaccinium vacillans</u>

Abstract: Past studies in the New Jersey pine barrens have raised a number of questions dealing with the distribution and development of the low shrub stratum. This stratum or synusia which is composed primarily of members of the heath family (Ericaceae) is dominated by one or two major species, <u>Vaccinium vacillans</u> and <u>Gaylussacia baccata</u>, which are similar in form and ecological disribution. A conspicuous feature of the synusia is its highly clumped or patterned nature during early stages of development. Pattern decreases with age, usually accompanying a concurrent closure of the canopy. The ultimate or climax stage of development which is probably seldom reached in this region, appears to result in a marked reduction in synusial density and reduction of pattern. The subject of this paper is an investigation into the causes and development of pattern with particular reference to post-fire revegetation.

STEPHENSON, S. N. 1965b. Vegetation change in the Pine Barrens of New Jersey. Bull. Torrey Bot. Club 92:102-114. (D)

Location: McDonalds Branch and Middle Branch, Lebanon State Forest (8,9)

Keywords: Succession; Oak-Pine Forest

Abstract: A resurvey of the vegetation on 104 permanent sample units was conducted during the summer of 1962 in Lebanon State Forest, New Jersey. Replicate sampling was conducted to determine if the sample method used was reproducable. Comparisons of replicate sample data indicate close agreement among values derived by two independent observers for tree and shrub cover, basal area and stem numbers. Disagreement was found when comparing seedling data. Comparisons of results of the 1954 and 1962 surveys indicate a number of changes have taken place in the vegetation of the sample sites. No detectable change occurred in the canopy cover, and with one exception none in canopy space, that was statistically significant. A general increase in basal area was found, with greatest increases being found in early successional communities and insignificant increase or decrease noted in older Oak-Pine communities. Changes of stem size classes indicate a shift toward the larger size classes and an overall decrease in total stems. Comparisons of shrub cover values indicate a marked reduction of total shrub cover, apparently due to decreased shrub density. Indications are that a change in shrub population structure has occurred resulting in reduced relative importance of Vaccinium vacillans and increased relative importance of other major shrub species. Drought is offered as a possible explanation for the observed decrease in shrub cover and total stem number of tree species.

STEPHENSON, S. N. 1965c. Structure and development of upland heath synusia in the New Jersey Pine Barrens. Ph.D. Thesis, Rutgers Univ., New Brunswick, N.J. (D)

Location: McDonalds Branch and Middle Branch, Lebanon State Forest (8,9)

Keywords: Succession; Oak-Pine Forest

Abstract: Considering dispersal first, post-disturbance composition of the heath synusia is apparently dependent entirely upon residual plant parts, and in the case of denuded areas, invasion is primarily through lateral growth of rhizomes. The potential for propagation by seed is known to exist. yet it remains to be demonstrated in the field following fire. Consequently, after fire the heath dominants are already established and their distribution is altered only through differential survival within the areas previously occupied. Post-disturbance pattern is established as the result of differential response to the changed and changing environmental conditions. During the initial stages of post-fire revegetation, both species exhibit similar growth responses to the new set of environmental conditions. Initial sprout production and growth appears to be largely independent of environmental factors. Rather, it depends on the condition of the rhizome prior to disturbance. Subsequently mortality may occur among those plants situated in unfavorable sites or those which may have been most damaged by the fire, and may lead to extensive decreases in density. As canopy development resulting modification proceeds. in of the micro-environment, such as localized sites of shade and accumulation, conditions litter become increasingly favorable for rhizome proliferation and thus increased aerial stem density. At this stage, pattern is often most pronounced. With increasing stand age and canopy closure micro-environmental conditions become more uniform. resulting in larger scales of pattern in the heath synusia. Once the heath synusia is removed, reinvasion is effectively prevented by unfavorable soil conditions in the disturbed These conditions result from a greater degree of area. podzolization beneath dense growth of heaths. Extreme development of the Ao-A1 and greatest leaching occur as the result of increased litter capture where the shrub densities are greatest. Under these conditions, the rhizome systems of both species are located chiefly or entirely within the Ao-A1 horizon, and in the case of Gaylussacia, the entire root system may be restricted to this horizon. Rhizomes growing into the disturbed conditions from the original level of proliferation are subject to extremes of drying and soil temperatures, and as a result, soon produce an aerial sprout, thus ending invasion in the case of that rhizome Consequently the spread and reinvasion into a axis. disturbed site is effectively blocked until litter accumulation again becomes suitable for rapid rhizome elongation. The apparent lack of inhibitory effects between the two dominant heaths might be explained on the basis of the vertical separation of the two species in the soil. The superficial habit of Gaylussacia wherein the root systems are localized in the organic soil horizons contrasts sharply with Vaccinium which possesses roots penetrating into the B horizon. Thus the two species are drawing upon different nutrient and moisture reserves. This niche separation is apparently sufficient to allow their close association at maximum densities. The greater root depth of Vaccinium may favor the species during short term droughts when only surface moisture becomes depleted. However, during seasons such as were experienced in 1963 and 1964 in which moisture depletion is more extensive, litter-humus interception may have prevented soil moisture recharge to the B horizon depth. Consequently, under severe drought conditions <u>Gaylussacia</u> may be favored by its superficial habit. Such a mechanism may have been operative in the observed <u>Vaccinium</u> decline between the years 1953 and 1962.

STERN, W. L. and M. F. BUELL. 1951. Life-form spectra of New Jersey pine barrens forest and Minnesota jack pine forest. Bull. Torrey Bot. Club 78:61-65. (D)

Location: Lebanon State Forest (8,9)

Keywords: Flora; Pinus rigida; Pinus echinata; Fire

Abstract: Raunkiaer (1934) has shown that the life-form spectrum of the plants in an area is indicative of the prevailing climate. Life-form spectra have usually been based upon the flora (species list) of an area as a whole. The study reported here is limited to a comparison of the life-form spectra of two apparently comparable pine communities in two different climatic regions. Not only are the species lists of the communities used as a basis, but an attempt is also made to base the spectra on quantitative vegetational data. The two communities chosen are the pitch pine - shortleaf pine (Pinus rigida - P. echinata) of the pine barrens area of New Jersey's coastal plain, and the jack pine (P. banksiana) of northern Minnesota. Both communities are restricted to coarse, sandy soils of low pH. Shrubs of the Ericaceae are conspicuous members of both communities, a few species being common to both. Fire has been a common factor in the recent history of a large part of the area occupied by them (Hansen 1937; Sterrett 1920; Little 1946). If fire were prevented, communities of quite different composition would be established.

STEVENS, T. D. 1940. Forest succession on upland soils in the New Jersey Pine Barrens. Ph.D. Thesis, Yale Univ. School Forestry. 268p. (D)

STONE, E. L. and M. H. STONE. 1943. Dormant buds in certain species of <u>Pinus</u>. Amer. Jour. Bot. 30:346-351. (D)

Location: General

Keywords: Fire; Sprouting; Pinus rigida

STONE, E. L. and M. H. STONE. 1954. Root collar sprouts in pine. Jour. For. 52:487-491. (D)

Botany

.

STONE, H. E. and J. M. FOGG. 1933. <u>Leptoloma</u> cognatum in southern New Jersey - two notes. Bartonia 15:36-37. (D)

STONE, W. 1907a. Some new plants of southern New Jersey. Torreya 7:39-40. (D)

STONE, W. 1907b. The life-areas of southern New Jersey. Proc. Acad. Nat. Sci. Philadelphia 59:452-459. (D)

STONE, W. 1908a. The coastal strip of New Jersey and the rediscovery of <u>Lilaeopsis</u>. Bartonia 1:20-24. (N)

STONE, W. 1908b. Recent additions to our knowledge of the flora of southern New Jersey. Proc. Acad. Nat. Sci. Philadelphia 60:457-459. (D)

STONE, W. 1910. <u>Corema conradii</u> in Ocean County, New Jersey, east of the Plains. Bartonia 3:26. (D)

Location: West Creek (27)

Keywords: <u>Arctostaphylos;</u> <u>Hudsonia</u> <u>ericoides</u>; <u>Dendrium</u> (=<u>Leiophyllum</u>)

STONE, W. 1911. The plants of southern New Jersey, with especial reference to the flora of the Pine Barrens and the geographical distribution of the species. N.J. State Museum Ann. Rept. 1910:23-828, Trenton, N.J. (D)

STREET, J. F. 1909. Cruising through the New Jersey Pine Barrens. Cassina 13:19-24. (N)

STREET, J. F. 1929. The orchids of the New Jersey Pine Barrens. Yearbook Acad. Nat. Sci. Philadelphia 1928:20-25. (R)

SWIFT, E. and P. WELLS. 1960. The pitcher plant. Wild Flower 36(4):53-60. (N)

Location: General

Keywords: Sarracenia purshii

TAYLOR, N. 1912. On the origin and present distribution of the Pine Barrens of New Jersey. Torreya 12:229-242. (D)

Botany

Page 98

Location: General Keywords: Beacon Hill Formation; Geologic History

TAYLOR, N. 1915. Flora of the vicinity of New York: contribution to plant geography. Memoirs N.Y. Bot. Gardens Vol. 5. (D)

TAYLOR, W. G. 1931. Field trip of Sunday, March 29. Torreya 31:87-88. (N)

Location: West Plains (17)

TAYLOR, W. G. 1932. Brown's Mills, N.J., outing, September 25 to 27, 1931. Amer. Fern Jour. 22:28-30. (N)

Location: West Plains (17); Batsto (24); Atsion (24); Hanover Furnace (8)

TEALE, E. W. 1951. Chapter 28. The Pine Barrens. <u>In</u> North with the spring. Dodd, Mead and Co., New York. pp.272-281. (R)

TEMPEL, A. S. 1976. Racial differences in cone characteristics in <u>Pinus rigida</u> in relation to seed predation by the red squirrel (<u>Tamiasciurus hudsonicus</u>). M. S. Thesis, Rutgers Univ., New Brunswick, N.J. (D)

Location: West Plains (17); Lebanon State Forest (8,9); Chatsworth (16); Wharton State Forest (14,15,23,24)

Keywords: Cone Serotiny

Abstract: The seed - seed predator interaction between Pinus rigida and Tamiasciurus hudsonicus in the New Jersey Pine Barrens was investigated. Cones of serotinous and of non-serotinous pitch pine were collected in six sites where red squirrels are the major coniferous seed predators. Several cone characteristics were examined for evidence of evolutionary divergence between the two races as a result of squirrel foraging behavior, among them the number of seeds per cone, the number of scales per cone, and seed density (the number of seeds per cone scale). The mean number of seeds per cone did not differ significantly between non-serotinous and serotinous cones, but the mean number of scales per cone was significantly higher in serotinous cones, resulting in a lower seed density in that race. Serotinous cones collected from the Pine Plains dwarf forests, and pond pine cones collected in Maryland, areas in ----

which there was little or no squirrel predation on pine cones, contained seed densities equal to non-serotinous pitch pine cones. A model is presented which demonstrates that seed predation may cause divergence between two cone races in the absence of predator discrimination between them. The possible effects of predator release are discussed.

TEPPER, H. B. 1963. Leader growth of young pitch pine and shortleaf pines. For. Sci. 9(3):344-353. (D)

Location: Lebanon State Forest (8,9)

Keywords: Pinus rigida; Pinus echinata; Morphology

Abstract: Seedlings of <u>Pinus rigida</u> Mill. and <u>P. echinata</u> Mill. in New Jersey display highly synchronized leader elongation, often involving the formation and elongation of several buds. Winter buds of these two species are often multinodal. Initially, leader elongation is due to the extension of the basal internode of the winter bud. Subsequently, the succeeding higher internodes elongate. Each internode displays a sigmoid growth curve achieving its peak growth rate after the internode below it. As the winter bud extends, its apical meristem is reactivated, and a new terminal bud formed. In <u>P. rigida</u> seedlings this bud occasionally elongates to form a summer shoot. Open-grown <u>P. echinata</u> seedlings almost always develop one summer shoot, and many produce two.

TEPPER, H. B. and G. T. BAMFORD. 1959. Natural regeneration in bottomland hardwoods of southern New Jersey. NE. For. Expt. Sta. For. Res. Note 93:1-4, U.S.D.A. For. Serv., Upper Darby, Pa. (D)

TEPPER, H. B. and G. T. BAMFORD. 1960. Thinning sweetgum stands in southern New Jersey. NE. For. Expt. Sta. For. Res. Note 95:1-3, U.S.D.A. For. Serv., Upper Darby, Pa. (D)

THOMAS, L. S. 1967. See GENERAL REFERENCES citation.

TILLOTSON, H. S. 1952. Pine Barrens plants. Frontiers 16(4):112-113. (R)

TOBOROWSKY, P. G. 1968. Geographic distribution of 60 species of the Pine Barrens of New Jersey. Bull. N. J. Acad. Sci. 13:98. (A)

Si-

Location: General

Keywords: Species Maps

Abstract: Distribution maps were drawn to show the specific localities for each of 60 plants collected from Middlesex, Monmouth, Ocean, Atlantic, Burlington, Camden, Gloucester, Salem. Cumber land and Cape May Counties. Each map represents a qualitative survey of a particular species, regardless of the number of individuals collected. Data were collected from herbaria of The Academy of Natural Sciences in Philadelphia, The University of Pennsylvania and Rutgers University. A composite map, compiled from locations appearing on individual maps was also prepared. It is intended to serve as a botanical outline of The Pine Barrens of New Jersey.

TOMLINSON, W. E. 1941. See ZOOLOGY citation.

TOMLINSON, W. E. 1961. See ZOOLOGY citation.

•TOMLINSON, W. E. 1968. See ZOOLOGY citation.

TORREY, J. 1833. An account of several new genera and species of North American plants. Ann. N.Y. Lyceum Nat. Hist. 4:80-94. (D)

TORREY, R. H. 1931. The relation of the flora of the New Jersey Pine Barrens to the geological history of the region. Torreya 31:169-173. (D)

Location: General

Keywords: Pleistocene Epoch; Beacon Hill Formation

TRANSEAU, E. N. 1903. On the geographic distribution and ecological relations of the bog plant societies of northern North America. Bot. Gaz. 36(6):401-420. (D)

TREAT, M. 1873. Observations of the sundew. Amer. Nat. 7:705-708. (D)

Location: General

Keywords: Drosera filiformis

TREAT, M. 1882. In the Pines. Harper's New Monthly Mag. 65 (June):65-71. (N)

~

TREAT, M. 1888a. April in the Pine Barrens. Garden Forest 1:124. (N) TREAT, M. 1888b. The Pine Barrens in May. Garden Forest 1:182. (N) TREAT, M. 1888c. Among the Pines in June. Garden Forest 1:243. (N) TREAT, M. 1888d. The Pines in July. Garden Forest 1:290-291. (N) TREAT, M. 1888e. August in the Pines. Garden Forest 1:362-363. (N) TREAT, M. 1888f. The Pines in October. Garden Forest 1:435. (N) TREAT, M. 1888g. The Pines in mid-November. Garden Forest 1:494-495. (N) TREAT, M. 1888h. Christmas in the Pines. Garden Forest 1:518-519. (N) Winter in the TREAT, M. 1889. Pines. Garden Forest 2:87-88. (N) TREAT, M. 1890a. October in the Pines. Garden Forest 3:524. (N) TREAT, M. 1890b. Ornamental fruits in the Pines. Garden Forest 3:534-535. (N) TREAT. M. 1890c. The wild garden. Garden Forest 3:442-444. (N) TREAT. M. 1890d. September in the Pines. Garden Forest 3:463. (N)

TREAT, M. 1890e. Evergreens in the New Jersey Pine Region. Garden Forest 3:546-547. (N)

Page 102

TREAT, M. 1891a. The Pines at Christmas-time. Garden Forest 4:14. (N)

TREAT, M. 1891b. See ZOOLOGY citation.

TREAT, M. 1892a. Spring in the New Jersey Pines. Garden Forest 5:220. (N)

TREAT, M. 1892b. Weeds in southern New Jersey. Garden Forest 5:292. (N)

TREAT, M. 1892c. Water-plants in southern New Jersey. Garden Forest 5:363. (N)

TREAT, M. 1892d. Climbing plants in the Pines. Garden Forest 5:400. (N)

TREAT, M. 1892e. Edible plants in the Pines. Garden Forest 5:435-436. (N)

TREAT, M. 1892f. Late autumn in the Pines. Garden Forest 5:567-568. (N)

TREAT, M. 1893a. Native plants for winter decoration. Garden Forest 6:141. (N)

TREAT, M. 1893b. Summer in the Pines. Garden Forest 6:314. (N)

TREAT, M. 1894a. Winter-blooming plants in the Pines. Garden Forest 7:102. (N)

TREAT, M. 1894b. March in the Pines. Garden Forest 7:142. (N)

TREAT, M. 1894c. Early June in the Pines. Garden Forest 7:243-244. (N)

TREAT, M. 1894d. Wayside plants in the Pines. Garden Forest 7:302-303. (N)

Botany

TREAT, M. 1894e. Late autumn in the Pines. Garden Forest 7:482-483. (N)

TREAT, M. 1895a. Christmas in the Pines. Garden Forest 8:3. (N)

TREAT, M. 1895b. Troublesome grasses in southern New Jersey. Garden Forest 8:103-104. (N)

TREAT, M. 1895c. The heaths among the Pines in early winter. Garden Forest 8:492-493. (N)

TREAT, M. 1897a. Weeds in southern New Jersey. Garden Forest 10:313. (N)

TREAT, M. 1897b. Autumn flowers in the Pines. Garden Forest 10:411-412. (N)

TREAT, M. 1897c. Autumn fruits in the Pines. Garden Forest 10:471-472. (N)

U. S. DEPARTMENT OF INTERIOR. 1978. See GENERAL REFERENCES citation.

VERMEULE, C. C. and G. PINCHOT. 1900. The forests of New Jersey. Report on forests. Ann. Rept. State Geol. 1899:13-172, N.J. Geol. Surv., Trenton, N.J. (D)

VERMEULE, C. C. et al. 1900. Report on forests. Ann. Rept. State Geol. 1899:1-327, N.J. Geol. Surv., Trenton, N.J. (D)

VOIGT, G. K., B. N. RICHARDS and E. C. MANNION. 1964. Nutrient utilization by young pitch pine. Soil Sci. Soc. Amer. Proc. 28:707-709. (D)

Location: Bass River State Forest (26)

Keywords: Pinus rigida; Calcium; Potassium; Growth

Abstract: Ten pitch pines (<u>Pinus rigida</u> Mill.) ranging in age from 5 to 9 years were excavated from an abandoned gravel pit in southern New Jersey. Lateral and vertical distribution of the root systems were recorded and total soil volume occupied by roots was calculated (root system

sorption zone). In addition, the volume of soil within 1 cm of any root surface was calculated (root surface sorption zone). Contents of total and exchangeable Ca and K in these zones were related to contents of Ca and K in the trees. Exchangeable Ca and K contents in the root system sorption zone were generally higher than the total content of these nutrients in the trees while the reverse was true for the relationship between the root surface sorption zone and the Annual uptake of K by the trees was approximately tree. equal to exchangeable K content of the root surface sorption zone. Annual uptake of Ca by the trees was only about one-third of the exchangeable Ca in the root surface sorption zone indicating that average distance of movement of Ca from soil to root surface was less than that for K. Less than 10% of the total soil volume occupied by roots was utilized in absorption of Ca and K.

WAANDERS, G. L. 1974. Palynology of the Monmouth Group (Maastrichtian) from Monmouth Co., New Jersey, U.S.A. Ph.D. Thesis, Michigan State Univ., East Lansing, Mich. (D)

WAKSMAN, S. A., H. SCHULHOFF, C. A. HICKMAN, T. C. CORDON and S. C. STEVENS. 1943. The peats of New Jersey and their utilization. Geol. Serv. Bull. 55(B):9-278, N.J. Dept. Conserv. Develop., Trenton, N.J. (R)

WATTS, W. A. 1979. Late Quaternary vegetation of central Appalachia and the New Jersey Coastal Plain. Ecol. Monogr. 49(4):427-469. (D)

WEBSTER, H. H. and C. H. STOLTENBERG. 1958. The timber resources of New Jersey. NE. For. Expt. Sta., U.S.D.A. For. Serv., Upper Darby, Pa. 41p. (R)

Location: General

Keywords: Timber Inventory; Major Forest Types (Map)

WEISS, H. B. and E. WEST. 1924. Insects and plants of a dry woods in the Pine Barrens of New Jersey. Ecology 5:241-253. (D)

Location: Lakehurst (4)

Keywords: Insect Food Habits; Herbaceous Flora

WHARTON SUBCOMMITTEE. 1956. Management policies of the Wharton Tract. Trenton, N.J. 18p. (D)

Botany

Location: Wharton State Forest (14,15,23,24,25)

WHERRY, E. T. 1920. Correlation between vegetation and soil acidity in southern New Jersey. Proc. Acad. Nat. Sci. Philadelphia 72:113-119. (D)

WHERRY, E. T. 1922. Soil acidity preferences of some eastern conifers. Jour. For. 20:488-496. (D)

Location: General

Keywords: <u>Pinus rigida;</u> <u>Chamaecyparis thyoides;</u> <u>Pinus</u> <u>taeda;</u> <u>Pinus echinata</u>

WHERRY, E. T. 1924. Notes on some local plants and their soil acidity. Bartonia 8:33-34. (D)

Location: Whitesbog (8)

Keywords: Ophioglossum vulgatum Varieties

WHERRY, E. T. 1932. Ecological studies of serpentine-barren plants. I. Ash composition. Penn. Acad. Sci. Proc. 6:32-38. (D)

WHITTAKER, R. H. 1979. Vegetational relationships of the Pine Barrens. <u>In</u> Forman, R. T. T. (ed.). Pine Barrens: ecosystem and landscape. Academic Press, New York. pp.315-331. (R)

Location: New Jersey; New York (Long Island)

Keywords: Vegetational Pattern; Soil Moisture Gradient; Soil Texture Gradient; Disturbance; Climate; Fire

Abstract: The vegetation of the Pine Barrens is distinguished by its strong differentiation of plant communities in an area of low relief and by the widespread occurrence of dry pine and heath communities in a humid, forest climate. Major features of the pattern relate to three groups of environmental factors, i.e., a soil moisture gradient (swamp forest to dry pine-oak forest), soil texture and nutrient relations (oak forest through oak-pine and pine-oak to the dwarf Pine Plains), and disturbance. Occurrence of pine-oak forests and dwarf pine plains in a deciduous forest climate probably results from: (a) sandy soils with low water- and nutrient-holding capacity that (b) subject the vegetation to periodic drought, and consequently to frequent fire; and (c) permit nutrient loss from the soil to low levels that support regrowth of (d) pine and shrub communities susceptible to another fire. The dwarf Pine Plains are interpreted as a soil-determined climax representing these interactions at their extreme for the area. Because of the importance of heaths, the prevalent communities of the Pine Barrens are pine and pine-oak heaths, and the dwarf pine plains are heathlands. Some relationships to other heathlands and heath forests are summarized; these communities mostly occur on infertile soils in relatively humid climates, are dominated by pines and/or heaths (and other groups of the southern hemisphere), and are subject to fire.

WILBER, C. P. 1912. The forest fire service. Ann. Rept. 1911:19-67, For. Park Reserv. Comm. N.J., Trenton, N.J. (N)

WILBER, C. P. 1913. The forest fire service. Ann. Rept. 1912:15-56, For. Parks Reserv. Comm., Trenton, N.J. (N)

WILBER, C. P. 1914. The forest fire service. Ann. Rept. 1913:43-80, For Parks Reserv. Comm., Trenton, N.J. (N)

WILBER, C. P. 1915. Report of the state fire warden. Ann. Rept. 1914:47-79, N.J. Dept. Conserv. Develop., Trenton, N.J. (N)

WILBER, C. P. 1916. Report of the state fire warden. Ann. Rept. 1915:45-77, N.J. Dept. Conserv. Develop., Trenton, N.J. (N)

WILBER, C. P. 1917. Report of the state fire warden. Ann. Rept. 1916:57-84, N.J. Dept. Conserv. Develop., Trenton, N.J. (N)

WILBER, C. P. 1918. Report of the state fire warden. Ann. Rept. 1917:103-135, N.J. Dept. Conserv. Develop., Trenton, N.J. (n)

WILBER, C. P. 1920. Report of the state fire warden. Ann. Rept. 1919:65-97, N.J. Dept. Conserv. Develop., Trenton, N.J. (N)

WILBER, C. P. 1921. Report of the state fire warden. Ann. Rept. 1920:91-111, N.J. Dept. Conserv. Develop., Trenton, N.J. (N)

Botany

WILBER, C. P. 1923. Report of the state fire warden. Ann. Rept. 1922:90-115, N.J. Dept. Conserv. Develop., Trenton, N.J. (N)

WILDER, L. B. 1937. Pine Barren beauty. House Garden 72:74-75,88. (N)

WILLIAMS, C. R. 1929. The Pine Barrens "island" of New Jersey. Amer. Bot. 35:49-55. (R)

WILLIAMS, C. R. 1930. <u>Corema</u> in the Pine Barrens. Amer. Bot. 36:77-80. (D)

WILLIS, O. R. 1874. Catalogue of plants growing without cultivation in the state of New Jersey. (Publ. unknown). New York. 71p. (D)

WILLIS, O. R. 1878. Flora of New Jersey. Bull. Torrey Bot. Club 6:252. (D)

Location: Egg Harbor (32)

Keywords: <u>Calluna</u> vulgaris

WILSON, W. C. 1939. Pine Barrens, home of the pyxie. Nature Mag. 32:469. (N)

Location: General

Keywords: Plains; Pyxidanthera barbulata

WOLGAST, L. J. 1973. Mast production in scrub oak on the coastal plain in New Jersey. Ph.D. Thesis, Rutgers Univ., New Brunswick, N. J. 137pp. (D)

Location: Not Given

Keywords: Humidity; Age Effects; Fertilization; Browse; Herbicides; Site Quality 5fects; Genetics; <u>Quercus</u> ilicifolia

Abstract: Studies were conducted to determine the genetic and ecological factors which influence acron yields in scrub oak. Variability in acorn yields from site to site, among stands within sites, among clumps within stands within sites and among stems within clumps within stands within sites was estimated. This information was then utilized in designing Botany

experiments to evaluate the effects of age, fertilizer application, stand density and herbicide application on acorn production. Acorn yields were shown to decrease with age between the ages of five and 13 years. However, the late March addition of 800 pounds per acre of 5-10-5 fertilizer to scrub oak older than eight years of age increased the production of acorns. Higher quanitites of browse were also produced by fertilized scrub oak. Manipulation of stand densities within the range of 920 to 2640 trees per acre had relaitvely little effect on acorn yields. The use of 2,4,5-T to manipulate stand density did not cause mortality of the remaining crop trees, and had little effect on acorn production. Growth chambers were used to determine that high relative humidity at the time of flowering is detrimental to fruit set. An experiment in which excellent, good and poor acorn producing trees were transplanted from a heterogeneous environment to a common site coupled with the chemical and physical analysis of the soils under the trees of varying productivity indicates that genetics plays a major role in determining acorn yields.

WOLGAST, L. J. 1974. Bear Oak - <u>Quercus</u> <u>ilicifolia</u>. U.S.D.A. For. Serv. Gen. Tech. Note 9:108-110. (D)

WOLGAST, L. J. 1978a. A study of variability in the production of immature acorns in bear oak. Bull. N.J. Acad. Sci. 23(1):21-25. (D)

Location: Collier's Mills (3), Greenwood Forest (17,18), Manchester (10)

Keywords: Quercus ilicifolia; Reproduction

Abstract: Acorns are significant components of the diets of many species of wildlife. In order to characterize variability in the production of immature acorns by bear oak so that experimental effort could be allocated efficiently in future studies, the hierarchial design was utilized. Tree to tree variability is much greater than stand to stand variability, which in turn is much greater than site to site variability in the production of immature acorns by bear oak. Estimates of these components of variability are presented.

WOLGAST, L. J. 1978b. Effects of site quality and genetics on bear oak mast production. Amer. Jour. Bot. 65:487-489. (D)

Location: Manchester Wildlife Management Area (4,10); Greenwood Forest Wildlife Management Area (10,11)

Keywords: Quercus ilicifolia; Soils; Water Table

Abstract: From a total sample of 1,350 bear oak (<u>Quercus</u> <u>ilicifolia</u>) trees on which all acorns had been counted, the 10 highest, 10 lowest and 10 intermediate acorn producers were selected. Fifty-four additional trees were transplanted onto a common site. One-third of these were high acorn producers, one-third were medium and one-third were poor acorn producers. These trees failed to converge in productivity, indicating that genetics plays a major role in determining acorn yields in bear oak.

WOOD, O. M. 1933. Litter cover and soil surface temperatures, oak-pine type. Allegheny For. Expt. Sta. Tech. Note 3:1-3, U.S.D.A. For. Serv., Upper Darby, Pa. (D)

WOOD, O. M. 1934. A brief record of seed productivity for chestnut oak in southern New Jersey. Jour. For. 32:1014-1016. (D)

Location: Northeastern Edge of Pine Barrens (No specific location given)

Keywords: Quercus prinus (Q. montana)

WOOD, O. M. 1936a. Early survival of some pine interplantings in southern New Jersey. Jour. For. 34(9):873-878. (D)

Location: Camp Ockanickon Experimental Forest (6)

Keywords: <u>Pinus</u> <u>rigida</u>; <u>Quercus</u> <u>montana</u> (<u>Q</u>. <u>prinus</u>); <u>Quercus</u> <u>alba</u>; <u>Quercus</u> <u>velutina</u>

WOOD, O. M. 1936b. First year losses after a fire may not represent total mortality. Allegheny For. Expt. Sta. Tech. Note 13, U.S.D.A. For. Serv., Upper Darby, Pa. 1p. (D)

WOOD, O. M. 1937a. The fall of shortleaf pine seed in southern New Jersey. Allegheny For. Expt. Sta. Tech. Note 18, U.S.D.A. For. Serv., Upper Darby, Pa. 1p. (D)

WOOD, O. M. 1937b. The interception of precipitation in an oak-pine forest. Ecology 18:251-254. (D)

Location: Camp Ockanickon Experimental Forest (6)

Keywords: <u>Quercus prinus</u> (Q. <u>montana</u>); <u>Pinus rigida</u>; <u>Quercus alba</u>; <u>Nyssa sylvatica</u>; Canopy Throughfall WOOD, O. M. 1938a. Seed dispersal of southern white cedar. Allegheny For. Expt. Sta. Tech. Note 21, U.S.D.A. For. Serv., Upper Darby, Pa. 1p. (D)

WOOD, O. M. 1938b. Seedling reproduction of oak in southern New Jersey. Ecology 19:276-293. (D)

Location: Camp Ockanickon (6), Lebanon State Forest (8,9)

Keywords: <u>Quercus montana</u> (<u>Q</u>. <u>prinus</u>); Seed Productivity; Predation; Seedbed Conditions; Soils

WOOD, O. M. 1939. Reproduction of shortleaf pine following mechanical treatment of the seed bed. Jour. For. 37(10):813-814. (D)

Location: Lebanon State Forest (8,9)

Keywords: Seedbed Disturbance

WOODFORD, E. M. 1968. Summer in the New Jersey Pine Barrens. Horticulture 46:28-30,44. (N)

WOODWELL, G. M. 1979. Leaky ecosystems: nutrient fluxes and succession in the Pine Barrens vegetation. Chapter 19 <u>In</u> Forman, R. T. T. (ed.). Pine Barrens: ecosystem and landscape. Academic Press, New York. pp. 333-343. (R)

Location: General

Keywords: Nutrient Budget; Groundwater; Net Ecosystem Productivity

Abstract: Evolution and succession are the core of the of ecology. Data from a study of theory an agriculture-to-forest sequence of central Long Island, New that the theory of succession as York have shown progressive, developmental change is correct and useful. We must avoid, however, the circularity of thinking that all changes along succession are biotic changes; some may be simply responses to leaching over time. During the earlier stages of succession nutrients we a shown to be lost at a during the later stages nutrients also are high rate; released, but at a lower rate. The quality of the groundwater follows this pattern, i.e., higher nutrient content under leakier ecosystems. Fire deflects the succession toward various stages of impoverishment that probably also are leaky, as are the earlier stages of the agriculture-to-forest sequence.

WRIGHT, E. 1895. Forest fires in South Jersey. Forester 1:81-82. (N)

Page 112 Ĵ. 1

Page 113

GEOLOGY AND SOILS (INCLUDING MICROFLORA AND MICROFAUNA)

ANDRESEN, J. W. 1959. See BOTANY citation.
ANDERSON, H. R. and C. A. APPEL. 1969. See HYDROLOGY citation.
AURISANO, R. W. 1980. See BOTANY citation.
BAGG, R. M. 1898. See ZOOLOGY citation.
BAILEY, J. W. 1841. See ZOOLOGY citation.
BAIRD, D. 1964. See ZOOLOGY citation.
BAIRD, D. and G. R. CASE. 1966. See ZOOLOGY citation.

BALDWIN, M., C. E. KELLOGG and J. THORP. 1938. Soil classification. U. S. D. A. Yearbook Agric. 1938:979-1001, Washington, D. C. (D)

BEAR, F. E., A. L. PRINCE and J. L. MALCOLM. 1945. Potassium needs of New Jersey soils. N.J. Agric. Expt. Sta. Bull. 721, Rutgers Univ., New Brunswick, N.J. (D)

BERNARD, J. M. 1960. See BOTANY citation.

BERNARD, J. M. 1963. See BOTANY citation.

BLAIR, A. W. and A. L. PRINCE. 1925. The chemical composition of the soils of the Chatsworth area in New Jersey. N.J. Agr. Expt. Sta. Bull. 414:1-15, New Brunswick, N.J. (D)

Location: Chatsworth (16)

Keywords: Sassafras Soil; Collington Soil; St. Johns Soil; Norfolk Soil; Keansburg Soil; Shrewsbury Soil; Portsmouth Soil; Scranton Soil; Beach Sand Soil; Soil Nutrients; Soil pH; Soil Descriptions

BOERNER, R. 1982. See BOTANY citation.

BOWMAN, J. F. 1966a. Lateritic weathering in the Pensauken Formation. Geol. Soc. Amer. First Ann. Meet. N.E. Sect., Philadelphia, Pa. pp. (A) BOWMAN, J. F. 1966b. Petrology of the Pensauken Formation. Ph.D. Thesis, Rutgers Univ., New Brunswick, N.J. 155pp. (D)

Location: General (1,5,6,13,14,21,22)

Keywords: Pensauken Facies; Classification; Paleology; Heavy Metals; Well Log Data

The Pensauken Formation was deposited in a Abstract: fluvial environment. The main Pensauken trough was the probable locus of the ancestral Hudson River. The Pensauken dispersal pattern reflects the lenticular nature of Pensauken bedding and the activity of tributary streams draining into the main through. The Pensauken is texturally and minerologically immature. Maturity may be a function of reworking of earlier Coastal Plain sediments that have undergone at least one previous cycle of sedimentation. The Pensauken formation was deposited during a relatively warm interglacial period. The Pensauken, although not important as an aquifer, influences ground-water infiltration and recharge of aquifers that it overlies. Permeability of Pensauken sands may be lower than average in zones of maximum weathering.

BOWMAN, J. F. and W. LODDING. 1969. The Pensauken Formation a Pleistocene fluvial deposit in New Jersey. <u>In</u> Subitzky, S. (ed.). Geology of selected areas in New Jersey and eastern Pennsylvania, and a guidebook of excursions. Rutgers Univ. Press, New Brunswick, N.J. pp.3-6. (R)

Location: General

Keywords: Texture; Structural Composition; Weathering

Abstract: A detailed study of the texture, mineralogy and structure of the Pensauken Formation strongly indicates a fluvial environment of deposition with paleoslope toward the southwest. A bauxitic laterite-type of weathering is revealed by X-ray diffraction analysis. This weathering, in conjunction with other evidence, suggests that the Pensauken was deposited during a relatively warm, interglacial period.

BROWN, K. W. and Associates. 1980. An assessment of the impact of septic leach fields, home lawn fertilization and agricultural activities on groundwater quality. Report perpared for the N. J. Pinelands Commission by K. W. Brown and Associates, College Station, Texas. 104p. (D)

Location: General Keywords: Soil Chemistry; Bacteria; Viruses; Organics ť

The high permeabilities, low Abstract: рH low and phosphorus adsorption capabilities of the soils minimize their ability to prevent migration of inorganic pollutants to the groundwater. Additionally, many of the soils have high water tables which would allow pathogenic organisms to enter the aquifer and are thus unsuitable for septic fields. For septic leach fields, the soils with rapid infiltration belonging to hydrological group A cannot be used because of the potential for pathogen migration to the groundwater. In Pinelands, soils belonging to the New Jersey the hydrological groups C and D cannot be used because of seasonally high water tables, and thus only soils in hydrological group B with groundwater tables greater than 6from the surface may be acceptable. The potential for ft. denitrification is low in these soils and only small amounts of nitrogen may be taken up by vegetation. Therefore, much of the nitrogen is likely to eventually move to the groundwater. For drinking water use, the U.S. Public Health Service requires that nitrate nitrogen be less than while the New Jersey State Department of 10 ppm, Environmental Protection has set an acceptable limit for the Pinelands area of 2 ppm. The average nitrate content of the existing groundwater is 0.17 ppm. To prevent the average annual nitrate nitrogen concentration in the groundwater from rising more than 2.0 ppm, septic field spacing for a typical family would require lot sizes of 3.0 acres. The 0.17 ppm leachate nitrogen limit would require 37.0 acres. Phosphorus will likely break through the soils in group B which have permeabilities of between 2 and 6 inches per hour within a year after septic systems are put into use. For soils in group B with permeabilities of 0.2 to 2 inches per hour, the breakthrough may require several years. In either case, procedures need to be employed, including perhaps the use of alum to precipitate the phosphorus. Home lawn fertilization would be expected to add large amounts of nitrogen to the groundwater, and even larger acreages than are required for septic fields would need to be set aside to allow dilution of the leach water to acceptable levels. It may be necessary to consider a prohibition on home lawns and instead encourage the use of native vegetation which would not require fertilization. Irrigation with secondary treated sewage effluent could provide effective disposal without elevating the groundwater concentration above 2.0 ppm only if large acreages were set aside for the purpose. Fertilization of the limited number of acres used for agricultural production is expected to contribute only small amounts of nitrogen to the groundwater if fertilizers are applied in split applications and if management practices are designed to meet, but not exceed, the crop needs. Information is lacking and needed on (1) the groundwater recharge volumes under soils in the different hydrological groups, (2) the phosphorus adsorption capacity of the subsoil materials in soils in hydrological group B, (3) the influence of septic effluent on the soil pH and that of the

water entering the groundwater, and (4) the concentrations and mobilities of biocides found in septic effluent.

BROWN, P. M., J. A. MILLER and F. M. SWAIN. 1972. Structural and stratigraphic framework, spatial distribution and permeability of the Atlantic Coastal Plain, North Carolina to New York. U.S. Geol. Surv. Prof. Paper 796:1-79, Washington, D.C. (D)

BUCHHOLZ, K. 1980. See BOTANY citation.

BUCHHOLZ, K. and H. MOTTO. 1981. See BOTANY citation.

BUELL, M. F. 1970. See BOTANY citation.

BURNS, P. Y. 1952. See BOTANY citation.

CAMPBELL, M. R. and F. BASCOM. 1933. Origin and structure of the Pensauken gravel. Amer. Jour. Sci. 26:300-318. (D)

Location: Mt. Holly (6)

Keywords: Pensauken Gravel Distribution; Pensauken Plain

CANFIELD, F. A. 1889. Catalogue of minerals found in New Jersey. Final Rept. State Geol. 1889 Vol. 2:3-24, N. J. Geol. Surv., Trenton, N. J. (D)

CANTLON, J. E. 1951. See BOTANY citation.

CANTLON, J. E. and M. F. BUELL. 1952. See BOTANY citation.

CARTER, C. 1975. Miocene-Pliocene beach and tidal deposits, southern New Jersey. <u>In</u> Ginsburg, R. N. (ed.). Tidal deposits - a casebook of recent examples and fossil counterparts. Springer-Verlag, New York. pp.109-116. (R)

CARTER, C. R. 1972. Miocene-Pliocene beach and tidal flat sedimentation, southern New Jersey. Ph.D. Thesis, John Hopkins Univ., Baltimore, Maryland. (D)

CLARK, G. H. 1898. Report upon the Upper Cretaceous formations, 1897. Final Rept. State Geol. 1897:161-210, N.J. Geol. Surv., Trenton, N.J. (R) , -----

.

CLARK, W. B. 1892. A preliminary report of the Cretaceous and Tertiary Formations of New Jersey. Ann. Rept. State Geol., N.J. Geol. Surv., Trenton, N.J. (R)

CLARK, W. B. 1893. Cretaceous and Tertiary geology. Ann. Rept. State Geol. for 1892:339, N. J. Geol. Surv., Trenton, N.J. (R)

CLARK, W. B. 1894. Origin and classification of the greensands of New Jersey. Jour. Geol. 2:161-177. (D)

Location: General

Keywords: Stratigraphy; Genesis; Greensand Distribution; Taxonomy

CLARK, W. B. 1904. The Matawan formation of Maryland, Delaware and New Jersey. Amer. Jour. Sci. (4) 18:435-440. (R)

COLONY, R. J. 1932. Source of the sands of the south shore of Long island and the coast of New Jersey. Jour. Sed. Petro. 2:150-159. (D)

COOK, G. H. 1856. Geology of the County of Cape May, State of New Jersey. N. J. Geol. Surv., Trenton, N. J. 211pp. (D)

COOK, G. H. 1864. Geologic survey of New Jersey. N. J. Geol. Surv., Trenton, N. J. 13pp. (R)

COOK, G. H. 1865. Geologic survey of New Jersey. N. J. Geol. Surv., Trenton, N. J. 24pp. (R)

COOK, G. H. 1866. Geologic survey of New Jersey. N. J. Geol. Surv., Trenton, N. J. 12pp. (R)

COOK, G. H. 1867. Geologic survey of New Jersey. N. J. Geol. Surv., Trenton, N. J. 27pp. (R)

COOK, G. H. 1868a. Geologic survey of New Jersey. N. J. Geol. Surv., Trenton, N. J. 28pp. (R)

COOK, G. H. 1868b. Geology of New Jersey. Daily Advertiser, N.J. 900p. (D)

COOK, G. H. 1870. Annual report of the State Geologist for 1869. N. J. Geol. Surv., Trenton, N. J. 57pp. (R)

COOK, G. H. 1871. Annual report of the State Geologist for 1870. N. J. Geol. Surv., Trenton, N. J. 75pp. (R)

COOK, G. H. 1872a. Annual report of the State Geologist for 1871. N. J. Geol. Surv., Trenton, N. J. 46pp. (R)

COOK, G. H. 1872b. Annual report of the State Geologist for 1872. N. J. Geol. Surv., Trenton, N. J. 44pp. (R)

COOK, G. H. 1873. Annual report of the State Geologist for 1873. N. J. Geol. Surv., Trenton, N. J. 128pp. (R)

COOK, G. H. 1874a. Annual report of the State Geologist for 1874. N. J. Geol. Surv., Trenton, N. J. 115pp. (R)

COOK, G. H. 1874b. Soils of New Jersey; their origin and distribution. N.J. State Bd. Agr. Ann. Rept. 1:11-30, Trenton, N.J. (D)

COOK, G. H. 1878a. Preliminary description and classification of the soils of New Jersey. Ann. Rept. State Geol. 1878:24-47,N.J. Geol. Surv., Trenton, N.J. (D)

COOK, G. H. 1878b. Miscellaneous clay deposits. Ann. Rept. State Geol. 1878:49-69, N.J. Geol. Surv., Trenton, N.J. (D)

COOK, G. H. 1882. Agricultural development in southern New Jersey. Ann. Rept. State Geol. 1882:90-94, N.J. Geol. Surv., Trenton, N.J. (R)

COOKE, C. W. and L. W. STEPHENSON. 1928. The Eocene age of the supposed Upper Cretaceous greensand marls of New Jersey. Jour. Geol. 36:139-148. (D)

Location: General

Keywords: Hornerstown Marl; Vincentown Sand; Manasquan Marl; Fauna

COX, H. R. 1948. Monmouth County soils. N. J. Agric. Expt.

Sta. Bull. 738. (D)

Location: Monmouth County

Keywords: Land Use; Farm Product Values; Soil Quality; Soil Profiles; Soil Erosion; Conservation Practices

CRERAR, D. A., G. W. KNOX and J. L. MEANS. 1979. Biogeochemistry of bog iron in the New Jersey Pine Barrens. Chem. Geol. 24:111-135. (D)

Location: Batsto (24)

Keywords: Geology; Surface Water; Ground Water; Water Chemistry; Bacteriology

Abstract: Rivers and swamps of the southern New Jersey Coastal Plain contain sporadic but quantitatively important deposits of bog iron. This consists of unconsolidated to massive limonite impregnating sands and silts, the only X-ray identifable Fe mineral being goethite. The chemistry and hydrology of river, swamp and ground waters suggest that Fe supplied by lateral and vertical migration of corrosive, acidic ground waters up through Fe-rich sediments toward aerated surfaces. Here oxidation of Fe is catalyzed by Fe-fixing bacteria including <u>Thiobacillus ferrooxidans</u>, <u>Leptothrix ochracea</u>, <u>Crenothrix polyspora</u>, <u>Siderocapsa</u> <u>geminata</u>, and <u>Metallogenium</u> sp. These bacteria are essential to the precipitation of Fe, which would not otherwise oxidize at significant rates given the acid pH and chemical composition of surface waters.

DADDARIO, J. J. 1961. A lagoon deposit profile near Atlantic City, New Jersey. Bull. N.J. Acad. Sci. 6:7-14. (D)

Location: Leed's Point (40)

Keywords: Peat; Silt; Salt Marsh Vegetation

Abstract: A study was conducted of the lagoon deposits along a transect directed down the slope of the coastal plain. The objectives were to describe the basic lagoon profile and establish some relationship between this profile and the developmental history of this barrier beach-lagoon system. Submergence of the coast was responsible for the deposition of all the deposits of the 4525-yard profile. During this change in the location of the shoreline, processes operated to form four distinct profile layers. Submergence, the slope of the mainland being submerged, and the dynamics of the barrier beach operated to determine the lagoon size. Coastal submergence may have been directly involved in the initial formation of the barrier beach-lagoon system.

DAHLGREN, P. B. 1977. Geology of Monmouth County in brief. Bureau Geol. Topogr., Trenton, N. J. 22pp. (R)

Location: Monmouth County

Keywords: Physiography; Formation Descriptions; Mineral Resources

DINDAL, D. E. 1979. See ZOOLOGY citation.

DOUGLAS, L. A. 1981. Smectites in highly acidic soils. Proc. 7th. International Clay Conf., Bologna, Italy. (In press).

DOUGLAS, L. A. and J. J. TRELA. 1979. Mineralogy of Pine Barrens soils. Chapter 6 <u>In</u> Forman, R. T. T. (ed.). Pine Barrens: ecosystem and landscape. Academic Press, New York. pp.95-109. (R)

Location: General

Keywords: Soils; Minerals; Podzols; Topography Effects; Drainage Effects; Soil Properties

Abstract: The clay mineralogy of most Pine Barrens soils (highly developed podzols) is partially the result of the alteration sequences. The end product is present as a mixed-layer mineral. Soil kaolinite and gibbsite are assumed to be the result of the weathering of feldspars, although kaolinite can be formed by the decomposition of aluminum-interlayered vermiculite. The soil mineral alteration evident in younger soils is the production of a small amount of aluminum-interlayered vermiculite-smectite mixed-layer material in A and C1 horizons. On older parent materials (mid- to early Quaternary) the amount of smectite increases, and in early Quaternary materials some smectite has aluminum interlayers. Kaolinite is dominant in older B3 and C1 horizons. In soils developed on Pliocene-Miocene (?) sediments, an aluminum-interlayered smectite-aluminuminterlayered vermiculite often is present. Kaolinite, which exhibits a high degree of crystallinity, and gibbsite may be major components in B and C1 horizons. It is thought that some of the characteristics of the aluminum interlayers are related to the very low pH of these soils.

DORF, E. and S. K. FOX. 1957. Cretaceous and Cenozoic of the New Jersey Coastal Plain. <u>In</u> E. Dorf (ed.). Guide for field trips, Atlantic City Meeting. Geol. Soc. Amer. pp.1-13. (R) DOYLE, J. A. 1969. See BOTANY citation.

DRYDEN, A. L. and C. DRYDEN. 1960. Atlantic Coastal Plain heavy minerals - a speculative summary. Internat. Geol. Congress 1956. (N)

ENRIGHT, R. 1969a. The stratigraphy, micropaleontology and paleoenvironmental analysis of the Eocene sediments of the New Jersey Coastal Plain. Ph.D. Thesis, Rutgers Univ., New Brunswick, N.J. 242pp. (D)

Location: Toms River (11); Butler Place, Lebanon State Forest (16)

Keywords: Manasquan Formation; Shark River Formation; <u>Globorotalia</u>; <u>Subbotina</u>; <u>Pseudohastigerina</u>; Deposition

Abstract: A stratigraphic, micropaleontologic and paleoenvironmental analysis of the Eocene sediments of the northeastern half of the New Jersey Coastal Plain has resulted in the redefinement of the Eccene stratigraphy of this area. The Manasquan Formation consists of two members which are named the Farmingdale and Deal Members. In the subsurface, the upper Deal Member is a major lithologic unit and its unique montmorillonite - clinoptilolite clay mineral assemblage makes it an important marker bed in the Tertiary stratigraphy of the study area. The Shark River Formation is redefined to include a lower glauconitic member which occurs in outcrop, and an upper quartz sand which is entirely subsurface. These members are named the Squankum and Toms River Members, respectively. In the subsurface, the Toms River Member also assumes major importance as it thickens rapidly down dip. Deposition of the Manasquan and Shark River Formations spanned at least the interval from the uppermost Paleocene (Olsson 1967) to the middle part of the middle Eocene. The following planktonic foraminiferal zones are recognized within the Eocene section. Lower Eocene: (1) <u>Globorotalia subbotinae</u> - <u>G</u>. <u>aequa</u> zone; (2) Globorotalia formosa formosa zone; (3) Subbotina inaequispira zone; (4) <u>Pseudohastigerina</u> sharkriverensis Middle Eocene: (5) <u>Subbotina</u> <u>frontosa</u> zone; (6) zone. Turbonotalia centralis zone. The New Jersey zonation is basically similar to Bolli's zonation (1957) but modified to include elements which are more common to the mid-latitudes result applicable and as а more to New Jersey. Paleoenvironmental analysis indicates that the slight shoalling during deposition of the uppermost Paleocene sediments was followed by the deposition of the Farmingdale Member in water depths characteristics of today's middle to outer shelf. Water depths decreased gradually during deposition of the remainder of the Farmingdale, Deal and Squankum Members after which shoalling rapidly occurred as

the Toms River clastic wedge was deposited in shoal inner neritic waters.

ENRIGHT, R. 1969b. The stratigraphy and clay mineralogy of the Eocene sediments of the northern New Jersey Coastal Plain. In Subitzky, S. (ed.) Geology of selected areas in New Jersey and eastern Pennsylvania and guidebook of excursions. Rutgers Univ. Press, New Brunswick, N.J. pp.14-20. (D)

Location: Toms River (11); Butler Place, Lebanon State Forest (16)

Keywords: Manasquan Formation; Shark River Formation

Abstract: Examination of well samples and outcrops of the Eocene sediments of the northeastern New Jersey Coastal Plain indicate that sedimentation was continuous from the latest Paleocene to at least the middle Eocene. These Eccene sediments are divided into two formations - the Shark River Formation. Manasquan Formation and The Manasquan Formation consists of the newly named Farmingdale and Deal Members. Along strike to the southwest, the Farmingdale persists as far as Medford. In the subsurface it appears to wedge out at distances of 20 miles downdip. On the other hand the Deal Member thickens downdip and is an important unit in the subsurface. Its unique clay mineral assemblage substantiates its lithologic continuity in the indicates that volcanic sources subsurface and also contributed significant amounts of volcanic ash to this member. The Shark River Formation as redefined includes the Squankum Member and the overlying Toms River Member, which is restricted to the subsurface. The quartzose Toms River Member rapidly thickens downdip where it too becomes a major unit in the subsurface.

EPSTEIN, C., M. L. WEEKS and G. SAWHILL. 1976. See BOTANY citation.

FLORER, L. E. 1972. See BOTANY citation.

FORMAN, R. T. T. 1979. See GENERAL REFERENCES citation.

GAMBEL, J. F. 1963. A study of strontium, barium and calcium relationships in soils and vegetation. AEC Final Report NYO-10581, Rutgers Univ., New Brunswick, N. J.

GILL, D. E. 1975. See BOTANY citation.

GILL, H. 1956. A stratigraphic analysis of the Matawan Group.

Geology And Soils

M.S. Thesis, Rutgers Univ., New Brunswick, N.J. pp. (D)

GIVNISH, T. 1971. See BOTANY citation.

GIVNISH, T. 1981. See BOTANY citation.

GOLDSTEIN, R. F. 1973. Paleoenvironmental analysis of the Kirkwood Formation. Ph.D. Thesis, Rutgers Univ., New Brunswick, N.J. 70pp. (D)

Locations: Cape May (50); Newfield (29); Milmay (37); Atlantic City (45)

Keywords: Palynology; Dinoflagellates; Diatoms; Radiolarians; Climate; Microfloras

Abstract: Palynological analyses were made on 200 samples of the Kirkwood Formation from 7 wells and 3 outcrop localities to determine the environments of deposition and climatic conditions that prevailed during its deposition. The Kirkwood Formation consists of three surface members: the Asbury Park, Grenloch Sand and Alloway Clay. Five subsurface phases, identified and described in this study, are correlated with the Early Miocene Tampa and Hawthorn Formations of South Carolina, Georgia and Florida, and the Middle Miocene Calvert, Choptank and St. Marys Formations of Maryland, Delaware and Virginia. The Asbury Park, Grenloch Sand and Alloway Clay Members are correlated with the subsurface Calvert Phase on the basis of their palynological assemblages. Paleobathymetric interpretations of the surface and subsurface facies of the Kirkwood Formation are made on the basis of their pollen, spore, dinoflagellate, diatom, silicoflagellate and radiolarian assemblages indicate assemblages. These nearshore environments of deposition for the Asbury Park, Grenloch and Alloway Clay Members and transgressive and Sand regressive sequences in the Tampa, Hawthorn, Calvert and St. Marys Phases. Paleoclimatic interpretations, made on the basis of Pinus/Picea ratios and changes in the regional microfloras indicate that the Asbury Park, Grenloch Sand and Alloway Clay were deposited during a period of climatic deterioration from subtropical to temperate conditions. A period of climatic deterioration from subtropical to temperate conditions is indicated to have taken place during the deposition of the Tampa, Hawthorn and lower portion of the Calvert Phase. A period of climatic amelioration is indicated during the deposition of the upper part of the Calvert Phase. A second period of climatic deterioration is indicated to have taken place during the deposition of the St. Marys Phase.

GOLDSTEIN, R. F. and H. L. COUSMINER. 1973. The palynology of the Kirkwood Formation in New Jersey. Proc. Geol. Soc. Amer. 5:168. (A)

Location: Not Given

Keywords: Fossil Invertebrates; <u>Quercus; Carya;</u> Paleofloristics

Abstract: Palynologic study of the Kirkwood Formation was initiated in order to determine if use of these techniques can provide new data bearing on the stratigraphy, geologic age and environmental setting of these sediments. These are broadly exposed from Asbury Park southwest to Salem. Subsurface equivalents thicken to over 800' at Atlantic City. Fossil invertebrates indicate close correlation of the upper part of the Kirkwood Formation with the Chesapeake Group formations in Delaware, Maryland, Virginia and North Carolina. The formaniniferal assemblage in the lower part of the Kirkwood Formation indicates that continuous depostion had taken place from at least the lowermost Miocene. Sample intervals are placed in three depositional environments based on abundance and character of the organic residues: (a) subaerial or littoral, barren of organic detritus or containing highly oxidized and fragmented macerals; (b) restricted marine, abundant organic detritus including terrestrial plant macerals and fungal spores, and (c) open marine, moderate to low frequency organic detritus including dinoflagellates, diatoms, silico-flagellates, Radiolaria and Foraminifera. Palynomorph associates are dominated by pollen of the <u>Quercus-Carya</u> forest climax. Subordinates include forms of potential value for paleofloristic interpretation.

GRAMETBAUR, A. B. 1946. Bibliography and index of the geology of New Jersey. Geol. Bull. 59, Dept. Conserv., Trenton, N.J. pp. (R)

GRAY, T. C. and J. J. GROOT. 1966. See BOTANY citation.

GREACEN, K. F. 1941. The stratigraphy, fauna and correlation of the Vincentown formation. Bull. N.J. Geol. Surv. 52. (D)

GROOT, J. J. et al. 1961. Plant microfossils and the age of the Raritan, Tuscaloosa and Magothy formations of the eastern U.S.A. Palaeontographica B108:121-140. (D)

HANKS, J. P. 1971. See BOTANY citation.

Geology And Soils

HANKS, J. P. and D. E. FAIRBROTHERS. 1969. See BOTANY citation.

HARSHBERGER, J. W. 1916. See BOTANY citation.

HASTINGS, G. T. 1931. See BOTANY citation.

HEUSSER, C. J. 1979. See BOTANY citation.

HOLLICK, H. A. 1892. See BOTANY citation.

HOLLICK, A. 1899. See BOTANY citation.

HOLLICK, A. 1900. See BOTANY citation.

ISPHORDING, W. C. 1966. Petrology and stratigraphy of the Kirkwood Formation. Ph.D. Thesis, Rutgers University, New Brunswick, N. J. 181pp. (D)

Location: Specific Locations Not Given

Keywords: Minerological Descriptions; Cohansey Formation; Hydrometer Analyses; Textural Analysis

Abstract: The Kirkwood Formation of middle Miocene age was deposited under humid subtropical or warm-temperate climatic conditions. Deposition occurred adjacent to a highly weathered, low landmass on which the Schooley peneplane had developed. Initial deposition consisted of marine clays in the southern part of the state and organic-rich silts and clayey sands in the vicinity of Asbury Park, representing lagoonal conditions. The southern marine clays have been designated the Alloway clay member whereas the lagoonal phase has been termed the Asbury Park member. Basal sediments in the intervening area consist chiefly of dark grey sands and silts and represent the basal portion of the Sand facies of the Kirkwood formation. No unconformity is indicated between these Calvert age sediments and the higher Choptank and St. Mary's sands. Several locations can be seen where the silty, clayey, organic-rich sands of the Asbury Park member interfinger with the lower pale orange and white silts and sands of the Sand facies. No outcrops were seen where the Alloway clay member interfingers with the Sand facies in southern New Jersey but well logs indicate a similarity of conditions. The micaceous talc-like clay, found within the Alloway clay member, contains no talc and a relatively small amount of mica. The soft texture results from the presence of large flakes of kaolinite which appear to be the result of initial deposition in a fresh-water environment followed by diagenetic alteration, chiefly by dialysis. The latter is also thought to be responsible for the increase in kaolinite at the expense of montmorillonite which is found locally in

the Alloway clay. No evidence was found to indicate that the so-called "fluffy" sands lie below the micaceous talc-like clay of Ries and Kummel, and, on the contrary, they appear to represent uppermost Kirkwood. Heavy minerals in the Kirkwood formation are limited in variety and generally only the more resistant species are found. Prolonged weathering during the Oligocene and early Miocene undoubtedly removed most unstable minerals in the source lands; thus, they were never available for deposition. No major trends were noted in heavy mineral variation which could be used for correlative purposes. Feldspar is present in small quantities throughout the Kirkwood formation but is chiefly restricted, in abundance, to the lower portion of the Sand facies. A gradual depletion occurs vertically in the section and may reflect an increase in severity of weathering in the source area. Indications are that weathering of this type continued through middle Miocene and possibly throughout most of Cohansey time. Glauconite is scarce in the Kirkwood formation and testifies to a minimum of reworking of older Coastal Plain sediments. The general angularity of both light and heavy minerals suggests a first-cycle origin, predominantly from sources in the Piedmont and New Jersey Highlands. The relationship of the overlying Cohansey formation to the Kirkwood formation could absolutely determined but, not be though local unconformities do exist in outcrop, no evidence was found to indicate such a relationship downdip. The Cohansey formation probably represents a shoreward phase of the Kirkwood formation with initial deposition occurring during the withdrawal of the St. Mary's sea. Deposition continued throughout upper Miocene time, chiefly in deltas and lagoons, accompanied by an eastward migration of the shoreline. The mineralogy of the Cohansey formation would indicate a continuation, and possibly intensification, of climatic conditions which characterized the source area during Kirkwood deposition.

ISPHORDING, W. C. 1970. Petrology, stratigraphy and re-definition of the Kirkwood Formation (Miocene) of New Jersey. Jour. Sediment Petrol. 40:986-997. (D)

Location: General

Keywords: Alloway Clay Member; Asbury Park Member; Grenloch Sand Member; Texture; Heavy Minerals

Abstract: The late Tertiary Kirkwood Formation is exposed over an area of nearly 600 square miles in the Coastal Plain Province of New Jersey and is made up of sands, silts and clays deposited in marine and transitional marine environments. Detailed investigation and sediment analysis revealed that the Kirkwood Formation can be subdivided into three members: (1) The Alloway Clay Member, exposed in the

•(

southern part of the state; (2) The Asbury Park Member, found in the northeastern portion of the Coastal Plain. in Monmouth County, and (3) the Grenloch Sand Member, which grades laterally into both of the other members and also overlies them and is best exposed in the central and northern portion of the Coastal Plain. The Alloway Clay Member consists of marine clays, with some interbedded sands and sandy silts that were deposited chiefly in the middle neritic (sub-litoral) zone. Fossil evidence indicated that deposition may have been initiated as early as the late Oligocene and continued, uninterrupted, through the lower Diagenetic changes resulting from the middle Miocene. upward leaching of groundwaters have caused part of the Alloway Clay to become greatly enriched in kaolinite and have also resulted in the formation of a bed of exceptionally large kaolinite grains, some of which exceed 0.2 mm in size. In addition, a highly fossiliferous portion of the Alloway Clay, known locally as the "Shiloh Marl", has been transformed into an opal-cemented orthoquartzite by precipitation of dissolved silica ain groundwaters. The Asbury Park Member is the smallest of the three members that make up the Kirkwood Formation and is, for the most part, non-marine in origin. The finely laminated, organic-rich, silty sands are thought to be the product of deposition in swamps, lagoons, and estuaries that were open to the sea and reflect this origin both in texture and mineralogy. The pale yellow, orange, and pink silts and fine sands of the Grenloch Sand Member are found cropping out from Delaware Bay to Raritan Bay and form the largest member of the Kirkwood Formation. Sediments in the lower portion of this unit were deposited in the middle-neritic environment during the final transgressions of the late Tertiary seas and grade upward into coarser grained sediments. These coarser sediments were deposited in shallow marine and transitional marine environments during the late middle Miocene when the seas began to withdraw from the present Coastal Plain. Deposition and withdrawal of the sea is thought to have continued throughout the upper Miocene with the result that an essentially conformable relationship exists between the Kirkwood Formation and overlying Cohansey Sand. Heavy minerals were not found to be useful for stratigraphic correlation within the formation but the extremely limited suite coupled with the light minerals and clay minerals present furnished strong evidence for humid, sub-tropical climatic conditions in northeastern United States during the middle Miocene.

ISPHORDING, W. C. and W. LODDING. 1968. Origin of the Woodstown, New Jersey, macro-kaolinite. Clays and Clay Minerals 16:257-264. (D)

Location: Woodstown

Keywords: Kirkwood Formation; Vincentown Sand; Clay; Sedimentation

Abstract: A kaolin bed in which many of the individual platelets exceed 0.2 mm in size occurs in the immediate vicinity of the base of the middle Miocene Kirkwood Formation, near Woodstown N.J. These platelets appear to have resulted from breakdown of pre-existing illite and montmorillonite coupled with concurrent epitaxial growth and diagenetic growth of primary kaolinite. The alteration of the clay minerals is thought to be a product of upward leaching (dialysis) by groundwaters in the underlying Vincentown Sand. This is further evidenced by abnormally high percentages of clay-size kaolinite in the clays that lie above the Vincentown Sand but beneath the macro-kaolinite horizon. Growth of the macro-kaolinite was facilitated by face-to-edge sedimentation and the resultant high permeability of the stratum.

ISPHORDING, W. C. and W. LODDING. 1969. Facies changes in sediments of Miocene age in New Jersey. <u>In</u> Subitzky, S. (ed.). Geology of selected areas in New Jersey and eastern Pennsylvania and guidebook of excursions. Rutgers Univ. Press, New Brunswick, N.J. pp.7-13. (R)

Location: General

Keywords: Kirkwood Formation; Alloway Clay; Cohansey Formation; Grenloch Sand

ISPHORDING, W. C. and W. LODDING. 1973. Geochemistry and diagenesis of macrokaolinite. Geol. Soc. Amer. Bull. 84:2319-2326. (D)

Location: Newfield (29); Fairton

Keywords: Kirkwood Formation; Alloway Clay Member; Calcium; Iron; Groundwater; Siderite; Muscovite

Abstract: Three stages of diagenesis can be identified in the sediments that form the Alloway Clay Member of the Miocene Kirkwood Formation in New Jersey. Clayand sand-size muscovite, mixed with woody debris, formed the original sediment. These materials were deposited in restricted lagoons receiving a high amount of fresh water runoff. Transgression of the sea then resulted in the deposition of marine clays above the lagoonal sediments. Following regression, the muscovite was altered to sand-size kaolinite by the action of acidic ground water. This highly permeable unit was locally cemented by deposition of siderite, forming large concretions. Later, all calcereous fossils in the macrokaolinite bed were removed by dissolution, while those inside the siderite concretions were preserved. These diagenetic episodes are controlled by changes in Ca+2 and Fe+2 concentration of the ground water and, significantly, by permeability.

JAWORSKI, A. Z. 1980. A pedologic study of some tidal marsh soils in New Jersey. Ph.D. Thesis, Rutgers Univ., New Brunswick, N.J. 154pp. (D)

Location: Silverton (4a); Cedar Run (27); Parkertown (35); Stone Harbor (49); New Gretna (34); Reeds Beach (50); Port Norris (47)

Keywords: Organic Material; C/N Ratios; Cation Exchange Capacity; Salinity; Texture

Abstract: Field and laboratory investigations were conducted to characterize the tidal marsh soils of New Jersey and to classify them according to their genesis. An attempt was made to correlate the distribution of vegetation with soil conditions and to observe soil erosion in the tidal marshes. Organic matter content is variable in these soils, however, it generally decreases with soil depth. Conversely, the degree of humification increases with depth. Organic matter tends to accumulate in larger amounts in less frequently flooded areas of the tidal marsh. Since the organic matter content is generally less than 20%, the soils are not considered to be, in general, organic. C/N ratios range from 17.4 to 20.9 in these inundated soils and gleization occurs extensively throughout the frofile in many cases. The CEC was found to be 32,6 me/100 g in one study, and the exchangeable sodium occupied 13 percent of the exchange sites. The conductivity of this site was 28 mmhos/cm. Generally, the salinity is higher in the protected coastal marshes than the estuarine marshes, but it is usually 4 mmhos/cm. Generally, the depth of the soil increases with closer proximity to the sea, river or bay while the texture of the underlying sediment grades from sand to silt. Identifable plant remains in the soil profile suggest that presentday salt marsh vegetation has covered freshwater plants, indicating that the marshes are encroaching landward as a result of coastal submergence. Particle size distribution studies suggest that the estuarine marshes have formed in a much higher energy environment, overall, than the protected coastal marshes. Sand grain morphology studies indicate that grains occurring in the tidal marsh are more rounded and chemically weathered suggesting the movement of these particles from upland conditions into the marsh by streams and water during the formation of the tidal marshes. Non-expanding clay-size minerals such as chlorite, illite, kaolinite and quartz were found associated with the saline, protected coastal marshes. In the freshwater estuarine marsh, expanding clay-size minerals such as 2:1 smectite interstratified with mica, and hydroxy-Al-interlayered vermiculite were found. Illite, kaolinite and quartz were found also in the freshwater estuary. Chlorite and halloysite were not detected in this estuary site. Aerial photographs indicate that erosion has occurred along the edge of the tidal marsh at Parkertown between the years 1940 and 1974. Soil texture, as well as salinity and other factors may influence the distribution of salt marsh vegetation. Soils have been classified according to their physiographic position and their depth. Four soil series were named. A map of the survey sites is presented along with profile descriptions of some tidal marsh soils.

JENNINGS, P. H. 1936. See ZOOLOGY citation.

JOFFE, J. S. 1931. Soil profile studies: III. The process of podzolization. Soil Sci. 32:303-323. (D)

JOFFE, J. S. and C. W. WATSON. 1933. Soil profile studies: V. Mature podzols. Soil Sci. 35:313-331. (D)

JOGAN, B. 1978. Geology of Atlantic County in brief. Bur. Geol. Topogr., Dept. Environ. Protect., Trenton, N. J. 20pp. (D)

Location: Atlantic County

Keywords: Physiography; Formations Descriptions; Natural Resources

JOHNSON, M. E. 1950. Geologic map of New Jersey, atlas sheet 40. Dept. Conserv. Econ. Develop., Trenton, N.J. 1p. (D)

JOHNSON, M. E. and H. G. RICHARDS. 1952. Stratigraphy of the Coastal Plain of New Jersey. Amer. Assoc. Petro. Geol. Bull. 36:2150-2160. (D)

JORDAN, C. F. 1968. A simple tension-free lysimeter. Soil Sci. 105:81-86. (D)

Location: Not Given

Keywords: Lakewood Soil; pH; Iron; Calcium; Potassium; Organic Material

KASABACH, H. F. and R. J. SCUDDER. 1961. See HYDROLOGY

)

citation.

KIMYAI, A. 1966. See BOTANY citation.

KOCH, R. C. 1975. Dinoflagellate biostratigraphy of Maestrichian formations of the New Jersey Coastal Plain. Ph.D. Thesis, Rutgers Univ., New Brunswick, N.J. 110pp. (D)

Location: Leggette Well (29); Contact Creek Well (2)

Keywords: Cretaceous; Hornerstown Formation; Plankton; Foraminifera

Abstract: The Cretaceous strata that lie along the line of outcrop below the Hornerstown Formation have been interpreted either as angularly truncated beds or as sedimentary facies of equivalent age. This problem has remained unresolved because of the lack of definitive biostratigraphic control due to the absence of calcareous skeletal fossils wwhich apparently were lost to solution. The presence of organic-walled planktonic microfossils in these beds and their occurrence in the subsurface where they are associated with calcareous planktonic microfossils now enables clarification of this Cretaceous problem. The vertical distribution of dinoflagellate species permits a biostratigraphic zonation of the Maestrichtian formations of the New Jersey Coastal Plain and comparison to well established biostratigraphic zones based on planktonic foraminifera. The basal Maestrichtian is marked by the Paleohystrichophaera infusorioides Zone and is equivalent to the <u>Rugotruncana</u> subcircumnodifera Zone based on planktonic foraminifers. The mid to upper Maestrichtian is defined by the <u>Paleoperidinium</u> <u>basilium</u> Zone which has been subdivided into a lower <u>Deflandrea</u> <u>magnifica</u> - <u>Svalbardella</u> <u>australiana</u> subzone and an upper Deflandrea cretacea subzone. The lower and upper subzones are equivalent to the planktonic foraminiferal Globotruncana gansseri and Abathomphalus mayaroensis Zones respectively. The presence of the latest Maestrichtian zonal indicators in the basal beds of the Hornerstown Formation in southern New Jersey in conjunction invertebrates and vertebrates with other Cretaceous indicates that the so-called "bone bed" within the lower part of the Hornerstown marks the top of the Cretaceous System in New Jersey. The analysis of the dinoflagellate and acritarch assemblages has revealed the presence of 46 species distributed among 29 genera. Eight species are described as new.

KOCH, R. C. and R. K. OLSSON. 1977. Dinoflagellate and planktonic foraminiferal biostratigraphy of the Uppermost Cretaceous of New Jersey. Jour. Paleo. 51:480-491. (D)

•

Location: Leggette Well (29); Contact Creek Well (2)

Keywords: Hornerstown Formation; Deposition; Foraminifera

Abstract: The association of dinoflagellate-acritarch and planktonic foraminiferal assemblages in the Maestrichtian strata of the New Jersey Coastal Plain indicates that the formations upon which the Hornerstown Formation rests represent equivalent sedimentary facies. Furthermore the top of the Cretaceous System falls within the basal part of the Hornerstown Formation, a formation within which lies the Cretaceous-Tertiary boundary.

KODAMA, D. R. and R. T. T. FORMAN. 1977. See BOTANY Citation.

KUMMEL, H. B. 1940. The geology of New Jersey. N.J. Dept. Conserv. Develop. Bull. 50:1-203, Trenton, N.J. (D)

KUMMEL, H. B. and G. N. KNAPP. 1904. The stratigraphy of New Jersey clays. <u>In</u> Ries, H. and H. B. Kummell (eds.). The clays and clay industry of New Jersey. Final Rept. State Geol. 6:117-203, N.J. Geol. Surv., Trenton, N.J. (R)

KUMMEL, H. B. and J. V. LEWIS. 1940. The geology of New Jersey. Geol. Ser. Bull. 50, N.J. Dept. Conserv. Develop., Trenton, N.J. (R)

LAYCOCK, W. A. 1967. See BOTANY citation.

LEWIS, J. V. and H. B. KUMMEL. 1910. Geologic map of New Jersey. N. J. Geol. Surv., Trenton, N.J. 1p. (D)

LEWIS, J. V. and H. B. KUMMEL. 1940. The geology of New Jersey. Bull. 50, Dept. Conserv. Econ. Develop., Div. Geol. Topogr., Trenton, N.J. (D)

LIGHT, M. A. 1950. Glauconite of the New Jersey Coastal Plain. Ph.D. Thesis, Rutgers Univ., New Brunswick, N.J. 244pp. (D)

Location: Hornerstown (2); Georgetown (1); Birmingham (7)

Keywords: Thermal Analysis; Petrographic Analysis; Chemical Analysis; Sedimentation; Upper Magothy Formation

Abstract: Authigenic and detrital glauconites are described. Authigenic glauconite predominates in the Upper

Cretaceous clays and is typically developed in the Merchantville formation. Detrital glauconite predominates in the formations above the Marshalltown. It is typically developed in the Hornerstown formation. Authigenic glauconite is found intimately associated with clay which is predominately illitic. Sedimentary deposits which are composed of predominately detrital glauconite do not contain significant amounts of clay. The clays which are predominantly kaolinitic do not contain authigenic glauconite (e.g., Raritan, Lower and Middle Magothy and the Marshalltown as developed in Monmouth County). Chemical analyses of authigenic and detrital glauconite show a similarity in much of the composition but the detrital shows that some of the iron has been replaced by other bases. Conditions which are necessary for the formation of glauconite: illitic source material, availability of replaceable ions, a neutral salt solution (sea water), presence of CaCO3 for precipitation of ferric iron and reducing conditions (presence of organic matter) for the formation of ferrous iron and facilitation of potassium absorption.

LITTLE, S. 1945. See BOTANY citation.

LITTLE, S. 1981. See BOTANY citation.

LODDING, W. 1961. Gibbsite vermiforms in the Pensauken Formation of New Jersey. Amer. Minerol. 46:394-401. (D)

Location: Columbus (1)

Keywords: Chemistry; Distribution; Genesis

Abstract: Vermiform aggregrates found in seven localities in the coarse sands of the Pensauken formation were identified as composed mostly of gibbsite. Although their appearance is very similar to kaolinite vermiforms and knaeuel described in the literature, all indications are that they are authigenic and formed by direct weathering of feldspar and other silicates to gibbsite, suggesting a near-laterite type of weathering during an interglacial period of the Pleistocene in this area.

LULL, H. W.⁹⁹ and J. H. AXLEY. 1958. See BOTANY citation. LUTZ, H. J. 1934. See BOTANY citation.

LYELL, C. 1844. Notes on the Cretaceous of New Jersey and the Atlantic border states. Amer. Jour. Sci. 47:213-214. (R)

LYELL, C. 1845. The Cretaceous strata of New Jersey. Quart. Jour. Geol. Soc. London 1:55-60. (R)

LYFORD, W. H. and G. A. QUAKENBUSH. 1956. Developments in the classification of the Sassafras soil series. Soil Sci. Soc. Amer. Proc. 20:397-399. (D)

Location: General

Keywords: Distribution; Description

Abstract: Drastic modifications have taken place in the classification of the Sassafras soil series since it was first named in 1900. Until about 1936 the range of the series was very broad and texture of the B horizon varied from sand to silty clay loam. During the period 1936 to 1943 more than 30 new series were proposed to cover the same range. These sites and the reasons for the new separations are listed. A representative description of the present day Sassafras is given.

MacCLINTOCK, P. and H. G. RICHARDS. 1936. Correlation of late Pleistocene marine and glacial deposits of New Jersey and New York. Geol. Soc. Amer. Bull. 47:289-338. (D)

MANSFIELD, G. R. 1919. General features of the New Jersey glauconite beds. Econ. Geol. 14:555-567. (D)

MANSFIELD, G. R. 1920. The physical and chemical character of the New Jersey Greensand. Econ. Geol. 15:547-566. (D)

MANSFIELD, G. R. 1922. Potash in the greensands of New Jersey. U.S. Geol. Surv. Bull. 727. (D)

MARKEWICZ, F. J. 1969. Ilmenite deposits of the New Jersey Coastal Plain. <u>In</u> Subitzky, S. (ed.). Geology of selected areas of New Jersey and eastern Pennsylvania and guidebook of excursions. Rutgers Univ. Press, New Brunswick, N.J. pp.363-382. (R)

Location: Lakehurst (3,4); Browns Mills (8); Medford Lakes (14)

Keywords: Cohansey Formation Deposition; Distribution; Kirkwood Formation; Cape May Formation; Heavy Metals; Mineralogy; Ore Characterization MARKEWICZ, F. J. and D. G. PARILLO. 1957. Preliminary reports on lieminite-bearing sands from the Coastal Plain of New Jersey. Geol. Soc. Amer. Ann. Meet.:92. (A)

MARKEWICZ, F. J., D. G. PARILLO and M. E. JOHNSON. 1958. The titanium sands of southern New Jersey. Meet. Ann. Inst. Min. Eng., New York. prepr. No. 5818A5. p. (R)

Location: Lakewood (4A); Lakehurst (3,4); Colliers Mill (3); Browns Mills (8); Medford Lakes (14)

Keywords: Geography; Geology; Kirkwood Formation; Cohansey Formation; llemenite

MARKLEY, M. L. 1979. Soil series of the Pine Barrens. Chapter 5 <u>In</u> Forman, R. T. T. (ed.). Pine Barrens: ecosystem and landscape. Academic Press, New York. pp.81-93. (R)

Location: General

Keywords: Soils Distributions; Soil Properties

Abstract: A map of the general distribution of soils in the Pine Barrens is presented, along with detailed descriptions of ecologically important characteristics of the 13 major soil series. In order, the most extensive soils are Downer, Atsion. Lakewood, Lakehurst, Muck. and Evesboro. Information on the three additional soils of limited distribution is included. Northern and southern portions of the Pine Barrens generally have different soils, and eastern and western portions differ similarly. Seven soils are well-to-excessively drained, whereas eight soils exhibit impeded drainage, i.e., three moderately well or somewhat poor, and five poor to very poor. Only one uncommon soil is classified as moderately well-drained. All unlimed surface soils are extremely acid (pH 3.6 - 4.0), with subsurface and substratum horizons about pH 4.2 - 5.0. Except for the upper horizons of Muck soil, all soils range from sandy clay loam to sand and have low fertility (cation exchange capacity generally well under 10). Crops currently are grown on almost all soils.

MARTENS, J. H. 1948. Heavy mineral tailings from New Jersey glass sands. Info. Circ. 2, Bur. Min. Res., Rutgers Univ., New Brunswick, N.J.

MARTENS, J. H. 1956. Industrial sands of New Jersey. Rutgers Univ. Bureau Mineral Research Bull. 6, New Brunswick, N. J. (R) MAY, F. E. 1976. See BOTANY citation.

McCORMACK, R. K. 1955. Quaternary and Tertiary geology of the Millville area in southern New Jersey. M.S. Thesis, Rutgers Univ., New Brunswick, N.J. 121pp. (D)

Location: Millville (36)

Keywords: Soils; Bridgeton Formation; Cohansey Formation; Cape May Formation; Deposition

Abstract: There is no significant change in the mineral suite of the Cohansey formation in the approximately one-hundred foot vertical section examined. Some thin beds may occur which have a different composition, but their presence is doubted. The differences which exist between the Cohansey formation and the Bridgeton and Cape May formations in the proportion of black opaques and brown opaques are significant and may be used for stratigraphic purposes. Deposition was not continuous throughout the time interval represented by the Cohansey formation. Fairly large local unconformities are indicated by the distribution of the clay strata and the presence of intraformational conglomerates. The differences noted in both the heavy and light mineral constituents of the Bridgeton formation as compared to those of the Cohansey formation amplify Salisbury and Knapp's (1917) conclusions that the Glassboro phase of the Bridgeton is largely derived from northern sources. The composition and physical characteristics of the Cape May materials can be readily explained if it is considered to be entirely derived from a combined Bridgeton and Cohansey source. This particular part of the Cohansey formation was deposited in a deltaic environment. For this reason the divisions made in the formation in this particular area can not be expected to be developed continuously over a wide extent of the Coastal Plain. Other clay deposits may or may not have a similar mode of deposition and stratigraphic position.

McCORMICK, J. 1970. See GENERAL REFERENCES citation.

McCORMICK, J. and M. F. BUELL. 1968. See BOTANY citation.

MELLO, J. F., J. P. MINARD and J. P. OWENS. 1964. See ZOOLOGY citation.

MILLER, H. W. 1955. See ZOOLOGY citation.

MILLER, H. W. 1956. Paleocene and Eocene, and Cretaceous-Paleocene boundary in New Jersey. Amer. Assoc. Petro. Geol. Bull. 40:722-736. (D)

MINARD, J. P., J. P. OWENS and T. C. NICHOLS. 1964. Pre-Quaternary geology of the Mount Holly Quadrangle, New Jersey. Geol. Quad. Map GQ-272, U.S. Geol. Surv., Washington, D.C. 1p. (D)

MINARD, J. P., J. P. OWENS, N. F. SOHL, H. E. GILL and J. P. MELLO. 1969. Cretaceous - Tertiary boundary in New Jersey, Delaware and eastern Maryland. U.S. Geol. Surv. Bull. 1274-H:1-33, Washington, D.C. (R)

MINARD, J. P., J. P. OWENS and R. TODD. 1961. Redefinition of the Mount Laurel Sand (Upper Cretaceous) in New Jersey. Article 173, U.S. Geol. Surv. Prof. Paper 424-C, Washington, D.C. pp.61-63. (D)

NEW JERSEY GEODETIC CONTROL SURVEY. 1944. Bench marks in Cumberland and Salem Counties. Geol. Ser. 58, Dept. Conserv. Develop., Trenton, N.J. (D)

NEW JERSEY GEOLOGIC SURVEY. 1868. Geological Survey of New Jersey Maps. Trenton, N. J. 13pp. (D)

NEW JERSEY GEOLOGIC SURVEY. 1854-1908. Annual Reports of the State Geologist. Trenton, N. J.

NINE, D. W. 1954. See ZOOLOGY citation.

O'GRADY, M. D. 1976. Paleobathymetry of the Bass River Formation and its implications. Ph.D. Thesis, Rutgers Univ., New Brunswick, N.J. 105pp. (D)

Location: Lakehurst (4); Toms River (11); Island Beach (20); Transco Well 17 (18); Transco Well 16 (26)

Keywords: Foraminifera; Structural Features; Salisbury Embayment; Systematic Descriptions

Abstract: A major transgression encroached upon New Jersey in Early Cenomanian times which lasted until nearly Middle Turonian times. An extensive subsurface marine lithologic unit, the Bass River Formation, was thus deposited. Using foraminifera as a primary tool, three distinct paleobathymetric zones can be recognized within the Bass River Formation. Zone 1 represents a shallow water environment, Zone 2 a mid to outer shelf environment, and Zone 3 represents a bathyal environment. The existence of these widely differing bathymetric realms during Bass River times lends support to the proposed existence of major structural features in New Jersey at this time. In this regard, a structural high, termed the South Jersey High, located in south-central Jersey, can be recognized and contrasted with a structural, termed the Salisbury Embayment, located in southern New Jersey. This depression also extends into Delaware and Maryland.

OLSSON, R. K. 1960. See ZOOLOGY citation.

OLSSON, R. K. 1963. Latest Cretaceous and earliest Tertiary stratigraphy of New Jersey coastal plain. Bull. Amer. Assoc. Petro. Geol. 47:643-665. (D)

Location: General

Keywords: Biostratigraphy; Lithostratigraphy; Navesink Formation; Tinton Formation; Hornerstown Formation; New Egypt Formation; Foraminifera; <u>Globotruncana</u>; <u>Globorotalia</u>; <u>Hedbergella</u>; Deposition Cycle; Redbank Formation

Abstract: Biostratigraphic and lithostratigraphic analyses of surface and subsurface sediment samples from latest Cretaceous and earliest Tertiary formations of the New Jersey Coastal Plain have resulted in a new interpretation of the stratigraphy of this sequence. Five formations are recognized and one of these, the New Egypt Formation, is newly described. The Navesink, Tinton, Hornerstown and New Egypt Formations lithologically are characterized by a great abundance of the mineral glauconite, which occurs principally as sand-size grains. In contrast, the Redbank Formation is a quartz sand. Two new members of the Redbank Formation are recognized, a lower Sandy Hook Member and an upper Shrewsbury Member. Four planktonic foraminiferal assemblage zones are established in this stratigraphic sequence. The Navesink Formation is of late Early or Middle Maestrichtian age and contains the <u>Globotruncana</u> fornicata -Globotruncana tricarinata Assemblage Zone. The Late Maestrichtian Redbank Formation contains the Globotruncana contusa - Hedbergella monmouthensis Assemblage Zone. The Globorotalia compressa - Globigerinoides daubjergensis (Early Paleocene or Danian) and the <u>Globorotalia</u> angulata (Late Paleocene to Early Eocene) Assemblage Zones are present in the Hornerstown Formation. The occurrence of all of these zones in the New Egypt Formation demonstrates the facies relationship which exists between this formation and the other formations considered in this paper. A single cycle of glauconite deposition occurred throughout latest

Cretaceous and earliest Tertiary time. The cycle was interrupted locally by influx of the Redbank quartz clastics but adjacent to the site of quartz sand deposition glauconite accumulated continuously. Paleoecological data indicate deposition of this sequence in shallow mid-neritic depths of water. There is no convincing evidence of a Cretaceous - Tertiary unconformity, but in contrast most of the evidence suggests continuous deposition from Cretaceous into Tertiary time. The New Egypt Formation is interpreted as a seaward facies of the more varied nearer-shore facies represented by the Navesink, Redbank, Tinton and Hornerstown Formations.

OLSSON, R. K. 1964. See ZOOLOGY citation.

OLSSON, R. K. 1967. See ZOOLOGY citation.

OLSSON, R. K. 1970. See ZOOLOGY citation.

OLSSON, R. K. 1975. Upper Cretaceous and Lower Tertiary Stratigraphy, New Jersey Coastal Plain. Petro. Explor. Soc. N. Y. Second Ann. Field Guide Book. 49pp. (R)

OLSSON, R. K. and E. S. GAFFNEY. 1970. The Cretaceous -Tertiary datum in New Jersey. NE Sect. Meet., Pittsburg, Geol Soc. Amer. Abstracts. (A)

OLSVIG, L. S., J. F. CRYAN and R. H. WHITTAKER. 1979. See BOTANY citation.

OWENS, J. P. and J. P. MINARD. 1975. Geologic map of the surficial deposits in the Trenton area, New Jersey and Pennsylvania. U.S. Geol. Surv. Misc. Invest. Map Ser. 1:1-884, Reston, Virginia. (D)

OWENS, J. P., J. P. MINARD and P. D. BLACKMON. 1961. Distribution of clay-sized sediments in the coastal plain sediments near Trenton, New Jersey. U.S. Geol. Surv. Prof. Paper 424-C:c317-c319. (D)

OWENS, J. P., J. P. MINARD and N. F. SOHL. 1968. Cretaceous deltas in the northern New Jersey Coastal Plain. <u>In</u> R. L. Fink (ed.). Guidebook to field excursions. N.Y. State Geol. Assoc. 40th Ann. Meet., Flushing, N.Y. Dept. Geol., Brockport Univ. Coll., Brockport, N.Y. pp.33-48. (R) OWENS, J. P., J. P. MINARD and N. F. SOHL. 1970. Stratigraphy of the outcropping post-Magothy Upper Cretaceous formations in southern New Jersey and northern Delmarva Peninsula. U.S. Geol. Surv. Prof. Paper 674:1-60, Washington, D.C. (D)

OWENS, J. P. and N. F. SOHL. 1969. Shelf and deltaic paleo-environments in the Cretaceous-Tertiary formations of the New Jersey Coastal Plain. In S. Subitsky (ed.). Geology of selected areas in New Jersey and Pennsylvania, and guidebook of excursions. Rutgers Univ. Press, New Brunswick, N.J. pp.235-278. (R)

Location: General; Mount Holly (6)

Keywords: Formation Descriptions; Sedimentation; Petrology; Texture; Heavy Metals; Mineralogy

Abstract: The northern Atlantic Coastal Plain consists of sediments deposited in a wide variety of continential, transitional and marine environments. Pleistocene erosion of the emerged Coastal Plain has exposed nearly a complete stratigraphic sequence of formations ranging in age from Late Cretaceous (Cenomanian) through Pliocene (?). The Coastal Plain or continential terrace can be separated into four natural rock sequences; these are, in ascending order: (1) largely fluviatile-deltaic deposits of early Late Cretaceous age, represented by the Raritan Formation; (2) chiefly interstratified deltaic and shelf deposits of Late Cretaceous and early Tertiary age; (3) sediments of middle Miocene-Pliocene (?) age; and (4) sediments of Quaternary Deposits of the first three sequences are discussed age. and demonstrate the contrast between the deposits formed in deltaic and shelf environments. These three sequences are compared with modern analogs from the Gulf of Mexico.

OWENS, J. P. and N. F. SOHL. 1973. Glauconites from the New Jersey - Maryland Coastal Plain. Geol. Soc. Amer. Bull. 84:2811-2838. (D)

PARRIS, D. C. 1974. See ZOOLOGY citation.

PEEL, B. A. 1980. See GENERAL REFERENCES citation.

PETTERS, S. W. 1975. Subsurface Upper Cretaceous stratigraphy and foraminiferal biostratigraphy of the Atlantic Coastal Plain of New Jersey. Ph.D. Thesis, Rutgers Univ., New Brunswick, N.J. (D)

Location: Lakehurst (4); Fort Dix (2,3,8,9); Toms River (11); Transcontinential Pipeline Wells (8,9,10,16,17,18,26,27)

Keywords: Depositional Phases; Bass River Formation; plankton; Salisbury Embayment; Merchantville Formation; Magothy Formation; Greensands; Bolivinoides

Abstract: A time Stratigraphic framework is presented by means of which the relationship between the various lithic units in the Cretaceous section of the New Jersey Coastal Plain can be appraised, in order to gain a three-dimensional view. This has been done by collating available biostratigraphic. from outcrop with data detailed foraminiferal zonation of the subsurface section. The stratigraphic history of the Upper Cretaceous of the Coastal Plain is considered in terms of four main depositional phases which in turn reflect major transgressive-regressive cycles. A new stratigraphic unit, the Bass River Formation, is proposed for the calcareous clayey silts deposited during the initial encroachment of the sea into the region. The Bass River Formation ranges in age from earliest Cenomanian (Washitian) to early Turonian (Eaglefordian). The Bass River Formation is restricted to the subsurface with only marginal marine facies in the Woodbridge Clay member of the Raritan. It would appear as if this transgression reached its climax in the lower Turonian during which the Woodbridge Clay Member was deposited.

PETTERS, S. W. 1976. Upper Cretaceous subsurface stratigraphy of Atlantic Coastal Plain of New Jersey. Amer. Assoc. Petro. Geol. Bull. 60:87-107. (D)

PETTERS, S. W. 1977a. Upper Cretaceous planktonic foraminifera from the subsurface of the Atlantic Coastal Plain of New Jersey. Jour. Foraminiferal Res. 7:165-187. (D)

Location: Transcontinential Gas Pipeline Wells (4,6,7,8,9,10,11,12 14,15,16,17,18,19,20,26,50)

Keywords: Planktonic Zonation; <u>Whiteinella;</u> <u>Globotruncanella; Globigerinelloides; Hedbergella</u>

Foraminiferal analysis of the subsurface Abstract: Cretaceous section of the New Jersey Coastal Plain has provided a complete planktonic zonation of Washitan Navarroan (Maastrichtian) (Cenomanian) to age, thus expanding the previous zonation. Fourteen zones are recognized and used to correlate with the standard European and North American sections. In the Santonian a remarkable evolutionary outburst took place among the globigerine taxa so that new short-lived forms of Whiteinella appeared in rapid evolutionary succession from the early Santonian to late Campanian. This produced a <u>Whiteinella</u> bioseries which led to <u>Globotruncanella</u>. In the Santonian, transitional stages occur among the hedbergellids which show a high, asymmetric, equatorial position of the primary aperature and a very low to slightly depressed spiral side. This was the evolutionary pathway which led to the planispiral morphology of <u>Globigerinelloides</u>. Two new species exhibit this transition, namely, <u>Hedbergella lata</u> n. sp. which led to <u>Globigerinelloides</u> <u>prairiehillensis</u>, and <u>Hedbergella</u> <u>atlantica</u> n. sp. which gave rise to <u>Globigerinelloides</u> <u>praevolutus</u> n. sp., the ancestor of <u>Globigerinelloides</u> <u>volutus</u>.

PETTERS, S. W. 1977b. <u>Bolivinoides</u> evolution and Upper Cretaceous biostratigraphy of the Atlantic Coastal Plain of New Jersey. Jour. Paleo. 51:1023-1036. (D)

Location: Lakehurst (4); Lavellette (12); Island Beach State Park (20); Fort Dix (2); Lebanon State Forest (8,9); Warren Grove (26,27)

Keywords: Evolutionary Trend; Pore Density; Size Changes

Abstract: Analysis of subsurface samples from the Atlantic Coastal Plain of New Jersey shows that the following Bolivinoides zones are present in the region: Β. strigillatus Zone, B. culverensis Zone, B. decoratus Zone, B. miliaris Zone, and B. draco Zone. Bolivinoides species show an evolutionary trend affecting pore density and morphology from the simple rounded sparsely distributed pores of B. strigillatus to the dense slit-like pores of B. culverensis which culminated in the highest pore density of <u>B.</u> <u>draco</u>. The rate of size change (darwins) was computed for the <u>Bolivinoides</u> lineages; a fast rate of change occurred during the Campanian, the greatest acceleration taking place between <u>B</u>. <u>culverensis</u> and <u>B</u>. <u>decoratus</u> leading to an increase in test size in a lineage which was apparently favored by strong selective pressures during the Campanian temperature optimum.

PIKE, C. M. 1971. See HYDROLOGY citation.

PINELANDS COMMISSION. 1980. See GENERAL REFERENCES citation. PINELANDS ENVIRONMENTAL COUNCIL. 1974. See BOTANY citation. PINELANDS ENVIRONMENTAL COUNCIL. 1975. See BOTANY citation.

PLATT, D. W. 1979. Mineralogy as an indicator of weathering in the Downer series. M.S. Thesis, Rutgers Univ., New Brunswick, N. J. (D) Geology And Soils

POTZGER, J. E. 1952. See BOTANY citation.

PURVIS, E. R. 1964. See BOTANY citation.

RACHELE, J. D. 1976. See BOTANY citation.

RHODEHAMEL, E. C. 1973. See HYDROLOGY citation.

RHODEHAMEL, E. C. 1979. Geology of the Pine Barrens of New Jersey. Chapter 3 <u>In</u> Forman, R. T. T. (ed.). Pine Barrens: ecosystem and landscape. Academic Press, New York. pp.39-60. (R)

Location: General

Keywords: Physiography; Geologic History; Stratigraphy; Tertiary Deposits; Quaternary Deposits

Abstract: Underlying the Pine Barrens of New Jersey is a 200 - 170 million-year-old Atlantic Coastal Plain ranging in thickness from 400 to 1830 m (1300-6000 ft), with a gentle dip. Lower Cretaceous age continential southeastward deposits are overlain by Upper Cretaceous and Tertiary age strata deposited first in transitional and nearshore-marine environments. followed by open marine shelf. nearshore-marine, transitional (deltaic and interdeltaic), and finally, in fluvial environments. During the middle or late Miocene time 18-5 million years ago, the Coastal Plain emerged >100 m, exposing thick deposits of marine quartzose sand and clay (Kirkwood Formation), overlain by deltaic. beach and tidal flat quartz-arenite deposits interspersed with carbonaceous silt and clay (Cohansey Sand). Upon this predominantly sandy plain, a quartzose and cherty sand and gravel (Beacon Hill Gravel) was laid down, most probably by an ancient Hudson River. This was the last deposit introduced into the northern and central upland Pine Barrens area and today caps many of the highest hills, attesting to the enormous amount of erosion which followed. Fluvial deposits, Arkose 2 and Arkose 1, were introduced into the southwestern portion of the Pine Barrens in late Tertiary. The so-called "valley-terrace phase" of the Cape May Formation in the Pine Barrens is a misnomer. Quartz Sand 2 and Quartz Sand 1 of a Quaternary interglacial (Sangamonian age) represent redeposition of some of these older deposits. Because of the tundra and arctic climate that likely existed the region during the late Pleistocene (Wisconsin in Glaciation), the present Pine Barrens flora subsequently entered the region along either a widely exposed Coastal Plain corridor prior to sea level rise, or by an eastern migration from higher ground to the west, and perhaps by both routes. Sand, chiefly from the Cohansey Sand, with patches of younger deposits as a discontinuous veneer on

hilltops and elsewhere, suggesting a "reversal of topography", is the primary geological characteristic of the Pine Barrens region. Thus, eight geologic deposits underpinning the characteristic sandy droughty soil of the Pine Barrens region are the result of many major geologic episodes of deposition and erosion spanning the last 20 or more million years. Of these, the Cohansey Sand is paramount. However, the last 5 million years of continuous erosion and redeposition, i.e., that time since the deposition of the Beacon Hill Gravel, are the most important. This encompasses several critical Pleistocene events in the Pine Barrens and surrounding regions.

RICHARDS, H. G. 1945a. Correlation of Atlantic Coastal Plain Cenozoic formations. Geol. Soc. Amer. Bull. 56:401-408. (D)

RICHARDS, H. G. 1945b. Subsurface stratigraphy of the Atlantic Coastal Plain between New Jersey and Georgia. Amer. Assoc. Petro. Geol. Bull. 29:885-995. (D)

RICHARDS, H. G. 1960. The geologic history of the New Jersey Pine Barrens. N.J. Nat. News 15:146-151. (R)

RICHARDS, H. G. 1967. Stratigraphy of the Atlantic Coastal Plain between Long Island and Georgia - Review. Amer. Assoc. Petro. Geol. Bull. 51:2400-2429. (R)

RICHARDS, H. G. and W. GALLAGHER. 1974. The problem of the Cretaceous - Tertiary boundary in New Jersey. Notulae Naturae 449:1-6. (R)

RICHARDS, H. G., J. J. GROOT and R. M. GERMOUTH. 1957. Cretaceous and Tertiary geology of New Jersey, Delaware and Maryland. <u>In</u> Geological Society of America. Guidebook for field trips 1957:183-230. (R)

RICHARDS, H. G. and A. HARBISON. 1942. See ZOOLOGY citation.

RICHARDS, H. G., F. H. OLMSTED and J. L. RUHLE. 1969. Generalized structure contour maps of the New Jersey Coastal Plain. N.J. Geol. Surv. Geol. Rept. Series 4:1-38. (D)

Location: General

Keywords: Geologic Formations Descriptions

Abstract: Twelve generalized structural contour maps were prepared from a study of 169 well logs or sample logs of drill cuttings from the Coastal Plain of New Jersey, Eastern Shore of Maryland. Delaware and the The configuration of the tops of the nonmarine Cretaceous deposits (Patuxent, Patapsco, Raritan and Magothy formations) and the Piney Point Formation (Eocene) show the known subsurface extent of these formations in both New Jersey and Delaware. The structural contour maps show the tops of the Merchantville Formation and Woodbury Clay, the Englishtown Formation, the Marshalltown Formation. the Wenonah Formation and Mount Laurel Sand, the Navesink Formation and the Red Bank Sand which are all of Late The maps of the Hornerstown Sand, the Cretaceous age. Vincentown Formation, and the Manasquan Formation and Shark River Marl of early Tertiary age show the subsurface extent of these formations only in New Jersey. Also included is an outline map showing the locations of wells and seismic stations and a structural contour map showing the configuration of the bedrock surface of the report area. Structural contours on top of the Magothy Formation, or on top of the Raritan Formation where the Magothy formation is absent, show the configuration of the nonmarine deposits of Cretaceous age. Isopachs of the nonmarine deposits are derived by interpolation between contours on top of the bedrock and the top of either the Magothy Formation or the Raritan Formation where the Magothy is absent. The Merchantville Formation and Woodbury Clay are difficult to separate in the subsurface, and therefore the contours are drawn on top of the Woodbury Clay. In New Jersey, the thickness of the combined Merchantville Formation and Woodbury Clay ranges from about 100 to 140 feet near the outcrop, but exceeds 250 feet in the subsurface along the coast in Ocean County. The top of the Englishtown Formation is easy to recognize because it generally consists of a micaceous white and yellow sand, although it is locally a silty clay. The formation thins toward the southwest from about 160 feet in central Ocean County to less than 20 feet in Salem County. It has not been recognized in Delaware. The Marshalltown Formation varies from black clay to a glauconite sand. It usually ranges in thickness from 20 to It is very thin or absent in Delaware. The 60 feet. Wenonah Formation and Mount Laruel Sand are difficult to separate in New Jersey, and therefore are shown as a unit. The combined thickness ranges from 60 to 100 feet. In Delaware the two formations are easily separated. The Navesink Formation is generally highly glauconitic and it is difficult to determine the upper limit where overlain by the Hornerstown Sand which is also glauconitic. The contour map on the top of the Navesink is based upon relatively little control. The Red Bank Sand reaches a thickness of about 160 feet in Monmouth County. It thins southwestward and is absent in outcrop in the southern part of the Coastal Plain of New Jersey. A probable equivalent of the Red Bank has

been recognized in Delaware. The Tinton Sand Member is the topmost unit of the Red Bank Sand in Monmouth County. The Hornerstown Sand is mostly glauconitic and is about 30 feet thick in outcrop. This is overlain by the Vincentown Formation which consists of two facies, (1) calcareous sand facies and (2) quartz sand facies. These are overlain by the Manasquan Formation and Shark River Marl which are here treated as a unit. In outcrop the combined thickness of the Manasquan Formation and Shark River Marl is about 40 feet, but in the subsurface they thicken to about 200 feet. The Piney Point Formation of Jackson age occurs in the subsurface in Cape May and Atlantic Counties, N. J., and in southern Delaware but is not exposed in these states. Brief notes are given on formations of later Tertiary and Pleistocene age, but no contour maps were constructed.

RICHARDS, H. G., G. R. WHITE and K. MADDEN. 1973. Upper Cretaceous geology and paleontology at Sewell, New Jersey. Abstr., Geol. Soc. Amer. NE Sect. Meet., Allentown, Pa. (A)

RIES, H., H. B. KUMMEL and G. N. KNAPP. 1904. The clays and clay industry of New Jersey. Final Rept. State Geol. 6:117-208, N. J. Geol. Surv., Trenton, N.J. (R)

RIGGS, G. B. 1940. See BOTANY citation.

RIGGS, G. B. 1951. See BOTANY citation.

ROGERS, H. D. 1865. Description of the geology of the State of New Jersey. Final Rept. State Geol. 1865:1-227, N. J. Geol. Surv., Trenton, N. J. (D)

ROSENAU, J. C., S. M. LANG, G. S. HILTON and J. G. ROONEY. 1969. See HYDROLOGY citation.

RUSH, F. E. 1968. See HYDROLOGY citation.

SALISBURY, R. D. 1898. The physical geography of New Jersey. N. J. Geol. Surv. Final Rept. 4, Trenton, N. J. (R)

SALISBURY, R. D. and G. N. KNAPP. 1917. The Quaternary formations of southern New Jersey. Final Rept. State Geol. 8:1-128, N.J. Geol. Surv., Trenton, N.J. (R)

SMOCK, J. C. 1892. Geologic work in the southern part of the state. Ann. Rept. State Geol. 1891:4-10, N.J. Geol. Surv.,

Geology And Soils

Trenton., N.J. (N)

SOHL, N. F. and J. E. MELLO. 1970. Stratigraphy of the outcropping post-Magothy Upper Cretaceous formations in southern New Jersey and northern Delmarva peninsula, Delaware and Maryland. U.S. Geol. Surv. Prof. Paper 674:28-60, Washington, D.C. (D)

SPANGLER, W. B. and J. J. PETERSON. 1950. Geology of the Atlantic Coastal Plain in New Jersey, Delaware, Maryland and Virginia. Amer. Assoc. Petro. Geol. Bull. 34:1-98. (D)

STEPHENSON, L. B. 1954. See ZOOLOGY citation.

STEVENS, T. D. 1940. See BOTANY citation.

TEDROW, J. C. F. 1952. Soil conditions in the Pine Barrens of New Jersey. Bartonia 26:28-52. (D)

Location: General

Keywords: Cape May Formation; Bridgeton Formation; Cohansey Formation; Kirkwood Formation; Soil Genesis; Geologic Map

Abstract: The pine-barren area in New Jersey owes its existence primarily to the character of the geologic materials from which the soil was derived. Soil type, poor moisture conditions, lack of nutrients, acidity, aluminum toxicity and repeated fires appear to be traceable to the nature of these materials.

TEDROW, J. C. F. 1961. New Jersey soils. N. J. Agric. Expt. Sta. Circ. 601:1-6, New Brunswick, N.J. (R)

TEDROW, J. C. F. 1979. Development of Pine Barrens soils. Chapter 4 <u>In</u> Forman, R. T. T. (ed.). Pine Barrens: ecosystem and landscape. Academic Press, New York. pp.61-79. (R)

Location: General

Keywords: Vegetation; Topography; Climate; Soil Conditions; Aeolian Activity; Podzol; Drainage Catena; Disturbance Effects

Abstract: Soils of the Pine Barrens are formed on sandy, siliceous, acid materials which are highly leached and strikingly depauperate in plant nutrients. The most highly

1

leached soil is the Lakewood, which is a podzol. Where a little more silt and clay are present in the soil matrix, the Sassafras and other soil series are present. This latter group of soils is not so highly podzolized. On some of the Tertiary hilltops the podzol soils contain lateritic affinities. Very acid mineral gley soils are present in the low positions within the Pine Barrens, and a few bogs are found in cedar swamps and contiguous areas.

THOMAS, L. S. 1967. See GENERAL REFERENCES citation.

TORREY, R. H. 1931. See BOTANY citation.

TOTH, S. J. and R. F. SMITH. 1960. See HYDROLOGY citation.

ULRICH, B. C. 1976. The Eocene foraminiferal biostratigraphy of the Atlantic Coastal Plain of New Jersey. M.S. Thesis, Rutgers Univ., New Brunswick, N.J. 72pp. (D)

Location: Bricktownship (4a); Island Beach (20)

Keywords: Lithostratigraphy; Phylogenetic Trends; Paleogeography; Systematic Paleontology; Manasquan Formation

Abstract: Biostratigraphic analysis of the Deal Member of the Manasquan Formation, a transgressive deeper water marine facies of nearer shore shallow facies, indicates that it ranges in age from Early Eocene to Middle Eocene. The planktonic foraminiferal content of this member in three wells indicates that is spans the entire Lower and Middle Eocene. The foraminiferal zonal scheme established in New Jersey for the Lower Bocene correlates reasonably well with Bolli's zonation for Trinidad. However, the alternative Globorotalia zonation based the evolution of on cerroazulensis (Cole) described in Possagno, Italy, by Toumarkine and Bolli is more applicable to the Middle Eocene section of New Jersey than is the lower latitude zonation of Bolli.

U. S. DEPARTMENT OF AGRICULTURE. 1966a. Soil survey, Gloucester County (MARKLEY, M. L.). U. S. D. A. Soil Conserv. Serv., Somerset, N. J. 84p. (D)

U. S. DEPARTMENT OF AGRICULTURE. 1966b. Soil survey of Camden County, New Jersey (MARKLEY, M. L.). U. S. D. A. Soil Conserv. Serv., Somerset, N. J. 94p. (D) Geology And Soils

· · · · · ·

.

U. S. DEPARTMENT OF AGRICULTURE. 1969. Soil survey, Salem County (POWLEY, V. R.). U.S.D.A. Soil Conserv. Serv., Somerset, N. J. 87p. (D)

U. S. DEPARTMENT OF AGRICULTURE. 1971. Soil survey, Burlington County (MARKLEY, M. L.). U. S. D. A. Soil Conserv. Serv., Somerset, N. J. 120p. (D)

U. S. DEPARTMENT OF AGRICULTURE. 1974. Soil survey laboratory data and descriptions for some soils of New Jersey. Soil Surv. Invest. Rept. 26, Washington, D. C. (D)

U. S. DEPARTMENT OF AGRICULTURE. 1976. Soil survey investigations for Lakewood, Lakehurst and Woodmansie soils. Soil Conserv. Serv., Somerset, N. J. (D)

U. S. DEPARTMENT OF AGRICULTURE. 1977. Soil survey, Cape May County (MARKLEY, M. L.). U. S. D. A. Soil Conserv. Serv., Somerset, N. J. (D)

U. S. DEPARTMENT OF AGRICULTURE. 1978a. Soil survey, Atlantic County (JOHNSON, J.). U. S. D. A. Soil Conserv. Serv., Somerset, N. J. 61p. (D)

U. S. DEPARTMENT OF AGRICULTURE. 1978b. Soil survey, Cumberland County (POWLEY, V. R.). U. S. D. A. Soil Conserv. Serv., Somerset, N. J. 69p. (D)

U. S. DEPARTMENT OF AGRICULTURE. 1980. Soil survey of Ocean County, New Jersey (HOLE, T. and H. C. SMITH). U.S.D.A. Soil Conserv. Serv., Somerset, N.J. 102p. (D)

U. S. DEPARTMENT OF INTERIOR. 1978. See GENERAL REFERENCES citation.

VOIGT, G. K., B. N. RICHARDS and E. C. MANNION. 1964. See BOTANY citation.

WAANDERS, G. L. 1974. See BOTANY citation.

WAKSMAN, S. A., H. SCHULHOFF, C. A. HICKMAN, T. C. CORDON and S. C. STEVENS. 1943. See BOTANY citation.

WELLER, S. 1907. A report on the Cretaceous paleontology of New

Geology And Soils

Jersey. Paleontology Series 4:1-871, N. J. Geol. Surv., Trenton, N.J. (R)

WHERRY, E. T. 1920. See BOTANY citation.
WHERRY, E. T. 1922. See BOTANY citation.
WHITFIELD, R. P. 1894. See ZOOLOGY citation.
WHITTAKER, R. H. 1979. See BOTANY citation.

WIDMER, K. 1964. The geology and geography of New Jersey. N. J. History Series 19, D. Van Nostrand Co., Princeton, N. J. 193pp. (R)

WOLFE, P. E. 1974. The geology and landscapes of New Jersey. Crane Russak, New York. 351pp. (R)

WOOD, O. M. 1933. See BOTANY citation.

WOODWELL, G. M. 1979. See BOTANY citation.

HYDROLOGY AND WATER CHEMISTRY

ACADEMY OF NATURAL SCIENCES OF PHILADELPHIA. 1973. Chemical and biological studies of the surface waters of Medford Township, New Jersey, 1971-1972. Cent. Ecol. Res. Plan. Des., Dept. Landscape Archit. Reg. Plan., Univ. Pennsylvania, Philadelphia, Pa. (D)

ANDERSON, H. R. and C. A. APPEL. 1969. Geology and ground water resources of Ocean County, New Jersey. Div. Water Policy Supply Spec. Rept. 29:1-93, N. J. Dept. Conserv. Econ. Develop., Trenton, N. J. (D)

Location: Ocean County

Keywords: Water Quality; Surface Water

Abstract: Ocean County is in east-central New Jersey in the Atlantic Coastal Plain physiographic province. The Coastal Plain sediments dip gently seaward (southeast), increasing in total thickness downdip from 1000 to 4000 feet in Ocean County. The aquifers are continental, near-shore marine, beach or deltaic deposits of porous sand and gravel; the confining beds are chiefly deeper water marine deposits of clay and glauconite. Generally the Coastal Plain formations are more permeable near their outcrop, where shallow-water deposits occur, than downdip where marine clays and glauconites occur. Ground water is obtained principally from four artesian aquifer systems and a water-table aquifer. The artesian aquifers in ascending stratigraphic order are: the Raritan and Magothy Formations, the Englishtown Formation, the Wenonah Formation and Mount Laurel Sand, and the Kirkwood Formation. The Raritan and Magothy Formations of Cretaceous age form an artesian aquifer system 600 to 2000 feet thick. Well yields of 500 to 1000 gpm (gallons per minute) can be expected, but yields as high as 1850 gpm have been obtained. Potable water in the aquifer system is soft (28 to 51 ppm hardness) and is generally high in iron content (0.66 to 3.2 ppm). Temperatures of 70-90 degrees F make the water less desirable than shallow water for cooling purposes. In southern Ocean County, the Raritan and Magothy Formations generally contain brackish water below a depth of 2500 feet below land surface. The aquifer in the Englishtown Formation is heavily pumped in northeastern Ocean County and in the coastal part of Monmouth County. In this area, water levels in wells have declined from above sea level to more than 75 feet below sea level since 1900. Maximum well yields are less than 500 gpm and the average is 260 gpm. Water from the Englishtown Formation is soft to moderately hard (30 to 82 ppm hardness) and the pH ranges from 7.5 to 8.3. The aquifer thins to the southeast and is absent in southern Ocean County. The aguifer of the Wenonah Formation and Mount Laurel Sand yields small quantities of water to wells (less than 100 gpm) and is relatively undeveloped in northern Ocean County. The water is generally soft. It contains high iron concentrations locally. Downdip, the Wenonah Formation and Mount Laurel Sand becomes a confining bed. The Atlantic City 800-foot sand of the Kirkwood Formation is the most heavily pumped (average 12 mgd) aquifer on the New Jersey coast south of Monmouth County. Since 1900, water levels in wells tapping this aquifer have declined to as much as 30 feet below sea level on Long Beach Island. Well yields as much as 1225 gpm have been obtained from the Kirkwood Formation, but the average is about 420 gpm. The coefficient of transmissibility of the aquifer determined from an aquifer test at Ocean Gate is 11000 gpd per ft. At Atlantic City in Atlantic County, calculated coefficients of transmissibility range from 66,000 to 99,000 gpd per ft. Recharge to the Kirkwood Formation occurs in the topographic high areas of the inner Coastal Plain by vertical leakage from the overlying water-table aguifer. Water from the aquifer in the Kirkwood Formation is suitable for most uses but may require treatment for iron removal. It is generally soft to moderately hard (2.9 to 105 ppm hardness) and generally low in dissolved solids content (4 to 180 ppm). The water-table aquifer is pumped heavily in the Toms River and Lakehurst areas where the average well yield is 320 gpm and the maximum reported is 665 gpm. About 6.5 mgd is the maximum amount pumped for domestic, industrial and public supply use. An estimated 0.8 mgd per sq mi or 100 mgd, equal to the ground-water flow to the Toms River, may be pumped from the water-table aquifer in the Toms River basin without seriously depleting ground water storage. Such pumpage will, however, substantially diminish the flow of Toms River. The coefficient of transmissibility of the water-table aquifer ranges from 30,000 (at Toms River) to 100,000 gpd per ft (at Batsto, Burlington County). Water from the water-table aquifer has a low pH (4.4 to 6.7), high iron content (0.09 to 22 ppm) and an unpleasant odor. Near Barnegat Bay and on the barrier beach, the aquifer contains brackish water.

ANDERSON, P. W. 1970. Occurrence and distribution of trace elements in New Jersey streams. Div. Water Policy Supply, Dept. Environ. Protect., Trenton, N. J. 24pp. (D)

Location: General

Keywords: Heavy Metals; Pollution; pH

Abstract: The concentration of trace elements was measured in water samples collected at 37 stream-sampling sites in New Jersey. The data presented indicate the prevalence of higher concentrations than normal in some streams. Such

concentrations generally are found only in streams where water quality is known to be greatly influenced by man's activities, primarily the discharge of industrial and municipal waste waters. However, high concentrations of iron and manganese relate better to vegetal decomposition or ground-water inflow to streams. In general, the to magnitude of concentration of the individual elements, in descending order, is as follows: iron, aluminum, strontium, manganese, boron, barium, chronium, copper, nickel, zinc, cobalt, lithium, titanium, rubidium, vanadium, lead. molybdenum, and silver. In addition, the following are sought, but were not observed: beryllium, bismuth, cadmium, germanium and tin.

AUSTIN, C. R. 1960. Earthquake fluctuations in wells in New Jersey. Water Resources Circ. 5:1-13, Div. Water Policy Supply, Dept. Conserv. Econ. Develop., Trenton, N. J. (D)

Location: Pleasantville (39); Cape May (50); Atlantic City (40);

Keywords: Magnitude; Water Level

BACK, W. 1960. Origin of hydrochemical facies of ground water in the Atlantic Coastal Plain. Internat. Geol. Congress, 21st. Rept. Sess. Norden, Part 1, Copenhagen. pp.87-95. (D)

BALLARD, J. T. 1979. Fluxes of water and energy through the Pine Barrens ecosystems. Chapter 8 In R. T. T. Forman (ed.). Pine Barrens: ecosystem and landscape. Academic Press, New York. pp.133-145. (R)

Location: General

Keywords: Evapotranspiration; Vegetative Communities; Ecosystem Interactions

Abstract: We are becoming increasingly aware that the surface of the earth is a mosaic of interacting ecosystems, and that this mosaic is becoming more fine grained as human activities dissect ecosystems and destroy the homogeneity of large tracts. The encroachment of human activities upon the Pine Barrens serves to illustrate how the destruction of an ecosystem's homogeneity may force us to about new investigative tactics when dealing with energy- and water-related questions. It is not adequate to speak of watershed yield of a certain number of gallons per day - not when the salient problems are caused by salt water intrusion due to excessive pumping of the groundwater in a certain locality, or by contaminants introduced into the groundwater aquifer that force us to determine the future trajectory of

•

these pollutants in the aquifer. Data for a watershed or even a region may be pertinent for certain managerial purposes, but different approaches are needed to answer questions and develop policies pertaining to the water and energy of increasingly prevalent smaller units of landscape.

BALLARD, J. and M. F. BUELL. 1975. See BOTANY citation.

BARKSDALE, H. C. 1952a. Ground water in the New Jersey Pine Barrens. <u>In</u> The Pine Barrens of New Jersey, Ecol. Soc. Amer. Symposium, Philadelphia, Pa. (R)

BARKSDALE, H. C. 1952b. Ground water in the New Jersey Pine Barrens. Bartonia 26:36-38. (R)

BARKSDALE, H. C., D. W. GREENMAN, S. M. LANG, G. S. HILTON and D. E. OUTLAW. 1958. Ground-water resources in the Tri-state region adjacent to the lower Delaware River. N. J. Div. Water Policy Supply Special Rept. 13, Trenton, N. J. (D)

Location: General

Keywords: Climate; Drainage; Discharge; Geologic Formations; Hydrologic Characteristics

Abstract: The purpose of this report is to appraise and evaluate the ground-water resources of a tri-state region adjacent to the lower Delaware River that is centered around Philadelphia, Pa., and Camden, N. J., and includes Wilmington, Del., and Trenton, N. J. Specifically, the region includes New Castle County, Del.; Burlington. Camden, Gloucester, Mercer and Salem Counties in New Jersey; and Bucks, Chester, Delaware, Montgomery and Philadelphia Counties in Pennsylvania. The peculiar advantages of ground water, such as its availability in many places without the necessity for expensive pipelines and its relatively uniform temperature and quality, make it an especially valuable resource in an industrial area. Large, readily available supplies of good, fresh water have contributed substantially to the recent rapid industrial growth of the lower Delaware River basin and will be vital to its continued prosperity. The major part of these supplies is drawn from the streams passing through the region, but very large quantities of ground water are also used. The region is divided almost equally by the Fall Line, which extends in a southwesterly direction along the general course of the Delaware River from Trenton, N. J., to Wilmington, Del., and beyond. Northwest of the Fall Line is a region of consolidated rocks in which ground water occurs mainly in cracks, crevices and openings created or enlarged by weathering. The capacity of

the various geologic formations to yield water depends largely upon the degree to which they have been fractured and weathered. The yield of individual wells in this part of the region is generally small to moderate and not readily predictable. Ground water in this part of the region is generally low in dissolved minerals and suitable for many uses without treatment. Southeast of the Fall Line lie the unconsolidated rocks of the Coastal Plain. Ground water occurs in these rocks largely in the pore spaces between the individual mineral grains. The major formations and the principal aquifers are rather uniform in their water-bearing characteristics over large areas. The yield of individual wells is moderate to very large and may be predicted with a reasonable degree of assurance. Sufficient quantities of ground water are available in most places for all ordinary purposes. The chemical quality of the ground water from the Coastal Plain aquifers is generally acceptable for most uses, but objectionable quantities of iron or other minerals are found in some places, and some waters have a low pH and are corrosive. More than 40 distinct geologic formations occur in the region. They range in age from Precambrian to Nearly all will yield some water to Recent. wells. However, only about a dozen yield water freely enough to be considered major aquifers. Of these, the sands of the Raritan and Magothy formations have been developed most intensively, and the Cohansey sand appears to have the greatest capacity for additional development.

BARKSDALE, H. C., R. W. SUNDSTROM and M. S. BRUNSTEIN. 1936. Supplementary report on the ground water supplies of the Atlantic County region. Spec. Rept. 6:1-139, State Water Policy Commission, Trenton, N. J. (D)

BATES, M. E. and M. F. BUELL. 1969. See BOTANY citation.

BERNARD, J. M. 1960. See BOTANY citation.

BERNARD, J. M. 1963. See BOTANY citation.

BOERNER, R. 1982. See BOTANY citation.

BUELL, M. F. and J. BALLARD. 1972. See BOTANY citation.

BURNS, P. Y. 1952. See BOTANY citation.

CANTLON, J. 1951. See BOTANY citation.

CANTLON, J. E. and M. F. BUELL. 1952. See BOTANY citation.

CLARK, G. A., H. MEISLER, E. C. RHODEHAMEL and H. E. GILL. 1968. Summary of ground-water resources of Atlantic County, New Jersey. N.J. Div. Water Policy Supply Water Resources Circ. 18:1-53, Trenton, N.J. (D)

Location: Atlantic County

Keywords: Kirkwood Formation; Cohansey Sands; Water Quality

Abstract: Atlantic County is located in southeastern New Jersey in the Coastal Plain physiographic province. The county is underlain by unconsolidated sediments consisting of gravel, sand, silt and clay of Quaternary, Tertiary and Cretaceous age. The principal fresh-water aquifers are in the Kirkwood Formation of Miocene age and the Cohansey Sand of Miocene (?) and Pliocene (?) age. In Atlantic County, aquifers below the Kirkwood generally contain brackish or saline water. The Kirkwood Formation is tapped primarily by industrial and public-supply wells. Reported yields of such wells range from 250 to 1,200 gpm (gallons per minute). The median yield is 700 gpm. Specific capacities of these wells range from 2.5 to 34 gpm per foot drawdown and the median is 15 gpm per foot drawdown. The Cohansey Sand is tapped widely by wells for domestic and poultry-farm use as well as for industrial use, public supply, air conditioning and irrigation. Reported yields of industrial, public supply and air conditioning wells range from 30 to 1,440 gpm and the median yield is 720 gpm. Specific capacities of these wells range from 2.4 to 43 gpm per foot drawdown and the median is 22 gpm per foot drawdown. Water from both the Kirkwood and Cohansey is generally low is dissolved solids and in total hardness. The pH of water from the Cohansey sand is generally acidic. In the Kirkwood Formation, the pH of the water is generally alkaline along the coast and acidic in the northern part of the county. Water from some Cohansey wells along the coast is very high in dissolved and other constituents, indicating solids. chlorides salt-water encroachment. Ten public water-supply systems in Atlantic County pumped an average of 16.2 mgd (million gallons per day) of ground water in 1964. Because of a summer influx of tourists, water use is considerably higher during the summer months. In 1964, pumpage during July, the peak month, was more than twice that during February, the lowest month.

CRERAR, D. A., J. L. MEANS, R. F. YURETICH, M. P. BORCSIK, J. L. AMSTER, D. W. HASTINGS, G. W. KNOX, K. E. LYON and R. F. QUIETT. 1981. Hydrogeochemistry of the New Jersey Coastal Plain: 2. Transport and decomposition of iron, aluminum, dissolved organic matter and selected trace elements in stream, ground- and estuary water. Chem. Geol. 33:23-44. (D)

Location: Cedar Creek (10,11); Mullica River (14,15,24,33,34); West Branch, Wading River (25); Oswego

River (25,26)

Abstract: The geochemical controls on the transport and deposition of iron, organic carbon, and certain trace elements have been examined in bogs, streams, groundwater and estuaries of the New Jersey Coastal Plain. Surface waters are unusually dilute (total dissolved solids about 25 ppm) and acidic (pH 4-5) and contain relatively high concentrations of organic C and Fe. Liquid chromatographic analyses show that from 10 to 70% of total "dissolved" Fe (0.2 um) in river water is associated with dissolved organic carbon (DOC), which is primarily humic and fulvic acid, presumably as organo-metallic complexes. A significant proportion of the stream-borne Fe and Al is colloidal or particulate (>0.2 um) Fe-oxyhydroxide or -oxyhydroxides admixed with insoluble organic material. The proportion of organically-complexed Fe present varies seasonally with the DOC content of the water. These stream waters are near saturation with respect to amorphorous Fe(OH3). Both stream groundwaters are near saturation with respect to and halloysite, slightly supersaturated with respect to gibbsite, and highly supersaturated with respect to kaolinite. Bog iron deposits are common in streams and swamps where Fe precipitation is catalyzed by iron-oxidizing bacteria. Fe and Al precipitate rapidly within both estuaries, with ionic strength rather than increased pH exerting the prime control on estuarine deposition. Estuarine floccules contain very little or no organic matter, suggesting that inorganic Fe- and Al-oxyhydroxides are the primary precipitates. The high contents of "dissolved" (0.2 um) Fe and Al suggest that both are either organically complexed or in the form of small (0.2 um) oxyhydroxide colloids in the estuaries.

DOUGHERTY, D. F. and A. C. LENDO. 1959. Surface water supply of New Jersey: streamflow records 1 October 1945 - 30 September 1950. Spec. Rept. 14:1-362, Water Policy Commission, Trenton, N. J. (D)

Location: Cedar Creek at Lanoka Harbor (19); Toms River at Toms River (11); Batsto River at Batsto (24); East Branch, Wading River at Harrisville (26); Absecon Creek at Absecon (39); Great Egg River at Folsom (31); Maurice River at Norma (29); Loper Run at Bridgeton; Manantico River at Norma

Keywords: Daily Discharge

DONSKY, E. 1963. Records of wells and ground-water quality in Camden County, N.J., with special reference to public water supplies. N.J. Div. Water Policy Supply Water Resources Circ. 10:1-70, Trenton, N.J. (D)

Location: Camden County

Keywords: Management; pH; Elemental Composition; Specific Conductance

DURAND, J. B. 1979. Nutrient and hydrological effects of the Pne Barrens on neighboring estuaries. Chapter 11 <u>In</u> R. T. T. Forman (ed.). Pine Barrens: ecosystem and landscape. Academic Press, New York. pp.195-211. (D)

Location: General

Keywords: Nitrogen; Productivity; Salinity; Nutrient Load; Riverflow

Abstract: Primary production by the phytoplankton community in the Great Bay estuary was controlled by the supply of nitrogen derived from the Mullica River drainage basin in the Pine Barrens. Low nitrate-nitrogen concentrations were found in streams of relatively undisturbed areas of the drainage basin, while high nitrate-nitrogen concentrations were characteristic of streams draining the agricultural and urban areas of the Pine Barrens. Low nitrogen levels often limited primary production, especially in the well-lighted bay. Primary production in the bay increased in response to nitrogen supplied by the river, even when the nitrogen was supplied in minute quantities. Salinity gradients in the estuary, maintained by the volume of the river water flow, critical to many estuarine animals. Thus, the are relatively low nutrient levels and the amount and relative constancy of water flow in Pine Barrens streams have a major controlling and stabilizing effect on the ecosystems of the coastal estuaries.

DURAND, J. B., M. L. GRANSTROM and G. H. NIESWAND. 1969. Water resource development of Mullica River Basin, New Jersey. Amer. Soc. Mech. Eng., United Engineering Center, 345 E. 47th St., New York, N.Y. 5pp. (D)

Location: Mullica River (33, 34)

Keywords: Nitrogen; River Flow; Primary Production

Abstract: In 1961 an extensive survey of the nitrogen concentrations was initiated on a year-round basis. In addition, chlorophyll a concentrations were determined. In all but three instances of nutrient limitation, nitrate proved to be limiting. Phosphate and trace metals were limiting only once. Vitamins, sulfur and silicate apparently were present in sufficient amounts. Data from subsequent years show that nitrate continued to be the principal limiting nutrient. Upriver nitrate concentrations

 $\mathbb{O}^{\circ}_{\mathbb{C}}$

are higher than the downriver nitrate concentrations; this is particularly noticeable during the winter months when biological activity is reduced by low temperature both in the river and on the surrounding land. It is clear that the river serves as a source of nitrate-N for the downriver areas and bay. On a seasonal basis the importance of the river as a nitrogen source will vary because of the seasonal variation in primary productivity.

DURAND, J. B., N. L. GRANDSTROM and N. S. RUDOLPH. 1974. Water resources development in the Mullica River basin. Water Resources Bull. 10:272-282. (D)

Location: Mullica River (33, 34)

Keywords: Great Bay Estuary; Conjunctive Use; Salinity; Streamflow; Environmental Effects

Abstract: The potential withdrawal of water from the Mullica River - Great Bay Estuary in southern New Jersey prompted a joint study by biologists and engineers to determine the maximum supply of water that could be diverted from the basin without causing undue environmental impacts. The effect of removal of water from the basin over long periods of time was simulated by review of records of a severe drought. Based on analysis of streamflows and \cdot salinities during these drought conditions, minimum mean monthly streamflows were determined corresponding to the maximum salinities tolerable by the fish and shellfish communities, important sources of revenue and recreation in the region. A physically optimized, chance constrained linear programming model was developed for the conjunctive use of ground and surface waters. Adjusting water withdrawal from streamflow and groundwater sources according to physical and seasonal criteria would permit maximum use of the basin's resources with no additional burden on the ecology of the estuary.

DURAND, J. B. and R. J. NADEAU. 1972. Water resources development in the Mullica River Basin. Part I. Biological evaluation of the Mullica River - Great Bay Estuary. Water Resources Instit., Rutgers Univ., New Brunswick, N.J. 138pp. (D)

Location: Mullica River (33,34); Great Bay (34,35)

Keywords: Phytoplankton; Primary Productivity; Fish; Shellfish; Dysters; Detritus; Benthic Community

Abstract: In this study, particular attention has been given to an overall evaluation of the ecology of the estuary. The original assignment called for recommendations

concerning a salinity regime to be established for the estuary such that a minimal disturbance of the estuary would result. The goal was to develop such a regime to preserve the ecological values of the area, not to develop a regime that would press the limits of tolerance of the area. We have focused our attention on the communities within the system. A number of key communities have been described: benthic invertebrates, zooplankton and nekton. It should be realized that these communities interact to varying degrees; some interdependence of communities can be demonstrated. In general, each of the invertebrate communities appears to be characterized by the presence of a relatively few dominant organisms associated with a rather large number of other species present in smaller numbers.

DURAND, J. B. and B. ZIMMER. 1981. Pinelands surface water quality. Center for Coastal and Environ. Studies, Rutgers Univ., New Brunswick, N.J. 262p. (D)

Location: Mullica River Watershed

Keywords: Discharge; Nutrients; Nitrogen; Groundwater; Sedimentation

Abstract: Eight aspects of nitrogen dynamics were investigated in disturbed and undisturbed watersheds in the Mullica River drainage basin in the Pine Barrens during 1978-1980. These included nutrient concentrations in the surface water, discharge rates, concentrations of nutrients in the ground water at streamside, organic content of the sediments, rate of ammonification in the water column, rate of nitrification in the water column, and rate of nitrate-N and ammonium-N loss from the water in sediment/water microcosms. Concentrations of organic carbon and ortho-phosphate were generally low at all sites. Organic carbon concentrations were slightly elevated at pristine sites during the summer months at the peak of the warm weather cedar stain in the water. Organic carbon concentrations ranged from 3-20 ortho-phosphate ppm; concentrations ranged from 0-5 ugat PO4-P/1. Nitrate-N showed a distinct seasonal increase in the disturbed watersheds. Summer concentrations ranged from 20-60 ugat NO3-N/1, while winter concentrations ranged from 80-150 ugat NO3-N/1. Nitrate-N concentrations at undisturbed sites ranged from 0-10 ugat NO3-N/1. Ammonium-N concentrations in the stream water were generally below 20 ugat NH4-N/1, with no seasonal variation. Ammonium-N concentrations at Great Swamp ranged from 0-175 ugat NH4-N/l, with a distinct wintertime peak. This peak was due to upstream inputs of ammonium-N. Organic-N concentrations ranged from 0-225 ugat N/1. High values were measured at Great Swamp Branch which corresponded with the high wintertime ammonium-N values. High values were measured at undisturbed sites which correspond with the high summer organic carbon. A significant shift of more than 1 pH unit was consistently measured at disturbed sites compared to undisturbed sites. The pH at undisturbed sites ranged from 2.7 - 5.1, and from 4.1 - 6.4 at dfisturbed sites. The increase in pH at disturbed sites was due to application of lime for agricultural use.

EPSTEIN, C. M. and G. SAWHILL. 1977. See BOTANY citation.

EPSTEIN, C. M., M. L. WEEKS and G. SAWHILL. 1976. See BOTANY citation.

FABLES, D. 1960. See BOTANY citation.

FARLESKAS, G. M., B. NEMICKAS and H. E. GILL. 1976. Geology and ground-water resources of Camden County, New Jersey. Water Resources Invest. 76-76:1-146, U.S. Geol. Surv., Reston, Virginia. (D)

FISKLIN, T. J. and J. D. MONTGOMERY. 1971. See GENERAL REFERENCES citation.

FORMAN, R. T. T. 1979. See GENERAL REFERENCES citation.

GILL, H. E. 1962a. Ground-water resources of Cape May County, New Jersey: Salt-water invasion of principal aquifers. Special Rept. 18:1-171, Dept. Conserv. Econ. Develop., Trenton, N. J.

Location: Cape May County

Keywords: Geologic History; Stratigraphy; Hydrology; Water Quality; Kirkwood Formation; Cohansey Sand

Abstract: Cape May County, largely a peninsula extending into the ocean at the southernmost tip of New Jersey, is a leading recreational area of the State. Because of this, a considerable drain is placed on the county's water resources during the summer. The permanent population according to the 1960 census is 47,452, and the summer only, population is estimated to be close to 1,000,000. This influx of summer residents is concentrated in a coastal area where ground water is susceptible to salt-water encroachment. Cape May County is part of the coastal plain of New Jersey. It is underlain by unconsolidated sediments of Quaternary, Tertiary and Cretaceous age, mostly alternating sand and clay beds. The top of the basement complex ranges in depth from 4,000 feet below sea level in the northwestern part of the county to 6,000 feet near the southern tip. The ponds

and streams of Cape May County intersect the water table and receive water from ground-water discharge. A source of serious contamination of the fresh surface waters of the county on the Cape May peninsula is the natural encroachment of salt water from the Atlantic Ocean and Delaware Bay. All the streams of the county are tidal in their lower reaches, and at time of low flow salt water advances several miles upstream. Salt-water flooding during severe storms has resulted in deterioration in the quality of water in low-level ponds and lakes on the Cape May peninsula. The ages of the geologic formations that contain fresh ground water range from Miocene to Recent; these formations occur at depths to 1,000 feet below mean sea level. In most areas of the county, yields of 500 gallons per minute from large-diameter wells can be obtained. The chemical quality of the water is generally acceptable for most uses, but objectionable concentrations of iron and chloride (salt water) are found in some areas. Some of the water has a low pH and is corrosive. Five aquifers presently yield fresh water in Cape May County; they are the unconfined Holly Beach water-bearing zone and the confined aquifers in the estuarine sand facies of the Cape May Formation, the Cohansey Sand, and two aquifers in the Kirkwood Formation. The greatest quantity of water is being withdrawn from the Cohansey Sand; substantial quantities of water also are being withdrawn from the two aquifers in the Kirkwood Formation.

GILL, H. E. 1962b. Records of wells, well logs and summary stratigraphy of Cape May County, New Jersey. Water Resources Circ. 8:1-54, Div. Water Policy Supply, Dept. Conserv. Econ. Develop., Trenton, N. J. (D)

Location: Cape May County

Keywords: Water Level Data

Abstract: Cape May County, a peninsular area at the southernmost tip of New Jersey, is part of the Coastal Plain physiographic province. The county is underlain by unconsolidated sediments of Quaternary, Tertiary and Cretaceous age. These sediments are composed of interbedded sand and clay and reach a thickness of about 4000 to 6000 feet. Five fresh water aquifers underlie Cape May County. These are included in the upper 1100 feet of the Coastal Plain sediments and they reange in age from Miocene to Recent. These aquifers, in the order of their present development, are the Cohansey Sand of Pliocene (?) age, two sands in the Kirkwood Formation of Pleistocene age, the estuarine sand facies of the Cape May Formation of Pleistocene age, and the Holly Beach water-bearing zone of Pleistocene and Recent age. The sediments of pre-Tertiary age have not been studied in detail, owing to the scarcity

of wells drilled to deeper strata in the county. Information on deeper water-bearing beds, obtained from test holes in Atlantic, Cumberland and Camden Counties, suggests that wells tapping these strata in Cape May County would yield salt water.

GILL, H. E., J. VECCHIOLI and H. R.ANDERSON. 1963. Evaluation of geologic and hydrologic data from the test-drilling program at Island Beach State Park, New Jersey. Water Resources Circ. 12:1-25, Div. Water Policy Supply, Dept. Conserv. Econ. Develop., Trenton, N. J. (D)

Location: Island Beach State Park (12)

Keywords: Regional Geology; Geohydrology; Water Chemistry

Abstract: The test-drilling program at Island Beach State Park, N. J. was undertaken to provide geologic and hydrologic information necessary for proper evaluation of the ground-water resources of southern New Jersey. An exploratory borehole was drilled through the entire unconsolidated Coastal Plain sequence. Electric and radioactivity logs were made of the hole, core samples of the materials penetrated were taken and described, and water samples obtained at several horizons were analyzed. These data and the interpretations based on them are presented in this report. Most of the Coastal Plain formations at Island differ significantly from their updip outcrop Beach counterparts. In general, the sequence at Island Beach reflects a deeper water environment of deposition. The finer grained nature of several of the formations that function as important aquifers updip renders them unfit for development in the Island Beach test-well area. The aquifer system in the Raritan Formation is the only one capable of furnishing large supplies of fresh water to wells in this area. However, the water becomes increasingly saline toward the base of the formation and extreme care should be taken in the development of water supplies from the upper part of the system to prevent salt-water contamination. The data presented in this report should be augmented with similar data in other areas before definite conclusions can be reached regarding the geohydrologic framework of the aquifers in the Coastal Plain of New Jersey.

GIVNISH, T. 1971. See BOTANY citation.

HARDISON, C. H. and R. MARTIN. 1963. Water-supply characteristics of streams in the Delaware River Basin and in southern New Jersey. U.S. Geol. Surv. Water-Supply Paper 1669:1-45, Washington, D. C. (D) HARDT, W. F. 1963. Public water supplies in Gloucester County, New Jersey. Water Resources Circ. 9:1-55, Div. Water Policy Supply, Dept. Conserv. Econ. Develop., Trenton, N. J. (D)

Location: Gloucester County

keywords: Water Quality; pH

Abstract: Gloucester County is in the southwestern part of New Jersey, below Camden, and is part of the Lower Delaware River Valley. This area is attracting new industry and has shown a population increase of about 47% from 1950 to 1960, mostly urban. With the economic growth of the county, the availability and quality of water become increasingly important. The county is in the Coastal Plain of New It is underlain by unconsolidated sands and clays Jersey. of Quaternary, Tertiary and Cretaceous age. The Raritan and Magothy Formations contstitute the most important aquifers and yield more than 95% of the water pumped by the public water systems in the county. These formations are capable of yielding 1,400 gpm (gallons per minute) or more to large diameter wells. High yielding wells generally can be drilled anywhere in the county, although the formations are deeper toward the Atlantic Ocean. The Cohansey Sand, second most important aquifer, yields up to 800 gpm or more from large diameter wells. This aquifer is present only in the sparsely populated southeastern half of the county. The Wenonah Formation and Mount Laurel Sand are capable of yielding 100 to 200 gpm in certain areas. The overall chemical quality of the naturally occurring ground water is good. The water generally meets U.S. Public Health Service's (1962) suggested limit for dissolved solids; however, in some areas, the water carries objectionable amounts of iron and nitrate in solution and has a low pH. Contamination of ground water by salt-water encroachment or by pollution from industrial activity or organic waste in densely populated areas should be prevented. The quality rather than the quantity of water may be the important factor in future ground-water developments. The 21 public water systems in Gloucester County pumped about 1.3 billion gallons of water during 1948 and some 2.7 billion gallons during 1959. This is slightly more than a hundred percent increase in pumpage in 12 years. The average per capita public water supply consumption in 1959 was approximately 75 gallons per day. This report includes a summary of the history of the present installations, ground-water conditions, quality and availability of water, and potential future yield for the 21 public water systems in Gloucester County.

HARDT, W. F. and G. S. HILTON. 1969. Water resources and geology of Gloucester County, New Jersey. N.J. Div. Water Policy Supply Special Rept. 30:1-130, Trenton, N.J. (D)

Location: Gloucester County

Keywords: Water Quality; Geologic Descriptions; Hydrologic Budgets; Ground Water Use

Abstract: Gloucester County, in the southwestern part of New Jersey adjacent to Philadelphia, Pa., Camden, N. J. and Wilmington, Del. in the lower Delaware River valley, has an area of 339 square miles. It is in the Coastal Plain physiographic province and is underlain by unconsolidated sand and clay of Quaternary, Tertiary and Cretaceous age. These sediments overlie bedrock which consists of metamorphic and igneous rocks of upper Precambrian (?) age. The unconsolidated formations dip to the southeast and generally thicken oceanward. The older formations are at or near the surface in the vicinity of the Delaware River and are progressively deeper toward the Atlantic Ocean. Water sufficient for domestic and farm supplies is available anywhere in the county, usually from wells less than 200 feet deep. However, moderate to large amounts of water can be pumped economically only from the Raritan and Magothy Formations, the Cohansey Sand, and the Wenonah Formation and Mount Laurel Sand. The most important and productive aquifer is the undifferentiated Raritan and Magothy Formations of Late Cretaceous age. The aquifer yields about 75% of the ground water used in the county. Wells tapping this aquifer yield up to 1400 gpm (gallons per minute) and large capacity wells usually can be drilled almost anywhere in the county, however high chlorides may be present in the southeastern parts of the county. Pumping tests indicate that the coefficients of transmissibility range from 30,000 to 68,000 gpd (gallons per day) per foot in the Raritan and Magothy Formations. The aquifer is more permeable in the northwestern part of the county. The Cohansey Sand of Tertiary age is the second most important aquifer in the county and has the greatest potential for future development. The formation crops out in the sparsely populated southern half of the county and yields of 800 gpm are possible from wells less than 200 feet deep. Pumping tests at Clayton and Williamstown indicate a coefficient of transmissibility of about 60,000 gpd per foot. The undifferentiated Wenonah Formation and Mount Laurel Sand are capable of yielding 100 to 200 gpm to wells in the area between Pitman and Turnersville. In the county this aquifer is an important source of water for domestic supplies in and near the outcrop area of the formation. Total ground water pumpage in the county (1966) was estimated at about 40 mgd (million gallons per day) which consisted of 15.5 mgd for industrial use; 11 mgd for public supplies; 10 mgd for irrigation; and 3.5 mgd for rural domestic supplies. Precipitation in the county contributed about 2 mgd of water per square mile. This is far more than is needed to recharge water pumped from the ground water reservoir. Therefore, most of the water that does not return directly

to the atmosphere as evapotranspiration enters the streams. Past records indicate that on the average about half the precipitation is evapotranspired and the other half is discharged by streams. Low-flow stream measurements in July 1957 indicate that the minimum total base flow from the county to be 50 or 60 mgd whereas annual average discharge is about 300 mgd. The chemical quality of ground water is generally acceptable for most uses, although in some areas objectionable amounts of iron, nitrate and fluoride are found. Near the Delaware River and in the southeastern part of the county, chloride in the water from the Raritan and Magothy Formations may be a future problem.

HARTWELL, O. W. 1936. Surface water supply of New Jersey: stream flow records 1 October 1928 - 30 September 1934. Spec. Rept. 5:1-253, Water Policy Commission, Trenton, N. J. (D)

Location: Toms River at Toms River (11); Cedar Creek at Lanoka Harbor (19); Batsto River at Batsto (24); East Branch, Wading River at Harrisville (26); Absecon Creek at Absecon (39); Great Egg River at Folson (31); Maurice River at Norma (29); Manantico River at Millville; Loper Run at Bridgeton

Keywords: Daily Discharge

HARTWELL, O. W. and O. LAUTERHAHN. 1952. Surface water supply of New Jersey: stream flow records 1 October 1940 - 30 September 1945. Spec. Rept. 12:1-379, Water Policy Commission, Trenton, N. J. (D)

Location: Toms River at Toms River (11); Cedar Creek at Lanoka Harbor (19); Batsto River at Batsto (24); East Branch, Wading River at Harrisville (26); Absecon Creek at Absecon (39); Great Egg River at Folsom (31); Maurice River at Norma (29); Manantico River at Millville; Loper Run at Bridgeton

Keywords: Daily Discharge

ISPHORDING, W. C. and W. LODDING. 1969. See GEOLOGY AND SOILS citation.

JABLONSKI, L. A. 1959. Records of wells and ground-water quality in Monmouth County, New Jersey. Dept. Conserv. Econ. Develop., Trenton, N. J. 47pp. (D)

Location: Monmouth County

Keywords: Elemental Composition

JABLONSKI, L. A. 1960. Factual data for public-supply wells and selected irrigation wells in Monmouth County, New Jersey. Dept. Conserv. Econ. Develop., Trenton, N. J. 28pp. (D)

Location: Monmouth County

Keywords: Elemental Composition; Water Level Data

JOHNSON, A. H. 1979a. Acidification of headwater streams in the New Jersey Pine Barrens. Jour. Environ. Qual. 8:383-386. (D)

Location: MacDonalds Branch (8,9); Oyster Creek (19); Toms River (11); Mill Creek (27); Four Mile Branch (18); Springers Brook (15); Greenwood Branch (8); Batsto River (24); Great Egg Harbor River (31); Oswego (Wading) River (25); North Branch Rancocas Creek (7)

Keywords: Water Chemistry; Surface Water; Acid Precipitation; pH

Abstract: Sixteen years of stream pH data indicate acidification of two relatively undisturbed headwater streams of the New Jersey Pine Barrens. Average yearly stream pH decreased approximately 0.2 to 0.5 units in the two small streams that have long-term records. Hydronium ion concentration is correlated with SO4 in the two headwater streams in approximately a 1:1 ratio by equivalents, suggesting that H2SO4 is an important source of the acidity. A decrease in precipitation pH over the period is suggested in the literature and may be responsible for the decreasing stream pH.

JOHNSON, A. H. 1979b. Evidence of acidification of headwater streams in the New Jersey Pinelands. Science 206:834-836. (D)

Location: MacDonalds Branch (8,9); Oyster Creek (19)

Keywords: Acid Precipitation; Stream Chemistry; <u>Chamaecyparis</u> <u>thyoides</u>; <u>Sphagnum</u> sp.

Abstract: Seventeen years of stream pH data indicate a trend of acidification in two small streams in the New Jersey Pine Barrens which drain relatively undisturbed areas. The decline in pH has amounted to approximately 0.4 units, with an estimated increase in H+ concentration of about 50 microequivalents per liter. The data collected to date are consistent with the postulation of an atmospheric source for the increased H+.

JOFFE, J. S. 1931. See GEOLOGY AND SOILS citation.

JORDAN, C. F. 1968. See GEOLOGY AND SOILS citation.

KASABACH, H. F. and R. J. SCUDDER. 1961. Deep wells of the New Jersey Coastal Plain. Bureau Geol. Topogr., Dept. Conserv. Econ. Develop., Trenton, N. J. 60pp. (D)

Location: General

Keywords: Geologic Formations; Lithology; Water Level Data

KELSEY, H. M. 1971. A hydrologic and geochemical study of the New Jersey Pine Barrens. B.A. Thesis, Princeton Univ., Princetown, N. J. 128pp. (D)

LANG, S. M. 1961. Natural movement of ground water at a site on the Mullica River in the Wharton Tract, southern New Jersey. U.S. Geol. Surv. Prof. Paper 424-D:D52-D54, Washington, D.C. (D)

LANG, S. M. and E. C. RHODEHAMEL. 1962. Movement of ground water beneath the bed of the Mullica River in the Wharton Tract, southern New Jersey. U.S. Geol. Surv. Prof. Paper 450-B:B90-B91, Washington, D.C. (D)

LANG, S. M. and E. C. RHODEHAMEL. 1963. Aquifer test at a site on the Mullica River in the Wharton Tract, southern New Jersey. Internat. Assoc. Sci. Hydrol. Bull. 8:31-38. (D)

LANGMUIR, D. 1969. Geochemistry of iron in a coastal plain aquifer of the Camden, N. J., area. U.S. Geol. Surv. Prof. Paper 650-C:C224-C235, Washington, D. C. (D)

LASKOWSKI, S. L. 1970. Statistical summaries of New Jersey streamflow records. N.J. Div. Water Policy Supply Water Resources Circ. 23:1-264. (D)

Location: Toms River at Toms River (11); Cedar Creek at Lanoka Harbor (19); Batsto River at Batsto (24); East Branch, Wading River at Harrisville (26); Absecon Creek at Absecon (39); Great Egg River at Folsom (31); Maurice River at Norma (29); Manantico River at Millville; Loper Run at Bridgeton

Keywords: Daily Discharge

LAYCOCK, W. A. 1967. See BOTANY citation.

LULL, J. W. and J. H. AXLEY. 1958. See BOTANY citation.

MARTIN, G. W. 1929. See BOTANY citation.

McCALL, J. E. and A. C. LENDO. 1960. Surface water supply of New Jersey: stream flow records 1 October 1950 - 30 September 1955. Spec. Rept. 16:1-405, Water Policy Commission, Trenton, N. J. (D)

Location: Toms River at Toms River (11); Cedar Creek at Lanoka Harbor (19); Batsto River at Batsto (24); East Branch, Wading River at Harrisville (26); Absecon Creek at Absecon (39); Great Egg River at Folsom (31); Maurice River at Norma (29); Manantico River at Millville; Loper Run at Bridgeton

Keywords: Daily Discharge

McCALL, J. E. and A. C. LENDO. 1963. Surface water supply of New Jersey: stream flow records 1 October 1955 - 30 September 1960. Spec. Rept. 20:1-425, Water Policy Commission, Trenton, N. J. (D)

Location: Toms River at Toms River (11); Cedar Creek at Lanoka Harbor (19); Batsto River at Batsto (24); East Branch, Wading River at Harrisville (26); Absecon Creek at Absecon (39); Great Egg River at Folsom (31); Maurice River at Norma (29); Manantico River at Millville; Loper Run at Bridgeton

Keywords: Daily Discharge

McCORMICK, J. 1970. See GENERAL REFERENCES citation.

McCORMICK, J. 1979. See BOTANY citation.

MEANS, J. L., R. F. YURETICH, D. A. CRERAR, D. J. KINSMAN and M. P. BORCSIK. 1981. Hydrogeochemistry of the New Jersey Pine Barrens. N.J. Dept. Environ. Protect. Bull. 76, Trenton, N.J. 107p. (D)

Location: General

Keywords: Groundwater; Stream Water; Precipitation; Mass Balances; Trace Metals; Iron; Aluminum; Bacteriology; Bog Iron

Abstract: This report has outlined the chemistry of the

major aqueous systems of the New Jersey Pine Barrens. Most phases of the hydrologic cycle have been studied, including surface waters, groundwaters and the precipitation. estuarine environment. The results may be used as a data base for comparison with the hydrochemistry of the entire Atlantic Coastal Plain. The Pine Barrens rivers are unique in many respects. The pH of Pine Barrens rivers is considerably lower while dissolved Fe and organic carbon are significantly higher than values reported for most rivers. The ionic strength of Pine Barrens waters is unusually low, reflecting low total dissolved solids, about 20% of the average river water. Concomittantly, the ratios of dissolved Fe, Al and organic carbon to total dissolved solids are exceptionally high.

MEYERSON, A. L., J. GRYTA and A. A. WHALEN. 1974. Effects of sewage abatement on water and sediment chemistry, Navesink River, New Jersey. Bull. N. J. Acad. Sci. 19:34-38. (D)

Location: Red Bank

Keywords: Water Chemistry; Dissolved Oxygen; pH; Phosphate

Abstract: A primary sewage treatment plant on the Navesink River at Red Bank, New Jersey, ceased operation after December 1971. Inorganic phosphate and dissolved oxygen analyses were run on water samples before and after sewage abatement, as were analyses for calcium-, iron- and aluminum phosphate in the sediment. The water chemistry returned to normal within 1 month of abatement, while sedimentary phosphate values increased. The sediment appears to be a phosphate sink rather than a reservoir.

MILLER, E. G. 1966. Flow probability of New Jersey streams. N.J. Div. Water Policy Supply Water Resources Circ. 15:1-61, Trenton, N.J. (D)

Location: Toms River at Toms River (11); Cedar Creek at Lanoka Harbor (19); Batsto River at Batsto (24); East Branch, Wading River at Harrisville (26); Absecon Creek at Absecon (39); Great Egg River at Folsom (31); Maurice River at Norma (29); Manantico River at Millville; Loper Run at Bridgeton

Keywords: Daily Discharge

MILLER, E. G. and J. E. McCALL. 1961. New Jersey streamflow records analyzed with electronic computer. N.J. Div. Water Policy Supply Water Resources Circ. 6:1-89, Trenton, N.J. (D)

C

Location: Toms River at Toms River (11); Cedar Creek at Lanoka Harbor (19); Batsto River at Batsto (24); East Branch, Wading River at Harrisville (26); Absecon Creek at Absecon (39); Great Egg River at Folsom (31); Maurice River at Norma (29); Manantico River at Millville; Loper Run at Bridgeton

Keywords: Daily Discharge

MONRDE, W. H. and M. A. PENTZ. 1936. Availability of shallow ground water supplies in parts of the Atlantic Coastal Plain, with special reference to their use in forest fires. Unpubl. ms., U.S. Geol. Surv., Reston Virginia. (D)

MOUL, E. T. and H. F. BUELL. 1979. See BOTANY citation. MOUL, E. T. and M. F. BUELL. 1955. See BOTANY citation.

NEW JERSEY DEPARTMENT OF CONSERVATION AND DEVELOPMENT. 1922. Report on water resources of the State and their development. Hazen, Whipple and Fuller Civil Engineers, New York. 76pp. (D)

NEWMAN, F. 1967. A study of water quality on the Rancocas Creek, North Branch. Bull. N. J. Acad. Sci. 12:28-30. (D)

Location: Smithville (6); Pemberton (7); Browns Mills (8)

Keywords: Conductivity; pH; Pollution; Temperature

Abstract: Most streams in Burlington County begin in the Pine Barrens or marginal areas with similar types of soil, move through Cedar Swamps and empty into the Delaware Bay. The Rancocas Creek is a typical stream of this area with a drainage basin showing increased human and industrial pressure as it moves downstream from its source. Many tests can be used as indicators of pollution in fresh water Conductivity and pH tests are particularly streams. sensitive to changes in the level of stream pollutants. In addition to these, other tests conducted on a regular basis were Alkyl Benzene Sulfonate, Orthophosphate and Color. The results of the Orthophosphate and color tests indicated faulty technique and consequently no evaluation of these test results are included. Few studies of water quality have been conducted in Burlington County streams to date. Surveys of scattered sites, compiled as part of "Water Resources Records for New Jersey - 1964" and "Water Resources Data for New Jersey - 1965" by the United States Geological Survey constitute the major portion of the data currently available. Additional studies are planned to give a more complete picture of water quality of the Rancocas.

NIESWAND, G. H. and M. L. GRANSTROM. 1971. A chance-contrained approach to the conjunctive use of surface waters and groundwaters. Water Resources Research 7:1425-1436. (D)

Location: Mullica River Basin (33,34)

Keywords: Streamflow; Pollution Abatement; Recreation; Wildlife

Abstract: A set of chance-constrained linear programming models for the conjunctive use of surface waters and groundwaters was developed for the Mullica River basin in New Jersey. A zero order decision was used to obtain deterministic equivalents for the chance-constrained models. The resulting linear programming models were solved for a variety of constraint situations. The results indicated the maximum total withdrawals that could be expected from the basin for the assumed conjunctive use operation. The satisfaction of specified target outputs for the basin by alternative feasible combinations of surface water and groundwater withdrawals was also demonstrated.

OWENS, J. P. and J. P. MINARD. 1975. See GEOLOGY AND SOILS citation.

PARKER, G. G. et al. 1964. Water resources of the Delaware River basin. U.S. Geol. Surv. Prof. Paper 381:1-200, Wasington, D. C. (D)

PATRICK, R., B. MATSON and L. ANDERSON. 1979. Streams and lakes in the Pine Barrens. Chapter 10 <u>in</u> R. T. T. Forman (ed.). Pine Barrens: ecosystem and landscape. Academic Press, New York. pp.169-193. (R)

Location: General

٠j

Keywords: Species Lists; Water Characteristics

Abstract: Most river basins are confined to the Pine Barrens, although a few originate there and flow into adjacent terrain. Records of fish, insects, diatoms and other algae, plus chemical and bacteriological data, are summarized for each river basin. Chemical data indicate that the streams and lakes are low in hardness, alkalinity and pH, and that most are high in humic compounds. Typical acid water conditions are indicated by nine fish species widespread throughout the Pine Barrens, and by an insect fauna with abundant dragonflies and damselflies (Odonata) and abundant whirligig beetles (Gyrinidae), but with no mayflies (Ephemeroptera), indicating an acid condition, and few caddisflies (Trichoptera) and other insect groups.

Ċ

Algae are characteristic of acid water streams, as witnessed by the prevalence of genera such as <u>Eunotia</u>, <u>Actinella</u>, <u>Anomoeoneis</u>, <u>Pinnularia</u> and <u>Batrachospermum</u>. Stream temperatures are relatively cool and constant. Changes in stream chemistry and/or biology indicate scattered sources of pollution (fertilizers, farm and sanitary wastes) in the Pine Barrens.

PEEL, B. A. 1980. See GENERAL REFERENCES citation.

PIKE, C. M. 1971. Ground water resources, Cumberland County, New Jersey. Spec. Rept. 34:1-83, Div. Water Resources, Dept. Environ. Protection, Trenton, N. J. (D)

Location: Cumberland County

Keywords: Geography; Hydrologic Budget; Water-level Fluctuations; Salt-water Intrusion; Geologic Descriptions; Ground-water Use

Abstract: Cumberland County is located in the Atlantic Coastal Plain physiographic province along the northeastern shore of Delaware Bay in southwestern New Jersey. An average annual hydrologic budget was computed for Cumberland County. Water gains are: precipitation, 1050 mgd (million surface-water inflow. gallons per day); 142 mad: inflow ground-water negligible. Water are: losses evapotranspiration, 685 mgd; surface-water outflow, 370 mgd; ground-water outflow, 137 mgd. Unconsolidated and semiconsolidated Coastal Plain sediments, 2500 to 4500 feet thick, and ranging in age from Cretaceous to Holocene, consist of layers of clay, silt, sand and gravel. Aquifers composed mainly of sand and gravel occur in the Potomac Group and Raritan and Magothy Formation, the Wenonah Formation and Mount Laurel Sand, the Piney Point Formation, and the Kirkwood Formation and Cohansey Sand. Aquifers in the Potomac-Raritan-Magothy sequence contain saline water are not currently utilized in Cumberland County. and However, they may be utilized in the future for underground storage of fresh water, or possibly other uses when more is known about this aquifer system. The aquifer in the Wenonah Formation and Mount Laurel Sand is not presently utilized in Cumberland County. It is probably suitable for future development, however, of wells yielding as much as 300 gpm of good quality water in the northern part of the county. The Piney Point Formation is tapped in Cumberland County by only a few wells; each of these generally yield less than 100 gpm. Additional small supplies can be developed from this aquifer. Water from this aquifer requires little or no treatment for domestic use. The two principal aquifers in the Kirkwood Formation and Cohansey Sand: (1) the lower Kirkwood aquifer and (2) the Cohansey-Kirkwood aquifer.

Most wells tapping the lower Kirkwood aquifer yield less than 50 gpm but are capable of yielding as much as 400 gpm. Wells in the lower Kirkwood range in depth from 200 to 370 The Cohansey-Kirkwood aquifer is the shallowest and feet. most important source of ground water in the county but is highly susceptible to surface contamination. This aquifer is highly permeable; analysis of data from two pumping tests indicate permeabilities of 1200 and 2700 gpm per square foot. It generally yields large supplies of water (300 to 1200 gpm) to wells from depths of less than 180 Water in the Cohansey-Kirkwood feet. aquifer is characterized by low dissolved solids content (63 mg/l,median), low hardness (21 mg/l, median), and low pH values (5.5 pH units, median). Water use in Cumberland County varies and is highly seasonal, mainly because of increasing requirements for irrigation and the food processing industries in the county. In 1964 seasonal use ranged from 27 mgd in March to 145 mgd in August. This is much higher than withdrawals in neighboring Salem and Cape May Counties. In 1964 withdrawals in Cumberland County averaged about 51 mgd; almost all of this, 49.4 mgd, was from ground-water supplies. The total annual water use in 1964 according to type of use was: for public supply, 10.6 mgd; for industrial use, 19.0 mgd; irrigation, 15.4 mgd; suburban, rural, residential, institutional, farm and commercial, 5.9 mad.

PINELANDS COMMISSION. 1980. See GENERAL REFERENCES citation.

PINELANDS ENVIRONMENTAL COUNCIL. 1974. See GENERAL REFERENCES citation.

PINELANDS ENVIRONMENTAL COUNCIL. 1975. See GENERAL REFERENCES citation.

PURVIS, E. R. 1964. See BOTANY citation.

RHODEHAMEL, E. C. 1970. A hydrologic analysis of the New Jersey Pine Barrens region. N.J. Div. Water Policy Supply Water Resources Circ. 22:1-35, Trenton, N.J. (D)

Location: General

Keywords: Hydrologic Budget; Precipitation; Water Yield; Evapotranspiration; Water Table Fluctuations; Water Quality; Water Availability

Abstract: Water is one of the outstanding resources of the Pine Barrens region of south-central New Jersey - a 2250 square-mile region in the Atlantic Coastal Plain underlain by the Cohansey Sand. The long-term hydrologic budget in the Pine Barrens region can be stated as P = R + ET where: P, the average annual precipitation is 45 inches; R. the average annual stream runoff is 22.5 inches; and ET, the average annual evapotranspiration is 22.5 inches. Average annual evapotranspiration losses which total 2.41 bad (billion gallons per day) for the Pine Barrens region can be divided into: (1) interception loesses - 0.63 bgd, (2) evapotranspiration for undrained depressions - 0.09 bgd, and (3) evapotranspiration from soil and ground water - 1.69 bgd. Average annual stream runoff which totals 2.41 bgd for the Pine Barrens region can be divided into (1) direct runoff - 0.27 bgd and (2) base runoff or ground-water runoff - 2.14 bgd. Areal variations in ground-water runoff per square mile of drainage basin are accounted for by variation in distribution of precipitation and evapotranspiration and by movement of some ground water in a regional flow system bypassing local streams and discharging into more distant, lower lying systems. The flow of water within the regional flow system in the Pine Barrens region is calculated to be 70 mgd (million gallons per day), or about 0.7 inch of water per year. Both ground and surface waters of the Barrens area contain objectionable amounts of iron and at times color, and the pH values are in the acidic range. However, because of the low concentrations of total dissolved solids (25-50 mg/l) treatment of the water for iron and pH adjustments will provide a water supply suitable for most purposes. Development of the water resources could be achieved by locating high-yielding wells adjacent to the downstream reaches of major streams thus allowing which is largely composed of ground-water streamflow, discharge, to reenter the ground. Additional wells should be located further from the streams for use during prolonged low flow periods. Development by the use of surface reservoirs is not as suitable in the Pine Barrens region because surface reservoirs would cause inundation of large areas, would permit excessive evaporation and would create subsurface leakage toward areas of lower hydrologic head.

RHODEHAMEL, E. C. 1973. Geology and water resources of the Wharton Tract and the Mullica River Basin in southern New Jersey. N.J. Div. Water Resources Special Rept. 36:1-58, Trenton, N.J. (D)

RHODEHAMEL, E. C. 1979. Hydrology of the New Jersey Pine Barrens. Chapter 9 In R. T. T. Forman (ed.). Pine Barrens: ecosystem and landscape. Academic Press, New York. pp.147-167. (R)

Location: General

Keywords: Surface Water; Oswego River; Mullica River; Batsto River; Stream Flow; Ground Water; Geologic Formations; Hydrological Budget; Precipitation; Evapotranspiration: Stream Runoff: Ground Water Quality

Abstract: The source of all water in the Pine Barrens is 114 cm of average annual precipitation. One-half of this water is lost by evapotranspiration. The remaining half enters the ground-water reservoir and may discharge directly to local streams or may move long distances at average rates as great as 40 to 50 m/yr to discharge many years later into the lower reaches of major Pine Barrens drainages. Thus. Pine Barrens streams vary widely in average annual runoff, from 36 to 84 cm of water (depth per unit area), and averaging about 57 cm. The water-table configuration is a subdued image of the land surface and slopes toward major rivers, varying in upland areas from 18.3 m deep to within centimeters of the surface. At a given site, it may fluctuate between extreme wet and dry periods by as much as 4 m, or 3 m from spring to fall; average annual fluctuation is upland areas is 1.5 m. The principal aquifer in the Pine Barrens is essentially a water-table reservoir lying in the upper Kirkwood-Cohansey Sand strata of of Miocene age, with deposits generally younger overlying hydraulically Lesser, poorly defined, deeper aquifers extend connected. to a few kilometers inland from the present coast. Because there is practically no overland flow, most streamflow is ground-water discharge from the principal aquifer. A long term hydrological budget for the Pine Barrens relating water input to water yield plus water loss is: precipitation (114.3 cm) = interception (15.0 cm) + evapotranspirationfrom undrained depressions (2.3 cm) + evapotranspiration from soil and ground water (39.9 cm) + direct runoff (6.3 cm) + ground-water runoff (50.8 cm).

RHODEHAMEL, E. C. and S. M. LANG. 1962. Winter ground-water temperatures along the Mullica River, Wharton Tract, New Jersey. U.S. Geol. Surv. Prof. Paper 450-D:D165-D168, Washington, D.C. (D)

RIEMER, D. N. and J. S. TOTH. 1968. See BOTANY citation.

RIGGS, G. B. 1940. See BOTANY citation.

RIGGS, G. B. 1951. See BOTANY citation.

ROSENAU, J. C., S. M. LANG, G. S. HILTON and J. G. ROONEY. 1969. Geology and ground-water resources of Salem County, New Jersey. Div. Water Policy Supply Spec. Rept. 33:1-142, Dept. Conserv. Econ. Develop., Trenton, N. J. (D)

Location: Salem County

Keywords: Hydrology; Geologic Formations Descriptions;

Water Quality

Abstract: Salem County is in southwestern New Jersey in the Atlantic Coastal Plain physiographic province. The county is underlain by coastal plain deposits of Quaternary, and Cretaceous age which are composed of Tertiary alternating clay, silt, sand and gravel. These deposits are by crystalline rocks of Early Paleozoic or underlain Precambrian age. The Coastal Plain deposits in Salem County range in thickness from about 200 feet in the northwestern part of the county to about 2400 feet in the extreme southeastern part of the county. The pre-Quaternary deposits dip gently to the southeast. The important aquifers in Salem County occur in the Potomac Group and Raritan and Magothy Formations, Wenonah Formation and Mount Laurel Sand, Vincentown Formation, Cohansey Sand, and Cape May Formation. Separating these aguifers are aguicludes composed of clayey materials. The Potomac Group and Raritan and Magothy Formations contain the most productive aquifers Salem County. These aguifers are hydrodraulically in connected in places and may be considered to form a single hydrologic unit or aquifer system. Reported yields of wells tapping this system range up to 860 gpm (gallons per minute). The highest yields commonly occur where the system has direct hydraulic connection with the overlying Cape May Formation near the Delaware River. A decline in water levels in the aquifer system of the Potomac, Raritan and Magothy has resulted from heavy pumpage. Movement of water towards centers of pumpage has created the danger of salt-water encroachment into the aquifer from downdip areas where the aquifer already contains saline water. The occurrence of saline water in the aquifer is indicated by local chloride concentrations of up to 2057 ppm. The aquifer in the Wenonah Formation and Mount Laurel Sand is the second most highly used aquifer in Salem County and is important source of water for future development. an Reported yields of wells tapping this aquifer range up to 507 gpm. Water from this aquifer ranges from soft to very hard (12 to 345 ppm, median 127 ppm) and is commonly high in iron (0.1 to 6.3 ppm). Salt-water intrusion into the aquifer, probably from the overlying Vincentown Formation, in the vicinity of the City of Salem is indicated by chloride concentrations of up to 396 ppm. The aquifer in the Vincentown Formation is an important aquifer in part of Salem County. It is capable of supplying considerably more water than is now being pumped and hence is important for future ground-water development. Reported yields of wells tapping this aquifer range up to 270 gpm. The water is hard (134 to 270 ppm) and moderate to high in iron content (0.15 to 10 ppm). Salt-water intrusion in the Salem area is indicated by chloride concentrations of up to 2850 ppm. The Cohansey Sand is capable of transmitting large quantities of water and is an important source for future ground-water development. Coefficients of transmissibility and storage calculated from a pumping test in Salem County are 30,000 gallons per day per foot and 0.0003, respectively. Water in the aquifer is generally soft (average 47 ppm) and slightly mineralized. Iron (average 0.3 ppm) and dissolved carbon dioxide are commonly present in objectionable quantities. The Cape May Formation of Pleistocene age is an important aquifer in the Penns Grove-Deepwater area where it yields up to 1500 gpm to Ranney (horizontal) collector wells. Where Pleistocene deposits are not thick enough to function as an aquifer, their chief hydrologic function is to absorb precipitation and transmit it to underlying formations. Use of ground water in Salem County in 1964 averaged 12.28 mgd or nearly 200 gpd per person. Industrial use was 5.33 mgd and use for public supply was 2.74 mgd. Irrigation, which has become increasingly important in recent years, accounted for 2.14 mgd. Average total summer use of ground water approximately 17.7 mgd - was considerably higher than the yearly average.

RUSH, F. E. 1962. Records of wells and ground-water quality in Burlington County, New Jersey. Water Resources Circ. 7:1-104, Div. Water Policy Supply, Dept. Conserv. Econ. Develop., Trenton, N. J. (D)

Location: Burlington County

Keywords: Water Chemistry; Water Level Data

RUSH, F. E. 1968. Geology and ground-water resources of Burlington County, New Jersey. Div. Water Policy Supply Spec. Rept. 26:1-65, Dept. Conserv. Econ. Develop., Trenton, N. J. (D)

SEABER, P. R. 1963. Chloride concentrations of water from wells in the Atlantic Coastal Plain of New Jersey, 1923-1961. Spec. Rept. 22:1-250, Div. Water Policy Supply, Dept. Conserv. Econ. Develop., Trenton, N. J. (D)

STANKOWSKI, S. J. 1972. Floods of August and September 1971 in New Jersey. Spec. Rept. 37:1-329, Div. Water Research, Dept. Environ. Protection, Trenton, N. J. (D)

Location: Toms River at Toms River (11); Great Egg River at Berlin (13); Tuckahoe River (43); Crosswicks Creek at New Egypt (2); South Branch, Rancocas Creek at Vincentown (6); North Branch, Rancocas Creek at Pemberton (7); Parkers Creek at Mt. Laurel (5)

Keywords: Flood Descriptions; Storage Regulator; Damage; Frequency; Discharge; Flood Elevations Data Abstract: Floods of unprecendented magnitude in August 1971 created havoc in south-central, central and northeastern New Jersey. Recordbreaking floods in September 1971 occurred in the highly urbanized basins of northeastern New Jersey. The August flood resulted from heavy antecedent rainfall in the morning and afternoon of August 27 followed by precipitation associated with the passage of tropical storm Doria across New Jersey in the evening of August 27 and early morning hours of August 28. Total storm rainfall amounts during the 32-hour period ranged from about 3 to over 11 inches across New Jersey. Flooding was widespread throughout most of New Jersey and river levels reached stages greater than any previously known in many areas of the state. The September flood resulted from heavy intermittent thunderstorm activity on September 11-14, 1971 which average about 7 inches in northeastern New Jersey and caused recordbreaking peak flows in many streams in that part of the state and moderate flooding in many other areas of the state. These two outstanding flood events caused the loss of at least 7 lives and direct property damage estimated at more than 140 million dollars. This report provides hydrologic data needed for planning and design to control or lessen damages from future floods. It includes discussions on the antecedent hydrology and meteorology of the storms; a description of the floods, comparison to previous floods, effects on ground-water levels, sedimentation, and flood frequency; a summary of flood stages and discharges; and detailed information on stage and discharge for August and September 1971. Flood-crest elevations are tabulated for more than 700 sites for the August flood and flood profiles are presented for 36 streams.

STANKOWSKI, S. J. 1974. Magnitude and frequency of floods in New Jersey with effects of urbanization. Spec. Rept. 38:1-46, Div. Water Research, Dept. Environ. Protection, Trenton, N. J. (D)

Location: Toms River at Toms River (11); Great Egg River at Berlin (13); Tuckahoe River (43); Crosswicks Creek at New Egypt (2); South Branch, Rancocas River at Vincentown (6); North Branch, Rancocas River at Pemberton (7); Parkers Creek at Mt. Laurel (5)

Keywords: Hydrologic Characteristics

0

Abstract: Mathematical and graphical relations are presented to estimate flood-peak magnitudes having selected recurrence intervals ranging from 2 to 100 years for drainage basins larger than one square mile with various degrees of existing or projected urban and suburban development. Four parameters are required for use of the relations. Three of these may be measured from topographic maps; namely, basin size, channel slope, and surface storage within the basin. The fourth is an index of manmade impervious cover which can be determined for existing and future development conditions from census data and population projections that are readily available from regional, state and local planning agencies. Developed from an analysis of flood information for 103 sites in New Jersey, the relations should be useful for design of bridge waterway openings, selection of optimum size for drainage structures, evaluation of flood hazards for alternative land-use plans, and for definition of floodway and flood-hazard-area limits. Urban and suburban development are shown to increase flood peaks up to 3 times the 2-year recurrence interval and up to 1.8 times at the 100-year recurrence interval as statewide averages.

STEPHENSON, S. N. 1965. See BOTANY citation.

TEDROW, J. C. F. 1979. See GEOLOGY AND SOILS citation.

THOMAS, D. M. 1964. Floods in New Jersey: magnitude and frequency. N.J. Div. Water Resources Circ. 13:1-145, Trenton, N.J. (D)

TOTH, S. J. and A. OTT. 1972. Composition of surface waters of New Jersey in relation to soil series: III. Waters of the Inner and Outer Coastal Plain. Bull. N. J. Acad. Sci. 17:23-34. (D)

Location: Oyster Creek, Waretown (19); Cedar Creek (10); Mullica River, Batsto (24); West Creek (27)

Keywords: Water Chemistry; pH; Fertilization; Heavy Metals; Water Flow

Abstract: The composition of waters of the Inner Coastal Plains regions of New Jersey is strongly influenced by land fertilization and liming. The composition of these waters no longer reflects the influence of variations in soil series composition, based on comparisons of waters that flow through woodlands and cultivated areas. The waters of the Inner Coastal Plains were lower in Ca and Mg and generally higher in K than waters of the Central and Northern regions of New Jersey. The heavy metal contents of waters of the Inner Coastal Plains area were higher than those noted in waters of northern and central regions of New Jersey. The heavy metal content of waters of the Manasquan River were related to the presence of marl beds in the stream channel. The waters of the Outer Coastal Plains area had the lowest Na, K, Ca and Mg concentrations of all waters examined in New Jersey. The low base content of waters of the Outer Coastal Plains was related to the highly weathered nature of

Hydrology

ĺ

soil parent material. Waters of the Outer Coastal Plain did not exhibit any increase in base content during low flow periods as did the waters of the northern region. With an increase in intensity of color of cedar waters in the Outer Coastal Plain, the Fe contents of these waters tended to increase because of chelation.

TOTH, S. J. and R. F. SMITH. 1960. Soil over which water flows affects ability to grow fish. N.J. Agric. 42:5-11. (D)

Location: Oyster Creek (18,19); Cedar Creek (10,11); West Creek (47); Mullica River (33,34)

Keywords: pH; Water Chemistry; Conductance

Abstract: Four stream waters of the Inner Coastal Plain Area, Yellow Brook, Manasquan River, and Rancocas and Raccoon Creeks, were sampled during the spring and summer flow periods and analyzed. Simultaneously, four streams of the Outer Coastal Plains Areas, Oyster, Cedar and West Creeks and the upper reaches of the Mullica River were studied. The most important findings were: (1) the composition of waters of the Inner Coastal Plains regions of New Jersey is strongly influenced by land fertilization and liming. The composition of these waters no longer reflects the influence of variations in soil series composition, based on comparisons of waters that flow through woodlands and cultivated areas; (2) the waters of the Inner Coastal Plains were lower in Ca and Mg and generally higher in K than waters of the Central and Northern regions of New Jersey; (3) the heavy metal contents of waters of the inner Coastal Plains area were higher than those notes in waters of the northern and central regions of New Jersey; (4) the heavy metal content of waters of the Manasquan River were related to the presence of mari beds in the stream channel: (5) the waters of the Outer Coastal Plains area had the lowest Na, K, Ca and Mg concentrations of all waters examined in New Jersey; (6) the low base content of waters of the Outer Coastal Plains was related to the highly weathered nature of soil parent material; (7) waters of the Outer Coastal Plain did not exhibit any increase in base content during low flow periods, as did waters of the northern region; (8) with an increase in intensity of color of cedar waters in the Outer Coastal Plain, the Fe contents of these waters tended to increase because of chelation.

U. S. DEPARTMENT OF INTERIOR. 1978. See GENERAL REFERENCES citation.

U. S. GEOLOGICAL SURVEY. 1964-1966. Water resources data for New Jersey. Part 2. Water Quality Records. (Issued annually). N.J. Div. Water Resources, Trenton, N.J. (D)

Location: General

Keywords: Hydrological Conditions; Water Quality; Sediments; Water Temperature; Surface Water; Water-discharge

U. S. GEOLOGICAL SURVEY. 1981. Water resources data for New Jersey, vol. 1: Atlantic Slope Basins, Hudson River to Cape May. Water-data Rept. NJ-80-1, Washington, D. D. 362pp. (D)

Location: General

Keywords: Hydrological Conditions; Water-discharge; Water Quality; Water Temperature; Sediments; Surface Water

VERMEULE, C. C. 1892. Water supply and water power. N.J. Geol. Surv. Ann. Rept. State Geol. 1891:141-215, Trenton, N.J. (N)

VERMEULE, C. C. 1893. Water supply and water power. N.J. Geol. Surv. Ann. Rept. State Geol. 1892:247-272, Trenton, N.J. (N)

VERMEULE, C. C. 1894a. Water supply and water power. N.J. Geol. Surv. Ann. Rept. State Geol. 1893:371-385, Trenton, N.J. (N)

VERMEULE, C. C. 1894b. Report on water supply, water power, the flow of streams and attendant phenomena. Final Rept. Ser. 3:1-352 and appendix:1-96, N.J. Geol. Surv., Trenton, N.J. (R)

VERMEULE, C. C. 1899. The pine belt of southern New Jersey and water supply. N.J. Geol. Surv. Ann. Rept. State Geol. 1898:183-193, Trenton, N.J. (N)

VICKERS, A. A. and J. E. McCALL. 1968. Surface water supply of New Jersey: streamflow records 1 October 1960 - 30 September 1965. Spec. Rept. 31:1-351, Div. Water Policy Supply, Dept. Conserv. Econ. Develop., Trenton, N. J. (D)

Location: Toms River at Toms River (11); Cedar Creek at Lanoka Harbor (19); Batsto River at Batsto (24); East Branch, Wading River at Harrisville (26); Absecon Creek at Absecon (39); Great Egg River at Folsom (31); Maurice River at Norma (29); Manatico River at Millville; Loper Run at Bridgeton

Keywords: Daily Discharge

WOOD, O. M. 1937. See BOTANY citation.

WOODWELL, G. M. 1979. See BOTANY citation.

WOOLMAN, L. 1889-1902. (Annual reports on artesian wells and water-bearing horizons of New Jersey.) N.J. Geol. Surv. Ann. Repts. State Geol. for 1889-1902, Trenton, N.J. (D)

YURETICH, R. F., D. A. CRERAR, D. J. KINSMAN, J. L.MEANS and M. P. BORCSIK. 1981. Hydrogeochemistry of the New Jersey Coastal Plain: 1. Major-element cycles in precipitation and river water. Chem. Geol. 33:1-21. (D)

Location: Toms River (4); Wrangle Branch (4); Cedar Creek (10,11); Forked River (19); Oyster Creek (18); Batsto River (15,24); Mullica River (24); Hammonton Creek (24); West Branch, Wading River (25); Oswego River (26); Bass River (26); Tuckerton Creek (35); Mill Creek (27,28); Cedar Run (27); Westecunk Creek (27)

Keywords: Transport Mechanisms; Ionic Budgets; Mass Balance

Abstract: The New Jersey Coastal Plain (Pine Barrens) is an extensive region where inorganic interactions between the soils and shallow groundwater are at a minimum. This study compares the geochemistry of precipitation and surface water to analyze transport mechanisms of major elements and to evaluate hydrogeochemical balances in this relatively unusual system. Precipitation composition is controlled by proximity to the ocean and seasonal variability of storm movements. Total dissolved solids in precipitation are high (11.5 ppm) but decrease inland; Na+ and Cl- are more abundant in winter precipitation whereas K+, SO4--, Ca++ and NO3- exhibit greater concentrations during the summer months. Na+ and Cl- are derived from marine aerosols; SO4-- is a product of SO2 pollution in the atmosphere; other ions have significant contributions from continential Dissolved solids in rivers are low (20 ppm) aerosols. compared with average river water and pH is acidic (4.5). Both reflect paucity of mineral - water reactions in the uppermost aquifer (Cohansey Formation - quartz sand and gravel). However, regional variations in river-water geochemistry suggest cross-aquifer migration of deep groundwaters into the Mullica River basin. Mass balances confirm that river-water composition is controlled principally by precipitation. However, Ca++, PO4--- and SO4-- are depleted in river waters, probably as a result of removal by biota or cedar swamp processes. Mg++ shows an excess in the rivers, suggesting a contribution from deep groundwater. The poor chemical buffering in the waters of this region render them highly susceptible to contamination.

Ć

METEOROLOGY, INCLUDING MICROCLIMATE

BARKSDALE, H. C., D. W. GREENMAN, S. M. LAND, G. S. HILTON and D. E. OUTLAW. 1958. See HYDROLOGY Citation.

BROTAK, E. A. and M. D. SCHULMAN. 1971. Tropical cyclone precipitation in New Jersey. Bull. N. J. Acad. Sci. 16:2-7. (D)

BROTAK, E. A. and M. D. SCHULMAN. 1973. A study of temperature trends (1900-1969) in New Jersey. Bull. N. J. Acad. Sci. 18:39-46. (D)

GAY, S. F. 1976. Precipitation chemistry and its relation to the river chemistry of the New Jersey Pine Barrens. B.A. Thesis, Princeton Univ., Princeton, N.J. 86p. (D)

FORMAN, R. T. T. 1979. See GENERAL REFERENCES citation.

FORMAN, R. T. T. and R. BOERNER. 1981. See BOTANY Citation.

FRIEDMAN, S. and M. D. SCHULMAN. 1977. New Jersey seasonal snowfall as estimated by the incomplete gamma distribution. Bull. N. J. Acad. Sci. 22:22-26. (D)

GOLDSTEIN, R. F. 1973. See GEOLOGY AND SOILS citation.

HAVENS, A. V. 1979. Climate and microclimate of the New Jersey Pine Barrens. Chapter 7 <u>In</u> Forman, R. T. T. (ed.). Pine Barrens: ecosystem and landscape. Academic Press, New York. pp.113-131. (R)

Location: General

Keywords: Temperature; Precipitation; Snowfall; Wind; Humidity; Solar Radiation; Human Impacts

Abstract: In winter a strong northwesterly flow of cold dry air masses from Canada predominates in the Pine Barrens, and temperatures average 0-2 degrees C (32-36 degrees F). In summer a southwesterly flow of warm humid air around the Bermuda high-pressure area dominates the Pine Barrens, with temperatures averaging 22-24 C (72-75 F). From year to year, however, both summer and winter temperatures are highly variable. A coastal sea breeze in spring and summer lowers afternoon temperatures and increases relative

humidity over the extreme eastern portions of the Pine Barrens. Average annual precipitation throughout the Pine Barrens is 1067-1168 mm (42-46 in), but again annual variability is high, e.g. 642-1706 mm (25-67 in) at Atlantic City Airport. Drought occurs relatively frequently and influences the entire region; flooding is occasional and of localized importance. Temperature, humidity, wind, solar radiation and precipitation before and during fire outbreaks, particularly in spring, are important in determining the spread of major forest fires. At least five weather situations produce strong winds and heavy precipitation in different seasons. Stationary or slow-moving high pressure areas, 87% of which occur during August-November, cause extended periods of atmospheric stagnation with haze and pollution buildup. Although the climate of the Pine Barrens generally is similar to that of surrounding regions, the microclimate is unique in several respects. Since human use of the land often has profound effects upon microclimate, any further development in the Pine Barrens must be evaluated carefully for potential microclimate changes.

ISPHORDING, W. C. 1970. Late Tertiary paleoclimate of eastern United States. Amer. Assoc. Petro. Geol. Bull. 54:334-343. (R)

JOHNSON, A. H., T. G. SICCAMA, D. WANG, R. S. TURNER and T. H. BARRINGER. 1981. See BOTANY citation.

LITTLE, S., H. A. SOMES and J. P. ALLEN. 1952. See BOTANY citation.

McCARTHY, E. F. and M. D. SCHULMAN. 1976. A statistical analysis of trends and cycles in New Jersey precipitation. Bull. N. J. Acad. Sci. 21:6-10. (D)

McCORMICK, J. 1970. See GENERAL REFERENCES citation.

MOUL, E. T. and M. F. BUELL. 1955. See BOTANY citation.

PEEL, B. A. 1980. See GENERAL REFERENCES citation.

PINELANDS COMMISSION. 1980. See GENERAL REFERENCES citation.

RHODEHAMEL, E. C. 1970. See HYDROLOGY citation.

RHODEHAMEL, E. C. 1979. See HYDROLOGY citation.

SCOTT, C. M. and M. D. SCHULMAN. 1976. An extreme value

Meteorology

analysis of heavy precipitation in New Jersey. Bull. N. J. Acad. Sci. 21:1-5. (D)

SCHULMAN, M. D. and E. F. McCARTHY. 1976. A rain-snow climatology of New Jersey. Bull. N. J. Acad. Sci. 21:6-9. (D)

U. S. DEPARTMENT OF INTERIOR. 1978. See GENERAL REFERENCES citation.



ZOOLOGY, INCLUDING MICROFAUNA

ABBOTT, C. C. 1868. Appendix E: catalogue of vertebrate animals of New Jersey. <u>In</u> G. H. Cook. Geology of New Jersey, Newark, N.J. (D)

ABBOTT, C. C. 1890. Voice of <u>Hyla andersoni</u>. Amer. Natur. 24:189. (N)

AKERS, J. F. 1980. Summer Evening Grosbeak in Atlantic County, New Jersey. Cassinia 52:35. (D)

APGAR, A. C. 1904. The birds of New Jersey. N. J. State Museum Ann. Rept. 1903:29-118. Trenton, N. J. (D)

APPLEGATE, J. E. 1974. The wildlife resources of New Jersey. pp243-266 <u>In</u> T. P. Norman (ed.). New Jersey Trends. Institute Environ. Studies, Rutgers Univ., New Brunswick, N. J. (R)

BAGG, R. M. 1898. The Cretaceous Foraminifera of New Jersey. U. S. Geol. Surv. Bull. 88:4-89, Washington, D.C. (D)

BAILEY, J. W. 1841. Notes on the discovery of fossil foraminifera in New Jersey. Amer. Jour. Sci. First Ser. 16:213-214. (D)

BAIRD, D. 1964. A fossil sea-turtle from New Jersey. N.J. State Mus. Investigation 1:1-26, Trenton, N.J. (D)

BAIRD, D. and G. R. CASE. 1966. Rare marine reptiles from the Cretaceous of New Jersey. Jour. Paleo. 40:1211-1215. (D)

Location: General

Keywords: Navesink Formation; <u>Halisaurus platspondylus;</u> <u>Monasaurus conodon</u>

Abstract: New finds from the Navesink greensand (Maestrichtian) of Burlington County, New Jersey, include the first-known frontal bone of the mosasaurine lizard <u>Halisaurus platyspondylus</u> and a vertebra of <u>Monasaurus</u> [<u>Clidastes</u>] <u>conodon</u>. A peripheral bone of the toxochelyid saw-turtle <u>Prionochelys</u> demostrates the survival of this genus into Maestrichtian time on the Atlantic seaboard. BARBOUR, T. 1916. A note on two interesting New Jersey amphibians. Copeia 26:5-7. (N)

Location: Lakehurst (4)

Keywords: Rana virgatipes; Hyla andersoni

BECKWITH, C. S. 1940. Insects of the cultivated blueberry. N. J. Agr. Expt. Sta. Circ. 311:17-23. New Brunswick, N. J. (D)

BECKWITH, C. S. 1943. Insects attacking the blueberry fruit. N. J. Agr. Expt. Sta. Circ. 472, New Brunswick, N. J. (R)

BLACK, I. H. and K. L. GOSNER. 1957. The barking treefrog, <u>Hyla gratiosa</u> in New Jersey. Herpetologica 13:254-255. (D)

Location: Bennett (50)

Keywords: Description

BOYD, H. P. 1973. Collecting tiger beetles in the Pine Barrens of New Jersey. Cicindela 5:1-12. (N)

BOYD, H. P. and P. E. MARUCCI. 1979. Arthropods of the Pine Barrens. Chapter 29 <u>In</u> Forman, R.T.T. (ed.). Pine Barrens: ecosystem and landscape. Academic Press, N. Y. pp.505-525. (R)

Location: General

Keywords: Diversity; Habitats; Pine-Oak Forests; Shrub Vegetation; Aquatic Habitats

Abstract: Over 125 arthropods found in the Pine Barrens of New Jersey are presented and briefly described. These are considered to be either the most common and representative of each major habitat type, or the most significant ecologically, economically or aesthetically. Notes on ecological relationships and behavioral patterns often are included. The Diptera (flies, etc.) probably are present in the greatest numbers; the Coleoptera (beetles) and Hymenoptera (bees, wasps, ants, etc.) have the greatest diversity; and the Lepidoptera (moths and butterflies) include many characteristic Pine Barrens species.

BOYD, W. M. 1953. Insects of importance in New Jersey nurseries. N. J. Dept. Agr. Circ. 390, Trenton, N. J. (D) BRANDER, R. L. 1971. An additional specimen of the scarlet snake <u>Cemophora</u> coccinea from the New Jersey Pine Barrens. Bull. Maryland Herpetol. Soc. 7:38-39. (D)

BRYAN, T. M. 1879. Large rattlesnakes. Amer. Natur. 13:322. (N)

BUFFHNGTON, J. D. 1967. Soil arthropod populations of the New Jersey pine barrens as affected by fire. Annals Entomol. Soc. Amer. 60:530-535. (D)

BULL, J. 1964. Birds of the New York area. Harper and Row Publ., New York. (D)

BUMP, G. 1936. From scruboak and pitch pine to quail. Proc. First N. Amer. Wildlife Conf. 1:599-603. (N)

BURBUTIS, P. P. 1956. The Siphonaptera of New Jersey. N. J. Agr. Expt. Sta. Bull 782:1-36, New Brunswick, N. J. (D)

BURGER, J. W. 1934. The hibernation habits of the rattlesnake in New Jersey Pine Barrens. Copeia 3:142. (D)

Location: Mt. Misery (8)

Keywords: <u>Crotalus</u> horridus

BURLINGTON, H. J. 1939. Land-clearing for wildlife in southern New Jersey. Trans. N. Amer. Wildlife Conf. 4:546-548. (D)

CANTLON, J. E. and M. F. BUELL. 1952. See BOTANY citation.

CARRICK, M. R., A. N. LENTZ and J. R. WESTMAN. 1955. Bibliography on snakes, lizards, turtles, frogs and salamanders of New Jersey. Leaflet 127:1-8, Rutgers Univ., New Brunswick, N. J. (R)

CARTER, W. C. 1971. Nine years of bird banding at four areas in New Jersey: III. Tyrannidae, Hirundinidae and Sittidae. EBBA News 34:223-229. (D)

CHOATE, E. A. and F. TILLY. 1973. The 1970 autumn hawk count at Cape May Point, New Jersey. Science Note 11:1-7, N. J. State Museum, Trenton, N. J. (D) Location: Cape May Point (50)

Keywords: Migration; Abundances

COLLETTE, B. B. 1962. The swamp darters of the subgenus <u>Hololepis</u> (Pisces, Percidae). Tulane Studies Zoology 9:115-211. (D)

COMEGYS, G. R. and J. B. SCHMITT. 1966. A list of the Thysanoptera or thrips of New Jersey. Jour. N. Y. Entmolo. Soc. 73:195-222. (D)

COMSTOCK, W. P. 1940. Butterflies of New Jersey; a list of the Lepidoptera suborder Rhopalocera occurring in the state of New Jersey, giving time of flight, food plants, records of capture with locality and date. Jour. N. Y. Entomol. Soc. 48:47-84. (D)

CONANT, R. 1946. Intergradation among the ring-necked snakes from southern New Jersey and the Del-Mar-Va peninsula. Bull. Chicago Acad. Sci. 7:473-482. (D)

CONANT, R. 1957. The eastern mud salamander (<u>Pseudotriton</u> <u>montanus</u> <u>montanus</u>): a new state record for New Jersey. Copeia 2:152-153. (N)

Location: Webbs Mills (9,10)

Keywords: Pseudotriton ruber

CONANT, R. 1961. The softshell turtle, <u>Trionyx</u> <u>spinifer</u>, introduced and established in New Jersey. Copeia 3:355-356. (D)

Location: Kean's Lake, Elmer (29)

Keywords: Species Status

CONANT, R. 1962. Notes on the distribution of reptiles and amphibians in the Pine Barrens of New Jersey. N. J. Nature News 17:16-21. (D)

CONANT, R. 1979. A zoogeographical review of the amphibians and reptiles of southern New Jersey, with emphasis on the Pine Barrens. Chapter 27 <u>In</u> Forman, R.T.T. (ed.). Pine Barrens: ecosystem and landscape. Academic Press, New York. pp.467-488. (R) Location: General

Keywords: Habitat Destruction; Geographical Distributions; Introduced Species; Geographical Origin

Abstract: Distribution patterns of the 58 native and two introduced species of amphibians and reptiles known to occur in southern New Jersey are analyzed, and comments are presented on the probable geographical origins of and human impacts upon this fauna. Six categories of species are recognized, those which are: (a) confined to the Pine Barrens; (b) wide ranging across southern New Jersey; (c) known from a relatively few localities within the borders of the Pine Barrens; (d) relict in the Pine Barrens; (e) restricted to areas outside the Pine Barrens; and (f) present because of introductions by people. Species that range broadly across eastern North America may have invaded the region shortly after the last glacial period, whereas many Coastal Plain species at or near the northern extremes of their ranges may have arrived at the onset of a more recent warm period. Major injurious effects on the herptological fauna are evident as a result of intensive agriculture, urbanization, and industrialization and the activities of amateur and commercial collectors. In the midst of the region, however, the Pine Barrens serve as a huge, immensely valuable refugium for amphibians and reptiles.

CONANT, R. and R. M. BAILEY. 1936. Some herpetological records from Monmouth and Ocean Counties, New Jersey. Occas. Papers Museum Zoology 328:1-10, Univ. Michigan, E. Lansing. (D)

CONNOR, P. 1953. Notes on the mammals of a New Jersey Pine Barrens area. Jour. Mammol. 34:227-235. (D)

Location: Burlington County; Ocean County

Keywords: Habitats; Species List

CONNOR, P. 1957. A method of plant dispersal by a mammal. Ecology 38:151-152. (D)

Location: Oswego Lake (26)

Keywords: Juncus pelocarpus; Synaptomys cooperi

CONNOR, P. F. 1959. The bog lemming, <u>Synaptomys</u> <u>cooperi</u>, in southern New Jersey. Publ. Mus. Mich. State Univ., Biol. Ser. 1:165-248. (N)

)

Location: Oswego Lake (26)

Keywords: Juncus pelocarpus

COOKE, C. W. and L. W. STEPHENSON. 1928. See GEOLOGY AND SOILS citation.

COPE, E. D. 1862. On some new and little-known American Anura. Proc. Acad. Nat. Sci. Phila. 14:151-159. (D)

Location: Jackson (4)

Keywords: <u>Hyla andersoni</u>; Description

COPE, E. D. 1883. The fishes of the Batsto River, N. J. Proc. Acad. Nat. Sci. Phila. 35:132-133. (R)

COPE, E. D. 1891. A new species of frog (<u>Rana virgatipes</u>) from New Jersey. Amer. Natur. 25:1017-1019. (D)

Location: Great Egg Harbor River Tributary

Keywords: Type Specimen Description

COPE, E. D. 1896. Fishes from isolated pools. Amer. Natur. 30:943-944. (D)

Location: Winslow (23)

Keywords: Species List

DARLINGTON, E. T. 1952. Notes on blueberry lepidoptera in New Jersey. Amer. Entomol. Soc. Trans. 78:33-57. (D)

DAVIS, W. T. 1904a. Note on <u>Hyla andersoni</u> Baird. Proc. Nat. Sci. Assoc. Staten Island 9:26. (D)

DAVIS, W. T. 1904b. <u>Hyla andersoni</u> and <u>Rana virgatipes</u> at Lakehurst, New Jersey. Amer. Nat. 38:893. (N)

DAVIS, W. T. 1905. Further note on <u>Hyla</u> <u>andersoni</u> and <u>Rana</u> <u>virgatipes</u> in New Jersey. Amer. Nat. 39:795-796. (N)

DAVIS, W. T. 1907. Additional observations on Hyla andersoni

and <u>Rana virgatipes</u> in New Jersey. Amer. Nat. 41:49-51. (N)

DAVIS, W. T. 1912. An injurious grasshopper at Ridgeway, New Jersey. Entomol. News 23:2-3. (D)

DINDAL, D. E. 1979. Soil arthropod microcommunities of the Pine Barrens. Chapter 30 <u>In</u> Forman, R.T.T. (ed.). Pine Barrens: ecosystem and landscape. Academic Press, New York. pp.527-539. (R)

Location: General

Keywords: Community Structure; Macroarthropods; Fire

Abstract: The community structure of soil microarthropods is compared under six vegetative conditions of the New Jersey Pine Barrens. Microarthropod density ranged from 900/m in the Pine Plains to 69,000/m in upland old-burn sites. The decomposer food web was well developed in microsites with abundant organic matter. Microarthropod richness was highest in pine lowlands and lowest in annually burned soils. Oribatid mites, the major decomposer organisms, dominated the microarthropod community on all sites, whereas predatory arthropods were diverse. The microarthropod community in pine lowland soil appeared exceedingly stable, based on high richness and low spatial variability. published data on larger soil arthropods indicate that predatory litter-dwelling spiders and ants are prevalent. Many species of scarab beetles. mostly decomposers, are reported in the Pine Barrens. Periodic burns have enhanced the richness of microarthropods, and oribatid mites have been affected less than springtail (Collembola) decomposers by fires. Periodic burns selected against spiders and most ants. However, two new ant species colonized, and two others increased in abundance after periodic fires. Annual burning was very detrimental to the richness and population dynamics of all soil arthropod groups.

EDWARD, J. L. 1939. General observations of hawk migration in New Jersey. Urner Ornithol. Club Bull. 1. (D)

ENGLEHARDT, G. P. 1916. An unusually large pine snake from New Jersey. Copeia 26:7-8. (D)

Location: Hornerstown (2)

Keywords: Pituophis melanoleucus

FABLES, D. G. 1950. Fourteenth breeding bird census. Pine Barrens and cedar bog. Audubon Field Notes 4:301. (D)

FABLES, D. G. 1955. Annotated list of New Jersey birds. Urner Ornithol. Club, Newark, N. J. (R)

FABLES, D. G. 1962. Breeding birds of the New Jersey Pine Barrens. N. J. Nature News 17:60-64. (D)

Location: General

Keywords: Species List

FABLES, D. G. 1962. See BOTANY citation.

FISKLIN, T. J. and J. D. MONTGOMERY. 1971. See GENERAL REFERENCES citation.

FORMAN, R. T. T. 1979. See GENERAL REFERENCES citation.

FOWLER, H. W. 1904. Description of a new race of <u>Notropis</u> <u>chalybaeus</u> from New Jersey. Proc. Phila. Aca. Nat. Sci. 56:239-240. (D)

FOWLER, H. W. 1905a. The fishes of New Jersey. N. J. State Museum Ann. Rept. 1905 part 2:35-477, Trenton, N. J. (D)

FOWLER, H. W. 1905b. The sphagnum frog of New Jersey - <u>Rana</u> <u>virgatipes</u> Cope. Proc. Acad. Nat. Sci. Phila. 57:662-664.(R)

Location: Wading River, Speedwell (16); Batsto River, White Horse (24)

Keywords: Species Descriptions

FOWLER, H. W. 1906. The fishes of New Jersey. N. J. State Museum Ann. Rept. 1905:34-477. (D)

FOWLER, H. W. 1907a. The amphibians and reptiles of New Jersey. N. J. State Museum Ann. Rept. 1906:23-250, Trenton, N. J. (D)

FOWLER, H. W. 1907b. A supplementary account of the fishes of New Jersey. N. J. State Museum Ann. Rept. 1906:251-350,

.

Trenton, N. J. (D)

FOWLER, H. W. 1908. Further notes on New Jersey fishes. N. J. State Museum Ann. Rept. 1907:120-189, Trenton, N. J. (D)

FOWLER, H. W. 1909a. Notes on New Jersey fishes. N. J. State Museum Ann. Rept. 1908:351-392, Trenton, N. J. (D)

FOWLER, H. W. 1909b. Notes on New Jersey amphibians and reptiles. N. J. State Museum Ann. Rept. 1908:393-408, Trenton, N. J. (D)

FOWLER, H. W. 1912. The Crustacea of New Jersey. N. J. State Museum Ann. Rept. 1911:29-651, Trenton, N. J. (D)

FOWLER, H. W. 1920. A list of the fishes of New Jersey. Proc. Biol. Soc. Washington 33:139-170. (D)

FOWLER, H. W. 1952. A list of the fishes of New Jersey, with off-shore species. Proc. Acad. Nat. Sci. Phila. 104:89-151. (D)

FRANCOIS, D. D. 1959. The crayfishes of New Jersey. Ohio Jour. Sci. 59:108-127. (D)

GOLDSTEIN, R. F. 1973. See GEOLOGY AND SOILS citation.

GOLDSTEIN, R. F. and H. L. COUSMINER. 1973. See GEOLOGY AND SOILS citation.

GOSNER, K. L. and I. H. BLACK. 1957. The effects of acidity on the development and hatching of New Jersey frogs. Ecology 38:256-262. (D)

Location: Speedwell (16)

Keywords: <u>Rana</u> spp.; <u>Bufo</u> <u>woodhousei</u> <u>melanota</u>; <u>Hyla</u> <u>andersonii</u>; Water pH

Abstract: The anuran populations of the New Jersey pine barrens are restricted in variety of species in comparison with those of adjacent areas. <u>Rana virgapites and Hyla</u> <u>andersoni</u> are two characteristic species found in typical sphagnaceous barren habitats; <u>Rana pipiens sphenocephala</u>, <u>R. clamitans melanota and Bufo w. fowleri</u> are their normal

associates. Other New Jersey anurans breed in the barrens in intrusive, usually non-sphagnaceous, situations such as grassy pools and gravel pits. <u>Rana</u> palustris, <u>R</u>. <u>catesbeiana</u> and <u>Acris</u> <u>c</u>. <u>crepitans</u> are generally absent from the barrens. The water in typical sphagnaceous breeding habitats in the pine barrens is clear but strongly "tea" colored, weakly buffered, and with low dissolved mineral content. It is acid with an average pH between 4.0 and 4.3. The observed pH range was 3.6 - 5.2. The pH range of grassy pools and gravel pits in intrusive areas was 5.5 -6.6. Embryonic tolerances for acid water varied in the eleven species tested. A pH of 3.8 or lower in bog water or hydrochloric acid-tap water solutions results in some abnormal development in Rana virgatipes while a pH of 4.2 -4.6 has a similar effect on Acris. Deleterious effects on embryonic development are characterized by a failure of the perivitelline space to absorb normal quantities of water following the completion of embryonic Stage 12. This restriction apparently subjects the embryo to mechanical pressure resulting in morphological and behavioral abnormalities. Exposure to salt concentrations of 0.150 -0.350 grams per 100 cc results in similar abnormalities. It is possible that deleterious effects associated with exposure to the acid solutions employed may have been due to alterations in the properties of the egg coats, interferring with normal osmotic control and responses to hatching enzymes. The acidity of bog water in the New Jersey pine barrens may be a limiting factor in the distribution of Rana virgapites and Hyla andersoni embryos anurans. tolerate more strongly acid solutions than any of the other species tested. Rana palustris and Acris c. crepitans have the least tolerance to such conditions and these species are practically absent from unaltered pine barrens habitats. Seven of the eleven species tested require bog water or tap water acidified with hydrochloric acid at a pH of 4.1 or higher for normal development. <u>Hyla c. crucifer</u> is capable of spawning successfully in bog water at a pH of 4.2 - 4.5. Pseudoacris is able to spawn in bog water at pH 4.7, or perhaps even lower.

GOSNER, K. L. and I. H. BLACK. 1967. <u>Hyla andersoni</u>. Amer. Soc. Icthyol. Herpteol. Catalog Amer. Amphibians and Reptiles 54.1-54.2. (R)

GOSNER, K. L. and I. H. BLACK. 1968. <u>Rana virgatipes</u>. Amer. Soc. Icthyol. Herpetol. Catalog Amer. Amphibians and Reptiles 67.1-67.2 (R)

GRAHAM, J. H. 1978. Factors affecting the distribution of sunfishes (Centrarchidae) in southern New Jersey. M.S. Thesis, Rutgers Univ., New Brunswick, N.J. 119p. (D) Location: General

Keywords: <u>Enneacanthus</u>; <u>Lepomis</u>; Dietary Analysis; Food Habits; Functional Morphology

Abstract: At least three factors are at work limiting the distribution of species of Ennaecanthus and Lepomis in southern New Jersey. These are: (1) the chemical characteristics of the aquatic habitat, especially pH, calcium, dissolved carbon dioxide, and toxic heavy metals; (2) interspecific competition; and (3) the productivity and trophic structure of the respective habitat types. L. gibbosus and L. macrochirus are absent from most acid, dystrophic waters, while E. chaetodon and E. obseus are characteristic of these habitats. E. gloriosus is widely distributed in both dystrophic and eutrophic waters. Ennaecanthus species are morphologically and behaviorally suited for nutrient poor dystrophic habitats where almost all production is associated with iron floc covering both aquatic macrophytes and substrate. L. gibbosus and L. macrochirus are at a disadvantage in these habitats. Very young Lepomis are primarily open water planktivores, a feeding niche that is conspicuously absent in dystrophic waters. Water chemistry gives the illusion of having a direct effect on distribution, but is probably more important because of the way it effects habitat structure.

GREACEN, K. F. 1941. See GEOLOGY AND SOILS citation.

GREEN, H. A. 1881. Some reptiles of southern New Jersey. Sci. Advocate 2:28-29. (R)

GREENLAW, J. S. 1978. The relation of breeding and clutch size to food supply in the rufous-sided towhees. Condor 80:24-33. (D)

Location: General

Keywords: <u>Pipilo</u> erythrophthalamus

GULA, T. M. 1977. Foraging patterns of the Carolina chickadee (<u>Parus</u> <u>carolinensis</u>) compared in oak and pine forests of the New Jersey Pine Barrens. M.S. Thesis, Rutgers Univ., New Brunswick, N. J. pp. (D)

HALL, R. B. 1976. A study of controlled burning and its effects on south Jersey game habitat. Job V-B, Pittman-Robertson Rep. Proj. No. W-52-R-4. N. J. D. E. P., Trenton, N. J. (D) HASTINGS, R. W. 1978. Vertebrates of the Pine Barrens. Frontiers 42:33-36. (R)

Location: General

Keywords: Species List; Habitats

HASTINGS, R. W. 1979. Fish of the Pine Barrens. Chapter 28 <u>In</u> Forman, R. T. T. (ed.). Pine Barrens: ecosystem and landscape. Academic Press, New York. pp.489-504. (R)

Location: General

Keywords: Characteristic Species; Peripheral Species; Anadromous Species; Introduced Species; Zoogeography

Abstract: The Pine Barrens fish fauna is depauperate. with four major groups containing approximately 36 species, and only 16 species indigenous to the typical acid waters. These 16 species are either (a) characteristic of sluggish Iowland Coastal Plain streams or (b) widely distributed in many habitats in eastern North America. These fish are noted for their tolerance to high acidities; however. slow-moving water, food availability, and reduced competition also may be important factors. About ten other species common in southern New Jersey occur in less acid, peripheral Pine Barrens locations. Six introduced species are established in peripheral Pine Barrens locations. Four anadromous marine fish spawn in Pine Barrens streams. The Pine Barrens fish fauna is primarily a northward extension of the warm temperate Coastal Plain fish fauna of southeastern North America.

HAZEN, J. F. and O. M. WOOD. 1935. See BOTANY citation.

HEINTZELMAN, D. S. (ed.). 1971. Rare or endangered fish and wildlife of New Jersey. N. J. State Museum Sci. Note 4, Trenton, N. J. (D)

Location: General

Keywords: Amphibians; Reptiles; Birds; Mammals

HENRY, T. J. 1978. Description of a new <u>Polymerus</u> with notes on two other little known mirids from the New Jersey Pine Barrens. Proc. Entomol. Soc. Wash. 80:543-547. (D)

HOFF, H. K. 1974. Migration, food habits and age composition of striped bass. pp.132-139 <u>In</u> Ichthyological Associates, Inc.

Ecological studies in the bays and other waterways near Little Egg Inlet and in the ocean in the vicinity of the proposed site for the Atlantic Generating Station, New Jersey. Progress Rept. 1973. 709pp. (D)

HOFF, H. K. 1976. The life history of striped bass, <u>Morone</u> <u>saxatilis</u> (Walbaum) in the Great Bay - Mullica River estuary and the vicinity of Little Egg Inlet. pp.43-53 <u>In</u> Ichthological Associates, Inc. Ecological studies in the bays and other waterways near Little Egg Inlet and in the ocean in the vicinity of the proposed site for the Atlantic Generating Station, New Jersey. Progress Rept. 1975. 572pp. (D)

HOPE, J. G. 1943. An investigation of the litter fauna of two types of pine forest. Bull. Wagner Free Inst. Sci. 18:1-7. (D)

HUNT, C. J. 1905. A-birding among the New Jersey pines. Wilson Bull. 17:105-107. (N)

HUNT, C. J. 1908. The Kentucky Warbler in southern New Jersey. Auk 25:87. (D)

Location: Pensauken Creek (5)

Keywords: Species Distribution

HUTCHINSON, M. T. 1961. Plant parasitic nematodes of New Jersey. N. J. Agr. Expt. Sta. Bull 796:1-33, New Brunswick, N. J. (D)

JACOBSEN, F. L. 1965. A review of the fish and wildlife resources in Ocean County. N.J. Nat. News 20:156-163. (R)

Location: Ocean County

Keywords: Species List

JENNINGS, P. H. 1936. A microfauna from the Monmouth and basal Rancocas groups of New Jersey. Bull. Amer. Paleo. 23:3-76. (D)

KAUFFELD, C. F. 1935. The scarlet snake, <u>Cemophora coccinea</u>, in southern New Jersey. Copeia 1935:191. (D)

Location: Whitesbog (8)

1

Zoology

Keywords: Species Distribution

KAUFFELD, C. F. 1966. The history of the corn snake, <u>Elaphe</u> <u>guttata</u> <u>guttata</u> in southern New Jersey. Herpetologica 3:6-9. (D)

KAUFFELD, C. F. 1967. The history of the scarlet snake, <u>Cemophora</u> <u>coccinea</u> in southern New Jersey. Herpetologica 3:7-9. (D)

KAUFFELD, C. F. and H. TRAPIDA. 1944. Additional records of the scarlet snake in New Jersey. Copeia 1944:62-63. (D)

Location: Whitesbog (8); Greenbank (33); Vineland (35); Pleasant Mills (24); Mt. Misery (8)

Keywords: Cemophora coccinea; Distribution; Description

KLOTS, A. B. 1930. Notes on Amphibia and Lacertilia collected at Weymouth, New Jersey. Copiea 173:107-111. (D)

Location: Weymouth (31)

Keywords: Species Descriptions

LECK, C. F. 1975. The birds of New Jersey. Rutgers Univ. Press, New Brunswick, N. J. 190pp. (D)

LECK, C. F. 1979. Birds of the Pine Barrens. Chapter 26 <u>In</u> R. T. T. Forman (ed.). Pine Barrens: ecosystem and landscape. Academic Press, New York. pp.457-466. (R)

Location: General

Keywords: Breeding Birds; Fire Effects

Abstract: Throughout the year the avifauna of the New Jersey Pine Barrens is remarkably simple. Common breeding birds are present with some diet and habitat preferences, the rufous-sided towhee being overwhelmingly the most abundant nesting species in the uplands. In wetter areas, the catbird and other scrub species increase in importance. In winter, flocking species, such as junco, mourning dove, Carolina chickadee, starling and house sparrow, are most common. Severe winters usually mean fewer waterfowl but more horned larks and "northern finches". Fires appear to favor the eastern bluebird and common nighthawk, but over recent decades these two species have declined markedly. Zoology

Rare species of both southern and northern affinities breed in the Pine Barrens, and two species, the bald eagle and eastern bluebird, are endangered in the state. The native turkey, which became extinct in the region, has been reintroduced with uncertain success. Large cedar and hardwood swamps, which may be centers of rarer species, warrant study and protection.

LEDIG, F. T. and S. LITTLE. 1979. See BOTANY citation.

LENG, C. W. 1902. Notes on the Cicindelidae of the Pine Barrens of New Jersey. Jour. N. Y. Entomol. Soc. 10:236-240. (D)

LEONARD, M. D. 1956. A preliminary list of the aphids of New Jersey. Jour. N. Y. Entomol. Soc. 64:99-124. (D)

LEONARD, M. D. 1972. Aphids of New Jersey, a few more records. Jour. N. Y. Entomol. Soc. 80:182-194. (D)

LEONARD, M. D. 1974. Aphids in the Pine Barrens of New Jersey. Cooperative Econ. Insect Rept. 24:530-534, U. S. Dept. Agr., Washington, D. C. (D)

LITTLE, S., G. R. MOOREHEAD and H. A. SOMES. 1958. See BOTANY citation.

LITTLE, S. and H. A. SOMES. 1951. See BOTANY citation.

LOCKWOOD, S. 1875a. The pine snake of New Jersey. Amer. Nat. 9:1-14. (N)

Location: General

Keywords: Pituophis melanoleucus

LOCKWOOD, S. 1875b. Some habits of the pine snake. Amer. Nat. 9:424-425. (N)

Location: General

Keywords: Pituophis melanoleucus

LOCKWOOD, S. 1880. The pine snake. Amer. Nat. 14:528. (N) Location: General Zoology

Page 204

Keywords: Pituophis melanoleucus

LUND, R. C. 1972. Deer biology and habitat relationships. N. J. Outdoors October: 1-8. (R)

MARUCCI, P. E. 1947. A leaf hopper survey in blueberry fields. Proc. Ann. Blueberry Open House 16:3-5. (D)

MARUCCI, P. E. 1966. Blueberry insects and their control. <u>In</u> P. Eck and N. Childers (eds.). Blueberry culture. Rutgers Univ. Press, New Brunswick, N. J. pp.199-235. (R)

McCLAIN, J. F. 1972. Fish studies. <u>In</u> N. J. Dept. Environ. Protection Div. Fish, Game Shellfish Misc. Rept. 8M:1-54, Trenton, N. J. (D)

McCOOK, H. C. 1880. Note on a new northern cutting ant, <u>Atta</u> <u>septentrionalis</u>. Proc. Acad. Nat. Sci. Phila. 32:359-363. (N)

Location: Toms River (11)

Keywords: Habits; Distributions

McCORMICK, J. 1970. See GENERAL REFERENCES citation.

McCORMICK, J. and J. W. ANDRESEN. 1960. See BOTANY citation.

McQUILKEN, W. E. and S. LITTLE. 1952. See BOTANY citation.

MELLO, J. F., J. P. MINARD and J. P. OWENS. 1964. Foraminifera from the Exogyra ponderosa zone of the Marshalltown Formation at Auburn, N.J. U.S. Geol. Surv. Prof. Paper 501-B:61-63, Washington, D.C. (D)

MILLER, H. W. 1955. A check-list of the Cretaceous and Tertiary vertebrates of New Jersey. Jour. Paleo. 29:903-914. (D)

MOORE, J. P. 1893. The eggs of <u>Pituophis</u> <u>melanoleucus</u>. Amer. Nat. 27:878-885. (D)

Location: Formosa Bog (48) Keywords: Description MOORE, J. P. 1894. Note on the occurrence of <u>Hyla andersoni</u> in New Jersey. Amer. Nat. 28:1045-1046. (N)

Location: Pleasant Mills (24)

MOORE, J. P. 1896. <u>Lygosoma</u> (<u>Liolepsima</u>) <u>laterale</u> in New Jersey. Amer. Nat. 30:752-753. (N)

Location: Batsto (24)

NELSON, J. 1890. Descriptive catalogue of the vertebrates of New Jersey. Final Rept. State Zool. Vol. 2 Part 2, Trenton, N. J. (D)

NEW JERSEY DEPARTMENT CONSERVATION ECONOMIC DEVELOPMENT. 1951. Lakes and ponds. Fish Surv. Rept. 1, N. J. Div. Fish, Game, Trenton, N. J. (D)

NEW JERSEY DEPARTMENT ENVIRONMENTAL PROTECTION. 1972. Studies of the Great Egg Harbor River and Bay. Div. Fish, Game, Shellfish Misc. Rept. 8M, Trenton, N. J. (D)

NEW JERSEY DEPARTMENT ENVIRONMENTAL PROTECTION. 1976. List of waters stocked. N. J. Div. Fish, Game, Shellfishes, Trenton, N. J. (D)

NEW JERSEY DEPARTMENT ENVIRONMENTAL PROECTION. 1980. Endangered and threatened species of New Jersey. Endangered Nongame Species Project, Div. Fish Game Wildlife, Trenton, N. J. 44pp. (D)

Location: General

Keywords: Fish; Amphibians; Reptiles; Birds; Mammals; Marine

Abstract: List of endangered and threatened species, including sections on distinguishing characteristics, distribution and habitat, status, management techniques and protective measures, and recommendations for each of the 52 species classified.

NEW JERSEY REGISTER. 1975. Endangered, threatened, peripheral and undetermined wildlife species in New Jersey. N. J. State Museum, Trenton, N. J. 7(10 April 1975):1-146. (D)

NINE, D. W. 1954. A microfauna from the Upper Cretaceous

Navesink Formation in New Jersey. Ph.D. Thesis, Rutgers Univ., New Brunswick, N.J. 259pp. (D)

Location: New Egypt (2)

Keywords: Lithology; Systematic Paleontology; Ostracodes

Abstract: Microfossils were first recorded from the New Jersey Coastal Plain over a century ago and have been reported subsequently from time to time. The present work is a detailed study of the Foraminifera and Ostracoda from the Upper Cretaceous Navesink formation in New Jersey. Fossiliferous samples were collected from the formation at four localities. They have yielded an unusually large fauna consisting of 128 species of Foraminifera and 36 species of Ostracodes. The Foraminifera are distributed throughout 52 genera and 14 families; the Ostracodes throughout 18 genera and 3 families. A correlation of the Navesink formation with upper Navarro beds in the Gulf Coast region was made possible by the large number of species common to both sediments. Current investigation has revealed the presence of a much larger microfauna than had previously been reported from the Navesink marl. Many of the species also occur in Upper Cretaceous sediments from the Gulf Coastal Plain. It is concluded that the Navesink is a typical neritic deposit probably formed in depths of water between 100-600 feet.

NOBLE, G. K. and R. C. NOBLE. 1923. The Anderson treefrog (<u>Hyla andersoni</u> Baird.), observations on its habits and life history. Zoologica 2:413-455. (D)

OLSSON, R. K. 1960. Foraminifera of latest Cretaceous and earliest Tertiary age in the New Jersey Coastal Plain. Jour. Paleont. 34:1-58. (D)

Location: New Egypt (2); Birmingham (7); Sewell (21); Browns Mills (8)

Keywords: Systematic Descriptions; Distributions; Stratigraphy

OLSSON, R. K. 1964. Late Cretaceous planktonic foraminifera from New Jersey and Delaware. Micropaleontology 10:157-188. (D)

Location: General

Keywords: <u>Globotruncana</u> spp.; <u>Hedbergella</u> spp.; Biostratigraphic Zonation

Abstract: Upper Campanian and Maestrichtian Atlantic

Coastal Plain sediments of New Jersey contain abundant delicately preserved planktonic foraminifera. and well-preserved late Campanian planktonic foraminifera have been recognized from Delaware Coastal Plain sediments. Twenty-eight species of planktonic foraminifera have been identified from the New Jersey and Delaware samples. One new species of Hedbergella is described and illustrated. Apparently, Maestrichtian the Boreal planktonic foraminiferal faunas differed somewhat from those of the Tethys.

OLSSON, R. K. 1967. Early Tertiary planktonic forminiferal zonation of New Jersey. Proc. Internat. Planktonic Conf., Geneva. (D)

OLSSON, R. K. 1970. Paleocene planktonic foraminiferal biostratigraphy and paleozoogeography of New Jersey. Jour. Paleo. 44:589-597. (D)

Location: General

Keywords: <u>Globorotalia; Pseudohastigerina</u>; Paleocene Strata

Abstract: The Paleocene strata of New Jersey seem to contain all of the planktonic foraminiferal assemblages used in intercontinential biostratigraphy. Seven such assemblages can be recognized and assigned to the standard biostratigraphic zones of southern Europe and the Carribean. The Paleocene biostratigraphic zones from lowest to highest include: Globigerina edita Zone, Globorotalia trinidadensis Zone, Globorotalia uncinata Zone, Globorotalia angulata Zone, <u>Globorotalia</u> pusilla Zone, <u>Globorotalia</u> pseudomenardii The G. Zone, and <u>Globorotalia</u> velascoensis Zone. velascoensis Zone seems to be only partially developed because of a possible disconformable relationship between the Vincentown Formation and the Manasquan Formation. The lowest Eocene zone, the Globorotalia subbotinae Zone, begins in the basal beds of the Manasquan which also contain the Pseudohastigerina datum. Comparison of the New Jersey Paleocene faunas with the faunas of other sections in the north Atlantic province indicates: 1) widespread uniformity of faunal assemblages in the early Paleocene, 2) distinctive latitudinal faunal differentiation in the mid-Paleocene, 3) evidence of a cool climatic shift in the late Paleocene. The mid and late Paleocene faunas of New Jersey indicate a distinct temperate paleogeographic faunal province.

PANCOAST, J. M. 1937. Muskrat industry in southern New Jersey. Trans. N. Amer. Wildlife Conf. 2:527-530. (N) PARRIS, D. C. 1974. Additional records of Pleisiesaurs from K N.J. Jour. Paleo. 48:32-38. (D)

PATRICK, R., B. MATSON and L. ANDERSON. 1979. See HYDROLOGY citation.

PEEL, B. A. 1980. See GENERAL REFERENCES citation.

PETERS, J. E. 1889. Another specimen of <u>Hyla andersoni</u>. Amer. Nat. 23:58-59. (N)

Location: Mays Landing (38)

PETTERS, S. W. 1975. See GEOLOGY AND SOILS citation.

PINELANDS COMMISSION. 1980. See GENERAL REFERENCES citation.

PINELANDS ENVIRONMENTAL CENTER. 1974. See BOTANY citation.

POOLE, E. L. 1949. The extinct heath hen. Frontiers 13:68-70. (N)

PYLE, A. B. 1957. Preliminary report of studies on the ability of trout to withstand various acidities in New Jersey streams. N. J. Dept. Environ. Protection Misc. Rept. 20, Div. Fish Game Shellfish, Trenton, N. J. (D)

PYLE, A. B. 1971. Annual report. Freshwater Res. Devel., Bureau Fish, Div. Gish Game Shellfish, N. J. Dept. Environ. Protection, Trenton, N. J. (D)

QUINN, J. P. 1967a. The strange and beautiful fishes of the Pine Barrens. Tropical Fish Hobbyist 16:26-27,29,37,41,45. (N)

QUINN, J. P. 1967b. The chaetodon. The Aquarium December Issue. (N)

REED, C. F. 1957. <u>Rana virgatipes</u> in southern Maryland, with notes upon its home range from New Jersey to Georgia. Herpteologica 13:137-138. (D)

REHN, J. A. 1946. The post-oak locust at Mt. Misery, N. J., in 1944. Entomol. News 57:147-148. (N) RHOADS, S. N. 1893. A new <u>Synaptomys</u> from New Jersey. Amer. Nat. 25:53-54. (D)

Location: Mays Landing (38)

Keywords: <u>Synaptomys stonei</u> Type Specimen Description

RHOADS, S. N. 1903. The mammals of Pennsylvania and New Jersey. Privately published, Philadelphia, Pa. 266pp. (D)

RICHARDS, H. G. and A. HARBISON. 1942. Miocene invertebrate fauna of New Jersey. Phila. Acad. Nat. Sci. Proc. 94:167-250. (D)

Location: General

Keywords: Kirkwood Formation; Cohansey Formation; Stratigraphy; Fossils; Species List

ROBACK, S. S. 1957. The immature Tendipedids of the Philadelphia area. Acad. Nat. Sci. Phila. Monogr. 9:1-152. (D)

Location: General

Ĺ

Keywords: Water Chemistry; Species Keys; Species Descriptions

SHOEMAKER, L. M. 1963. Mammals of New Jersey. N. J. State Museum Bull. 8, Trenton, N. J. (R)

SHRINER, C. A. 1897. The birds of New Jersey. N. J. Fish Game Commission, Trenton, N. J. (R)

SIM, R. J. 1930. Scarabidae, Coleoptera; Observations on species unrecorded or little-known in New Jersey. Jour. N. Y. Entomol. Soc. 38:139-147. (D)

SMITH, J. B. 1910. The insects of New Jersey. N. J. State Museum Ann. Rept. 1909:15-888, Trenton, N. J. (D)

SMITH, R. F. 1950. Fisheries. Report 1, Dept. Conserv. Econ. Develop., Trenton, N.J. (D)

SMITH, R. F. 1951. Fisheries. Report 2, Dept. Conserv. Econ.

Page 210

Develop., Trenton, N.J. (D)

SMITH, R. F. 1952. Neutralization experiments in certain acid ponds in New Jersey. Proc. Ann. Conf. Nat. Lime Assoc. 50:89-95. (D)

Location: General

Keywords: Fish Reproduction; Water pH

SMITH, R. F. 1953. Some observations on the distribution of fishes in New Jersey. <u>In</u> N. J. Dept. Conserv. Econ. Devel. Div. Fish Game Fish Surv. Rept. 2:165-174, Trenton, N. J. (D)

SMITH, R. F. 1957. Lakes and ponds. N. J. Dept. Conserv. Econ. Devel. Div. Fish Game Fish Surv. Rept. 3, Trenton, N. J. (N)

SMITH, R. F. 1960. An ecological survey of an acid pond in the New Jersey Coastal Plain. Ph.D. Thesis, Rutgers Univ., New Brunswick, N. J. 190pp. (D)

Location: Turkey Lake

Keywords: Water Chemistry; Iron Floc; Biotic Communities; Productivity

Spinks, R. 1976. Beaver-otter investigations. Pittman-Robertson Rept. Proj. W-53-R-4, NIDER, Trenton, NJ.

STANDAERT, W. F. 1967. Growth, maturation and population ecology of the carpenter frog (<u>Rana virgatipes</u> Cope.). Ph.D. Thesis, Rutgers Univ., New Brunswick, N. J. 202pp. (D)

Location: Colliers Mills (3)

Keywords: Sex Ratio; Age; Seasonal Activities; Drought; Vegetational Zones

Abstract: A population of Rana virgatipes was observed for three years at a pond and slough area in the pine barrens of New Jersey. More than 900 frogs were marked by toe-clipping and yielded many recaptures - 101 were taken 6 or more times. Ecological information on their metamorphosis, growth, maturation, seasonal activities, sex ratio, age-class structure, and population dynamics is reported, and several new statistical techniques are proposed for the handling of such data. The peak of the metamorphic season was in early September, and the mean metamorphic size was 32 cm. Tadpoles from the spawn of the normal breeding season apparently do not overwinter. Previous authors have

ŧ.

presumed spring metamorphosis, at 23-28 mm, after an overwintering larval period. Sexual dimorphism was investigated biometrically, and a procedure is described for bias-free assessment of the sex and maturity of amphibians by superfacial characteristics. Maturation (development of ear dimorphism) was found to be normally distributed with respect to body size. A tolerance interval and probit analysis were used to determine the mean maturation size (43 mm) and to obtain a size-maturation curve_for_evaluating the reproductive status of various size classes. While some early transformed frogs developed sexual dimorphism and breeding behavior as early as August of their year of metamorphosis (0 season), typical animals did not reach reproductive size until June of their I year. Population size-frequency histograms were analyzed into age-classes, seasonal changes in population composition were and interpreted. The O and I year-class peaks were distinct, and the age of many study animals could be estimated. Natality and mortality were low. The sex ratio showed seasonal, diurnal, and zonal fluctuations. Females were less nocturnal, more shore-oriented, less active in the spring, but were significantly more numerous than males by midsummer. There was some evidence for differential mortality and dispersal. Growth-sampling methods were reviewed, and statistical improvements are suggested. The form of the anuran growth curve and characteristics of amphibian growth are discussed. Evidence indicated that von Bertalanffy's growth model and decaying exponential function apply very well to postmetamorphic length increase. Useful growth quantifications are summarized. A computer method was used to fit the asymptotic regression to recapture measurements of marked, known-age frogs. Males had a lower arithmetic, but slightly higher asymptotic, growth rate than females and reached a 4.4 mm lower asymptotic size. Seventy-eight percent of their growth was completed by one year of age. Seasonal as well as annual, season-free curves are presented. An instantaneous growth rate was derived for following short-term fluctuations in an animal's growth performance. The formulation estimates asymptotic growth and has the advantage of being unaffected by the age or size of the animal or variability of the recapture interval. Its statistical properties are examined, and a computer program is given for obtaining rate estimates from routine recapture data. Growth rates were then used as a physio-ecological index of the frogs' response to environmental variables, such as temperature, drought and habitat differences. The analysis revealed a seasonal cycle, with a midsummer maximum, and moderate year-to-year differences in growing conditions. Drought-induced habitat changes were accompanied by a sharp drop in growth rates. Only slight, nonsignificant differences were found among vegetational zones and adjacent ponds, however. The toe-clipping procedure was similarly evaluated and found to have only a slight, temporary effect of the animals.

STEPHENSON, L. B. 1954. Additions to the fauna of the Raritan Formation. U.S. Geol. Surv. Prof. Paper 264-B:b25-b43, Washington, D.C. (D)

STEWART, R. W. 1971. Studies on the standing crops of fish in New Jersey lakes and ponds. N. J. Dept. Environ. Protection Div. Fish Game Shellfish Misc. Rept. 34, Trenton, N. J. (D)

STEWART, R. W. 1972. Neutralization experiments. N. J. Dept. Environ. Protection Div. Fish Game Shellfish Misc. Rept. 35, Trenton, N. J. (D)

STILES, E. W. 1979. Animal communities of the New Jersey Pine Barrens. Chapter 31 <u>In</u> Forman, R.T.T. (ed.). Pine Barrens: ecosystem and landscape. Academic Press, New York. pp.541-553. (R)

Location: General

Keywords: Water; Fire; Plant-Herbivore Interactions; Seasonality; Resource Distribution; Resource Predictability

Abstract: A rich literature on animal species in the Pine Barrens contrasts with the few, but useful, studies of communities. animal Water, fire, seasonality. plant-herbivore interaction, resource distribution, and resource predictability are suggested as the major controls on the nature of the animal communities. Fire brings about increases, decreases, or constancy in bird species, depending on foraging habits, while the absence of fire results in variations among foliage insect communities as tree species change. Temporal differences are illustrated by the late spring peak in caterpillars in oak forest not evident in pine forest. Spatial differences are seen as avian communities change vertically in the forest, and small mamma 1 communities change horizontally with habitat differences. The relatively simple and homogeneous vegetation structure in the Pine Barrens is particularly useful for the study of animal communities.

STONE, W. 1890. Pennsylvania and New Jersey spiders of the family Lycosidae. Proc. Phila. Acad. Nat. Sci. 42:420-434. (D)

STONE, W. 1894. Summer birds of the Pine Barrens of New Jersey. Auk 11:133-140. (D)

(

STONE, W. 1907. See BOTANY citation.

STONE, W. S. 1908. The mammals of New Jersey. N. J. State Museum Ann. Rept. 190, Trenton, N. J. (D)

STONE, W. 1909. The birds of New Jersey. N. J. State Museum Ann. Rept. 1908:11-347. (D)

STONE, W. 1937. Bird studies at Old Cape May, an ornithology of coastal New Jersey. Reprinted 1965 by Dover Publishers, New York. (D)

STORER, R. W. 1940. The hoary bat in New Jersey. Jour. Mammology 21:354-355. (N)

Location: Cape May (50); Tuckerton (35)

Keywords: Species Location

SWINEBROAD, J. 1963. Edge effects and bird populations in southern New Jersey. N.J. Nat. News 18:66-72. (N)
Sweet, J.C. AND C.W. WRIGHT. 1954. A population Evaluation of White Tailed deer. Project W-25-R. NJDep, Trenton, NJ.
SWINEBROAD, J. and O. SUSSMAN. 1964. Breeding bird populations in New Jersey. N. J. Nature News 19:102-110. (D)

SWINEBROAD, J. and O. SUSSMAN. 1965. Breeding bird populations in New Jersey. N.J. Nat. News 20:102-111. (D)

TEMPEL, A. S. 1976. See BOTANY citation.

THOMAS, L. S. 1967. See BOTANY citation.

TOMLINSON, W. E. 1948. Seven important blueberry insects. Proc. Ann. Blueberry Open House 17:10-13. (D)

TOMLINSON, W. E. 1961. Berry fruitworm (<u>Acrobusis</u> <u>vaccinnii</u>) and its control. Cranberries 25:12-13. (R)

TOMLINSON, W. E. 1968. A new cranberry cutworm and other insects of 1967. Cranberries 32:15-16. (D)

TRAPIDA, H. 1937. The snakes of New Jersey: a guide. Newark Museum Publ., pp.1-60, Newark, N. J. (D)

TREAT, M. 1891. Insect enemies of the Pitch Pine. Garden Forest 4:62-63. (N)

ULRICH, B. C. 1976. See GEOLOGY AND SOILS citation.

URNER, C. A. 1926. Effects of fires on Pine Barrens bird life. Auk 43:558-559. (D)

Location: Ocean County

Keywords: Breeding Birds

U. S. DEPARTMENT OF INTERIOR. 1978. See GENERAL REFERENCES citation.

WALLACE, H. K. 1942. A revision for the burrowing spiders of the genus <u>Geolycosa</u> (Araneae, Lycosidae). Amer. Midl. Nat. 27:1-62. (D)

WEISS, H. B. and E. WEST. 1924. See BOTANY citation.

WEYGANDT, C. 1907. Some birds of Brown's Mill, New Jersey. Cassinia 11:7-16. (D)

WHITE, J. E. 1961. The effect of controlled burning on small mammal populations of the Pine Barrens. Ph.D. Thesis, Rutgers Univ., New Brunswick, N. J. 90pp. (D)

Location: Lebanon State Forest (8)

Keywords: Oak-Pine Forest; Cedar Swamp Forest; <u>Peromyscus</u> <u>leucopus;</u> <u>Blarina</u> <u>brevicauda</u>; <u>Pitymys</u> <u>pinetorum</u>; <u>Glaucomys</u> <u>volans</u>; <u>Clethrionomys</u> <u>gapperi</u>; <u>Sorex</u> <u>cinereus</u>; Wildfire

Abstract: Control burning as a silvicultural tool in the New Jersey Pine Barrens presented the question of its effect on the small mammal populations. Controlled burned and unburned plots in an upland oak-pine community in Lebanon State Forest were studied intensively during the summers of 1957, 1958 and 1959 to determine the effects control burning would have on the population of small mammals. Some examination was made of the upland study area during 1960.

Subsidiary studies on control burning were conducted in low pine and cedar swamp communities of Lebanon State Forest. A wildfire area near Whiting, New Jersey served as another subsidiary study plot. The white-footed mouse. Peromyscus leucopus, was numerically the dominant small mammal captured on the upland study areas. The majority of animals captured in the low pine-cedar swamp region were red-backed voles. Clethrionomys gapperi. Three methods of obtaining an index of the small mammal population were examined to see if they gave similar results when estimating the same population. The adjusted count, the Hayne modification of the Lincoln index, and capture success or the percentage of traps that captured animals on any one night proved to give estimates of population level that had a high degree of the correlation. Thus it mattered little which method was used for comparison purposes. The range of activity of small mammals was determined by the method of Harrison (1958). This method employs the concept of a zone of more intensive activity around the center of activity. The ranges of activity were large at low population levels and small at high population levels. A correlation coefficient examining the intensity of this relationship showed the correlation to be highly significant. The ranges of male activity were larger than the ranges of female activity. During the summer season, there were no increases or decreases in population that could be associated with control burning. However, examination of nest boxes indicated that the breeding season of P. leucopus in New Jersey started in April and in some cases this species breeds throughout the winter. There was no association of reproductive condition with control burned or unburned plots during the summer season. The overall sex ratio of P. leucopus captured in this study was significantly skewed toward lower numbers of females. This skewness was not associated with any control burning treatment or with any particular year of study. Examination of the stomach contents shows the animals were feeding on insects, fungi, green vegetation, seeds, berries and an unidentifiable mast. The total weight of shrub vegetation showed extreme variation from plots of various control burning treatments. The weight of succulent shrub vegetation, however, was similar for all plots except one. Analysis of the nitrogen content of the succulent shrub vegetation denotes no differences in the nitrogen content of the vegetation from burned and unburned plots existed. There was a difference in nitrogen content of the soils from burned and unburned plots. The unburned plots had higher concentrations of nitrogen than the unburned plots. The adjusted count population density, capture success, population estimates, and Hayne population estimates all show that burned plots at times had higher, lower, and the same population levels as unburned plots. Thus, there is no consistent association of population levels and control burning treatment. If control burning does effect the population of small mammals, it must have its effect in very

subtile ways.

WHITFIELD, R. P. 1894. Mollusca and Crustacea of the Miocene formations of New Jersey. U. S. Geol. Surv. Monogr. 24. (D)

WILDE, M. L. 1905. Breeding habits of the parula warbler (<u>Composothylpis</u> <u>americana</u> <u>usneae</u>) in New Jersey. Wilson Bull. 17:4-8. (D)

WOLGAST, L. J. 1979. Mammals of the New Jersey Pine Barrens. Chapter 25 <u>In</u> Forman, R.T.T. (ed.). Pine Barrens: ecosystem and landscape. Academic Press, New York. pp.443-454. (R)

Location: General

Keywords: Marsupialia; Insectivora; Chiroptera; Lagomorpha; Rodentia; Carnivora; Artiodactyla

Abstract: Thirty-four species of mammals reside in the New Jersey Pine Barrens, and four additional species of bats are found during migration. The fauna includes the large mammal, the white-tailed deer, 11 intermediate-sized mammals ranging in size from the river otter to the muskrat, and 22 small mammals, the smallest of which is the masked shrew, measuring about 5 cm (2 in) in length. Two species are introduced and associated with human habitation, and all species range widely beyond the Pine Barrens. Several species are restricted to very specific Pine Barrens habitats, but none presently is considered to be threatened or endangered. In general, diets are relatively broad. A number of species are valuable game and/or furbearers. Deer browsing is the most important of several effects of mammals on Pine Barrens vegetation.

WRIGHT, C. W. 1949. A survey of white-tailed deer (<u>Odocoileus</u> <u>virginianus</u> subsp.) damage, damage control methods, and population characteristics in New Jersey. Federal Aid to Wildlife Project 21R, N. J. Div. Fish Game, Trenton, N. J. 208pp mimeographed. (D)

ZICH, H. E. 1977. The collection of existing information and field investigation of anadromous clupeid spawning in New Jersey. Misc. Rept. 41, Div. Fish, Game, Shellfisheries, N. J. Dept. Environ. Protect., Trenton, N.J. (D)

.

INDICES

	Page
Author Index	219
Keyword Index	233
U.S.G.S. Topographic Map Index	309
Location Name - Map Number Cross Index	313

(

.

.

Ć

AUTHOR INDEX

Abbott, C. C. General References Abbott, C. C. Zoology Academy of Natural Sciences of Philadelphia. Hydrology Akers, J. F. Zoology Allen, J. P. Botany (see Little, S.) Amster, J. L. Hydrology (see Crerar, D. A.) Anderson, H. R. Hydrology Anderson, H. R. Hydrology (see Gill, H. E.) Anderson, L. Hydrology (see Patrick, R.) Anderson, P. W. Hydrology Andresen, J. W. Botany Andresen, J. W. Botany (see Good, R. E.) Andresen, J. W. Botany (see Little, S.) Andresen, J. W. Botany (see McCormick, J.) Anonymous. Botany Apgar, A. C. Zoology Appel, C. A. Hydrology (see Anderson, H. R.) Applegate, J. E. Zoology Archard, H. O. Botany Arsenault, J. Botany (see Ferren, W. R.) Aurisano, R. W. Botany Austin, C. R. Hydrology Axley, J. H. Botany (see Lull, H. W.) Back, W. Hydrology Bagg, R. M. Zoology Bailey, J. S. Botany Bailey, J. W. Zoology Bailey, R. M. Zoology (see Conant, R.) Baird, D. Zoology Baker, W. M. Botany Baldwin, M. Geology and Soils Ballard, J. Botany Ballard, J. T. Botany (see Buell, M. F.) Ballard, J. T. Hydrology Bamford, G. T. Botany Bamford, G. T. Botany (see Tepper, H. B.) Banks, W. G. Botany Barbour, T. Zoology Barksdale, H. C. Hydrology Barringer, T. H. Botany (see Johnson, A. H.) Bascom, F. Geology and Soils (see Campbell, M. R.) Bassett, F. L. Botany Bates, M. E. Botany Bear, F. E. Geology and Soils Beckwith, C. S. Botany Beckwith, C. S. Botany (see Pitt, D. T.) Beckwith, C. S. Zoology Belling, A. J. Botany Benedict, R. C. Botany Bernard, F. A. Botany (see Bernard, J. M.) Bernard, J. M. Botany

Page 220

```
Berry, E. W. Botany
Black, I. H. Zoology
Black, I. H. Zoology (see Gosner, K. L.)
Blackman, P. D. Geology and Soils (see Owens, J. P.)
Blair, A. W. Geology and Soils
Blatt, R. Botany
Boerner, R. Botany
Boerner, R. Botany (see Forman, R. T. T.)
Bolton, F. E. General References
Bones, J. T. Botany
Borcsik, M. P. Hydrology (see Crerar, D. A.)
Borcsik, M. P. Hydrology (see Means, J. L.)
Borcsik, M. P. Hydrology (see Yuretich, R. F.)
Boucher, B. P. General References
Bowman, J. F. Geology and Soils
Boyd, H. P. Zoology
Boyd, W. M. Zoology
Brander, R. General References
Brander, R. L. Zoology
Braxton, J. W. Botany (see Ferren, W. R.)
Briesky, W. General References
Britton, N. L. Botany
Brooks, H. C. General References (See Boucher, B. P.)
Brotak, E. A. Meteorology
Brown, A. Botany
Brown, H. P. Botany
Brown, K. W. Geology and Soils
Brown, O. H. Botany
Brown, P. M. Geology and Soils
Brown, S. Botany
Brown, S. Botany (see Keller, I. A.)
Brunstein, M. S. Hydrology (see Barksdale, H. C.)
Bryan, T. M. Zoology
Buchholz, K. Botany
Buckley, P. A. General References
Buell, H. F. Botany (see Moul. E. T.)
Buell, M. F. Botany
Buell, M. F. Botany (see Archard, H. O.)
Buell, M. F. Botany (see Ballard, J.)
Buell, M. F. Botany (see Bates, M. E.)
Buell, M. F. Botany (see Cantion, J. E.)
Buell, M. F. Botany (see McCormick, J.)
Buell, M. F. Botany (see Moul, E. T.)
Buell, M. F. Botany (see Stern, W. L.)
Buell, M. F. General References
Buell, M. F. General References (see Robichaud, B.)
Buffington, J. D. Zoology
Bull, J. Zoology
Bump, G. Zoology
Burbitis, P. P. Zoology
Burger, J. W. Zoology
Burlington, H. J. Zoology
Burns, P. Y. Botany
Butler, G. G. Botany
```

Author Index

ý i

Ċ

ミン

Butler, M. G. General References Buyukmihci, H. S. General References Camp, W. H. Botany Campbell, M. R. Geology and Soils Canfield, F. A. Geology and Soils Cantlon, J. E. Botany Cantlon, J. E. Botany (see Buell, M. F.) Carlson, K. G. Botany (see Reynolds, P. A.) Carrick, M. R. Zoology Carter, C. Geology and Soils Carter, C. R. Geology and Soils Carter, W. C. Zoology Case, G. R. Zoology (see Baird, D.) Cawley, J. General References Cawley, M. General References (see Cawley, J.) Center For Ecological Research In Planning and Design. General References Chapman, H. H. Botany Childers, N. F. Botany (see Eck, P.) Choate, E. A. Zoology Chrysler, M. A. Botany Clark, G. A. Hydrology Clark, G. H. Geology and Soils Clark, W. B. Geology and Soils Clausen, R. T. Botany Clements, F. E. Botany Clute, W. N. Botany Coggins, H. L. Botany Collette, B. B. Zoology Colony, R. J. Geology and Soils Coman, C. W. Botany Comanor, P. L. Botany Comegys, G. R. Zoology Comstock, W. P. Zoology Conant, R. Zoology Connor, P. Zoology Connor, P. F. Zoology Cook, G. H. Geology and Soils Cooke, C. W. Geology and Soils Cooperative Extension Service. Botany Cope, E. D. Zoology Cordon, T. C. Botany (see Waksman, S. A.) Cottrell, A. T. Botany Cousminer, H. L. Geology and Soils (see Goldstein, R. F.) Cox, H. R. Geology and Soils Cranmer, C. B. Botany (see Little, S.) Cranmer, C. B. General References Crerar, D. A. Geology and Soils Crerar, D. A. Hydrology Crerar, D. A. Hydrology (see Means, J. L.) Crerar, D. A. Hydrology (see Yuretich, R. F.) Cryan, J. F. Botany (see Olsvig, L. S.) Daddario, J. J. Geology and Soils Dahlgren, P. B. Geology and Soils

Frasco, B. Botany Frazee, V. L. Botany

Darlington, E. T. Zoology Davis, W. T. Zoology Department Conservation and Ecomonic Development. General References Dindal, D. E. Zoology Dix, W. L. Botany Donsky, E. Hydrology Dorf, E. Geology and Soils Dougherty, D. F. Hydrology Douglas, L. A. Geology and Soils Doyle, J. A. Botany Dryden, A. L. Geology and Soils Dryden, C. Geology and Soils (see Dryden, A. L.) Durand, J. B. Hydrology Eck, P. Botany Edward, J. L. Zoology Edwards, J. T. Botany (see Chrysler, M. A.) Effbach, A. R. Botany (see Fairbrothers, D. E.) Ehrenfeld, J. G. Botany Elmer, C. E. Botany Englehardt, G. P. Zoology Enright, R. Geology and Soils Epling, C. Botany (see Stebbins, G. L.) Epstein, C. M. Botany Evans, A. W. Botany Evert, D. S. Botany Evert, D. S. General References Fables, D. Botany Fables, D. G. Botany Fables, D. G. Zoology Fairbrothers, D. E. Botany Fairbrothers, D. E. Botany (see Hanks, S. L.) Fantel, H. General References (see Buyukmihci, H. S.) Farkelas, G. M. Hydrology Fenton, R. H. Botany Ferguson, R. E. Botany Ferren, W. R. Botany Fishe, J. G. Botany (see Beckwith, C. S.) Fisklin, R. J. General References Florer, L. E. Botany Florio, J. J. General References (see Buckley, P. A.) Fogg, J. M. Botany Fogg, J. M. Botany (see Stone, H. E.) Forest Parks Reservation Commission. Botany Forman, R. T. T. Botany Forman, R. T. T. Botany (see Kodama, D. R.) Forman, R. T. T. General References Forsythe, E. B. General References (see Buckley, P. A.) Fowler, H. W. Zoology Fox, H. Botany Fox, S. K. Geology and Soils (see Dorf, E.) Francois, D. D. Zoology

(

```
Page 223
```

```
Fredrickson, R. W. Botany (see Schweitzer, D. F.)
French, A. P. Botany (see Bailey, J. S.)
Friedman, S. Meteorology
Fromm, T. W. Botany (see Reynolds, P. A.)
Fryer, J. H. Botany (see Ledig, F. T.)
Furgeson, R. H. Botany
Gaffney, E. S. Geology and Soils (see Olsson, R. K.)
Gallagher, M. Botany (see Buchholz, K.)
Gallagher, W. Geology and Soils (see Richards, H. G.)
Gambel, J. F. Geology and Soils
Gaskill, A. Botany
Gay, S. F. Meteorology
Germouth, R. M. Geology and Soils (see Richards, H. G.)
Gifford, J. Botany
Gigliello, K. A. Botany (see Reynolds, P. A.)
Gill, D. E. Botany
Gill, H. Geology and Soils
Gill, H. E. Geology and Soils (see Minard, J. P.)
Gill, H. E. Hydrology
Gill, H. E. Hydrology (see Clark, G. A.)
Gill, H. E. Hydrology (see Farkelas, G. M.)
Givnish, T. Botany
Goldstein, R. F. Geology and Soils
Good, N. F. Botany (see Good, R. E.)
Good, R. E. Botany
Good, R. E. Botany (see Buchholz, K.)
Good, R. E. Botany (see Ferren, W. R.)
Good, R. E. Botany (see Frasco, B.)
Gosner, K. L. Zoology
Gosner, K. L. Zoology (see Black, I. H.)
Graham, J. H. Zoology
Grametbaur, A. B. Geology and Soils
Granstrom, M. L. Hydrology (see Durand, J. B.)
Granstrom, M. L. Hydrology (see Nieswand, M. L.)
Grant, C. J. Botany (see Pitt, D. T.)
Gray, T. C. Botany
Greacen, K. F. Geology and Soils
Green, H. A. Zoology
Greenlaw, J. S. Zoology
Greenman, D. W. Hydrology (see Barksdale, H. C.)
Groot, J. J. Botany (see Gray, T. C.)
Groot, J. J. Geology and Soils
Groot, J. J. Geology and Soil's (see Richards, H. G.)
Gryta, J. Hydrology
                    (see Meyerson, A. L.)
Gula, T. M. Zoology
Gulick, M. Botany (see Ehrenfeld, J. G.)
Guries, R. P. Botany (see Ledig, F. T.)
Hall, R. B. Zoology
Hand, L. Botany (see Ferren, W. R.)
Hanks, J. P. Botany
Hanks, S. L. Botany
Harbison, A. Zoology (see Richards, H. G.)
Hardison, C. H. Hydrology
Hardt, W. F. Hydrology
```

Harkness, B. Botany Harper, R. M. Botany Harshberger, J. W. Botany Hart, R. Botany Hartwell, O. W. Hydrology Hastings, D. W. Hydrology (see Crerar, D. A.) Hastings, G. T. Botany Hastings, R. W. General References (see Buckley, P. A.) Hastings, R. W. Zoology Havens, A. V. Meteorology Hazen, J. F. Botany Heintzelman, D. S. Zoology Henry, T. J. Zoology Heusser, C. J. Botany Hickman, C. A. Botany (see Waksman, S. A.) Hickman, J. C. Botany Hilton, G. S. Hydrology (see Barksdale, H. C.) Hilton, G. S. Hydrology (see Hardt, W. F.) Hilton, G. S. Hydrology (see Rosenau, J. C.) Hoff, H. K. Zoology Hole, T. Geology and Soils (see U. S. Department of Argiculture) Hollick, A. Botany Hollinshead, M. H. Botany Hope, J. G. Zoology Hough, M. Y. Botany (see Fairbrothers, D. E.) Hunt, C. J. Zoology Hutchinson, M. T. Zoology Isphording, W. C. Geology and Soils Isphording, W. C. Meteorology Jablonski, L. A. Hydrology Jacobsen, F. L. Zoology Jaworski, A. Z. Geology and Soils Jennings, P. H. Zoology Joffe, J. S. Geology and Soils Jogan, B. Geology and Soils Johnson, A. H. Botany Johnson, A. H. Hydrology Johnson, J. Geology and Soils (see U. S. Department of Agriculture) Johnson, M. E. Geology and Soils Johnson, M. E. Geology and Soils (see Markewicz, F. J.) Jones, L. Botany (see McCormick, J.) Jordan, C. F. Geology and Soils Kaminski, R. J. Botany (see Reynolds, P. A.) Kasabach, H. F. Hydrology (0) Kauffeld, C. F. Zoology Keller, I. A. Botany Kellogg, C. E. Geology and Soils (see Baldwin, M.) Kelsey, H. M. Hydrology Kimyai, A. Botany Kinsman, D. J. Hydrology (see Means, J. L.) Kinsman, D. J. Hydrology (see Yuretich, R. F.) Klots, A. B. Zoology

Author Index

1

Page 225

```
Knapp, G. N. Geology and Soils (see Ries, H.)
 Knapp, G. N. Geology and Soils (see Salisbury, R. D.)
 Knieskern, P. D. Botany
 Knox, G. W. Geology and Soils (see Crerar, D. A.)
 Knox, G. W. Hydrology (see Crerar, D. A.)
 Koch, R. C. Geology and Soils
 Kodama, D. R. Botany
 Koster, H. Botany
 Kummel, H. B. Botany
 Kummel, H. B. Geology and Soils
 Kummel, H. B. Geology and Soils (see Lewis, J. V.)
 Kummel, H. B. Geology and Soils (see Ries, H.)
 Lang, S. M. Hydrology
 Lang, S. M. Hydrology (see Barksdale, H. C.)
 Lang, S. M. Hydrology (see Rhodehamel, E. C.)
 Lang, S. M. Hydrology (see Rosenau, J. C.)
 Langmuir, D. Hydrology
 Laskowski, S. L. Hydrology
 Lauterhahn, O. Hydrology (see Hartwell, O. W.)
 Laycock, W. A. Botany
 Leck, C. F. Zoology
 Ledig, F. T. Botany
 Ledig, F. T. Botany (see Guries, R. P.)
 Lee, L. L. Botany
 Leipzig. Botany
· Lendo, A. C. Hydrology (see Dougherty, D. F.)
 Lendo, A. C. Hydrology (see McCall, J. E.)
 Leng, C. W. Zoology
 Lentz, A. N. Botany (see Little, S.)
 Lentz, A. N. Zoology (see Carrick, M. R.)
 Leonard, M. D. Zoology
 Levin, M. H. Botany
 Lewis, J. V. Geology and Soils
 Lewis, J. V. Geology and Soils (see Kummel, H. B.)
 Light, M. A. Geology and Soils
 Little, S. Botany
 Little, S. Botany (see Bamford, G. T.)
 Little, S. Botany (see Banks, W. G.)
 Little, S. Botany (see Ledig, F. T.)
 Little, S. Botany (see McQuilken, W. E.)
 Little, S. Botany (see Moore, E. B.)
 Little, S. General References (see Buckley, P. A.)
 Lloyd, H. C. Botany
 Lockwood, S. Zoology
 Lodding, W. Geology and Soils
                                          ( C)
 Lodding, W. Geology and Soils (see Bowman, J. F.)
 Lodding, W.
             Geology and Soils (see Isphording, W. C.)
 Long, B. Botany
 Lull, H. W. Botany
 Lull, J. W. Botany
                     (see Reifsnyder, W. E.)
 Lund, R. C. Zoology
 Lutz, H. J. Botany
 Lyell, C. Geology and Soils
```

Knapp, G. N. Geology and Soils (see Kummel, H. B.)

Miller, H. W. Zoology

Miller, J. A. Geology and Soils (see Brown, P. M.)

Lyford, W. H. Geology and Soils Lyon, G. E. Botany Lyon, K. E. Hydrology (see Crerar, D. A.) MacClintock, P. Geology and Soils Madden, K. Geology and Soils (see Richards, H. G.) Malcolm, J. L. Geology and Soils (see Bear, F. E.) Mannion, E. C. Botany (see Voigt, G. K.) Mansfield, G. R. Geology and Soils Markewicz, F. J. Geology and Soils Markley, M. L. Geology and Soils Markley, M. L. Geology and Soils (see U. S. Department of Agriculture) Martens, J. H. Geology and Soils Martin, G. W. Botany Martin, R. Hydrology (see Hardison, C. H.) Marucci, P. E. Zoology Marucci, P. E. Zoology (see Boyd, H. P.) Matson, B. Hydrology (see Patrick, R.) Matzke, E. B. Botany (see Stebbins, G. L.) May, F. E. Botany Mayer, C. E. Botany (see Furguson, R. H.) McCall, J. E. Hydrology McCall, J. E. Hydrology (see Miller, E. G.) McCall, J. E. Hydrology (see Vickers, A. A.) McCarthy, E. F. Meteorology McCarthy, E. F. Meteorology (see Schulman, M. D.) McClain, J. F. Zoology McClennen, F. H. Botany McCook, H. C. Zoology McCormack, R. K. Geology and Soils McCormick, J. Botany McCormick, J. Botany (see Andresen, J. W.) McCormick, J. Botany (see Little, S.) McCormick, J. General References McCormick, J. General References (see Buckley, P. A.) McNamara, J. H. Botany McPhee, J. A. General References McQuilken, W. E. Botany Means, J. L. Geology and Soils (see Crerar, D. A.) Means, J. L. Hydrology Means, J. L. Hydrology (see Crerar, D. A.) Means, J. L. Hydrology (see Yuretich, R. F.) Meier, F. R. Botany Meisler, H. Hydrology (see Clark, G. A.) Mello, J. P. Geology and Soils (see Minard, J. P.) Mello, J. E. Geology and Soils (see Sohl, N. F.) Mello, J. F. Zoology Mergen, F. Botany (see Little, S.) Meyerson, A. L. Hydrology Millen, F. H. Botany (see Lee, L. L.) Miller, E. G. Hydrology Miller, H. W. Geology and Soils

Author Index

(

Minard, J. P. Geology and Soils Minard, J. P. Geology and Soils (see Owens, J. P.) Minard, J. P. Zoology (see Mello, J. F.) Mirick, S. M. Botany Mitchell, J. G. Botany Moldenke, H. N. Botany Monroe, W. H. Hydrology Montgomery, J. Botany Montgomery, J. D. Botany Montgomery, J. D. General References (see Fisklin, R. J.) Moore, E. B. Botany Moore, E. B. Botany (see Little, S.) Moore, J. P. Zoology Moorehead, G. R. Botany (see Little, S.) Moorehead, G. R. Botany (see Somes, H. A.) Motto, H. Botany (see Buchholz, K.) Moul, E. T. Botany Moul, E. T. Botany (see Fairbrothers, D. E.) Muntz, J. P. Botany Nadeau, R. J. Hydrology (see Durand, J. B.) Nelson, J. Zoology Nemickas, B. Hydrology (see Farkelas, G. M.) Neuhauser, J. A. Botany (see Hickman, J. C.) New Jersey Department of Conservation and Development. Hydrology New Jersey Department of Conservation and Economic Development. Zoology New Jersey Department of Environmental Protection. Zoology New Jersey Geodetic Control Survey. Geology and Soils New Jersey Geological Survey. Geology and Soils New Jersey Register. Zoology Newman, F. Hydrology Nichols, T. C. Geology and Soils (see Minard, J. P.) Nieswand, G. H. Hydrology Nieswand, G. H. Hydrology (see Durand, J. B.) Nine, O. W. Zoology Noble, G. K. Zoology Noble, R. C. Zoology (see Noble, G. K.) O'Grady, M. D. Geology and Soils Olmstead, F. H. Geology and Soils (see Richards, H. G.) Olsson, H. Botany Olsson, R. K. Geology and Soils Olsson, R. K. Geology and Soils (see Koch, R. C.) Olsson, R. K. Zoology Olsvig, L. S. Botany Ott, A. Hydrology (see Toth, S. J.) Outlaw, D. E. Hydrology (see Barksdale, H. C.) Owens, J. P. Geology and Soils Owens, J. P. Geology and Soils (see Minard, J. P.) Owens, J. P. Zoology (see Mello, J. F.) Pancoast, J. M. Zoology Parillo, D. G. Geology and Soils (see Markewicz, F. J.) Parker, G. G. Hydrology Parnes, R. General References Parris, D. C. Zoology

Page 228

Patrick, R. General References (see Buckley, P. A.) Patrick, R. Hydrology P.B.C. Conservation Committee. General References Peel, B. A. General References Pelczar, T. M. Botany (see Schweitzer, D. F.) Pentz, M. A. Hydrology (see Monroe, W. H.) Peters, J. E. Botany Peters, J. E. Zoology Peterson, G. A. Botany Peterson, J. J. Geology and Soils (see Spangler, W. B.) Petters, S. W. Geology and Soils Phillips, J. J. Botany Pike, C. M. Hydrology Pinchot, G. Botany Pinchot, G. Botany (see Vermeule, C. C.) Pinelands Commission. General References Pinelands Environmental Council. General References Pitt, D. T. Botany Platt, D. W. Geology and Soils Poole, E. L. Zoology Potzger, J. E. Botany Powley, V. R. Geology and Soils (see U. S. Department of Agriculture) Price, T. P. Botany Prince, A. L. Geology and Soils (see Bear, F. E.) Prince, A. L. Geology and Soils (see Blair, A. W.) Purvis, E. R. Botany Pyle, A. B. Zoology Quakenbush, G. A. Geology and Soils (see Lyford, W. H.) Quiett, R. F. Hydrology (see Crerar, D. A.) Quinn, J. A. Botany (see Mirick, S. M.) Quinn, J. P. Zoology Rachele, J. D. Botany Reasoner, A. Botany Redfield, J. H. Botany Redfield, R. W. Botany Reed, C. F. Zoology Rehn, J. A. Zoology Reifsnyder, W. E. Botany Renlund, R. N. Botany Reynolds, M. K. Botany (see Reynolds, P. A.) Reynolds, P. A. Botany Rhoads, S. N. Zoology Rhodehamel, E. C. Geology and Soils Rhodehamel, E. C. Hydrology Rhodehamel, E. C. Hydrology (see Clark, G. A.) Rhodehamel, E. C. Hydrology (see Lang, S. M.) Richards, B. N. Botany (see Voigt, G. K.) Richards, H. C. Geology and Soils (see MacClintock, P.) Richards, H. G. Geology and Soils Richards, H. G. Geology and Soils (see Johnson, M. E.) Richards, H. G. Zoology Riemer, D. N. Botany Riemer, D. N. Botany (see Fairbrothers, D. E.)

Ć

```
Ries, H. Geology and Soils
Riggs, G. B. Botany
Roback, 'S. S. Zoology
Robichaud, B. Botany
Robichaud, B. General References
Rogers, H. D. Geology and Soils
Rooney, J. G. Hydrology (see Rosenau, J. C.)
Rosenau, J. C. Hydrology
Rudolph, N. S. Hydrology (see Durand, J. B.)
Rue, L. L. Botany
Ruhle, J. L. Geology and Soils (see Richards, H. G.)
Rush, F. E. Hydrology
Salisbury, R. D. Geology and Soils
Saunders, C. F. Botany
Sawhill, G. Botany (see Epstein, C. m.)
Sawhill, G. S. Botany
Schallock, D. A. Botany (see Fairbrothers, D. E.)
Schmitt, J. B. Zoology (see Comegys, G. R.)
Schulhoff, H. Botany (see Waksman, S. A.)
Schulman, M. D. Meteorology
Schulman, M. D. Meteorology (see Brotak, E. A.)
Schulman, M. D. Meteorology (see Friedman, S.)
Schulman, M. D. Meteorology (see McCarthy, E. F.)
Schulman, M. D. Meteorology (see Scott, C. M.)
Schweitzer, D. F. Botany
Scott, C. M. Meteorology
Scudder, R. J. Hydrology (see Kasabach, H. F.)
Seaber, P. R. Hydrology
Shoemaker, L. M. Zoology
Shriner, C. A. Zoology
Siccama, T. G. Botany (see Johnson, A. H.)
Siefritz, W. Botany
Sim, R. J. Zoology
Small, J. A. Botany
Small, J. A. General References
Smith, A. P. Botany
Smith, G. E. Botany (see Moore, E. B.)
Smith, H. C. Geology and Soils (see U. S. Department of
    Agriculture)
Smith, J. B. Zoology
Smith, R. F. Zoology
Smith, R. F. Hydrology (see Toth, S. J.)
Smock, J. C. Geology and Soils
Snyder, D. B. Botany
Sohl, N. F. Geology and Soils
Sohl, N. F. Geology and Soils (see Minard, J. P.)
Sohl, N. F. Geology and Soils (see Owens, J. P.)
Somes, H. A. Botany
Somes, H. A. Botany (see Little, S.)
Spangler, W. B. Geology and Soils
Standaert, W. F. Zoology
Stankowski, S. J. Hydrology
Stebbins, G. L. Botany
Stephenson, L. B. Zoology
```

Page 230

Stephenson, L. W. Geology and Soils (see Cooke, C. W.) Stephenson, S. N. Botany Stern, W. L. Botany Stevens, S. C. Botany (see Waksman, S. A.) Stevens, T. D. Botany Stewart, R. W. Zoology Stiles, E. W. Zoology Stoltenberg, C. H. Botany (see Webster, H. H.) Stone, E. L. Botany Stone, H. E. Botany Stone, M. H. Botany (see Stone, E. L.) Stone, W. Botany Stone, W. S. Zoology Stone, W. Zoology Storer, R. W. Zoology Street, J. F. Botany Sundstrom. R. W. Hydrology (see Barksdale, H. C.) Sussman, O. Zoology (see Swinebroad, J.) Swain, F. M. Geology and Soils (see Brown, P. M.) Swift, E. Botany Swinebroad, J. Zoology Taylor, N. Botany Taylor, W. G. Botany Teale, E. W. Botany Tedrow, J. C. F. Geology and Soils Tempel, A. S. Botany Tepper, H. B. Botany Thomas, D. M. Hydrology Thomas, L. S. General References Thorp, J. Geology and Soils (see Baldwin. M.) Tilden, P. M. General References Tillotson, H. S. Botany Tilly, F. Zoology (see Choate, E. A.) Toborowsky, P. G. Botany Todd, R. Geology and Soils (see Minard, J. P.) Tomlinson, W. E. Zoology Torrey, J. Botany Torrey, R. H. Botany Toth, S. J. Botany (see Riemer, D. N.) Toth, S. J. Hydrology Transeau, E. N. Botany Trapida, H. Zoology Trapida, H. Zoology (see Kauffeld, C. F.) Treat, M. Botany Treat, M. Zoology Trela, J. J. Geology and Soils (see Douglas, L. A.) Turner, R. S. Botany (see Johnson, A. H.) U. S. Department of Agriculture. Geology and Soils U. S. Department of Interior. General References U. S. Geological Survey. Hydrology Ulrich, B. C. Geology and Soils Urner, C. A. Zoology Vecchioli, J. Hydrology (see Gill, H. E.) Vermeule, C. C. Botany

ĺ

Vermeule, C. C. Hydrology Vickers, A. A. Hydrology Vivian, V. E. Botany (see Snyder, D. B.) Voigt, G. K. Botany Waanders, G. L. Botany Waksman, S. A. Botany Waldron, A. F. Botany (see Moore, E. B.) Walker, R. Botany (see Ferren, W. R.) Wallace, H. K. Zoology Wang, D. Botany (see Johnson, A. H.) Watson, C. W. Geology and Soils (see Joffe, J. S.) Webster, H. H. Botany Weeks, M. L. Botany (see Epstein, C. M.) Weiss, H. B. Botany Weller, S. Geology and Soils Wells, P. Botany (see Swift, E.) West, E. Botany (see Weiss, H. B.) Westman, J. R. Zoology (see Carrick, M. R.) Weygandt, C. Zoology Whalen, A. A. Hydrology (see Meyerson, A. L.) Wharton Subcommittee. Botany Wherry, E. T. Botany Wherry, E. T. Botany (see Brown, O. H.) Wherry, E. T. General References White, G. R. Geology and Soils (see Richards, H. G.) White, J. E. Zoology Whitfield, R. P. Zoology Whittaker, R. H. Botany Whittaker, R. H. Botany (see Olsvig, L. S.) Widmer, K. Geology and Soils Wilber, C. P. Botany Wilde, M. L. Zoology Wilder, L. B. Botany Williams, C. R. Botany Willis, O. R. Botany Wilson, W. C. Botany Wolfe, P. E. Geology and Soils Wolgast, L. J. Botany Wolgast, L. J. Zoology Wood, O. M. Botany Wood, O. M. Botany (see Hazen, J. F.) Woodford, E. M. Botany Woodwell, G. M. Botany Woolman, L. Hydrology Wright, C. W. Zoology Wright, E. Botany Yuretich, R. F. Hydrology Yuretich, R. F. Hydrology (see Crerar, D. A.) Yuretich, R. F. Hydrology (see Means, J. L.) Zich, H. E. Zoology Zimmer, B. Hydrology (see Durand, J. B.)

Page 232

Ĺ

KEYWORD INDEX

```
ACER RUBRUM (Red Maple)
     General
          Bernard 1963 (Botany)
          Ehrenfeld and Gulick 1981 (Botany)
          Hickman and Neuhauser 1978 (Botany)
          Little 1951 (Botany)
          Reynolds et al. 1978 (Botany)
     Distribution
          Hickman and Neuhauser 1978 (Botany)
     Ecology
          Hickman and Neuhauser 1978 (Botany)
     Growth Patterns
          Hickman and Neuhauser 1978 (Botany)
     Lebanon State Forest
          Hickman and Neuhauser 1978 (Botany)
     Logaina
          Hickman and Neuhauser 1978 (Botany)
     Mineral Nutrition
          Reynolds et al. 1978 (Botany)
     Seedling Establishment
          Hickman and Neuhauser 1978 (Botany)
     Slash Burning
          Hickman and Neuhauser 1978 (Botany)
     Succession
          Hart 1976 (Botany)
ACID RAIN
     Effects On Tree Growth
          Johnson 1979a, 1979b (Hydrology)
          Johnson et al. 1981 (Botany)
ACROBUSIS VACCINNII (Berry Fruitworm)
     Control
          Tomlinson 1961 (Zoology)
AGRICULTURE
     General
          Coman 1892 (Botany)
     Crop Production
          Purvis 1964 (Botany)
     Development
          Cook 1882 (Geology and Soils)
ALGAE - see also specific taxa
     Chlorophyta
          Moul and Buell 1979 (Botany)
     Chrysophyta
          Moul and Buell 1979 (Botany)
          Patrick et al. 1979 (Hydrology)
     Ecology
          Moul and Buell 1979 (Botany)
     Euglenophyta
          Moul and Buell 1979 (Botany)
     Flora
          Fisklin and Montgomery 1971 (General References)
```

Moul and Buell 1979 (Botany) Species Key Moul and Buell 1979 (Botany) ALUMINUM Hydrogeochemistry Crerar et al. 1981 (Hydrology) Soils Andresen 1959 (Botany) AMELANCHIER SPP. (Service Berry; Shadbush) Paleobotany Hollick 1892 (Botany) AMPHIBIANS Distribution/Zoogeography di. Conant 1962 (Zoology) Habitat Destruction Conant 1979 (Zoology) Introduced Species Conant 1979 (Zoology) Rare or Endangered Heintzelman 1971 (Zoology) New Jersey Department Environmental Protection 1980 (Zoology) Species Descriptions Klots 1930 (Zoology) State Fowler 1907, 1909 (Zoology) AMPHICARPUM PURSHII (Peanutgrass) Population Biology McNamara 1976 (Botany) Reproduction McNamara 1976 (Botany) Soils McNamara 1976 (Botany) ANDROPOGON SPP. <u>A. elliottii</u> (Beard Grass) Long 1909 (Botany) A. scoparius (Little Bluestem) Hart 1976 (Botany) APHIDS Species List Pine Barrens Leonard 1974 (Zoology) State Leonard 1956, 1972 (Zoology) AQUATIC COMMUNITIES Arthropods Boyd and Marucci 1979 (Zoology) Vegetation Fairbrothers et al. 1965 (Botany) Renlund 1950 (Botany) AQUIFER - see also Cohansey, Kirkwood Iron Geochemistry Langmuir 1969 (Hydrology)

```
Mullica River
```

```
Lang and Rhodehamel 1963 (Hydrology)
ARCTOSTAPHYLOS SPP. (Bearberry)
     General
          Dix 1938 (Botany)
          Stone 1910 (Botany)
     A. uva-ursi
          Brown 1914 (Botany)
          Redfield 1889 (Botany)
ARETHUSA BULBOSA (Dragon's Mouth)
          Redfield 1963 (Botany)
ARTHROPODS
     Aquatic Communities
          Boyd and Marucci 1979 (Zoology)
     Community Structure
          Dindal 1979 (Zoology)
     Diversity
          Boyd and Marucci 1979 (Zoology)
     Fire
          Buffington 1967 (Zoology)
          Dindal 1979 (Zoology)
     Habitats
          Boyd and Marucci 1979 (Zoology)
     Macroarthropods
          Dindal 1979 (Zoology)
     Microcommunities
          Dindal 1979 (Zoology)
     Pine Barrens
          Boyd and Marucci 1979 (Zoology)
     Pine-Oak Forests
          Boyd and Marucci 1979 (Zoology)
     Shrub Communities
          Boyd and Marucci 1979 (Zoology)
     Soils
          Buffington 1967 (Zoology)
          Dindal 1979 (Zoology)
ASIMINIA SPP. (Papaws)
     Paleobotany
          Hollick 1892 (Geology and Soils)
ATLANTIC WHITE CEDAR - see Chamaecyparis thyoides
ATTA SEPTENTRIONALIS (Cutting Ant)
     Distributions
          McCook 1880 (Zoology)
     Habits
          McCook 1880 (Zoology)
AVIFAUNA - see also specific taxa
     General
          Hunt 1905 (Zoology)
          Stone 1894 (Zoology)
          Weygandt 1907 (Zoology)
     Banding
          Carter 1971 (Zoology)
     Breeding Bird Census
          Fables 1950 (Zoology)
     Breeding Birds
```

```
Page 235
```

Leck 1979 (Zoology) Urner 1926 (Zoology) Cape May Stone 1937 (Zoology) Edge Effects Swinebroad 1963 (Zoology) Fire Leck 1979 (Zoology) Urner 1926 (Zoology) New York Area Bull 1964 (Zoology) Pine Barrens Fables 1962 (Zoology) Leck 1979 (Zoology) Rare or Endangered Heintzelman 1971 (Zoology) New Jersey Department of Environmental Protection 1980 (Zoology) State General Apgar 1904 (Zoology) Leck 1975 (Zoology) Shriner 1897 (Zoology) Stone 1909 (Zoology) Annotated Checklist Fables 1955 (Zoology) Breeding Birds Swinebroad and Sussman 1964, 1965 (Zoology) BACTERIA Septic Fields Brown 1980 (Geology and Soils) BARIUM Soils Gambel 1963 (Geology and Soils) Vegetation Gambel 1963 (Geology and Soils) BASS RIVER FORMATION Petters 1975 (Geology and Soils) Paleobathymetry O'Grady 1976 (Geology and Soils) BATSTO RIVER Fish Cope 1883 (Zoology) Hydrology Rhodehamel 1979 (Hydrology) BEACON HILL FORMATION General Taylor 1912 (Botany) Lignite Palynology Rachele 1976 (Botany) BERRY CULTURE Thomas 1967 (General References) BIBLIOGRAPHY Amphibians and Reptiles

Keyword Index

1

```
Carrick et al. 1955 (Zoology)
     Geology
          Grametbaur 1946 (Geology and Soils)
     Pine Barrens
          Peel 1980 (General References)
     Pinus rigida
          Little et al. 1970 (Botany)
     Plains
          McCormick and Buell 1968 (Botany)
BIOGEOGRAPHY
     Plants
          Fairbrothers 1979 (Botany)
BIOMASS
     Hardwood Swamps
          Ehrenfeld and Gulick 1981 (Botany)
     Irrigation
          Epstein and Sawhill 1977 (Botany)
     Nutrients
          Reynolds et al. 1978 (Botany)
     Oak - Pine Forest
          Epstein and Sawhill 1977 (Botany)
     Pinus rigida
          Buchholz 1980 (Botany)
          Buchholz and Good 1982 (Botany)
     Pitch Pine Lowlands
          Epstein and Sawhill 1977 (Botany)
     Response To Sewage
          Epstein and Sawhill 1977 (Botany)
BIRDS - see Avifauna
BLUEBERRY
     Culture
          Eck and Childers 1968 (Botany)
     Fruitworm - see Acrobusis vaccinnii
     Industry
          Butler 1956 (Botany)
          Pitt et al. 1933 (Botany)
     Insects
          Beckwith 1940, 1943 (Zoology)
          Marucci 1966 (Zoology)
          Tomlinson 1948 (Zoology)
     Leaf Hopper
          Marucci 1947 (Zoology)
     Lepidoptera
          Darlington 1952 (Zoology)
     Taxonomy
          Camp 1945 (Botany)
     Varieties and Identification
          Bailey and French 1946 (Botany)
BOG IRON
     Bacteriology
          Crerar et al. 1979 (Geology and Soils)
     Biogeochemisty
          Crerar et al. 1979 (Geology and Soils)
```

```
Geology
```

Crerar et al. 1979 (Geology and Soils) Hydrology Crerar et al. 1979 (Geology and Soils) Water Chemistry Crerar et al. 1979 (Geology and Soils) BOGS General Brown 1912 (Botany) Evert 1957 (Botany) E. T. W. 1956 (General References) Cedar Swamp Community Buell 1970 (Botany) Chamaecyparis Riggs 1940, 1951 (Botany) Climate Pinelands Environmental Council 1974 (Botany) Convex Riggs 1940, 1951 (Botany) Development Riggs 1940, 1951 (Botany) Fauna Pinelands Environmental Council 1974 (Botany) Flat Riggs 1940, 1951 (Botany) Flora Pinelands Environmental Council 1974 (Botany) Montgomery 1963 (Botany) Riggs 1940, 1951 (Botany) Forests Potzger 1952 (Botany) Geologic History Potzger 1952 (Botany) Geology Pinelands Environmental Council 1974 (Botany) Habitats Riggs 1951 (Botany) History Pinelands Environmental Council 1974 (Botany) Hydrology Pinelands Environmental Council 1974 (Botany) Kalmia spp. Riggs 1940 (Botany) Land Use Pinelands Environmental Council 1974 (Botany) Origin Buell 1970 (Botany) Palynology Florer 1972 (Geology and Soils) Peat Potzger 1952 (Botany) Riggs 1940, 1951 (Botany) DH Riggs 1940, 1951 (Botany)

```
Physiography
```

(

```
Pinelands Environmental Council 1974 (Botany)
     Plant Distributions
          Potzger 1952 (Botany)
     Pollen Records
          Florer 1972 (Geology and Soils)
     Radiocarbon Dating
          Buell 1970 (Botany)
     Soils
          Pinelands Environmental Council 1974 (Botany)
     Sphagnum
          Reasoner 1940 (Botany)
          Riggs 1940a, 1940b, 1951 (Botany)
     Succession
          Potzger 1952 (Botany)
     Vaccinium spp.
          Riggs 1940 (Botany)
     Vegetation
          Bates and Buell 1969 (Botany)
BOMBUS SPP (Bees)
     Pollination
          Mirick and Quinn 1976 (Botany)
BRIDGETON FORMATION
     Deposition
          McCormack 1955 (Geology and Soils)
     Geology
          McCormack 1955 (Geology and Soils)
     Lignite Palynology
          Rachele 1976 (Botany)
     Soils
          McCormack 1955 (Geology and Soils)
BRYOPHYTES - see also Liverworts, Mosses
     General
          Levin 1962 (Botany)
     Fire
          Forman 1979 (Botany)
          Kodama and Forman 1977 (Botany)
     Prescribed Burning
          Moul and Buell 1955 (Botany)
     Soil Moisture
          Forman 1979 (Botany)
          Kodama and Forman 1977 (Botany)
BUFO WOODHOUSEI MELANOTA (Fowler's Toad)
     pH Effects
          Gosner and Black 1957 (Zoology)
BURLINGTON COUNTY
     Ground Water
          Rush 1962 (Hydrology)
BUTTERFLIES - see Lepidoptera
CALCIUM
     <u>Pinus</u> rigida
          Buchholz 1980 (Botany)
          Voigt et al. 1964 (Botany)
     Soils
```

Gambel 1963 (Geology and Soils)

```
Jordan 1968 (Geology and Soils)
          Pine-oak forests
               Buchholz 1980 (Botany)
          Plains
               Buchholz 1980 (Botany)
CALLUNA VULGARIS (Heather)
     Willis 1878 (Botany)
CAPE MAY
     Field Work
          Long 1911 (Botany)
CAPE MAY COUNTY
     Franklinia Occurrence
          Fox 1949 (Botany)
     Hydrology
          Gill 1962 (Hydrology)
     Stratigraphy
          Gill 1962 (Hydrology)
     Upland Communities
          Bernard and Bernard 1971 (Botany)
     Vascular Flora
          Brown and Wherry 1970 (Botany)
CAPE MAY FORMATION
     Deposition
          McCormack 1955 (Geology and Soils)
     Geology
          Bernard 1963 (Botany)
          McCormack 1955 (Geology and Soils)
     Heavy Metals
          Markewicz 1969 (Geology and Soils)
     Lignite Palynology
          Rachele 1976 (Botany)
     Soils
          Bernard 1963 (Botany)
     Vegetation
          Bernard 1963 (Botany)
CAREX SPP. (Sedges)
     General
          Saunders 1898 (Botany)
     <u>C. harpeii</u>
          Long 1909 (Botany)
     C. umbellata
          Fables 1948 (Botany)
CARYA SPP. (Hickories)
     Kirkwood Palynology
          Goldstein and Cousminer 1973 (Geology and Soils)
CEDAR SWAMP COMMUNITY - see also Bogs, Chamaecyparis thyoides
     General
          Buell 1970 (Botany)
          Thomas 1967 (General References)
     Pollen Spectrum
          Comanor 1968 (Botany)
<u>CEMOPHORA</u> <u>COCCINEA</u> (scarlet snake)
     General
          Brander 1971 (Zoology)
```

Kauffeld 1967 (Zoology) Description Kauffeld and Trapida 1944 (Zoology) Distribution Kauffeld 1935 (Zoology) Kauffeld and Trapida 1944 (Zoology) CHAETODON Ouinn 1967 (Zoology) CHAMAECYPARIS THYOIDES (Atlantic White Cedar) General Evert 1957 (Botany) Little 1951 (Botany) Moore and Waldmon 1938 (Botany) Associated Hardwoods Bernard 1963 (Botany) Little 1947 (Botany) Associated Species Little 1950 (Botany) Bogs Riggs 1940, 1951 (Botany) Distribution Hickman and Neuhauser 1978 (Botany) Little 1947, 1950 (Botany) Ecology Givnish 1971 (Botany) Hickman and Neuhauser 1978 (Botany) Little 1947, 1950 (Botany) Economic Aspects Moore and Waldron 1940b (Botany) Fire Little 1945, 1947, 1950 (Botany) Growth Hickman and Neuhauser 1978 (Botany) Moore and Waldron 1940b (Botany) Little and Somes 1965 (Botany) Lebanon State Forest Hickman and Neuhauser 1978 (Botany) Logging Hickman and Neuhauser 1978 (Botany) Management Bamford and Little 1960 (Botany) Little 1947, 1950 (Botany) Nutrients Reynolds et al. 1978 (Botany) Postglacial Migration Belling 1977 (Botany) Seed Fall Little 1940 (Botany) Wood 1938 (Botany) Seedling Establishment Hickman and Neuhauser 1978 (Botany) Selective Harvest Bamford and Little 1960 (Botany)

```
Silvical Habits
```

Little 1947, 1950 (Botany) Site Quality Moore and Waldron 1940 (Botany) Slash Burning Hickman and Neuhauser 1978 (Botany) Soil Acidity Wherry 1922 (Botany) Succession Little 1947, 1950 (Botany) Wildlife Damage Little and Somes 1965 (Botany) CHAMAEDAPHNE CALYCULATA (Leatherleaf) Fables 1948 (Botany) CHARCOAL Mycorrhizae Buchholz and Motto 1981 (Botany) CHLORIDE Well Water Seaber 1963 (Hydrology) CHLOROPHYTA - see also Algae Ecology Moul and Buell 1979 (Botany) CHRYSOPHYTA - see also Algae Ecology Moul and Buell 1979 (Botany) Patrick et al. 1979 (Hydrology) CICINDELIDAE (Tiger Beetles) Boyd 1973 (Zoology) Leng 1902 (Zoology) CLADONIA SPP. (Cladonia Lichens) Evans 1935, 1938, 1940, (Botany) CLAYS - see also specific clay minerals General Cook 1878 (Geology and Soils) Alloway Isphording and Lodding 1969 (Geology and Soils) Distributions Owens et al. 1961 (Geology and Soils) Industry Ries et al. 1904 (Geology and Soils) Mineralogy Douglas 1981 (Geology and Soils) Douglas and Trela 1979 (Geology and Soils) Isphording and Lodding 1968, 1969, 1973 (Geology and Soils) CLEAR CUTTING Pinus spp. Moore 1936 (Botany) CLEISTES DIVARICATA (Orchid) Redfield 1965 (Botany) CLIMATE Human Impacts

Havens 1979(m)

```
Rachele 1976 (Botany)
     Pine Barrens
          Havens 1979 (m)
COASTAL PLAIN
     Biostratigraphy
          Koch 1975 (Geology and Soils)
     Bolivinoides
          Petters 1975, 1977 (Geology and Soils)
     Cenozoic Formations
          Dorf and Fox 1957 (Geology and Soils)
          Richards 1945 (Geology and Soils)
     Contour Maps
          Richards et al. 1969 (Geology and Soils)
     Cretaceous Deltas
          Owens et al. 1968 (Geology and Soils)
     Cretaceous Foraminifera
          Petters 1977 (Geology and Soils)
     Cretaceous Formations
          Dorf and Fox 1957 (Geology and Soils)
          Koch 1975 (Geology and Soils)
     Cretaceous Stratigraphy
          Olsson 1963 (Geology and Soils)
          Petters 1975, 1976 (Geology and Soils)
     Deposition
          Petters 1975 (Geology and Soils)
     Dinoflagellates
          May 1976 (Geology and Soils)
     Foraminiferal Biostratigraphy
          Ulrich 1976 (Geology and Soils)
          Petters 1975 (Geology and Soils)
     Geologic Formations
          Kasabach and Scudder 1961 (Hydrology)
          Spangler and Peterson 1950 (Geology and Soils)
     Glauconite
          Light 1950 (Geology and Soils)
     Ground Water
          Back 1960 (Hydrology)
          Kasabach and Scudder 1961 (Hydrology)
     Hydrogeochemistry
          Crerar et al. 1981 (Hydrology)
          Yuretich et al. 1981 (Hydrology)
     llmenite
          Markewicz 1969 (Geology and Soils)
          Markewicz and Parillo 1957 (Geology and Soils)
     Lithostratigraphy
          Kasabach and scudder 1961 (Hydrology)
          Ulrich 1976 (Geology and Soils)
     Ore Characterization
          Markewicz 1969 (Geology and Soils)
     Phylogenetic Trends
          Ulrich 1976 (Geology and Soils)
     Stratigraphy
          Enright 1969 (Geology and Soils)
          Johnson and Richards 1952 (Geology and Soils)
```

```
Page 244
```

```
Richards 1945, 1967 (Geology and Soils)
     Systematic Paleonology
          Ulrich 1976 (Geology and Soils)
     Tertiary Stratigraphy
          Olsson 1963 (Geology and Soils)
     Upper Magothy Formation
          Light 1950 (Geology and Soils)
COHANSEY FORMATION
     General
          Isphording and Lodding 1969 (Geology and Soils)
     Deposition
          Markewicz 1969 (Geology and Soils)
          McCormack 1955 (Geology and Soils)
     Distribution
          Markewicz 1969 (Geology and Soils)
     Ground Water Resources
          Clark et al. 1958 (Hydrology)
          Gill 1962 (Hydrology)
     Hydrometer Analyses
          Isphording 1966 (Geology and Soils)
     llmenite
          Markewicz et al. 1958 (Geology and Soils)
     Invertebrate Fauna
          Richards and Harbison 1942 (Zoology)
     Lignite Palynology
          Rachele 1976 (Botany)
     Mineralogy
          Markewicz 1969 (Geology and Soils)
     Stratigraphy
          Richards and Harbison 1942 (Zoology)
     Textural Analyses
          Isphording 1966 (Geology and Soils)
COLEOPTERA SPP. (Beetles)
     Sim 1930 (Zoology)
COMMUNITY STRUCTURE
     Fire
          Boerner 1981 (Botany)
COMPOSOTHYLPIS AMERICANA USNEAE (parula warbler) - see also
          Avifauna
     Breeding Habits
          Wilde 1905 (Zoology)
CONIFERS - see also specific taxa
     Soil Acidity
          Wherry 1922 (Botany)
CONTROLLED BURNING - see Prescribed Burning
COPPER
     <u>Pinus rigida</u>
          Buchholz 1980 (Botany)
     Soils
          Buchholz 1980 (Botany)
COREMA CONRADII (Broom Crowberry)
     General
          Britton 1887 (Botany)
          Brown 1914 (Botany)
```

```
Dix 1938 (Botany)
          Fables 1948 (Botany)
          Frazee 1949 (Botany)
          Hastings 1931 (Botany)
          Redfield 1889 (Botany)
          Stone 1910 (Botany)
     Distribution
          Redfield 1869a, 1869b, 1884 (Botany)
          Williams 1930 (Botany)
     Plains
          Redfield 1889a, 1889b (Botany)
CRANBERRY
     Bog Weeds
          Beckwith and Fishe 1925 (Botany)
     Growina
          Beckwith 1922 (Botany)
     Industry
          Butler 1956 (Botany)
          Pitt et al. 1933 (Botany)
     Insects
          Tomlinson 1961, 1968 (Zoology)
CRAYFISH
     Francois 1959 (Zoology)
CRETACEOUS - see also Geology
     General
          Lyell 1844, 1845 (Geology and Soils)
          Richards et al. 1957, 1973 (Geology and Soils)
     Deltas
          Owens et al. 1968 (Geology and Soils)
     Foraminifera
          Bagg 1898 (Zoology)
          Mello et al. 1964 (Zoology)
          Nine 1954 (Zoology)
          Olsson 1960, 1964 (Geology and Soils)
     Marine Reptiles
          Baird and Case 1966 (Zoology)
     Paleontology
          Weller 1907 (Geology and Soils)
     Palynology
          Doyle 1969a, 1969b (Botany)
          Gray and Groot 1966 (Botany)
          Kimyai 1966 (Botany)
     Stratigraphy - see Stratigraphy
     Tertiary Boundary
          Minard et al. 1969 (Geology and Soils)
          Richards and Gallagher 1974 (Geology and Soils)
     Vertebrates
          Miller 1955 (Zoology)
<u>CROTALUS HORRIDUS</u> - see also Rattlesnake
     Hibernation
          Burger 1934 (Zoology)
CRUSTACEA
     State
          Fowler 1912 (Zoology)
```

```
DEER - see also Odocoileus virginianus
     General
          Little 1958 (Botany)
          Little et al. 1958 (Botany)
     Chamaecyparis thyoides
          Little and Somes 1965 (Botany)
     Habitat
          Lund 1972 (Zoology)
     Pine Damage
          Little 1937 (Botany)
          Little and Somes 1951 (Botany)
          McQuilken and Little 1952 (Botany)
DENDRIUM SPP. (Sand Myrtle) - see also Leiophyllum
     General
          Frazee 1935 (Botany)
          Stone 1910 (Botany)
     D. buxifolium
          Dix 1938 (Botany)
          Frazee 1949 (Botany)
DINOFLAGELLATE
     Coastal Plain Biostratigraphy
          Aurisano 1980 (Botany)
          Koch 1975 (Geology and Soils)
     Cretaceous
          Aurisano 1980 (Botany)
          Koch 1975 (Geology and Soils)
          Koch and Olsson 1977 (Geology and Soils)
          May 1976 (Botany)
     Marine, brackish
          Martin 1929 (Botany)
DIONAEA SPP.
     Evert 1957 (Botany)
DIRECT SEEDING
     Little 1965 (Botany)
DISTURBANCES
     Flora
          Little 1974 (Botany)
DOWNER SERIES
     Weathering
          Platt 1979 (Geology and Soils)
DROSERA SPP. (Sundews)
     General
          Hastings 1931 (Botany)
     D. filiformis
          Treat 1873 (Botany)
DROUGHT
     Pine Barrens Vegetation
          Olsvig 1980 (Botany)
EARTHQUAKES
     Water Fluctuation Magnitudes
          Austin 1960 (Hydrology)
ELAPHE GUTTATA (corn snake)
     Kauffeld 1966 (Zoology)
EMPETRUM SPP. (Crowberry)
```

ì

General Redfield 1884 (Botany) E. conradii Brown 1914 (Botany) EPIGAEA REPENS (Trailing Arbutus) Fables 1948 (Botany) Frazee 1949 (Botany) EOCENE Paleontology Enright 1969 (Geology and Soils) Stratigraphy Enright 1969 (Geology and Soils) ESTUARIES Hydrology Durand 1979 (Hydrology) Nitrogen Durand 1979 (Hydrology) Nutrients Durand 1979 (Hydrology) Productivity Durand 1979 (Hydrology) Riverflow Durand 1979 (Hydrology) Salinity Durand 1979 (Hydrology) EUGLENOPHYTA Ecology Moul and Buell 1979 (Botany) EVAPOTRANSPIRATION General Ballard 1979 (Hydrology) Cedar Swamp Community Ballard and Buell 1975 (Botany) Forest Soil Lull and Axley 1958 (Botany) Hardwood Swamp Community Ballard and Buell 1975 (Botany) Hydrology Rhodehamel 1979 (Hydrology) Instrumentation Bates and Buell 1969 (Botany) Lowlands Bates and Buell 1969 (Botany) Shrub Community Ballard and Buell 1975 (Botany) EVENING GROSBEAK (<u>Hesperiphona</u> vespertina) - see also Avifauna Akers 1980 (Zoology) FAUNA Oswego River Extension Tract Pinelands Environmental Council 1974 (Botany) Pine Barrens McCormick 1970 (Botany) Thomas 1967 (General References) Plains

```
Page 248
```

```
Pinelands Environmental Council 1974 (Botany)
     Soils
          Cooke and Stephenson 1928 (Geology and Soils)
FERNS - see also Pteris, Schizaea
     Chrysler and Edwards 1947 (Botany)
     Evert 1969 (Botany)
     Hollinshead 1938 (Botany)
FERN ALLIES
     Chrysler and Edwards 1947 (Botany)
FIRE - see also Prescribed Burning
     General
          Anonymous 1874, 1930 (Botany)
          Archard and Buell 1954 (Botany)
          Forest Parks Recreation Commission 1906-1915 (Botany)
          Gaskill 1911 (Botany)
          Gifford 1895 (Botany)
          Kummel 1910 (Botany)
          Meier 1903, 1904, 1905 (Botany)
          Olsvig 1980 (Botany)
          Price 1895 (Botany)
          Wright 1895 (Botany)
     Arthropods
          Buffington 1967 (Zoology)
     Avifauna
          Leck 1979 (Zoology)
          Urner 1926 (Zoology)
     Behavior •
          Banks and Little 1964 (Botany)
     Bryophytes
          Forman 1979 (Botany)
          Kodama and Forman 1977 (Botany)
     Chamaecyparis thyoides
          Little 1947, 1950 (Botany)
     Ecology
          Little 1964 (Botany)
     Effects
          Buell 1955 (Botany)
          Burns 1952 (Botany)
          Little 1946, 1952, 1953, 1974a, 1978 (Botany)
          Little and Lentz 1952 (Botany)
     Frequency
          Forman and Boerner 1981 (Botany)
          Little 1952, 1978 (Botany)
          Little and Lentz 1952 (Botany)
     Frequency Gradients
          Kodama and Forman 1977 (Botany)
     Fuels
          Little 1945 (Botany)
          Moore et al. 1942 (Botany)
     Game Habitat
          Hall 1976 (Zoology)
     Growth Effects
          Little and Lentz 1952 (Botany)
     History
```

```
Little 1979 (Botany)
Human Effects
     Forman and Boerner 1981 (Botany)
Intensity
     Little 1952, 1978 (Botany)
     Little and Lentz 1952 (Botany)
Lichens
     Forman 1979 (Botany)
Life-form Spectra
     Stern and Buell 1951 (Botany)
Lowland Communities
     McCormick 1979 (Botany)
Management
     Buell 1955 (Botany)
     Little 1973c (Botany)
     Little and Moore 1946 (Botany)
Mortality
     Wood 1936b (Botany)
Mycorrhizae
     Buchholz and Gallagher 1982 (Botany)
     Buchholz and Motto 1981 (Botany)
Oak-pine Forests
     Little and Moore 1945 (Botany)
Pinus spp.
     Stern and Buell 1951 (Botany)
Pinus echinata
     Little 1972 (Botany)
Pinus Management
     Moore 1936 (Botany)
Pinus Reproduction
     Chapman 1952 (Botany)
     Little and Moore 1945 (Botany)
<u>Pinus rigida</u>
     Andresen 1959 (Botany)
     Boerner 1981 (Botany)
     Frasco and Good 1976 (Botany)
     Givnish 1981 (Botany)
     Good et al. 1979 (Botany)
     Ledig and Fryer 1972 (Botany)
     Little 1972a, 1981 (Botany)
Pinus strobus
     Little 1981 (Botany)
Plains
     Good et al. 1979 (Botany)
     Lutz 1934 (Botany)
     McCormick and Buell 1968 (Botany)
Prescribed Burning
     Boerner 1981 (Botany)
     Buell and Cantion 1953 (Botany)
     Cantlon and Buell 1952 (Botany)
     Kodama and Forman 1977 (Botany)
     Little 1952, 1953, 1972c, 1973a, 1973c (Botany)
     Little et al. 1948, 1952 (Botany)
     Little and Moore 1945, 1946, 1953 (Botany)
```

Little and Somes 1949, 1961 (Botany) Moore et al. 1935 (Botany) Somes 1951 (Botany) Somes and Moorehead 1950, 1954 (Botany) Prevention Elmer 1874 (Botany) Recovery Schweitzer et al. 1972 (Botany) Roots Laycock 1967 (Botany) Soil Lutz 1934 (Botany) Burns 1952 (Botany) Soil Arthropods Dindal 1979 (Zoology) **Species** Characteristics Little 1953 (Botany) Species Susceptibility Little 1978 (Botany) Succession Buell and Cantlon 1950 (Botany) Little 1952, 1978 (Botany) Little and Moore 1946 (Botany) Suppression Banks and Little 1964 (Botany) Upland Communities Little 1952 (Botany) McCormick 1979 (Botany) Vegetation Little 1972a, 1972c (Botany) Little and Lentz 1952 (Botany) McCormick 1979 (Botany) Whittaker 1979 (Botany) Warden, Forest Fire Service Reports Price 1907, 1908, 1909 (Botany) Wilber 1912, 1913, 1914, 1915, 1916, 1917, 1918, 1920, 1921, 1923 (Botany) Water Table Laycock 1967 (Botany) Weather Conditions Banks and Little 1964 (Botany) Wildfire Boerner 1981 (Botany) Little 1974 (Botany) Stiles 1979 (Zoology) Wind Little 1945 (Botany) Wood Production Pinchot 1899 (Botany) FISH - see also Sunfish General Mcclain 1972 (Zoology) Acidity

Pyle 1957 (Zoology)

```
Smith 1952 (Zoology)
          Stewart 1972 (Zoology)
     Andromous Species
          Hastings 1979 (Zoology)
          Zich 1977 (Zoology)
     Batsto River
          Cope 1883 (Zoology)
     Characteristic Species
          Hastings 1979 (Zoology)
     Distribution
          Smith 1953 (Zoology)
     Fisheries Reports
          Smith 1950, 1951 (Zoology)
     Introduced Species
          Hastings 1979 (Zoology)
     Isolated Pools
          Cope 1896 (Zoology)
     Peripheral Species
          Hastings 1979 (Zoology)
     Pine Barrens
          Hastings 1979 (Zoology)
          Quinn 1967 (Zoology)
     Rare Or Endangered
          Heintzelman 1971 (Zoology)
          New Jersey Department Environmental Protection 1980
               (Zoology)
     Spawning
          Zich 1977 (Zoology)
     Standing Crops
          Stewart 1971 (Zoology)
     State
          Fowler 1905, 1906, 1907, 1908, 1909, 1920, 1952
               (Zoology)
          Smith 1953 (Zoology)
     Stocking
          New Jersey Department Environmental Protection 1976
               (Zoology)
     Zoogeography
          Hastings 1979 (Zoology)
FLOODS
     Damage
          Stankowski 1972 (Hydrology)
     Descriptions
          Stankowski 1972 (Hydrology)
     Discharge
          Stankows' i 1972 (Hydrology)
     Elevation Data
          Stankowski 1972 (Hydrology)
     Frequency
          Stankowski 1972, 1974 (Hydrology)
          Thomas 1964 (Hydrology)
     Hydrologic Characteristics
          Stankowski 1974 (Hydrology)
     Magnitude
```

Stankowski 1974 (Hydrology) Thomas 1964 (Hydrology) Storage Regulator Stankowski 1972 (Hydrology) Urbanization Stankowski 1974 (Hydrology) FLORA - see also specific taxa General Britton 1881a, 1881b (Botany) Brown 1880 (Botany) Clausen 1939 (Botany) Fables 1961, 1962 (Botany) Hastings 1931 (Botany) Keller and Brown 1905 (Botany) Knieskern 1856 (Botany) Koster 1948 (Botany) Levin 1962 (Botany) Little 1974 (Botany) Peters 1893 (Botany) Stone 1907, 1908 (Botany) Taylor 1915, 1931, 1932 (Botany) Toborowsky 1968 (Botany) Willis 1874, 1878 (Botany) Aquatic Renlund 1950 (Botany) Algae Moul and Buell 1979 (Botany) Beacon Hill Formation Torrey 1931 (Botany) Bog Montgomery 1963 (Botany) Riggs 1940, 1951 (Botany) Cape May County Brown and Wherry 1970 (Botany) Endangered, Rare and Threatened Fairbrothers 1979 (Botany) Fairbrothers and Hough 1973 (Botany) Snyder and Vivian 1981 (Botany) Farm Field McCormick and Buell 1957 (Botany) Field Trip Reports Fables 1948 (Botany) Frazee 1935, 1949 (Botany) Hastings 1931 (Botany) Koster 1948 (Botany) Small 1937 (Botany) Taylor 1931, 1932 (Botany) Geologic History Torrey 1931 (Botany) Herbaceous Weiss and West 1924 (Botany) Insect Food Habits Weiss and West 1924 (Botany)

```
Lists
```

 $\left(\right)$

```
Page 253
```

```
Britton 1881 (Botany)
     Northward Extension
          Boucher and Brooks 1962 (Botany)
          Britton 1880 (Botany)
     Notes
          Berry 1902 (Botany)
     Oswego River Extension Tract
          Pinelands Environmental Council 1974 (Botany)
     Pine Barrens
          Berry 1897, 1902 (Botany)
          Britton 1880 (Botany)
          McCormick 1970 (Botany)
          Saunders 1900 (Botany)
          Stern and Buell 1951 (Botany)
          Stone 1911 (Botany)
          Thomas 1967 (General References)
          Torrey 1931 (Botany)
     Pinus rigida Associated
          Ledig and Little 1979 (Botany)
     Pine Plains
          Pinelands Environmental Council 1974 (Botany)
          Saunders 1900 (Botany)
     Pleistocene Epoch
          Torrey 1931 (Botany)
     Wetlands
          Fables 1960 (Botany)
          Ferren et al. 1981 (Botany)
     Wharton Tract
          Anonymous 1966 (Botany)
FLORISTICS
     Complexes
          Fire
               Archard and Buell 1954 (Botany)
               McCormick 1979 (Botany)
          Lowland Communities
               McCormick 1979 (Botany)
          Pine Barrens
               Olsson 1976 (Botany)
     Diversity - Uplands
          Bernard and Bernard 1971 (Botany)
     Forests
          Olsson 1979 (Botany)
     Marsh - Sod Communitie
          Olsson 1979 (Botany)
     Paleofloristics - see also Paleobotany, Palynology
          Goldstein and Cousminer 1973 (Geology and Soils)
     Pine Barrens
          Olsson 1976 (Botany)
     Releves
          Olsson 1979 (Botany)
     Relationships
          Bogs
               Montgomery 1961 (Botany)
          Pitch Pine Communities and Fire
```

```
Archard and Buell 1954 (Botany)
          Upland Communities
               McCormick 1979 (Botany)
     Secondary Succession
          Hanks 1971 (Botany)
     Stream and Pond Communities
          Olsson 1979 (Botany)
     Succession
          Levin 1962 (Botany)
     Thicket - Bog Communities
          Olsson 1979 (Botany)
FORAMINIFERA
     General
          Bailey 1841 (Zoology)
     Biostratigraphy
          Koch and Olsson 1977 (Geology and Soils)
          Olsson 1970 (Geology and Soils)
          Ulrich 1976 (Geology and Soils)
     Coastal Plain Biostratigraphy
          Koch 1975 (Geology and Soils)
          Petters 1975 (Geology and Soils)
     Cretaceous
          Bagg 1898 (Zoology)
          Mello et al. 1964 (Zoology)
          Olsson 1960, 1964 (Geology and Soils)
          Petters 1975, 1977a, 1977b (Geology and Soils)
     Distributions
          Olsson 1960 (Geology and Soils)
     Eocene Stratigraphy
          Ulrich 1976 (Geology and Soils)
     Magothy Formation
          Petters 1975 (Geology and Soils)
     Marshalltown Formation
          Mello et al. 1964 (Geology and Soils)
     Merchantville Formation
          Petters 1975 (Geology and Soils)
     Paleozoogeography
          Olsson 1970 (Geology and Soils)
     Stratigraphy
          Olsson 1960 (Geology and Soils)
     Systematic Descriptions
          Olsson 1960 (Geology and Soils)
     Tertiary Zonation
          Enright 1969 (Geology and Soils)
          Olsson 1960, 1967 (Geology and Soils)
FOREST FLOOR
     Hydrologic Cycle
          Bernard 1960 (Botany)
```

Bernard 1960 (Botany) Moisture Bernard 1963 (Botany) FORESTS AND FORESTRY - see also species entries General

```
Bones 1973 (Botany)
```

```
Lyon 1910 (Botany)
Animal Damage - see also Deer
     Hazen and Wood 1935 (Botany)
Composition
     Little 1953 (Botany)
Conditions
     Gifford 1900 (Botany)
Fire - see also Fire
     Forest Parks Recreation Commission 1906-1915 (Botany)
     Gaskill 1911 (Botany)
     Gifford 1896 (Botany)
     Kummel 1910 (Botany)
     Pinchot 1899a (Botany)
     Price 1895 (Botany)
Geologic Relationships
     Hollick 1899, 1900 (Botany)
     Pinchot 1899b (Botany)
Geography
     Harper 1918 (Botany)
     Muntz 1959 (Botany)
Insects
     McCormick and Andresen 1960b (Botany)
     Weiss and West 1924 (Botany)
Inventories
     Forest Parks Recreation Commission 1906-1915 (Botany)
Management
     General
          Little 1952, 1964 (Botany)
          Forest Parks Recreation Commission 1906-1915
          (Botany)
          Moore 1939, 1940, 1943 (Botany)
     Fire
          Little 1964 (Botany)
          Little et al. 1948 (Botany)
     Policy
          Wharton Subcommittee 1956 (Botany)
Maps
     Forest Parks Recreation Commission 1906-1915 (Botany)
Planting
     Gaskill 1913 (Botany)
Oak-Pine Community
     Epstein and Sawhill 1977 (Botany)
Pitch Pine Lowlands
     Epstein and Sawhill 1977 (Botany)
Productivity
     Johnson et al 1981 (Botany)
Research Reports
     Fenton 1962 (Botany)
     Gifford 1895 (Botany)
     Little 1954 (Botany)
     Vermule and Pinchot 1900 (Botany)
Seasonal Aspects
     Little 1941 (Botany)
Seedbed Preparation
```

Little et al. 1958 (Botany) Little and Moore 1952 (Botany) Shelterwood Cutting Little and Moore 1950 (Botany) Slash Disposal Little and Somes 1949 (Botany) Structure Dynamics Boerner 1981 (Botany) Succession Little 1953 (Botany) Thinning Little 1952 (Botany) Timber Resources Ferguson and Mayer 1974 (Botany) Webster and Stoltenberg 1958 (Botany) Type Map Webster and Stoltenberg 1958 (Botany) Vegetation Comanor 1968 (Botany) FOSSIL STRATIGRAPHY Aurisano 1980 (Botany) Richards and Harbison 1942 (Zoology) FRANKLINIA SPP. Fox 1949 (Botany) FROGS - see also Amphibians, specific taxa Acidity Effects Gosner and Black 1957 (Zoology) FUNGI Fire Effects Buchholz and Motto 1981 (Botany) GAULTHERIA PROCUMBENS (Teaberry) Pollination and Seed Production Mirick and Quinn 1976 (Botany) GAYLUSSACIA SPP. (Huckleberry) Buell and Cantlon 1953 (Botany) G. baccata- Postfire Revegetation Stephenson 1965 (Botany) GEOGRAPHY Cumberland County Pike 1971 (Hydrology) State Widmer 1964 (Geology and Soils) GEOLOGIC FORMATION Descriptions General Richards et al. 1969 (Geology and Soils) Cumberland County Pike 1971 (Hydrology) Gloucester County Hardt and Hilton 1969 (Hydrology) Salem County Rosenau et al. 1969 (Geology and Soils) Ground Water Barksdale et al. 1958 (Hydrology)

```
Kasabach and Scudder 1961 (Hydrology)
    Hydrology
          Rhodehamel 1979 (Hydrology)
    Mineralogy
          Owens and Stohl 1969 (Geology and Soils)
    Miocene
          Crustacea
               Whitfield 1894 (Geology and Soils)
          Mollusca
               Whitfield 1894 (Geology and Soils)
    Quaternary
          Salisbury and Knapp 1917 (Geology and Soils)
    Texture
          Owens and Stohl 1969 (Geology and Soils)
GEOLOGIC HISTORY
    General
          Richards 1960 (Geology and Soils)
     Cape May County
          Gill 1962 (Hydrology)
GEOLOGY
    Annual Reports
          Cook 1870, 1871, 1872a, 1872b, 1873, 1874 (Geology and
               Soils)
          Smock 1892 (Geology and Soils)
     Atlantic County
          Jogan 1978 (Geology and Soils)
     Bench Marks
          Geodetic Survey 1944 (Geology and Soils)
    Bog Iron
          Crerar et al. 1979 (Geology and Soils)
     Camden County
          Farkeskas et al. 1976 (Hydrology)
     Cape May County
          Cook 1856 (Geology and Soils)
    Cape May Formation
          Bernard 1963 (Botany)
    Cretaceous - see also Cretaceous
       ---- Clark 1892, 1893 (Geology and Soils
          Olsson and Gaffney 1970 (Geology and Soils)
          Richards et al. 1957, 1973 (Geology and Soils)
    Cretaceous Paleonology
          Owens and Stohl 1969 (Geology and Soils)
          Weller 1907 (Geology and Soils)
    Cretaceous Stratigraphy - see also Stratigraphy
          Olsson 1975 (Geology and Soils)
          Sohl and Mello 1970 (Geology and Soils)
    Cretaceous-Paleocene Boundary
          Miller 1956 (Geology and Soils)
    Cretaceous-Tertiary Boundary
          Minard et al. 1969 (Geology and Soils)
          Richards and Gallagher 1974 (Geology and Soils)
    History
          Rhodehamel 1979 (Geology and Soils)
    Map
```

```
Johnson 1950 (Geology and Soils)
          Lewis and Kummell 1910 (Geology and Soils)
          New Jersey Geologic Survey 1868 (Geology and Soils)
          Owens and Minard 1975 (Geology and Soils)
    Monmouth County
          Dahlgren 1977 (Geology and Soils)
     Petrology
          Owens and Stohl 1969 (Geology and Soils)
    Pleistocene Deposits
         MacClintock and Richards 1936 (Geology and Soils)
    Pre-Quaternary
          Minard et al. 1964 (Geology and Soils)
     Quaternary Deposits
          McCormack 1955 (Geology and Soils)
          Rhodehamel 1979 (Geology and Soils)
    Regional
          Gill et al. 1963 (Hydrology)
     Sedimentation
          Owens and Stohl 1969 (Geology and Soils)
     State
          Cook 1868 (Geology and Soils)
          Lewis and Kummel 1940 (Geology and Soils)
          Rogers 1865 (Geology and Soils)
          Widmer 1964 (Geology and Soils)
          Wolfe 1974 (Geology and Soils)
     Stratigraphy - see also Stratigraphy
          Rhodehamel 1979 (Geology and Soils)
     Structure Contour Maps
          Richards 1969 (Geology and Soils)
     Surveys
          Cook 1864, 1865, 1866, 1867, 1868 (Geology and Soils)
    Tertiary
          Clark 1892, 1893 (Geology and Soils)
          Olsson and Gaffney 1970 (Geology and Soils)
          Richards et al. 1957 (Geology and Soils)
    Tertiary Deposits
          McCormack 1955 (Geology and Soils)
          Rhodehamel 1979 (Geology and Soils)
    Tertiary Paleoenvironments
          Owens and Stohl 1969 (Geology and Soils)
    Tertiary Stratigraphy
          Olsson 1975 (Geology and Soils)
GEOLYCOSA SPP. (Spiders)
    Wallace 1942 (Zoology)
GIBBSITE
    Chemistry
          Lodding 1961 (Geology and Soils)
    Distribution
          Lodding 1961 (Geology and Soils)
    Genesis
          Lodding 1961 (Geology and Soils)
    Pensauken Formation Vermiforms
          Lodding 1961 (Geology and Soils)
GLAUCONITE - see also Greensands
```

 $\langle -$

General

```
Mansfield 1919 (Geology and Soils)
          Owens and Sohl 1973 (Geology and Soils)
     Chemical Analysis
          Light 1950 (Geology and Soils)
     Coastal Plain
          Light 1950 (Geology and Soils)
     Petrographic Analysis
          Light 1950 (Geology and Soils)
     Sedimentation
          Light 1950 (Geology and Soils)
     Thermal Analysis
          Light 1950 (Geology and Soils)
GREAT EGG HARBOR
     Wildlife Studies
          New Jersey Department of Environmental Protection
               1972 (Zoology)
GREENSANDS - see also Glauconite
     General
          Cooke and Stephenson 1928 (Geology and Soils)
          Petters 1975 (Geology and Soils)
     Chemical Characteristics
          Mansfield 1920 (Geology and Soils)
     Classification
          Clark 1894 (Geology and Soils)
     Distribution
          Clark 1894 (Geology and Soils)
     Genesis
          Clark 1894 (Geology and Soils)
     Origin
          Clark 1894 (Geology and Soils)
     Physical Characteristics
          Mansfield 1920 (Geology and Soils)
     Potash
          Mansfield 1922 (Geology and Soils)
     Stratigraphy
          Clark 1894 (Geology and Soils)
     Taxonomy
          Clark 1894 (Geology and Soils)
GRENLOCH SAND
     Isphording and Lodding 1969 (Geology and Soils)
GROUND COVER
     Sewage
          Epstein and Sawhill 1977 (Botany)
GROUND WATER
     General
          Kasabach and Scudder 1961 (Hydrology)
     Chloride
          Seaber 1963 (Hydrology)
     Climate
          Barksdale et al. 1958 (Hydrology)
     Discharge
          Barksdale et al. 1958 (Hydrology)
     Drainage
```

Barksdale et al. 1958 (Hydrology) Elemental Composition Donsky 1963 (Hydrology) Jablonski 1959 (Hydrology) Jablonski 1960 (Hydrology) Geologic Formations Barksdale et al. 1958 (Hydrology) Hydrochemical Facies Back 1960 (Hydrology) Hydrologic Characteristics Barksdale et al. 1958 (Hydrology) Fluctuations, Earthquak Austin 1960 (Hydrology) Management Donsky 1963 (Hydrology) Mullica River Lang 1961 (Hydrology) Lang and Rhodehamel 1962 (Hydrology) рH Donsky 1963 (Hydrology) Hardt 1963 (Hydrology) Pine Barrens Barksdale 1952a, 1952b (Hydrology) Rhodehamel 1979 (Hydrology) Quality Anderson and Appel 1969 (Geology and Soils) Brown 1980 (Geology and Soils) Clark et al. 1958 (Hydrology) Donsky 1963 (Hydrology) Jablonski 1959 (Hydrology) Rhodehamel 1979 (Hydrology) Rush 1962 (Hydrology) Resources General Barksdale et al. 1958 (Hydrology) Nieswand and Granstrom 1971 (Hydrology) Atlantic County Barksdale et al. 1936 (Hydrology) Clark et al. 1958 (Hydrology) Availability Monroe and Pentz 1936 (Hydrology) Burlington County Rush 1962, 1968 (Hydrology) Camden County Donsky 1963 (Hydrology) Farleskas et al. 1976 (Hydrology) Cape May County Gill 1962a, 1962b (Hydrology) Cohansey Formation Clark et al. 1958 (Hydrology) Gill 1962 (Hydrology) Cumberland County Pike 1971 (Hydrology) Kirkwood Formation

· 4

. 4

```
Clark et al. 1958 (Hydrology)
               Gill 1962 (Hydrology)
          Monmouth County
               Jablonski 1959, 1960 (Hydrology)
          Ocean County
               Anderson and Appel 1969 (Hydrology)
          Salem County
               Rosenau et al. 1969 (Geology and Soils)
     Salt Water Intrusion
          Gill 1962 (Hydrology)
          Pike 1971 (Hydrology)
     Specific Conductance
          Donsky 1963 (Hydrology)
     Temperature
          Rhodehamel and Lang 1962 (Hydrology)
     Use
          Cumberland County
               Pike 1971 (Hydrology)
          Gloucester County
               Hardt and Hilton 1969 (Hydrology)
     Water Chemistry
          Rush 1962 (Hydrology)
     Water Level Data
          Jablonski 1960 (Hydrology)
          Kasabach and Scudder 1961 (Hydrology)
          Pike 1971 (Hydrology)
          Rush 1962 (Hydrology)
     Winter Temperatures
          Rhodehamel and Lang 1962 (Hydrology)
GROWTH
     Acid Rain
          Johnson et al 1981 (Botany)
     Forest
          Little 1952 (Botany)
     Pinus spp.
          Little 1965 (Botany)
          Little and Moore 1953 (Botany)
     Pinus rigida
          Andresen 1959 (Botany)
          Buchholz 1980 (Botany)
          Buchholz and Good 1982 (Botany)
          Good and Good 1975, 1976 (Botany)
          Ledig and Little 1979 (Botany)
          Little 1972, 1973, 1981<sup>(Botany)</sup>
     Pinus strobus
          Little 1972, 1981 (Botany)
     Pinus taeda
          Little 1973 (Botany)
     Soil and Pinus rigida
          Andresen 1959 (Botany)
     Tree
          Johnson et al 1981 (Botany)
HABITATS
     Destruction
```

Conant 1979 (Zoology) Pine Barrens Olsson 1976 (Botany) HALISAURUS PLATYSPONDYLUS Baird and Case 1966 (Zoology) HARDWOODS - see also specific taxa Poisonina Little and Somes 1952 (Botany) Regeneration Tepper and Bamford 1959 (Botany) HAWKS - see also Avifauna Autumn Abundance Choate and Tilly 1973 (Zoology) Migration Choate and Tilly 1973 (Zoology) Edward 1939 (Zoology) HEATH HEN Poole 1949 (Zoology) HEAVY METALS Geologic Formations Markewicz 1969 (Geology and Soils) Owens and Stohl 1969 (Geology and Soils) Pensauken Formation Bowman 1966 (Geology and Soils) Streams Anderson 1970 (Hydrology) HEAVY MINERALS Dryden and Dryden 1960 (Geology and Soils) Martens 1948 (Geology and Soils) HELONIAS BULLATA (Swamp Pink) Brown 1910 (Botany) Redfield 1964 (Botany) HERB Cover and Fire Buell and Cantlon 1953 (Botany) Wetland Communities McCormick 1978 (Botany) HERBIVORY Stiles 1979 (Zoology) HERPETOLOGICAL RECORDS Monmouth County Conant and Bailey 1936 (Zoology) Ocean County Conant and Bailey 1936 (Zoology) HIRUNDINIDAE (Swallows) - see also Avifauna Carter 1971 (Zoology) HOARY BAT Species Location Storer 1940 (Zoology) HORNERSTOWN FORMATION Biostratigraphy Koch 1975 (Geology and Soils) HUDSONIA ERICOIDES (Heather) Dix 1938 (Botany)

```
Frazee 1949 (Botany)
     Hastings 1931 (Botany)
     Stone 1910 (Botany)
HYDROGEOCHEMISTRY
     Means et al. 1981 (Hydrology)
HYDROLOGIC BUDGET
     Gloucester County
          Hardt and Hilton 1969 (Hydrology)
     Pine Barrens
         Pike 1971 (Hydrology)
          Rhodehamel 1970, 1979 (Hydrology)
HYDROLOGIC CYCLE
     Forest Floor
          Bernard 1960 (Botany)
HYDROLOGY
     Artesian Wells
          Woolman 1889 (Hydrology)
     Cape May County
          Gill 1962 (Hydrology)
     Cedar Swamps
          Givnish 1971 (Botany)
     Conditions
          U.S. Geological Survey 1981 (Hydrology)
     Controlled Burning
          Cantion and Buell 1952 (Botany)
     Evapotranspiration
          Rhodehamel 1970 (Hydrology)
     Geochemistry
          Kelsey 1971 (Hydrology)
     Pine Barrens
          Kelsey 1971 (Hydrology)
          McCormick 1970 (Botany)
     Precipitation
          Rhodehamel 1970, 1979 (Hydrology)
     Salem County
          Rosenau et al. 1969 (Geology and Soils)
     Water Availability
          Rhodehamel 1970 (Hydrology)
     Water Table Fluctuations
          Rhodehamel 1970 (Hydrology)
     Water Yield
          Rhodehamel 1970 (Hydrology)
HYLA ANDERSON1 (Pine Barrens Treefrog)
     General
          Abbott 1890 (Zoology)
          Barbour 1916 (Zoology)
          Davis 1904, 1905, 1907 (Zoology)
          Gosner and Black 1967 (Zoology)
          Moore 1894 (Zoology)
          Peters 1889 (Zoology)
     Description
          Cope 1862 (Zoology)
     Habits
          Noble and Noble 1923 (Zoology)
```

Life History Noble and Noble 1923 (Zoology) pH Effects Gosner and Black 1957 (Zoology) HYLA GRATIOSA (Barking Treefrog) Black and Gosner 1957 (Zoology) HYPERICUM CANADENSE (St. John's-wort) Hart 1976 (Botany) ILEX SPP. (Holly) Paleobotany Hollick 1892 (Botany) ILMENITE General Markewicz 1969 (Geology and Soils) Markewicz and Parillo 1957 (Geology and Soils) Geography Markewicz et al. 1958 (Geology and Soils) Geology Markewicz et al. 1958 (Geology and Soils) INNER COASTAL PLAIN Soils Hanks 1971 (Botany) Succession Hanks 1971 (Botany) INSECTS Blueberry Beckwith 1940, 1943 (Zoology) Marucci 1966 (Zoology) Tomlinson 1948 (Zoology) Cranberry Tomlinson 1968 (Zoology) Defoliation McCormick and Andresen 1960a (Botany) Food Habits Weiss and West 1924 (Botany) Infestation McCormick and Andresen 1960b (Botany) Nurseries -----Boyd 1953 (Zoology) State Smith 1910 (Zoology) INVENTORIES Pine Barrens Ecological McCormick 1970 (Botany) Wading River Ecosystem McCormick 1955 (Botany) **INVERTEBRATES** Fossil Goldstein and Cousminer 1973 (Geology and Soils) **I RON** Geochemistry Langmuir 1969 (Hydrology) Hydrogeochemistry

```
Crerar et al. 1981 (Hydrology)
```

Page 264

<u>Pinus rigida</u> Buchholz 1980 (Botany) Soils Buchholz 1980 (Botany) Buchholz and Motto 1981 (Botany) Jordan 1968 (Geology and Soils) IRRIGATION Sawhill 1977 (Botany) Ground Cover Changes Epstein and Sawhill 1977 (Botany) ISLAND BEACH STATE PARK Geohydrology Gill 1963 (Hydrology) Geology Gill et al. 1963 (Hydrology) Hydrology Gill et al. 1963 (Hydrology) JUNCUS PELOCARPUS (Proliferous Rush) Synaptomys cooperi Connor 1959 (Zoology) KALMIA SPP. (Laurels) Bogs Riggs 1940 (Botany) KAOLINITE Diagenesis Isphording and Lodding 1973 (Geology and Soils) Geochemistry Isphording and Lodding 1973 (Geology and Soils) KENTUCKY WARBLER (Oporornis formosus) - see also Avifauna **KEYS - See Species Keys** KIRKWOOD FORMATION Facies Isphording and Lodding 1969 (Geology and Soils) Fossil Invertebrates Goldstein and Cousminer 1973 (Geology and Soils) Ground Water Resources Clark et al. 1958 (Hydrology) Gill 1962 (Hydrology) Heavy Metals Markewicz 1969 (Geology and Soils) Hydrometer Analyses Isphording 1966 (Geology and Soils) llmenite Markewicz et al. 1958 (Geology and Soils) Invertebrates Richards and Harbison 1942 (Zoology) Lignite Palynology Rachele 1976 (Botany) Mineralogy Isphording 1966, 1970 (Geology and Soils) Isphording and Lodding 1968, 1969, 1973 (Geology and Soils) Markewicz 1969 (Geology and Soils) Palynology

Goldstein 1973 (Geology and Soils) Goldstein and Cousminer 1973 (Geology and Soils) Petrology Isphording 1966, 1970 (Geology and Soils) Species List Richards and Harbison 1942 (Zoology) Stratigraphy Isphording 1966 (Geology and Soils) Richards and Harbison 1942 (Zoology) Textural Analyses Isphording 1966 (Geology and Soils) LACERTILIA SPP. (Lizards) Species Descriptions Klots 1930 (Zoology) LEIOPHYLLUM SPP. - see also Dendrium (Sand Myrtle) Hastings 1931 (Botany) LEPIDOPTERA (Butterflies) Blueberry Darlington 1952 (Zoology) State List Comstock 1940 (Zoology) LEUCOTHOE SPP. Frazee 1935 (Botany) LICHENS General Little 1951 (Botany) Fire Buell and Cantlon 1953 (Botany) Forman 1979 (Botany) Flora Evans 1935, 1938, 1940 (Botany) Forman 1979 (Botany) Prescribed Burning Bernard 1960 (Botany) Moul and Buell 1955 (Botany) Soil Moisture Forman 1979 (Botany) LIFE AREAS Stone 1907 (Botany) LIFE FORM SPECTRA Pine Barrens Stern and Buell 1951 (Botany) Pitch Pine Communities Archard and Buell 1954 (Botany) Succession Hanks 1971 (Botany) Levin 1966 (Botany) LILAEOPSIS CHINENSIS Fogg 1934 (Botany) Stone 1908a (Botany) LIQUIDAMBAR STYRACIFLUA (Sweetgum) Paleobotany Hollick 1892 (Geology and Soils) Production

```
Fenton 1964 (Botany)
     Seed Dispersal
          Fenton 1964 (Botany)
     Reproduction
          Fenton 1964 (Botany)
LIRIODENDRON TULIPIFERA (Tulip Poplar)
     Prescribed Burning
          Little 1967 (Botany)
     Regeneration
          Little 1967 (Botany)
     Seedbed Treatments
          Little 1967 (Botany)
LITTER
     General
          Bernard 1960, 1963 (Botany)
          Wood 1933 (Botany)
     Fauna
          Hope 1943 (Zoology)
LIVERWORTS
     Little 1951 (Botany)
LOBLOLLY PINE - see Pinus taeda
LOPHIOLA AUREA (Gold Crest)
     Brown 1912 (Botany)
LOPHOTOCARPUS SPONGIOSUS (= Sagittaria spatulata) (Arrowhead)
     Fogg 1935 (Botany)
LOWLANDS - see also Bogs, Swamps, Wetlands
     Cedar Swamps
          Ballard and Buell 1975 (Botany)
          Kodama and Forman 1977 (Botany)
          Little 1951 (Botany)
     Evapotranspiration
          Bates and Buell 1969 (Botany)
     Fir
          McCormick 1979 (Botany)
     Forests
          Bernard 1963 (Botany)
          Olsvig et al. 1979 (Botany)
     Hardwood Swamps and Fire
          Ballard and Buell 1975 (Botany)
          Kodama and Forman 1977 (Botany)
          Little 1945 (Botany)
     Pitch Pine Lowlands
          Epstein and Sawhill 1977 (Botany)
          Kodama and Forman 1977 (Botany)
     Prescribed Burning
          Little and Moore 1953 (Botany)
     Shrub Community
          Ballard and Buell 1975 (Botany)
     Soils
          Bernard 1963 (Botany)
     Succession
          Little 1979 (Botany)
     Vegetation and Evapotranspiration
          Ballard and Buell 1975 (Botany)
```

Page 267

Bates and Buell 1969 (Botany) Water Table Ballard and Buell 1975 (Botany) LYCOPODIUM CAROLINIANUM (Carolina Clubmoss) Evert 1957 (Botany) LYCOSIDAE SPP. Stone 1890 (Zoology) LYGOSOMA LATERALE Moore 1896 (Zoology) LYSIMETER Tension-Free Method Boerner 1981 (Botany) Jordan 1968 (Geology and Soils) MAGNESIUM Pinus rigida Buchholz 1980 (Botany) Pine-Oak forests Buchholz 1980 (Botany) Soils - Plains Buchholz 1980 (Botany) MAGNOLIA VIRGINIANA (Swamp Magnolia) General Ehrenfeld and Gulick 1982 (Botany) Paleobotany Hollick 1892 (Botany) MAGOTHY FORMATION Foraminifera Petters 1975 (Geology and Soils) Stratigraphy Owens et al. 1970 (Geology and Soils) Sohl and Mello 1970 (Geology and Soils) MAMMALS Habitat Connor 1953 (Zoology) Pine Barrens Wolgast 1979 (Zoology) Plant Dispersal Connor 1957 (Zoology) Prescribed Burning White 1961 (Zoology) Rare or Endangered Heintzelman 1971 (Zoology) New Jersey Department Environmental Protection 1980 (Zoology) Species List Connor 1953 (Zoology) State Rhoads 1903 (Zoology) Shoemaker 1963 (Zoology) Stone 1908 (Zoology) MANASQUAN FORMATION Clay Mineralogy Enright 1969 (Geology and Soils)

```
Foraminifera
```

Keyword Index

ſ

```
Page 269
```

Ulrich 1976 (Geology and Soils) Stratigraphy Enright 1969 (Geology and Soils) MARSHALLTOWN FORMATION Foraminifera Mello et al. 1964 (Geology and Soils) MATAWAN GROUP Stratigraphy Gill 1956 (Geology and Soils) MATAWAN FORMATION Clark 1904 (Geology and Soils) MERCHANTVILLE FORMATION Foraminifera Petters 1975 (Geology and Soils) MICROCLIMATE General Havens 1979 (Meteorology) Human Impacts Havens 1979 (Meteorology) MINERALS - see also specific minerals Canfield 1889 (Geology and Soils) Douglas and Trela 1979 (Geology and Soils) MONMOUTH COUNTY Farm Products Value Cox 1948 (Geology and Soils) Geologic Formation Descriptions Dahlgren 1977 (Geology and Soils) Mineral Resources Dahlgren 1977 (Geology and Soils) Physiography Dahlgren 1977 (Geology and Soils) Soils **Conservation Practices** Cox 1948 (Geology and Soils) Erosion Cox 1948 (Geology and Soils) Profiles Cox 1948 (Geology and Soils) Quality Cox 1948 (Geology and Soils) MONASAURUS CONODON Baird and Case 1966 (Zoology) MONMOUTH GROUP Microfauna Jennings 1936 (Zoology) MORONE SAXATILIS (Striped Bass) - see also Fish Life History Hoff 1976 (Zoology) MOSSES - see also Bryophytes Fire Buell and Cantlon 1953 (Botany) Forest Floor Moisture Bernard 1963 (Botany) Moul and Buell 1955 (Botany)

```
MOUNT LAUREL QUADRANGLE
     Geology
          Minard et al. 1964 (Geology and Soils)
MOUNT LAUREL SAND
     Minard et al. 1961 (Geology and Soils)
MULLICA RIVER
     Aquifer
          Lang and Rhodehamel 1963 (Hydrology)
     Basin Geology
          Rhodehamel 1973 (Hydrology)
     Basin Hydrology
          Rhodehamel 1979 (Hydrology)
     Basin Water Resources
          Rhodehamel 1973 (Hydrology)
     Ground Water Movement
          Lang 1961 (Hydrology)
          Lang and Rhodehamel 1962 (Hydrology)
     Watershed
          Durand et al. 1974 (Hydrology)
          Durand and Nadeau 1972 (Hydrology)
MUSKRAT INDUSTRY
     Pancoast 1937 (Zoology)
MYCORRHIZAE ·
     Buchholz and Gallagher 1982 (Botany)
     Buchholz and Motto 1981 (Botany)
NATIVE SPECIES
     Levin 1966 (Botany)
NATURAL HISTORY
     General
          Abbott 1885, 1889, 1890, 1891 (General References)
          Boucher and Brooks 1962 (General References)
          Butler 1953 (General References)
     Plants
          Treat 1882, 1898a-h, 1889, 1890a-e, 1891a, 1891b,
          1892a-f,
               1893a, 1893b, 1894a-e, 1895a-c, 1897a-c (Botany)
          Wilder 1937 (Botany)
          Woodford 1968 (Botany)
NATURALIZED SPECIES
     Levin 1966 (Botany)
NAVESINK FORMATION
     Lithology
          Nine 1954 (Zoology)
     Marine Reptiles
          Baird and Case 1966 (Zoology)
     Microfauna
          Nine 1954 (Zoology)
     Systematic Paleontology
          Nine 1954 (Zoology)
NAVESINK RIVER
     Sewage Abatement
          Meyerson et al. 1974 (Hydrology)
NEMATODES
     Plant Parasites
```

```
Hutchinson 1961 (Zoology)
NICHES
     Wildflower
          Little 1974b (Botany)
NITROGEN
     Estuaries
          Durand 1979 (Hydrology)
     Pinus rigida
          Blatt 1964 (Botany)
          Buchholz 1980 (Botany)
     Soils
          Buchholz 1980 (Botany)
NORTHERN PARULA (Parula americana) - see also Avifauna
NOTROPIS CHALYBAEUS
     Fowler 1904 (Zoology)
NUTRIENTS
     Accumulations
          Buchholz 1980 (Botany)
     Cycling
          Buchholz and Motto 1981 (Botany)
     Fluxes
          Woodwell 1979 (Botany)
     Groundwater
          Woodwell 1979 (Botany)
     Mycorrhizae
          Buchholz and Motto 1981 (Botany)
     Pine Barrens Vegetation
          Olsvig 1980 (Botany)
     <u>Pinus rigida</u>
          Buchholz 1980 (Botany)
          Voigt et al. 1964 (Botany)
     Plains
          Buchholz 1980 (Botany)
          Lutz 1934 (Botany)
     Stress and Mycorrhizae
          Buchholz and Gallagher 1982 (Botany)
     Succession
          Woodwell 1979 (Botany)
NYSSA SPP. (Gums)
     Distribution
          Britton 1884 (Botany)
     N. sylvatica
          Ehrenfeld and Gulick 1981 (Botany)
          Wood 1937 (Botany)
     Oak - Pine Forests
          McCormick 1978 (Botany)
     Paleobotany
          Hollick 1892 (Botany)
     Precipitation
          Wood 1937 (Botany)
OAK - see Quercus
OAK - PINE FORESTS
     Advance Reproduction
```

Phillips 1963 (Botany)

```
Page 271
```

0

Fire Little 1945 (Botany) Little and Moore 1945 (Botany) Prescribed Burning Little and Somes 1949 (Botany) Somes and Moorehead 1950 (Botany) Species Composition Epstein et al. 1976 (Botany) Succession Stephenson 1965 (Botany) Thinning Little 1942 (Botany) OCEAN COUNTY Geologic Formations Anderson and Appel 1969 (Geology and Soils) Groundwater Quality Anderson and Appel 1969 (Geology and Soils) Hydrology Anderson and Appel 1969 (Geology and Soils) Surface Water Quality Anderson and Appel 1969 (Botany) **ODOCOILEUS VIRGINIANUS** (White-Tailed Deer) - see also Deer Damage Control Wright 1949 (Zoology) **Population Characteristics** Wright 1949 (Zoology) OPORORNIS FORMOSUS (Kentucky Warbler) - see also Avifauna Distribution Hunt 1908 (Zoology) **OPUNTIA COMPRESSA (Prickly Pear Cactus)** Ecological Variability Hanks and Fairbrothers 1969 (Botany) Habitats Hanks and Fairbrothers 1969 (Botany) Importance Value Hanks and Fairbrothers 1969 (Botany) Soil Nutrients Hanks and Fairbrothers 1969 (Botany) ORCHIDACEAE (Orchids) - see also Cleistes divaricata P.B.C. Conservation Committee 1963 (General References) Street 1929 (Botany) ORGANIC MATERIAL Hydrogeochemistry Crerar et al. 1981 (Hydrology) ORDINATION Pine Barrens Vegetation Olsson 1979 (Botany) Olsvig 1980 (Botany) ORONTIUM SPP. (Golden Club) Frazee 1935 (Botany) OSTRACODES Navesink Formation Nine 1954 (Zoology) OSWEGO RIVER

Keyword Index

Hydrology

OUTER COASTAL PLAIN Succession

PALEOENVIRONMENTS

PALYNOLOGY

General

Boa

Cretaceous

Hollick 1892 (Botany)

Cohansey Formation

Cretaceous-Tertiary

Dinoflagellates

```
Rhodehamel 1979 (Hydrology)
Levin 1962 (Botany)
PALEOBOTANY - see also Palynology
Rachele 1976 (Botany)
Doyle 1969a, 1969b (Botany)
Gray and Groot 1966 (Botany)
Kimyai 1966 (Botany)
Waanders 1974 (Botany)
Owens and Stohl 1969 (Geology and Soils)
Heusser 1979 (Botany)
Potzger 1952 (Botany)
Florer ·1972 (Botany)
```

```
Aurisano 1980 (Botany)
     Kirkwood Formation
          Goldstein 1973 (Geology and Soils)
          Goldstein and Cousminer 1973 (Geology and Soils)
     Magothy
          Groot et al. 1961 (Geology and Soils)
     Monmouth Group
          Waanders 1974 (Botany)
     Pollen Spectrum
          Comanor 1968 (Botany)
     Raritan Formation
          Groot et al. 1961 (Geology and Soils)
          Kimyai 1966 (Botany)
     Tertiary
          Rachele 1976 (Botany)
     Tuscaloosa
          Groot et al. 1961 (Geology and Soils)
PANICUM VIRGATUM (Panic Grass)
     Hart 1976 (Botany)
PARULA AMERICANA (Northern Parula) - see also Avifauna
     Parmalee 1973 (Zoology)
PARUS CAROLINENSIS (Carolina Chickadee) - see also Avifauna
     Foraging Patterns
          Gula 1977 (Zoology)
PEAT
     Lagoon Deposits
```

```
Daddario 1961 (Geology and Soils)
Utilization
    Waksman et al. 1943 (Botany)
```

```
PENSAUKEN FORMATION
```

Classification Bowman 1966 (Geology and Soils) Composition Bowman and Lodding 1969 (Geology and Soils) Description Bowman 1966 (Geology and Soils) Facies Bowman 1966 (Geology and Soils) Gibbsite Lodding 1961 (Geology and Soils) Heavy Metals Bowman 1966 (Geology and Soils) Lateritic Weathering Bowman 1966 (Geology and Soils) Lignite Palynology Rachele 1976 (Botany) Paleology Bowman 1966 (Geology and Soils) Petrography Bowman 1966 (Geology and Soils) Petrology Bowman 1966 (Geology and Soils) Structure Bowman and Lodding 1969 (Geology and Soils) Texture Bowman and Lodding 1969 (Geology and Soils) Weathering Bowman and Lodding 1969 (Geology and Soils) Well Log Data Bowman 1966 (Geology and Soils) PENSAUKEN GRAVEL Campbell and Bascom 1933 (Geology and Soils) PENSAUKEN PLAIN Campbell and Bascom 1933 (Geology and Soils) PHORODENDRON SPP. (Mistletoe) Distribution Britton 1884 (Botany) PHOSPHORUS <u>Pinus rigida</u> Buchholz 1980 (Botany) Soils Buchholz 1980 (Botany) PHYSICAL GEOGRAPHY State Salisbury 1898 (Geology and Soils) PHYSIOGRAPHY Rachele 1976 (Botany) Rhodehamel 1979 (Geology and Soils) PHYTOMETER Andresen 1959 (Botany) PINE - see Pinus PINE - OAK FORESTS General

McCormick 1978 (Botany)

```
McCormick and Andresen 1975 (Botany)
     Arthropods
          Boyd and Marucci 1979 (Zoology)
     Fire
          Little 1945 (Botany)
          McCormick and Andresen 1975 (Botany)
     Mycorrhizae
          Buchholz and Gallagher 1982 (Botany)
          Buchholz and Motto 1981 (Botany)
     Prescribed Burning
          Little and Moore 1946 (Botany)
     Soil Gradients
          Gill 1975 (Botany)
     Spatial Patterning
          Gill 1975 (Botany)
     Species Composition
          Epstein et al. 1976 (Botany)
PINE BARRENS
     Bibliography
          Peel 1980 (General References)
     Distribution
          Lutz 1934a
          Taylor 1912 (Botany)
     Ecological Inventory
          McCormick 1970 (General References)
     Fauna - see also Avifauna, specific taxa
          Thomas 1967 (General References)
     Flora - see Flora. Floristics
     Geologic History
          Taylor 1912 (Botany)
     Industry
          Thomas 1967 (General References)
     Future
          Cranmer 1952 (Botany)
     Origin
          McCormick 1979b (Botany)
          Taylor 1912 (Botany)
     Phytosociological Classification
          Olsson 1976 (Botany)
          Olsson 1979 (Botany)
     Pleistocene Refugium
          Potzger 1945 (Botany)
     Resources
          Cultural
               Pinelands Environmental Council 1975 (General
                    References)
          Descriptions
               Pinelands Environmental Council 1975 (General
                    References)
          Evaluation
               Pinelands Environmental Council 1975 (General
                    References)
          Land Uses
               Pinelands Environmental Council 1975 (General
```

References) Political Considerations Pinelands Environmental Council 1975 (General References) Settlements Thomas 1967 (General References) Streams and Lakes Patrick et al. 1979 (Hydrology) Vegetation - general McCormick 1978, 1979a (Botany) McCormick and Jones 1973 (Botany) Vegetation Ordination Olsson 1979 (Botany) Olsvig 1980 (Botany) PINE FOREST Litter Fauna Hope 1943 (Zoology) PINE PLAINS -see Plains PINE SNAKE - see Pityuophis melanoleucus PINUS SPP. (Pines) - see also specific taxa Crown Injuries Little and Somes 1951 (Botany) Dormant Buds Stone and Stone 1943 (Botany) Fire Stone and Stone 1943 (Botany) Fire Mortality Little 1972 (Botany) Growth Little 1965 (Botany) Little and Moore 1953 (Botany) Moore and Waldron 1940 (Botany) Hybrids Little and Somes 1951 (Botany) Reproduction Chapman 1952 (Botany) Little and Moore 1945, 1946, 1953 (Botany) Root Collar Sprouts Stone and Stone 1954 (Botany) PINUS ECHINATA (Shortleaf Pine) General Fables 1948 (Botany) Basal Crook Formation Little and Mergen 1966 (Botany) Buds Little and Somes 1956 (Botany) Clear Cutting Moore 1936 (Botany) Direct Seeding Little 1973d (Botany) Fire Moore 1936 (Botany) Stern and Buell 1951 (Botany) Growth

```
Johnson et al 1981 (Botany)
          Little 1973d (Botany)
          Moore 1936 (Botany)
          Tepper 1963 (Botany)
     Infestation
          McCormick and Andresen 1960b (Botany)
     Management
          Little 1969, 1973 (Botany)
          Moore 1936 (Botany)
     Morphology
          Tepper 1963 (Botany)
     Prescribed Burning
          Little 1973a (Botany)
          Somes and Moorehead 1954 (Botany)
     Reproduction
          Little 1972c (Botany)
          Little and Moore 1950 (Botany)
          Moore 1936 (Botany)
          Wood 1939 (Botany)
     Root Systems
          Little 1973d (Botany)
          Little and Somes 1964 (Botany)
     Seed
          Little 1940, 1969 (Botany)
          Wood 1937a (Botany)
     Seedbed Disturbance
          Wood 1939 (Botany)
     Seedlings
          Little 1972a (Botany)
          Little and Mergen 1966 (Botany)
     Selective Harvest
          Little 1972c, 1973a (Botany)
     Soil Acidity
          Wherry 1922 (Botany)
     Spatial Patterning
          Gill 1975 (Botany)
     Stock Planting
          Little 1973d (Botany)
                                         -----
     Survival
          Little 1973d (Botany)
     Thinning
          Somes and Moorehead 1954 (Botany)
PINUS REPRODUCTION
     Prescribed Burning
          Little and Somes 1949 (Botany)
PINUS RIGIDA (Pitch Pine)
     General
          Brown 1914 (Botany)
          Buell and Cantlon 1950 (Botany)
          Evert 1957 (Botany)
          Hastings 1931 (Botany)
          Long 1909 (Botany)
          Redfield 1884, 1889a, 1899b (Botany)
```

```
Adaptive Hypothesis
```

0

Good et al. 1979 (Botany) Age Structure - Plains Buchholz and Good 1982 (Botany) Allometry Good and Good 1976 (Botany) Allozymes Guries and Ledig 1982 (Botany) Associated Fauna Ledig and Little 1979 (Botany) Associated Flora Ledig and Little 1979 (Botany) Basal Crook Formation Little and Mergen 1966 (Botany) Bibliography Little and Mergen 1966 (Botany) Biomass Buchholz 1980 (Botany) Buchholz and Good 1982 (Botany) Good and Good 1975 (Botany) **Biomass Distribution** Buchholz 1980 (Botany) Buchholz and Good 1982 (Botany) Good and Good 1976 (Botany) Breeding Little 1973b (Botany) Buds Little and Somes 1956 (Botany) Calcium Buchholz 1980 (Botany) Voigt et al. 1964 (Botany) Clear Cutting Moore 1936 (Botany) Clinal Variation Givnish 1981 (Botany) Cones Characteristics Frasco and Good 1976 (Botany) Differences Tempel 1976 (Botany) **Opening Temperatures** Frasco and Good 1976 (Botany) Serotiny Frasco and Good 1976 (Botany) Givnish 1981 (Botany) Ledig and Fryer 1972 (Botany) Ledig and Little 1979 (Botany) Tempel 1976 (Botany) Cutting Treatments Little and Moore 1952 (Botany) Cytogenetics Ledig and Little 1979 (Botany) Density Buchholz 1980 (Botany) Buchholz and Good 1982 (Botany)

```
Direct Seeding
     Little 1973 (Botany)
     Little et al. 1958 (Botany)
Ecology
     Ledig and Little 1979 (Botany)
Establishment
     Little 1973b, 1973d (Botany)
Fire
     Boerner 1981 (Botany)
     Buchholz and Good 1982 (Botany)
     Givnish 1981 (Botany)
     Good et al. 1979 (Botany)
     Ledig and Fryer 1972 (Botany)
     Moore 1936 (Botany)
     Stern and Buell 1951 (Botany)
Flowering
     Andresen 1957 (Botany)
Gene Flow Hypothesis
     Givnish 1981 (Botany)
Genetic Distance
     Guries and Ledig 1982 (Botany)
Genetic Variability
     Guries and Ledig 1982 (Botany)
     Ledig and Fryer 1972 (Botany)
Genetics
     Ledig and Fryer 1974 (Botany)
     Ledig and Little 1979 (Botany)
     Little 1981 (Botany)
Geographic Variation
     Ledig and Fryer 1974 (Botany)
Geography
     Givnish 1981 (Botany)
Germination
     Buchholz 1979 (Botany)
     Frasco and Good 1976 (Botany)
     Good and Good 1975 (Botany)
     Little et al. 1958 (Botany)
Growth
     Andresen 1959 (Botany)
     Brown 1912 (Botany)
     Good and Good 1975, 1976 (Botany)
     Johnson et al 1981 (Botany)
     Ledig and Little 1979 (Botany)
     Little 1973b, 1973d, 1981 (Botany)
     Moore 1936 (Botany)
     Tepper 1963 (Botany)
     Voigt et al. 1964 (Botany)
Habitat
     Ledig and Little 1979 (Botany)
Hybridization
     Ledig and Fryer 1974 (Botany)
     Little 1973b (Botany)
Infestations
```

McCormick and Andresen 1960b (Botany)

Management Little 1973d (Botany) Moore 1936 (Botany) Mechanical Treatments Little and Moore 1952 (Botany) Morphology Tepper 1963 (Botany) Mycorrhizae and Wildfire Buchholz and Gallagher 1982 (Botany) Nanism Ledig and Little 1979 (Botany) Nutrients Blatt 1964 (Botany) Buchholz 1980 (Botany) Voigt et al. 1964 (Botany) Nutrient Stress Buchholz and Gallagher 1982 (Botany) Photosynthesis Ledig and Little 1979 (Botany) Physiology Ledig and Little 1979 (Botany) Plains Andresen 1959 (Botany) Buchholz 1980 (Botany) Buchholz and Good 1982 (Botany) Good et al. 1979 (Botany) Lee and Millen 1920 (Botany) Little 1981 (Botany) Lutz 1934b (Botany) Pinchot 1900 (Botany) Seifritz 1953 (Botany) Tempel 1976 (Botany) Plains - Barrens Transition Andresen 1959 (Botany) Population Difference/Differentiation Good and Good 1975 (Botany) Guries and Ledig 1982 (Botany) Potassium Buchholz 1980 (Botany) Voigt et al. 1964 (Botany) Precipitation Wood 1937b (Botany) Prescribed Burning Little 1973a, 1973c (Botany) Productivity Buchholz 1980 (Botany) Buchholz and Good 1980, 1982 (Botany) Little 1972b (Botany) Racial Variation Ledig and Fryer 1974 (Botany) Tempel 1976 (Botany) Reproduction Andresen 1957 (Botany) Harshberger 1916 (Botany)

```
Ledig and Little 1979 (Botany)
     Little 1972b (Botany)
     Little and Moore 1950 (Botany)
     Moore 1936 (Botany)
Root Systems
     General
          Little 1973d (Botany)
     Development
          Ledig and Little 1979 (Botany)
     Growth
          Little and Somes 1964 (Botany)
Seed
     General
          Ledig and Little 1979 (Botany)
     Characteristics
          Frasco and Good 1976 (Botany)
     Predation
          Tempel 1976 (Botany)
     Production
          Little and Moore 1952 (Botany)
Seedbed
     Conditions
          Little and Moore 1952 (Botany)
     Preparation
          Little and Moore 1952 (Botany)
     Treatment
          Little et al. 1958 (Botany)
Seedling Growth
     Good and Good 1976 (Botany)
     Little 1972b (Botany)
     Little and Mergen 1966 (Botany)
Selection Hypothesis
     Givnish 1981 (Botany)
Selective Harvest
     Little 1972c, 1973a (Botany)
Slash Disposal
     Little and Moore 1952 (Botany)
Soil Acidity
     Wherry 1922 (Botany)
Spatial Patterning
     Gill 1975 (Botany)
Sprouting
     Andresen 1959 (Botany)
     Little and Somes 1964 (Botany)
     Stone and Stone 1943, 1954 (Botany)
Stock Planting
     Little 1973 (Botany)
Succession
     Hart 1976 (Botany)
Survival
     Little 1973a (Botany)
     Wood 1936a (Botany)
Temperature Responses
     Good and Good 1975, 1976 (Botany)
```

Tree Improvement Ledig and Fryer 1974 (Botany) Vegetation Reproduction Buchholz 1980 (Botany) Buchholz and Good 1982 (Botany) Ledig and little 1979 (Botany) PINUS RIGIDA SEROTINA (Pond Pine) Clausen 1939 (Botany) Long 1909 (Botany) PINUS STROBUS (White Pine) Genetics Little 1981 (Botany) Growth Little 1972b, 1981 (Botany) Plains Little 1981 (Botany) Productivity Little 1972 (Botany) PINUS TAEDA (Lobiolly Pine) General Long 1909 (Botany) Breeding Little 1973 (Botany) Direct Seeding Little 1973 (Botany) Growth Johnson et al 1981 (Botany) Little 1973 (Botany) Hybrids Little 1973 (Botany) Management Little 1969, 1973 (Botany) Root Systems Little 1973 (Botany) Little and Somes 1964 (Botany) Seed Sources Little 1969 (Botany) Soil Acidity Wherry 1922 (Botany) Stock Planting Little 1973 (Botany) Survival Little 1973 (Botany) <u>PINUS</u> <u>VIRGINIANA</u> (Virginia Pine) Secondary Succession McCormick and Andresen 1963 (Botany) <u>PIPILO ERYTHROPHTHALMUS</u> (Rufous-sided Towhee) - see also Avifauna Breeding Greenlaw 1978 (Zoology) Food Supply Greenlaw 1978 (Zoology) PSILOCARYA NITENS Long 1909 (Botany)

```
PITCH PINE - see Pinus rigida
PITUOPHIS MELANOLEUCUS (Pine Snake)
     General
          Englehardt 1916 (Zoology)
          Lockwood 1875, 1880 (Zoology)
     Egg Description
          Moore 1893 (Zoology)
     Habits
          Lockwood 1875 (Zoology)
PLAINS (Pine Plains)
     General
          Clute 1914 (Botany)
          Lloyd 1955 (Botany)
          Pinchot 1900 (Botany)
     -Barrens Transition
          Pinus rigida
               Andresen 1959 (Botany)
          Soil
               Andresen 1959 (Botany)
     Boundary
          Lee and Millen 1920 (Botany)
     Climate
          Pinelands Environmental Council 1974 (Botany)
     Development
          Little 1981 (Botany)
          McCormick and Buell 1968 (Botany)
          Seifritz 1953 (Botany)
     Distribution
          McCormick and Buell 1968 (Botany)
     Ecological Relations
          Lutz 1934 (Botany)
     Fauna
          Pinelands Environmental Council 1974 (Botany)
     Fire
          Buchholz and Good 1982 (Botany)
          Good et al. 1979 (Botany)
          Little and Lentz 1952 (Botany)
          Lutz 1934 (Botany)
          McCormick and Buell 1968 (Botany)
     Flora
          Pinelands Environmental Council 1974 (Botany)
          Redfield 1884, 1889 (Botany)
          Saunders 1900 (Botany)
          Thomas 1967 (General References)
     Geology
          Lutz 1934 (Botany)
          McCormick and Buell 1968 (Botany)
     Historical Significance
          Pinelands Environmental Council 1974 (Botany)
     Hydrology
          Pinelands Environmental Council 1974 (Botany)
     Krumholtz
          Seifritz 1953 (Botany)
```

Land Use

```
McCormick and Buell 1968 (Botany)
          Pinelands Environmental Council 1974 (Botany)
    Maintenance
         Little 1981 (Botany)
    Map
          McCormick and Buell 1968 (Botany)
    Mycorrhizae
          Buchholz and Gallagher 1982 (Botany)
          Buchholz and Motto 1981 (Botany)
    Nutrients
          Lutz 1934 (Botany)
    Patterning
          Gill 1975 (Botany)
     Physiography
          Pinelands Environmental Council 1974 (Botany)
     Pinus rigida
          Andresen 1959 (Botany)
          Buchholz and Good 1982 (Botany)
          Good et al. 1979 (Botany)
          Little 1981 (Botany)
     Pinus strobus
          Little 1981 (Botany)
     Pyxidanthera barbulata
          Good et al. 1979 (Botany)
          Wilson 1939 (Botany)
     Quercus spp.
          marilandica X ilicifolia
               Stebbins et al. 1947 (Botany)
    Regional Geology
          Pinelands Environmental Council 1974 (Botany)
     Soil Gradients
          Gill 1975 (Botany)
     Soils
          Buchholz 1980 (Botany)
          Buchholz and Motto 1981 (Botany)
          Little 1981 (Botany)
          Pinelands Environmental Council 1974 (Botany)
    Topography
          McCormick and Buell 1968 (Botany)
    Vegetation
          Harshberger 1916 (Botany)
          McCormick and Buell 1968 (Botany)
    Wind
          Seifritz 1953 (Botany)
PLANKTON
    General
          Petters 1975 (Geology and Soils)
    Biostratigraphy
          Loch and Olsson 1977 (Geology and Soils)
    Coastal Plain Biostratigraphy
          Koch 1975 (Geology and Soils)
PLANT PARASITES
    Nematodes
          Hutchinson 1961 (Zoology)
```

```
PLANTS - see also Vegetation, specific taxa
     Catalogue
          Britton 1889 (Botany)
     Monmouth County
          Kneisken 1856 (Botany)
     Ocean County
          Kneikson 1856 (Botany)
     Pine Barrens
          Berry 1897 (Botany)
     Species List
          Willis 1874 (Botany)
PLEISIESAURS
     Parris 1974 (Zoology)
PLEISTOCENE
     Deposits
          MacClintock and Richards 1936 (Geology and Soils)
PODZOLS AND PODZOLIZATION - see also Soils
     Joffe 1931 (Geology and Soils)
     Joffe and Watson 1933 (Geology and Soils)
POLLEN PROFILES
     Comanor 1968 (Botany)
POLLUTION
     Ground Water
          Brown 1980 (Geology and Soils)
     Surface Water
          Anderson 1970 (Hydrology)
POLYMERUS SPP.
     Description
          Henry 1978 (Zoology)
POPULATION BIOLOGY
     Amphicarpum purshii
          McNamara 1976 (Botany)
POST OAK LOCUST
     Rehn 1946 (Zoology)
POTASSIUM
     <u>Pinus rigida</u>
          Buchholz 1980 (Botany)
          Voigt et al. 1964 (Botany)
     Soils
          Bear et al. 1945 (Geology and Soils)
          Buchholz 1980 (Botany)
          Jordan 1968 (Geology and Soils)
PRECIPITATION - see also Weather
     General
          Brotak and Schulman 1973 (Meteorology)
          Havens 1979 (Meteorology)
          McCarthy and Schulman 1976 (Meteorology)
          Schulman and McCarthy 1976 (Meteorology)
          Scott and Schulman 1976 (Meteorology)
     Canopy Throughfall
          Wood 1937 (Botany)
     Chemistry
          Gay 1976 (Meteorology)
     Hydrology
```

```
Page 285
```

```
Rhodehamel 1970, 1979 (Hydrology)
     Oak-Pine Forest
          Wood 1937 (Botany)
     Vegetation Interception
          Wood 1937 (Botany)
PRESCRIBED BURNING - see also Fire
     General
          Banks and Little 1964 (Botany)
          Little 1953 (Botany)
          Somes 1951 (Botany)
     Bryophytes
          Kodama and Forman 1977 (Botany)
     Ecological Role
          Little and Moore 1946 (Botany)
     Effects
          General
               Little and Moore 1950 (Botany)
          Ground Cover
               Buell and Cantlon 1953 (Botany)
     Forest Structure
          Boerner 1981 (Botany)
     Fuel Reduction
          Little 1973 (Botany)
     Game Habitat
          Hall 1976 (Zoology)
     Liriodendron tulipifera
          Little 1967 (Botany)
     Lowlands
          Little and Moore 1953 (Botany)
     Mammals
          White 1961 (Zoology)
     Management
          Little 1973 (Botany)
          Little et al. 1948 (Botany)
     Moss Cover
          Moul and Buell 1955 (Botany)
     Oak-Pine Forests
          Little and Moore 1946 (Botany)
          Somes and Moorehead 1950 (Botany)
     Pinus echinata
          Little and Moore 1950 (Botany)
          Somes and Moorehead 1954 (Botany)
     Pinus Reproduction
          Little and Moore 1945, 1953 (Botany)
          Little and Somes 1949 (Botany)
     Pinus rigida Reproduction
          Little and Moore 1950 (Botany)
     Succession
          Little 1972 (Botany)
          Little 1973a, 1973c (Botany)
     Suitable Times
          Little and Allen 1952 (Botany)
     Summary
          Little and Somes 1961 (Botany)
```

Page 286

```
Techniques
          Little et al. 1948 (Botany)
     Uplands
          Little 1952 (Botany)
    Water Relations
          Moul and Buell 1955 (Botany)
     Weather
          Little et al. 1952 (Botany)
     Wildfire
          Moore et al. 1955 (Botany)
PSEUDOTRITON SPP. (Salamanders)
     P. montanus montanus (Eastern Mud Salamander)
          Conant 1957 (Zoology)
                                        - 14
     P. ruber (Northern Red Salamander)
          Conant 1957 (Zoology)
PTERIS SPP. (Ostrich Fern) - see also Ferns
     Hollinshead 1938 (Botany)
PYXIDANTHERA BARBULATA (Pyxie Moss)
     General
          Dix 1938 (Botany)
          Fables 1948 (Botany)
          Frazee 1935, 1949 (Botany)
          Redfield 1889 (Botany)
          Redfield 1961 (Botany)
     Plains
          Good et al. 1979 (Botany)
          Wilson 1939 (Botany)
OUAIL
     Bump 1936 (Zoology)
QUERCUS SPP. (Oaks)
     General
          Buell and Cantlon 1950 (Botany)
     Fire
          Boerner 1981 (Botany)
     Growth
          Moore and Waldron 1940 (Botany)
     Kirkwood Palynology
          Goldstein and Cousminer 1973 (Geology and Soils)
     Paleobotany
          Hollick 1892 (Botany)
Quercus alba (white Oak)
     Precipitation
          Wood 1937 (Botany)
     Survival
          Wood 1936 (Botany)
Quercus ilicifolia (Bear Oak)
     General
          Brown 1914 (Botany)
          Redfield 1889 (Botany)
          Wolgast 1974 (Botany)
     Mast Production
          Wolgast 1973, 1978 (Botany)
     Morphology
          Stebbins et al. 1947 (Botany)
```

```
Plains Population Differentiation
          Stebbins et al. 1947 (Botany)
     Reproduction
          Phillips 1963 (Botany)
          Wolgast 1978 (Botany)
     Spatial Patterning
          Gill 1975 (Botany)
     X marilandica Hybrids
          Stebbins et al. 1947 (Botany)
Quercus marilandica (Blackjack Oak)
     General
          Brown 1914 (Botany)
     Morphology
          Stebbins et al. 1947 (Botany)
     Plains Population Differentiation
          Stebbins et al. 1947 (Botany)
     Spatial Patterning
          Gill 1975 (Botany)
     X <u>ilicifolia</u> hybrids
          Stebbins et al. 1947 (Botany)
Quercus prinus (Chestnut Oak)
     Precipitation
          Wood 1937 (Botany)
     Predation
          Wood 1938 (Botany)
     Seed Production
         McClennen 1939 (Botany)
          Wood 1934, 1938 (Botany)
     Seedbed Conditions
          Wood 1938 (Botany)
     Seedlings
          Wood 1938 (Botany)
     Soils
          Wood 1938 (Botany)
     Spatial Patterning
          Gill 1975 (Botany)
     Survival
          Wood 1936 (Botany)
Quercus velutina (Black Oak)
     Survival
          Wood 1936 (Botany)
RADIANT ENERGY
     Forests
          Reifsnyder and Lull 1965 (Botany)
RADIOCARBON DATING
     Buell 1970 (Botany)
RANA VIRGATIPES (Carpenter Frog)
     General
          Barbour 1916 (Zoology)
          Davis 1904, 1905, 1907 (Zoology)
          Gosner and black 1968 (Zoology)
     Ecology
          Standaert 1967 (Zoology)
     Range
```

```
Reed 1957 (Zoology)
     Species Description
          Fowler 1905 (Zoology)
     Type Specimen Description
          Cope 1891 (Zoology)
RANCOCAS CREEK
     Water Quality
          Newman 1967 (Hydrology)
RANCOCAS GROUP
     Microfauna
          Jennings 1936 (Zoology)
RARE PLANTS - see also Vegetation
          Bassett 1897 (Botany)
RARITAN FORMATION
     Fauna
          Stephenson 1954 (Geology and Soils)
     Microfossils
          Kimyai 1966 (Botany)
RATTLESNAKE - see also Crotalus horridus
     General
          Bryan 1879 (Zoology)
     Hibernation Habits
          Burger 1934 (Zoology)
RED PINE SAWFLY
     Infestation
          McCormick and Andresen 1960b (Botany)
RELEVES
     Olsson 1979 (Botany)
REPTILES
     General
          Green 1881 (Zoology)
     Distribution
          Conant 1962 (Zoology)
     Geographical Origins
          Conant 1979 (Zoology)
     Habitat Destruction
          Conant 1979 (Zoology)
     Introduced Species
          Conant 1979 (Zoology)
     Rare and Endangered
          Heintzelman 1971 (Zoology)
          New Jersey Department Environmental Protection 1980
          (Zoology)
     State
          Fowler 1907, 1909 (Zoology)
     Zoogeography
          Conant 1979 (Zoology)
RESOURCE MANAGEMENT
     Center for Ecological Research in Planning and Design 1973
          (General References)
     Department of Conservation and Economic Development 1966
          (General References)
     Pinelands Commission 1980 (General References)
     Pinelands Environmental Council 1975 (General References)
```

Tilden 1971 (General References) U.S. Department of Interior 1978 (General References) Wharton Subcommittee 1956 (Botany) REVEGETATION Postfire Stephenson 1965 (Botany) RING-NECKED SNAKE (Diadophis punctatus) Conant 1966 (Zoology) ROOTS Distribution Laycock 1967 (Botany) SAGITTARIA SPATULATA (Arrowhead) - see Lophotocarpus spongiosus SALISBURY EMBAYMENT Petters 1975 (Geology and Soils) SALT MARSH Soils Daddario 1961 (Geology and Soils) Vegetation Daddario 1961 (Geology and Soils) SARRACENIA SPP. (Pitcher Plants) S. flava Evert 1957 (Botany) S. purpurea Swift and Wells 1960 (Botany) SASSAFRAS SOIL Classification Lyford and Quakenbush 1956 (Geology and Soils) SCARLET SNAKE - see Cemophora coccinea SCHIZAEA PUSILLA (Curly Grass Fern) - see also Ferns General Evert 1957 (Botany) Hastings 1931 (Botany) Redfield 1876 (Botany) Redfield 1962 (Botany) Distribution Redfield 1869 (Botany) Locations Benedict 1913 (Botany) SCIRPUS SPP. (Bulrush) Long 1909 (Botany) SEA TURTLE Fossils Baird 1964 (Zoology) SEDGES - see also Carex spp., specific taxa Saunders 1898 (Botany) SEDIMENTATION Miocene - Pleiocene Carter 1972, 1975 (Geology and Soils) SELECTIVE HARVEST Chamaecyparis thyoides Bamford and Little 1960 (Botany) SEPTIC FIELDS - see also Sewage Water Quality Brown 1980 (Geology and Soils)

```
SEWAGE - see also Septic Fields
          Sawhill 1977 (Botany)
     Biomass Response
          Epstein and Sawhill 1977 (Botany)
     Oak-Pine Forests
          Epstein and Sawhill 1977 (Botany)
          Epstein et al. 1976 (Botany)
     Pitch Pine Lowlands
          Epstein and Sawhill 1977 (Botany)
          Epstein et al. 1976 (Botany)
     Water Chemistry
          Meyerson et al. 1974 (Hydrology)
SHORTLEAF PINE - see Pinus echinata
SHARK RIVER FORMATION
     Clay Mineralogy
          Enright 1969 (Geology and Soils)
     Stratigraphy
          Enright 1969 (Geology and Soils)
SHRUB COMMUNITIES - see also Vegetation
     Arthropods
          Boyd and Marucci 1979 (Zoology)
     Species Composition
          McCormick and Andresen 1975 (Botany)
     Succession
          Stephenson 1963, 1965 (Botany)
     Wetlands
         . McCormick 1978 (Botany)
SHRUBS - see also specific taxa
     Heath Synusia
          Stephenson 1965 (Botany)
     Succession
          Stephenson 1963 (Botany)
     Root Distribution
          Laycock 1967 (Botany)
     Wildfire
          McCormick and Andresen 1975 (Botany)
SIPHONAPTERA (Fleas)
     State
          Burbutis 1956 (Zoology)
SITTIDAE (Nuthatches) - see also Avifauna
     Carter 1971 (Zoology)
SLASH DISPOSAL / BURNING - see also Fire, Prescribed Burning
     Hickman and Neuhauser 1978 (Botany)
     Little and Moore 1952 (Botany)
     Little and Somes 1949 (Botany)
SMECTITES
     Douglas 1981 (Geology and Soils)
SNAKES
     Ring-Neck
          Conant 1946 (Zoology)
     State
          Trapida 1937 (Zoology)
SNOWFALL
     Friedman and Schulman 1977 (Meteorology)
```

Havens 1979 (Meteorology) SODIUM <u>Pinus rigida</u> Buchholz 1980 (Botany) SOILS - see also Podzols General Bernard 1963 (Botany) Harshberger 1916 (Botany) Hastings 1931 (Botany) Little 1965 (Botany) Tedrow 1952, 1961, 1963 (Geology and Soils) Acidity Conifers Wherry 1922 (Botany) Vegetation Wherry 1920, 1924 (Botany) Aeolian Activity Tedrow 1979 (Geology and Soils) Aluminum Andresen 1959 (Botany) Arthropods Buffington 1967 (Zoology) Dindal 1979 (Zoology) Atlantic County Survey U.S. Department of Agriculture 1978 (Geology and Soils) Beach Sand Blair and Prince 1925 (Geology and Soils) Bridgeton Formation McCormack 1955 (Geology and Soils) Bryophytes Kodama and Forman 1977 (Botany) Burlington County Survey U.S. Department of Agriculture 1971 (Geology and Soils) Calcium Buchholz 1980 (Botany) Jordan 1968 (Geology and Soils) Camden County Survey U.S. Department of Agriculture 1966 (Geology and Soils) Cape May County Survey U.S. Department of Agriculture 1977 (Geology and Soils) Cape May Formation Bernard 1963 (Botany) McCormack 1955 (Geology and Soils) Chemical Composition Blair and Prince 1925 (Geology and Soils) Chemistry Hart 1976 (Botany) Classification Baldwin et al. 1938 (Geology and Soils) Cook 1878 (Geology and Soils) Clay Deposits Cook 1878 (Geology and Soils) Climate

```
Cohansey Formation
     McCormack 1955 (Geology and Soils)
Collington
     Blair and Prince 1925 (Geology and Soils)
Conditions
     Tedrow 1952, 1979 (Geology and Soils)
Conservation Practices
     Cox 1948 (Geology and Soils)
Controlled Burning
     Cantlon and Buell 1952 (Botany)
Copper
     Buchholz 1980 (Botany)
Crop Production
     Purvis 1964 (Botany)
Cumberland County Survey
     U.S. Department of Agriculture 1978 (Geology and Soils)
Descriptions
     Blair and Prince 1925 (Geology and Soils)
Descriptions
     Purvis 1964 (Botany)
     U.S. Department Agriculture 1974 (Geology and Soils)
Development
     Hart 1976 (Botany)
     Tedrow 1979 (Geology and Soils)
Distribution
     Cook 1874, 1878 (Geology and Soils)
Disturbance Effects
     Tedrow 1979 (Geology and Soils)
Downer Series
     Platt 1979 (Geology and Soils)
Drainage Catena
     Tedrow 1979 (Geology and Soils)
Drainage Effects
     Douglas and Trela 1979 (Geology and Soils)
Erosion
     Cox 1948 (Geology and Soils)
Fauna
     Cooke and Stephenson 1928 (Geology and Soils)
Fire
     Burns 1952 (Botany)
     Laycock 1967 (Botany)
Fish
     Toth and Smith 1960 (Hydrology)
Flora
     Boucher and Brooks 1962 (Botany)
Forests
     General
          Thomas 1967 (General References)
     Evapotranspiration
          Lull and Axley 1958 (Botany)
     Moisture
          Lull and Axley 1958 (Botany)
Genesis
     Tedrow 1952 (Geology and Soils)
```

```
Gloucester County Survey
     U.S. Department of Agriculture 1966 (Geology and Soils)
Gradients
     Gill 1975 (Botany)
Heavy Minerals
     Martens 1948 (Geology and Soils)
Hornerstown Marl
     Cooke and Stephenson 1928 (Geology and Soils)
Industrial Sands
     Martens 1956 (Geology and Soils)
Inner Coastal Plain
     Hanks 1971 (Botany)
Iron
     Buchholz 1980 (Botany)
     Jordan 1968 (Geology and Soils)
Keansburg
     Blair and Prince 1925 (Geology and Soils)
Lakehurst
     U.S. Department Agriculture 1976 (Geology and Soils)
Lakewood
     Jordan 1968 (Geology and Soils)
     U.S. Department Agriculture 1976 (Geology and Soils)
Lichens
     Forman 1979 (Botany)
Lowlands
     Bernard 1963 (Botany)
Magnesium
     Buchholz 1980 (Botany)
Manasquan Marl
     Cooke and Stephenson 1928 (Geology and Soils)
Marsh
     Jaworski 1980 (Geology and Soils)
Mature Podzols
     Joffe and Watson 1933 (Geology and Soils)
Mineralogy
     Douglas 1981 (Geology and Soils)
     Douglas and Trela 1979 (Geology and Soils)
Moisture
     Bryophytes
          Forman 1979 (Botany)
     Capacity
          Bernard 1960, 1963 (Botany)
     Gradients
          Kodama and Forman 1977 (Botany)
          Whittaker 1979 (Botany)
Monmouth County
     Cox 1948 (Geology and Soils)
Monmouth Group Palynology
     Waanders 1974 (Botany)
Mycorrhizae
     Buchholz and Gallagher 1981 (Botany)
     Buchholz and Motto 1981 (Botany)
Nitrogen
     Buchholz 1980 (Botany)
```

Keyword Index

(

```
Norfolk
     Blair and Prince 1925 (Geology and Soils)
Monmouth County
          Cox 1948 (Geology and Soils)
     Microfauna
          Jennings 1936 (Geology and Soils)
Nutrients
     Blair and Prince 1925 (Geology and Soils)
     Hanks and Fairbrothers 1969 (Botany)
Organic Material
     Jaworski 1980 (Geology and Soils)
     Jordan 1968 (Geology and Soils)
Origins
     Cook 1874 (Geology and Soils)
Oswego River Extension
     Pinelands Environmental Council 1974 (Botany)
Peat Deposits
     Daddario 1961 (Geology and Soils)
DH
     Blair and Prince 1925 (Geology and Soils)
     Jordan 1968 (Geology and Soils)
     McNamara 1976 (Botany)
Phosphorus
     Buchholz 1980 (Botany)
Pine Barrens
     Douglas and Trela 1979 (Geology and Soils)
     Tedrow 1952 (Geology and Soils)
     Thomas 1967 (General References)
Pine-Oak Forests
     Buchholz and Motto 1981 (Botany)
Pine Plains
     Buchholz and Gallagher 1982 (Botany)
     Buchholz and Motto 1981 (Botany)
     Little 1981 (Botany)
     Pinelands Environmental Council 1974 (Botany)
Pinus rigida Growth
     Andresen 1959 (Botany)
Podzolization
     Douglas and Trela 1979 (Geology and Soils)
     Joffe 1931 (Geology and Soils)
     Tedrow 1979 (Geology and Soils)
Pollen Profiles
     Potzger 1952 (Botany)
Portsmouth
     Blair and Prince 1925 (Geology and Soils)
Potassium
     Buchholz 1980 (Botany)
     Jordan 1968 (Geology and Soils)
Productivity and Fire
     Burns 1952 (Botany)
Profiles
     Cox 1948 (Geology and Soils)
     Laycock 1967 (Botany)
```

Properties

```
Page 296
```

```
Douglas and Trela 1979 (Geology and Soils)
     Markley 1979 (Geology and Soils)
Quercus prinus Reproduction
     Wood 1938 (Botany)
Rancocas
     Microfauna
          Jennings 1936 (Geology and Soils)
Rhizome Distribution
     Laycock 1967 (Botany)
Root Distribution
     Laycock 1967 (Botany)
Salem County Survey
     U.S. Department of Agriculture 1969 (Geology and Soils)
Salt Marsh
     Daddario 1961 (Geology and Soils)
Sassafras Soil
     General
          Blair and Prince 1925 (Geology and Soils)
     Classification
          Lyford and Quakenbush 1956 (Geology and Soils)
     Description
          Lyford and Quakenbush 1956 (Geology and Soils)
     Distribution
          Lyford and Quakenbush 1956 (Geology and Soils)
Scranton
     Blair and Prince 1925 (Geology and Soils)
Series Distributions
     Markley 1979 (Geology and Soils)
Shrewsbury
     Blair and Prince 1925 (Geology and Soils)
Silt
     Daddario 1961 (Geology and Soils)
St. Johns
     Blair and Prince 1925 (Geology and Soils)
State Map
     Tedrow 1961 (Geology and Soils)
Texture Gradients
     Whittaker 1979 (Botany)
Topography
     Douglas and Trela 1979 (Geology and Soils)
     Tedrow 1979 (Geology and Soils)
Vegetation
     Hanks 1971 (Botany)
     Tedrow 1979 (Geology and Soils)
Vincentown Sand
     Cooke and Stephenson 1928 (Geology and Scils)
Water
     Flux
          Boerner 1981 (Botany)
     рH
          Toth and Smith 1960 (Hydrology)
     Relations
          Purvis 1964 (Botany)
     Table
```

Laycock 1967 (Botany) Woodmansie U.S. Department Agriculture 1976 (Geology and Soils) Zinc Buchholz 1980 (Botany) SOLAR RADIATION Havens 1979 (Meteorology) SOUTHERN HARDWOODS - see also specific taxa Bernard and Bernard 1971 (Botany) SPECIES KEYS Algae Moul and Buell 1979 (Botany) Herbaceous Dicotyledons Peterson 1949 (Botany) Tendipedids Roback 1957 (Zoology) Vascular Plants Ferren et al. 1979 (Botany) SPECIES LIST - see also Vegetation, Avifauna Cape May County Brown and Wherry 1970 (Botany) Endangered, Threatened, Undetermined New Jersey Register 1975 (Botany) Paleobotany Hollick 1892 (Botany) Vegetation McCormick 1978 (Botany) SPHAGNUM SPP. (Sphagnum Mosses) General Kodama and Forman 1977 (Botany) Little 1951 (Botany) Reasoner 1940 (Botany) Algae Moul and Buell 1979 (Botany) Bogs Reasoner 1940 (Botany) Riggs 1940, 1951 (Botany) SPIDERS (Araneida) Stone 1890 (Zoology) Wallace 1942 (Zoology) STRATIGRAPHY - see also Palynology, specific formations Atlantic Coastal Plain Brown et al. 1972 (Geology and Soils) Johnson and Richards 1952 (Geology and Soils) Olsson 1963 (Geology and Soils) Richards 1945a, 1945b, 1567 (Geology and Soils) Cretaceous Koch 1975 (Geology and Soils) Koch and Olsson 1977 (Geology and Soils) Olsson 1963, 1975 (Geology and Soils) Owens et al. 1970 (Geology and Soils) Owens and Sohl 1969 (Geology and Soils) Petters 1975, 1976, 1977a, 1977b (Geology and Soils) Sohl and Mello 1970 (Geology and Soils)

Eocene Ulrich 1976 (Geology and Soils) Miocene Richards and Harbison 1942 (Zoology) Tertiary Olsson 1963, 1975 (Geology and Soils) Owens and Sohl 1969 (Geology and Soils) STREAMFLOW - see Surface Water STRIPED BASS - see Morone saxatilis STRONTIUM Soils Gambel 1963 (Geology and Soils) Vegetation Gambel 1963 (Geology and Soils) SUCCESSION - see also Vegetation Chamaecyparis thyoides Little 1947, 1950 (Botany) Environmental Effects Levin 1966 (Botany) Fire Little 1952, 1978 (Botany) Forest Buell and Cantlon 1950 (Botany) Hart 1976 (Botany) Stevens 1940 (Botany) Geology Levin 1966 (Botany) Net Ecosystem Productivity Woodwell 1979 (Botany) Nutrient Budgets Woodwell 1979 (Botany) Prescribed Burning Little 1953, 1972a, 1972c, 1973a (Botany) Little and Moore 1946 (Botany) Sandpits Hart 1976 (Botany) Secondary Hanks 1971 (Botany) Hart 1976 (Botany) Levin 1962, 1966 (Botany) Little 1979 (Botany) McCormick and Andresen 1963 (Botany) McCormick and Buell 1957 (Botany) Shrub Community Stephenson 1965a, 1965b, 1965c (Botany) Soil Development Hart 1976 (Botany) Upland Little 1979 (Botany) Stephenson 1963 (Botany) Wetland Fables 1960 (Botany) Little 1979 (Botany)

SUNFISH - see also Fish

```
Page 298
```

```
Graham 1978 (Zoology)
SURFACE WATER
     General
          New Jersey Dept. Conserv. Econ. Dev. 1951 (Zoology)
          Smith 1957 (Zoology)
     Acidity
          Pyle 1957 (Zoology)
          Toth and Ott 1972 (Hydrology)
     Characteristics
          Hardison and Martin 1963 (Hydrology)
          Patrick et al. 1979 (Hydrology)
     Composition
          Toth and Ott 1972 (Hydrology)
     Conductance
          Toth and Smith 1960 (Hydrology)
     Daily Discharge
          Laskowski 1970 (Hydrology)
          McCall and Lendo 1960, 1963 (Hydrology)
          Miller 1966 (Hydrology)
          Miller and McCall 1961 (Hydrology)
          Vickers and McCall 1968 (Hydrology)
     Ecological Survey
          Fisklin and Montgomery 1971 (Zoology)
          Smith 1960 (Zoology)
     Flow Probability
          Miller 1966 (Hydrology)
     Heavy Metals
          Anderson 1970 (Hydrology)
          Toth and Ott 1972 (Hydrology)
     lonic Budgets
          Yuretich et al. 1981 (Hydrology)
     Mass Balance
          Yuretich et al. 1981 (Hydrology)
     Medford Township
          Acad. Nat.Sci. Phila. 1974 (Hydrology)
     Neutralization Experiments
          Smith 1952 (Zoology)
          Stewart 1972 (Zoology)
     pH
          Anderson 1970 (Hydrology)
     Pine Barrens
          Rhodehamel 1979 (Hydrology)
     Pollution
          Anderson 1970 (Hydrology)
     Ponds Species Lists
          Patrick et al. 1979 (Hydrology)
     Precipitation
          Yuretich et al. 1981 (Hydrology)
     Quality
          Anderson and Appel 1969 (Geology and Soils)
          Durand and Zimmer 1980 (Hydrology)
          U.S. Geological Survey 1964-1966, 1981 (Hydrology)
     Resources
          Nieswand and Granstrom 1971 (Hydrology)
```

ų.

Sediments

Temperatures

Cedar

Hardwood

General

U.S. Geological Survey 1981 (Hydrology) Streamflow Records Dougherty and Lendo 1959 (Hydrology) Hartwell 1936 (Hydrology) Hartwell and Lauterhahn 1952 (Hydrology) Laskowski 1970 (Hydrology) McCall and Lendo 1960, 1963 (Hydrology) Miller 1966 (Hydrology) Miller and McCall 1961 (Hydrology) Vickers and McCall 1968 (Hydrology) Streams Species Lists Patrick et al. 1979 (Hydrology) U.S. Geological Survey 1981 (Hydrology) Transport Mechamisms Yuretich et al. 1981 (Hydrology) SWAMPS - see also Lowlands, Wetlands Little 1951 (Botany) Buell 1970 (Botany) Givnish 1971 (Botany) Ehrenfeld and Gulick 1981 (Botany) SYNAPTOMYS COOPERI (Bog Lemming)

```
Connor 1957, 1959 (Zoology)
     Type Specimen Description
          Rhoads 1893 (Zoology)
SYNAPTOMYS STONEI (Lemming)
     Rhoads 1893 (Zoology)
TAMIASCURUS HUDSONICUS (Red Squirrel)
     Pinus Seed Predation
          Tempel 1976 (Botany)
TAXODIUM DISTICHIUM (Bald Cypress)
     Distribution
          Bernard 1965 (Botany)
TAXONOMY - see also specific taxa
     New Plant Taxa
          Torrey 1833 (Botany)
TELARANEA SPP.
     Koster 1948 (Botany)
TEMPERATURE
          Brotak and Schulman 1973 (Meteorology)
     Pitch Pine Responses
          Good and Good 1976 (Botany)
TENDIPEDIDS (= Chironomidae) (Midges)
     Descriptions
          Roback 1957 (Zoology)
     Species Keys
          Roback 1957 (Zoology)
TERTIARY - see also Geology
     General
```

```
Clark 1892, 1893 (Geology and Soils)
```

McCormack 1955 (Geology and Soils) Olsson and Gaffney 1970 (Geology and Soils) Rhodehamel 1979 (Geology and Soils) Richards et al. 1957 (Geology and Soils) Foraminifera Olsson 1967, 1970 (Zoology) Miocene Invertebrates and Fauna Richards and Harbison 1942 (Zoology) Whitfield 1894 (Zoology) Paleoclimate Isphording 1970 (Meteorology) Palynology Rachele 1976 (Botany) Stratigraphy - see Stratigraphy THYSANOPTERA (Thrips Beetles) Comegys and Schmitt 1966 (Zoology) TIGER BEETLES - see Cicindelidae TIMBER - see also Forests, Forestry Industry Bones 1973 (Botany) Webster and Stoltenberg 1958 (Botany) Resources Ferguson and Mayer 1974 (Botany) TITANIUM - see also lleminite Deposits Markewicz et al. 1958 (Geology and Soils) TRACE ELEMENTS - see also specific elements Hydrogeochemistry Crerar et al. 1981 (Hydrology) Streams Anderson 1970 (Hydrology) TRIONYX SPINIFER (Softshell Turtle) Conant 1961 (Zoology) TYRANNIDAE (Tryant Flycatchers) - see also Avifauna Carter 1971 (Zoology) UPLANDS - see also Pine-Oak Forests, Oak-Pine Forests, Plains Cape May County Bernard and Bernard 1971 (Botany) **Community Composition** Stephenson 1963 (Botany) Fire Little 1952 (Botany) Little and Lentz 1952 (Botany) McCormick 1979a, 1979b (Botany) Floristic Diversity Bernard and Bernard 1971 (Botany) Forest Vegetation Boerner 1981 (Botany) Buell and Cantlon 1950 (Botany) Olsvig et al. 1979 (Botany) Growth Potential Little 1952 (Botany) Management Little 1952 (Botany)

Silviculture Little 1952 (Botany) Southern Hardwoods Bernard and Bernard 1971 (Botany) Succession Little 1979 (Botany) Stephenson 1963 (Botany) Wildfire Boerner 1981 (Botany) URBANIZATION Floods Stankowski 1974 (Hydrology) VACCINIUM SPP. - see also Blueberry, Cranberry General Camp 1945 (Botany) Riggs 1940 (Botany) V. vacillans - Postfire Revegetation Stephenson 1965 (Botany) VEGETATION General Leipzig 1911 (Botany) Robichaud 1971 (Botany) Robichaud and Buell 1973 (General References) Aquatic Fairbrothers et al. 1965 (Botany) Reimer and Toth 1968 (Botany) Renlund 1950 (Botany) Bog Bates and Buell 1969 (Botany) Cedar Swamp Community Ballard and Buell 1975 (Botany) Buell 1970 (Botany) Chronosequence Heusser 1979 (Botany) Climate Whittaker 1979 (Botany) Community Evapotranspiration Ballard 1979 (Hydrology) Community Types Harshberger 1916 (Botany) Composition Little 1979 (Botany) Olsvig et al. 1979 (Botany) Controlled Burning Cantlon and Buell 1952 (Botany) Defoliation McCormick and Andresen 1960 (Botany) Disturbances Olsvig et al. 1979 (Botany) Whittaker 1979 (Botany) Diversity, State Robichaud 1971 (Botany) Dominance and Succession

Hanks 1971 (Botany)

1

```
Drought
     Olsvig 1980 (Botany)
Forests
     Olsson 1979 (Botany)
Genetics - see also specific taxa
     Olsvig 1980 (Botany)
Geography
     Harshberger 1916 (Botany)
     McCormick and Jones 1973 (Botany)
     Muntz 1959 (Botany)
Geology
     Heusser 1979 (Botany)
     Wherry 1920 (Botany)
Gradients
     Olsvig et al. 1979 (Botany)
Hardwood Swamp
     Ballard and Buell 1975 (Botany)
History
     Buell 1970 (Botany)
     Heusser 1979 (Botany)
Insect Effects
     McCormick 1960 (Botany)
Lowland Forests
     Bernard 1963 (Botany)
Mammal Effects
     McCormick and Andresen 1960 (Botany)
Maps
     McCormick 1978 (Botany)
     McCormick and Jones 1973 (Botany)
Marsh-Sod Community
     Olsson 1979 (Botany)
Nonarborescent
     Little 1951 (Botany)
Oak-Pine Forest
     McCormick 1978 (Botany)
Ordination
     Olsson 1979 (Botany)
     Olsvig 1980 (Botany)
     Olsvig et al. 1979 (Botany)
Origin
     Heusser 1979 (Botany)
Pattern
     Whittaker 1979 (Botany)
Physiography
     Harshberger 1916 (Botany)
Pine-Oak Forest
     McCormick 1978 (Botany)
Pine Plains
     Harshberger 1916 (Botany)
     McCormick and Buell 1968 (Botany)
Plant Distributions
     Wherry 1920 (Botany)
Quaternary
     Heusser 1979 (Botany)
```

Page 304

Relationships Whittaker 1979 (Botany) Releves Olsson 1979 (Botany) Salt Marsh Daddario 1961 (Geology and Soils) Secondary Succession McCormick and Buell 1957 (Botany) Shrub Community Ballard and Buell 1975 (Botany) Soil Acidity Wherry 1920 (Botany) Soil Moisture Gradient Whittaker 1979 (Botany) Soil Texture Gradients Whittaker 1979 (Botany) Soils Olsvig et al. 1979 (Botany) Stream- pond Olsson 1979 (Botany) Thicket-Bogs Olsson 1979 (Botany) Types Pine Barrens McCormick and Jones 1973 (Botany) Wading River Ecosystem McCormick 1968b (Botany) Watershed Inventory McCormick 1955 (Botany) Wetlands McCormick 1978 (Botany) VERTEBRATES - see also specific taxa Cretaceous Miller 1955 (Geology and Soils) Habitats Hastings 1978 (Zoology) Species List Hastings 1978 (Zoology) State, Catalogue of Abbott 1868 (Zoology) Nelson 1890 (Zoology) Tertiary Miller 1955 (Geology and Soils) VIBURNUM SPP. (Viburnums) Paleobotany Hollick 1892 (Botany) VINCENTOWN FORMATION Fauna Greacen 1941 (Geology and Soils) Stratigraphy Greacen 1941 (Geology and Soils) VIRUSES Septic Fields Brown 1980 (Geology and Soils)

(

```
WADING RIVER ECOSYSTEM
     Vegetation Inventory
          McCormick 1955, 1968b (Botany)
WATER - see also Groundwater, Surface Water
     Chemistry
          Gill et al. 1963 (Hydrology)
          Givnish 1971 (Botany)
          Reimer and Toth 1968 (Botany)
          Toth and Smith 1960 (Hydrology)
     Flux
          Ballard 1979 (Hydrology)
          Boerner 1981 (Botany)
     Quality
          General
               Durand and Zimmer 1981 (Hydrology)
               Hardt and Hilton 1969 (Hydrology)
               Newman 1967 (Hydrology)
               Rhodehamel 1970, 1979 (Hydrology)
               U.S. Geological Survey 1964 (Hydrology)
               U.S. Geological Survey 1981 (Hydrology)
          Cape May County
               Gill 1962 (Hydrology)
          Gloucester County
               Hardt 1963 (Hydrology)
          Ground Water
               Clark et al. 1958 (Hydrology)
          Salem County Ground Water
               Rosenau et al. 1969 (Geology and Soils)
     Resources
               N.J. Dept. Conserv. Develop. 1922 (Hydrology)
               U.S. Geological Survey 1964 (Hydrology)
               Vermeule 1892, 1893, 1894, 1899 (Hydrology)
          Atlantic Slope Basins
               U.S. Geological Survey 1981 (Hydrology)
          Delaware Basin
               Hardison and Martin 1963 (Hydrology)
               Parker et al. 1964 (Hydrology)
          Development
               New Jersey Department Conservation Development
               1922 (Hydrology)
          Gloucester County
               Hardt 1963 (Hydrology)
               Hardt and Hilton 1969 (Hydrology)
          Mullica River Watershed
               Durand et al. 1974 (Hydrology)
               Durand and Nadeau 1972 (Hydrology)
               Durand and Zimmer 1981 (Hydrology)
               Rhodehamel 1973 (Hydrology)
     Table
          Cedar Swamp Community
               Ballard and Buell 1975 (Botany)
               Givnish 1971 (Botany)
          Evapotranspiration
               Ballard and Buell 1975 (Botany)
```

4

Hardwood Swamp Community Ballard and Buell 1975 (Botany) Sandpits, Succession Hart 1976 (Botany) Shrub Community Ballard and Buell 1975 (Botany) Vegetation Ballard and Buell 1975 (Botany) Bates and Buell 1969 (Botany) рH Gosner and Black 1957 (Zoology) WEATHER - see also Precipitation, Wind Conditions and Fire Banks and Little 1964 (Botany) Prescribed Burning Little et al. 1952 (Botany) WEEDS - see also specific taxa Treat 1892b, 1895b, 1897a (Botany WELLS Artesian Woolman 1889-1902 (Hydrology) Records Gill 1962b Jablonski 1959 (Hydrology) Rush 1962 (Hydrology) WETLANDS - see also Bogs, Lowlands, Swamps Flora Fables 1960 (Botany) Forests McCormick 1978 (Botany) WHARTON TRACT Flora Anonymous 1966 (Botany) Geology Rhodehamel 1973 (Hydrology) Water Resources Rhodehamel 1973 (Hydrology) WHITE PINE - see Pinus strobus WILDFIRE - see also Fire, Prescribed Burning General Little 1974 (Botany) Pine-Oak Forest McCormick and Andresen 1975 (Botany) Prescribed Burning Moore et al. 1955 (Botany) Shrub Cover McCormick and Andresen 1975 (Botany) Species Composition McCormick and Andresen 1975 (Botany) WILDFLOWERS - see also specific taxa Niche Requirements Little 1974 (Botany) WILDLIFE - see also specific taxa Chamaecyparis thyoides Damage Little and Somes 1965 (Botany)

1

ŕ

```
Communities
          Stiles 1979 (Zoology)
     Damage
          Hazen and Wood 1935 (Botany)
     Fire
          Stiles 1979 (Zoology)
     Great Egg Harbor
          New Jersey Department Environmental Protection 1972
          (Zoology)
     Land Clearing
          Burlington 1939 (Zoology)
     Rare/Endangered
          Heintzelman 1971 (Zoology)
     Resources
          Applegate 1974 (Zoology)
          Jacobsen 1965 (Zoology)
          Stiles 1979 (Zoology)
     Seasonality
          Stiles 1979 (Zoology)
     Vegetation
          McCormick and Andresen 1960 (Botany)
     Water
          Stiles 1979 (Zoology)
WIND - see also Weather
     Description
          Havens 1979 (m)
     Fire
          Little 1945 (Botany)
     Krumholz Formation
          Siefritz 1953 (Botany)
WOOD PRODUCTION
     Little 1979 (Botany)
WOODWARDIA SPP. (Chain Fern) - see also Ferns
     Hollinshead 1938 (Botany)
ZINC
     Pinus rigida
          Buchholz 1980 (Botany)
     Soils
          Buchholz 1980 (Botany)
```

Page 308

t

U.S.G.S. TOPOGRAPHIC MAP INDEX

Research site locations have been numerically indexed by U.S.G.S. 7.5 min. topographic quadrangle map(s) in which the site is located. For each location code, the map name and date of survey is given. Map locations are illustrated in Figure 1. Additional information regarding the maps may be obtained through The Eastern Mapping Unit, Topographic Division, U. S. Geological-Survey, Reston, Virginia 22092.

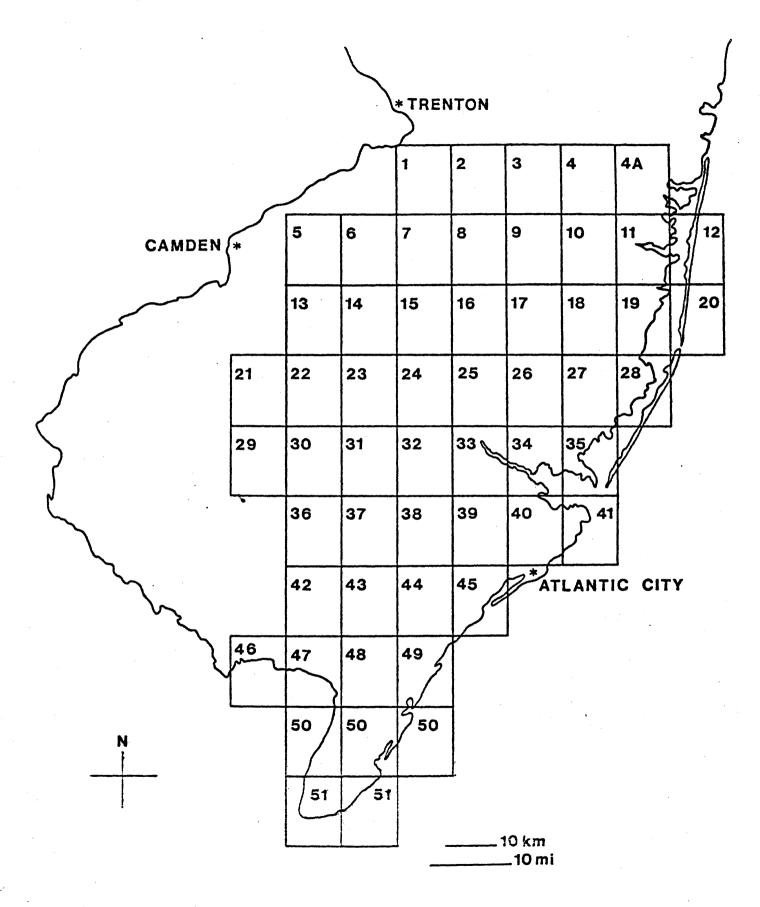
NUMBER	MAP NAME (SURVEY DATE)
1	Columbus (1948-57)
2	New Egypt (1948)
	Cassville (1948)
4	Lakehurst (1948-57)
4a	Lakewood (1947-54)
5	Moorestown (1953-66)
6	Mt. Holly (1953-67)
7	Pemberton (1949-57)
8	Browns Mills (1949)
9	Whiting (1949-57)
10	Keswick Grove (1949-57)
11 .	Toms River (1953)
12	Seaside Park (1953)
13	Clementon (1953-67)
14	Medford Lakes (1953-67)
	Indian Mills (1949-57)
	Chatsworth (1947-57)
17 18	Woodmansie (1949-57)
	Brookville (1949-57)
20	Forked River (1953)
20	Barnegat Light (1953) Bittman Fast (1953-66)
22	Pittman East (1953-66) Williamstown (1953-66)
23	Hammonton (1953-66)
24	Atsion (1953)
25	Jenkins (1956)
26	Oswego Lake (1955)
27	West Creek (1951)
28	Ship Bottom (1952)
29	Newfield (1953)
30	Buena (1953)
31	Newtonville (1953)
	Egg Harbor City (1956)
33	Green Bank (1956)
	New Gretna (1951)
35	Tuckerton (1952)

مرجدة بالمصر

NUMBER	MAP NAME (SURVEY DATE)	
36	Five Points (1956)	
37	Dorothy (1956)	
38	Mays Landing (1955)	
39	Pleasantville (1952)	
40	Oceanville (1952)	
41	Brigantine Inlet (1952)	
42	Port Elizabeth (1956)	
43	Tuckahoe (1956)	
44	Marmora (1952)	
45	Ocean City (1952)	
46	Port Norris (1956)	
47	Heislerville (1957)	
48	Woodbine (1958)	
49	Sea Isle City (1952)	
50	Rio Grande (1956)	
	Stone Harbor (1955)	
	Avalon (1953)	
51	Cape May (1954)	
	Wildwood (1943)	
	,	

Figure 1 (Facing page). Locations of the U.S.G.S. 7.5 minute topographic maps cited in this Compendium.

Map Index



. .

LOCATION NAME - MAP NUMBER CROSS INDEX

Research site locations cited in the text are listed alphabetically below and cross-indexed to the 7.5 minute U.S.G.S. Topographic Map in which the location is located. Map numbers correspond to those used in text and Map Index.

RESEARCH SITE LOCATION:	MAP NUMBER:
Absecon	
Absecon Creek	
Atco	
Atlantic City	
Atsion	
Bass River State Forest	
Batsto	
Batsto River	
Bennett	
Bennett Bog	
Berlin	÷
Bidwell Marsh	
Birmingham	
Brick Township	
Browns Mills	8
Buckingham	
Bulltown	
Butler Place	16
Camp Ockanickon Experimental Fo	prest6
Cape May	
Cedar Bridge	
Cedar Creek	
Cedar Run	
Chatsworth	16
Clark Branch	
Colliers Mills	
Colombus	
Contact Creek	
Coyle Airfield	
Crosswicks Creek	•
Downer	
East Branch, Wading River	
East Plains	
Egg Harbor	
	- · -
Folsom	
Forge Pond	•
•	
Forked River	
Formosa Bog	
Fort Dix	
Four Mile Branch	
Friendship Creek	• • • • • • • • • • • • • • • 7

Georgetown1
Goose Ponds
Great Egg River
Greenbank
Greenbank State Forest
Greenwood Forest
Greenwood Wildlife Management Area10,11
Hammonton
Hampton
Hampton Furnace15
Hanover Furnace8
Harrisville
Hog Island
Hornerstown
Island Beach State Park20
Jackson
Keans Lake
Lacey Road
Lakehurst
Lakewood4a
Lanoka Harbor
Lavellette
Lebanon Experimental Forest
Lebanon State Forest
Leeds Point
Leggette Well
Legler
MacDonalds Branch, Lebanon State Forest8,9
Manahawkin
Manchester
Manchester Wildlife Management Area4,10
Martha Furnace
Maurice River
Mays Landing
Medford
Medford Lakes
Middle Branch. Lebanon State Forest8.9
Mill Creek
Millville
Ailmay
Mount Holly
Mt. Laurel
Muskingum Brook
•
New Egypt
New Gretna
New Lisbon
New Lisbon

1

RESEARCH SITE LOCATION

MAP NUMBER:

North Branch Bog8
North Branch, Rancocas Creek7
Oceanville
Oceanville Bog40
Ockanickon Forest6
Ongs Hat
Oswego Lake
Oswego River
Oyster Creek
Parkers Creek
Parkertown
Pemberton
Pemberton Mills
Penn State Forest17,26
Pensauken Creek
Pleasant Mills24
Pleasantville
Pomona
Port Norris
Quaker Bridge24
Rancocas Creek6
Reeds Branch
Sewell
Silverton
Sim Place
Smithville
South Branch, Rancocas Creek
Speedwell
Spring Hill Plains
Springers Brook
Stone Harbor
Toms River
Transco Well 16
Transco Well 1718
Tuckahoe
Tuckahoe River43
Tucker ton
Tuckerton Creek
Vincentown
Vineland
Waretown
Warren Grove
Webbs Mill
Weekstown
Wesickaman
West Plains
Westecunk Creek
Weymouth
Wharton State Forest14,15,16,24,25,26,27,33
what ton State Porest14,15,10,24,25,20,2/,33

RESEARCH SITE	LOCATION	MAP	NUMBER:

White Horse	:4
Whitesbog	8
Whiting	9
Winslow	23
Wrangler Branch	, 4

The preparation of this document was financed in part through a planning grant from the National Park Service, Department of Interior, under the provisions of the Land and Water Conservation Fund Act of 1965(Public Law 88-578, as amended).