Route 18 New Brunswick

Environmental Control Team

April 28, 2005



WELCOME AND INTRODUCTIONS

- NJDOT Project Manager John McCleerey
- NJDOT Resident Engineer Tony Bene
- Gannett Fleming Darryl Johnson
- Conti Enterprises Bill Koeppe
- Communication Team Leader Brian Dorf
- Attendee Introductions



AGENDA AND GOALS

- To understand overview of project
- To understand overall project status and schedule
- To establish the Environmental Control Team
- To understand environmental control items
- To form action items
- To visit site

April 28, 2005



ROUTE 18 OVERVIEW



April 28, 2005



ROUTE 18 OVERVIEW



April 28, 2005



ROUTE 18 OVERVIEW



April 28, 2005



FAST FACTS

- 2 mile corridor reconstruction
- 5 miles of new M.U.P. and sidewalk
- 5 new bridges
- Pedestrian Underpass
- 22 retaining walls
- 7 noise barriers
- 16 sign structures
- 2 new signal locations and 7 improved signals
- Boyd Park Amphitheater
- Commercial Avenue Promenade
- Boyd Park Extension
- Bulkhead rehabilitation and Public Boat Launch
- Utilities relocated underground
- Architectural Treatments

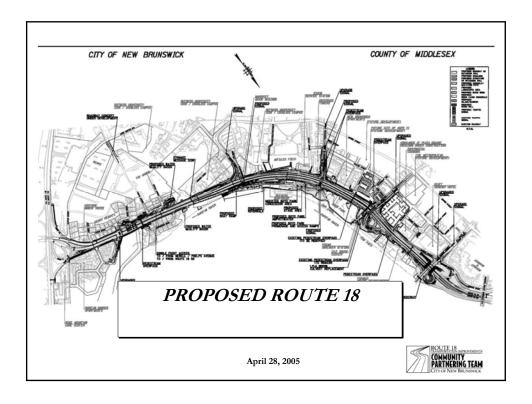
April 28, 2005



ENVIRONMENTAL FAST FACTS

- Stream Encroachment Permit
- Waterfront Development Permit
- Freshwater Wetlands General Permit
- Water Quality Certificate
- Treatment Works Approval
- Potable Water Supply
- Army Corps of Engineers Application
- Authorization to Discharge B4B General Permit
- Soil Erosion and Sediment Control
- Archaeology Monitoring Plan
- Vibration Monitoring
- Architectural Treatment Mock-up
- Memorandum of Agreement

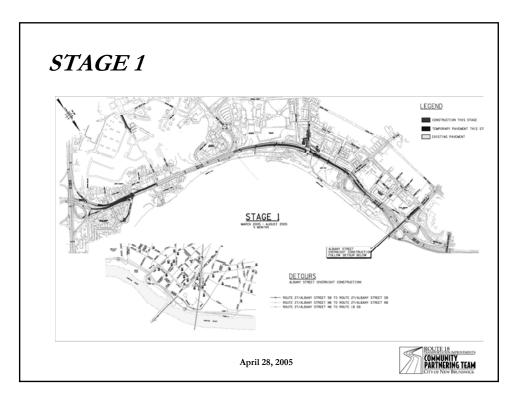




CONSTRUCTION STAGING OVERVIEW

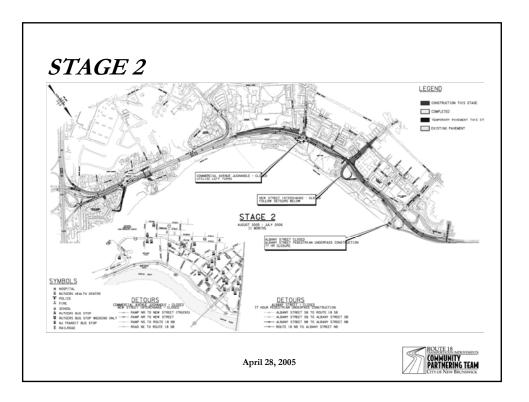
- Eight general stages
- 50 months
- Contract Special Provisions





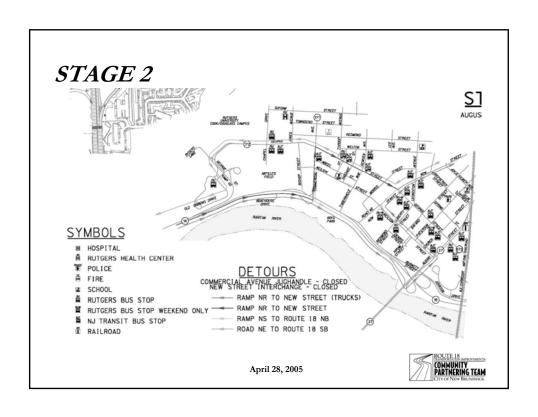
- Close Crest Road
- No local street detours
- Construct Albany Street, Burnet to Neilson
- Median Removal
- Temporary pavement overlays and widening
- DMS south of Route U.S. 1
- Phelps Avenue Extension
- Utility relocations

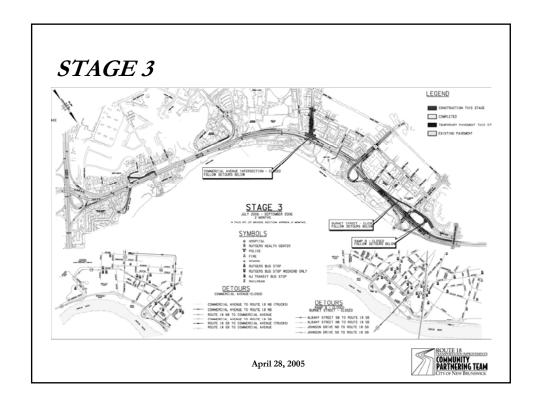




- Close Dewey Drive, Carpender Road South Access, New Street Interchange
- Open double left turns at Commercial Avenue
- Incentive for early completion



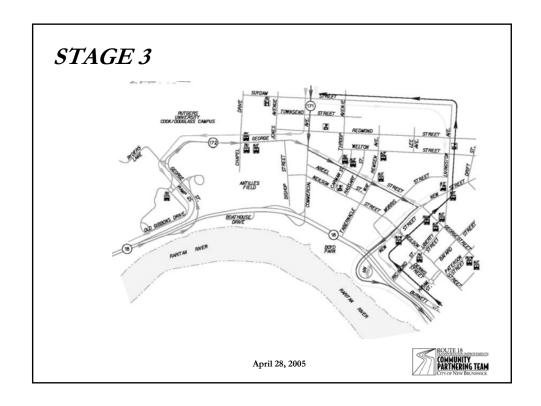


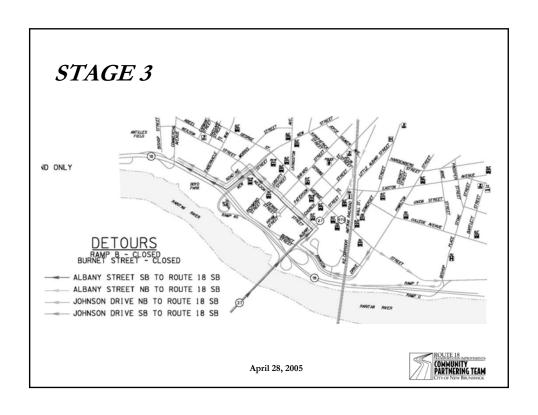


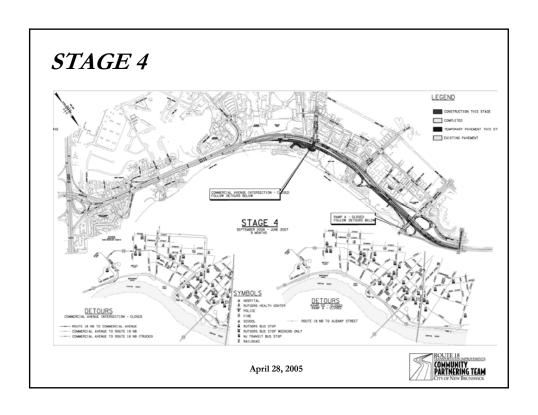
- Open New Street Interchange
- Close Commercial Avenue left turns from NB
- Complete city side of Commercial Avenue Interchange
- Continue section 1 of Albany Street Bridge
- Incentive for early completion

April 28, 2005





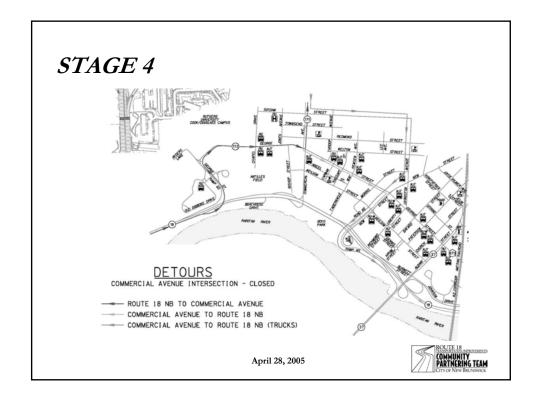


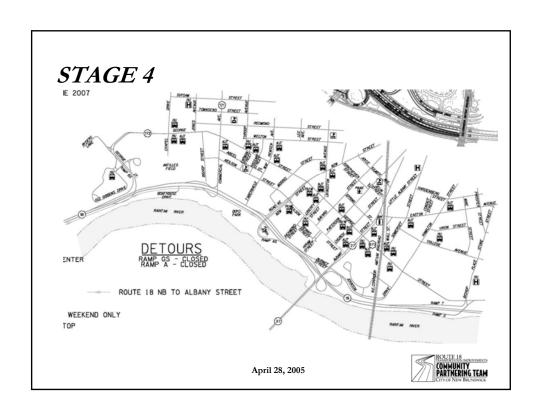


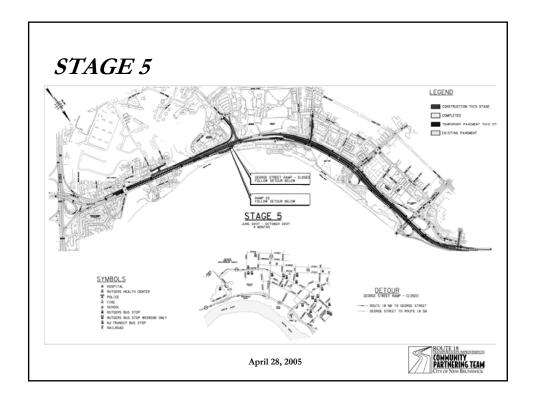
- Commercial Avenue SB, Burnett Street, and Richmond Street access SB, and Albany Street ramp access to SB restored
- Open Johnson Drive left turn access to SB
- Close Albany Street ramp access from NB
- Construct Albany Street Underpass
- Complete Commercial Avenue Interchange
- Construct section 2 of Albany Street bridge
- Incentive for early completion

April 28, 2005





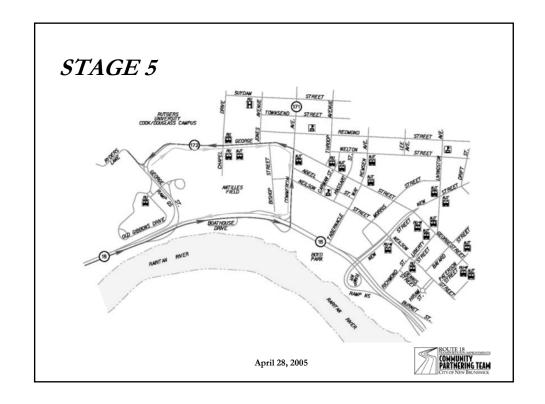


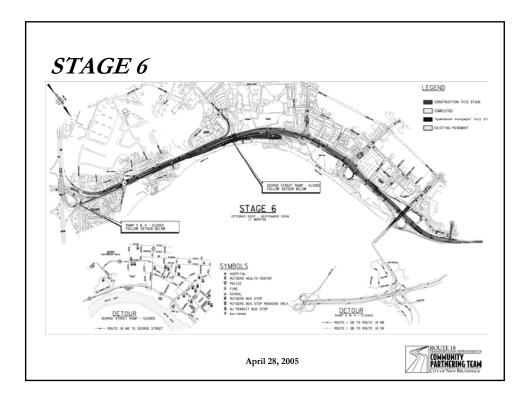


- Open Commercial Avenue Interchange
- Albany Street ramp access from NB restored
- Construct section 3 of Albany Street Bridge
- Close George Street access
- Construct campus side of George Street and Route 18 Freeway section
- Incentive for early completion

April 28, 2005

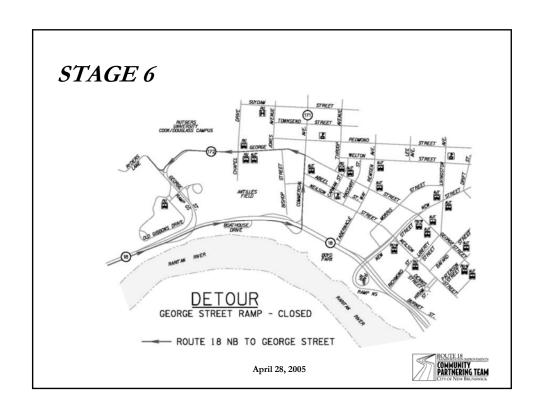


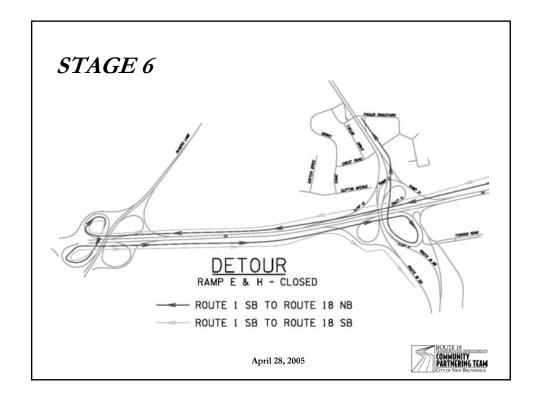


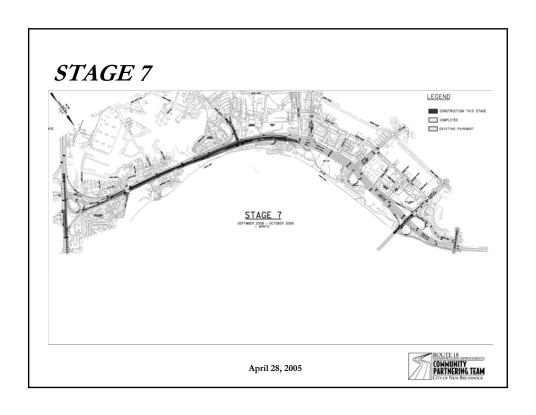


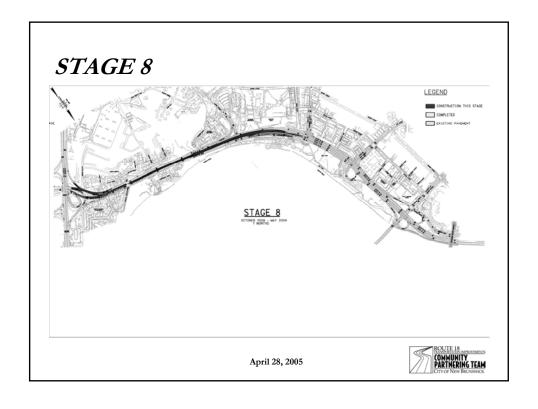
- George Street access to SB restored
- Open new Newell / Phelps access
- Close Route U.S. 1 SB ramps to Route 18 (31 days)
- Reconstruct Albany Street underneath completed bridge
- Construct Route 18 NB, Paulus to George
- Incentive for early completion











TRAFFIC MANAGEMENT

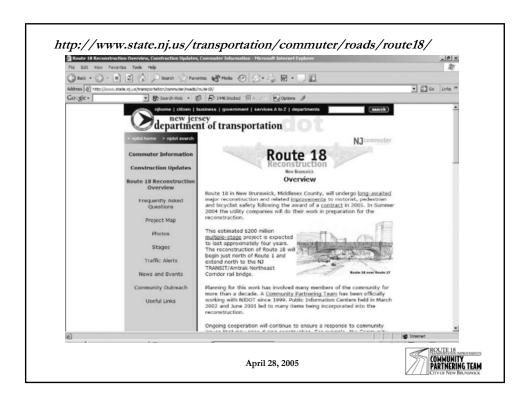
- Allowable lane closure timeframes
- Incentives: Early completion / acceleration incentives by interchange for detour movements
- Liquidated Damages: Lane occupancy charges and penalties for non- compliance with allowable lane closures and construction schedule
- New Brunswick and Major Stakeholder Events: Contractor Work restrictions
- Portable dynamic message boards (5)
- Emergency Towing Service
- Contractor / Engineer access to traffic signalization equipment for timing optimization
- Highway Advisory Radio-upgraded from RU Radio 530 AM

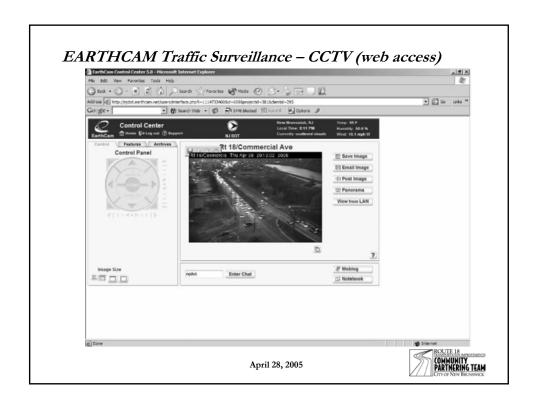
April 28, 2005



COMPLETION - SUMMER 2009







Environmental Control Items

- Reforestation
- Mock-up review procedures
- Vibration Monitor Locations
- Noise Walls
- B4B Permit Procedures
- Monitoring Well Permit Numbers
- Concrete Crusher Permit Plan
- Cultural Resources

April 28, 2005



Summary and Close



April 28, 2005

