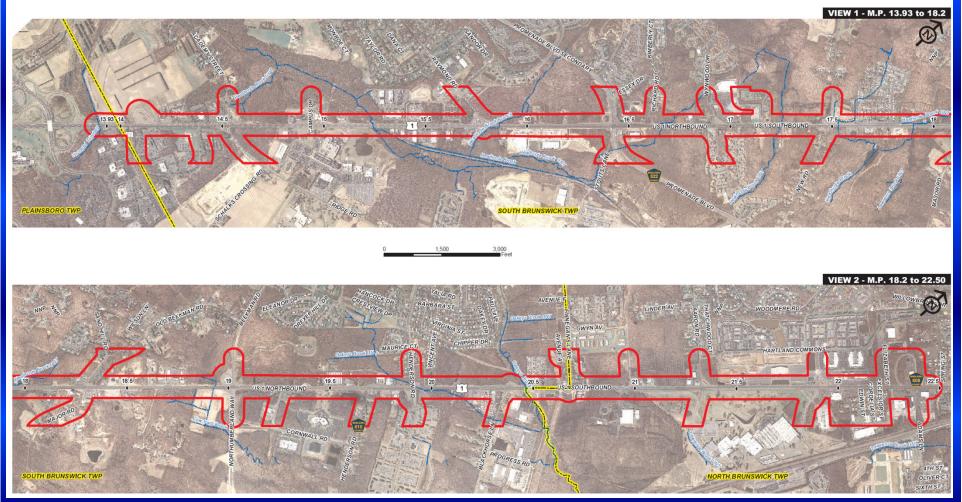
ROUTE 1, FORRESTAL ROAD TO AARON ROAD MILEPOST 13.9 TO 22.5




LOCAL OFFICIALS MEETING



New Jersey Department of Transportation **PROJECT CORRIDOR MAP** Route 1 Forrestal Road to Aaron Road (M.P. 13.93 to M.P. 22.50)







ROUTE 1 LOOKING NORTH

EXISTING HIGHWAY SECTION

- 2 12 FOOT LANES
- 10 FOOT OUTER SHOULDER
- 3 FOOT INNER SHOULDER
- DIVIDED WITH MEDIAN BARRIER





CLASSIFICATION: URBAN PRINCIPAL ARTERIAL SIGNALIZED COMMERCIAL DRIVEWAYS ADJACENT RESIDENTIAL AREAS



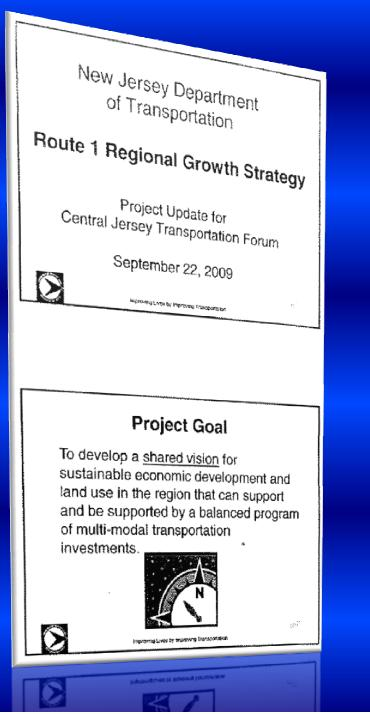
OUR GOAL

We Will Develop a Smart, Sustainable, Permittable, Multi-Modal Solution that Enhances Quality of Life & Supports Economic Growth

Integrate Studies into a Congestion Relief & Mobility Package
Define Optimal Cost Effective Solutions
Develop Complementary Strategies

OTHER PROJECTS WITHIN THE CORRIDOR:

- ROUTE 1 REGIONAL GROWTH STRATEGY
- NJ TRANSIT BUS RAPID TRANSIT
- NORTH BRUNSWICK TOD
- FINNEGAN'S LANE GRADE SEPARATION
- FINNEGAN'S LANE EXTENSION TO RT 130



PLANNING PROJECTS





Bus Rapid Transit

B

Central Jersey Transportation Forum Committee Meeting

September 22, 2009

N TRANSIT

FUTURE SITE OF NORTH BRUNSWICK TOD FORMER JOHNSON & JOHNSON SITE



Dewberry

ADDITIONAL PROJECTS AND STUDIES BY NJDOT:

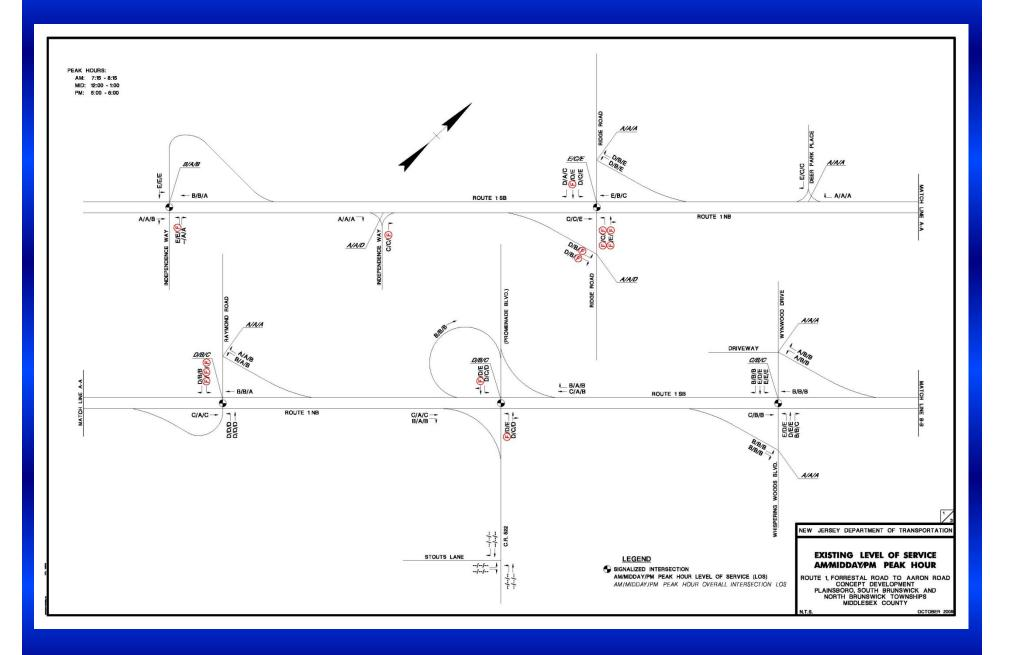
- WHISPERING WOODS ROAD WIDENING
- INSTALLATION OF MEDIAN BARRIER FENCING FROM RAYMOND ROAD TO CR 522
- SHOULDER PAVEMENT EVALUATION
- FLOODING AND MAINTENANCE RECORDS
- CONGESTION MANAGEMENT PRIORITY RANKINGS

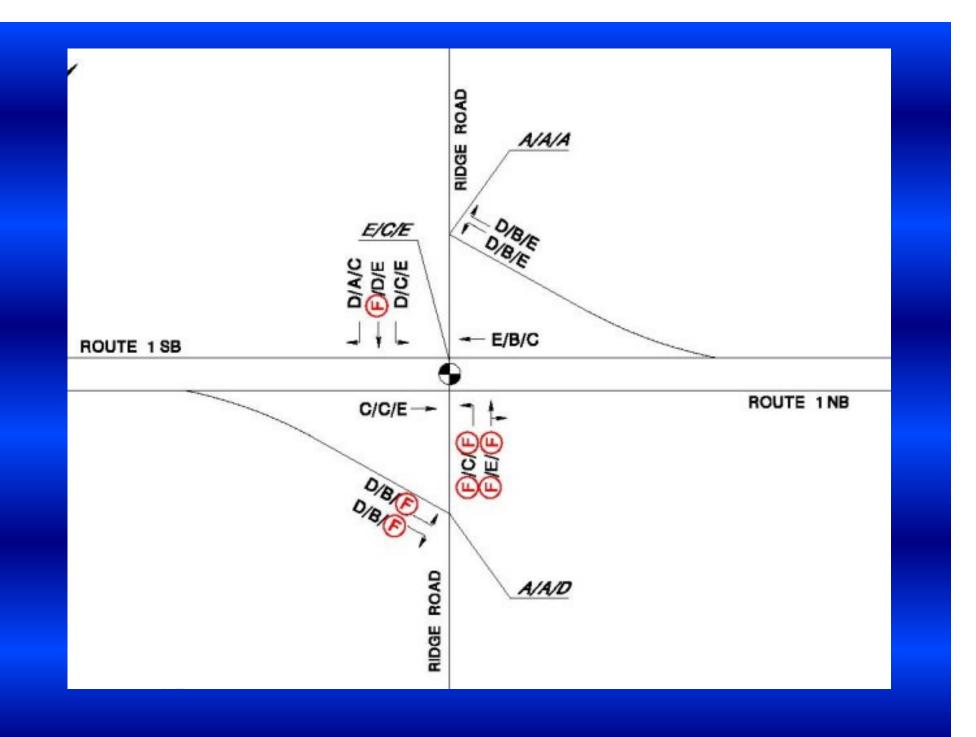
CMS Priority Ranking

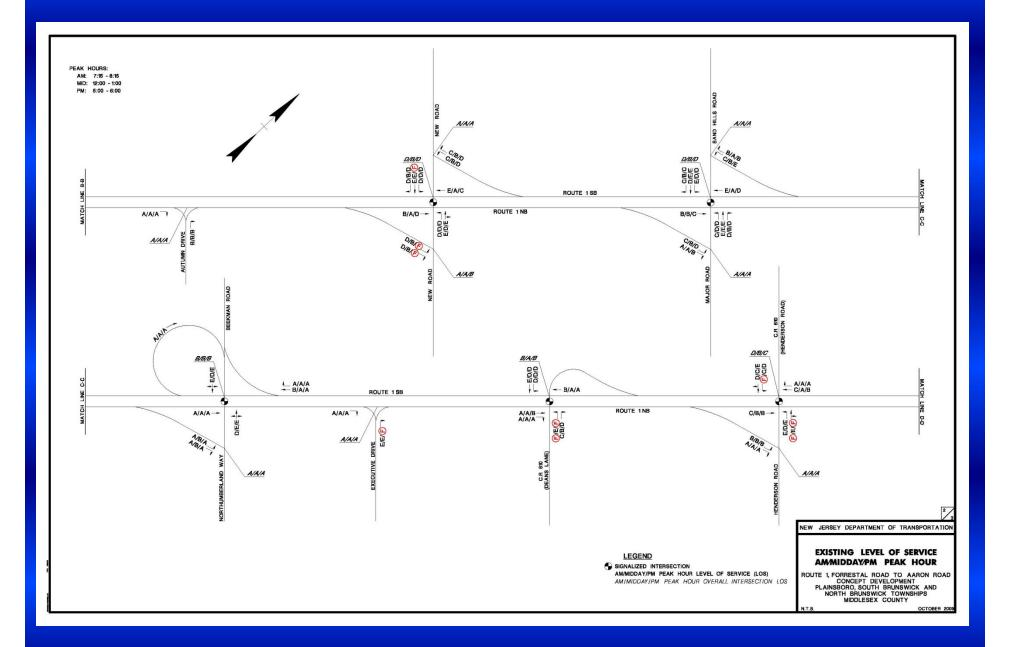
US 1 (MP 13.30 - 22.50) Plainsboro, South Brunswick & North Brunswick Twps., Middlesex County

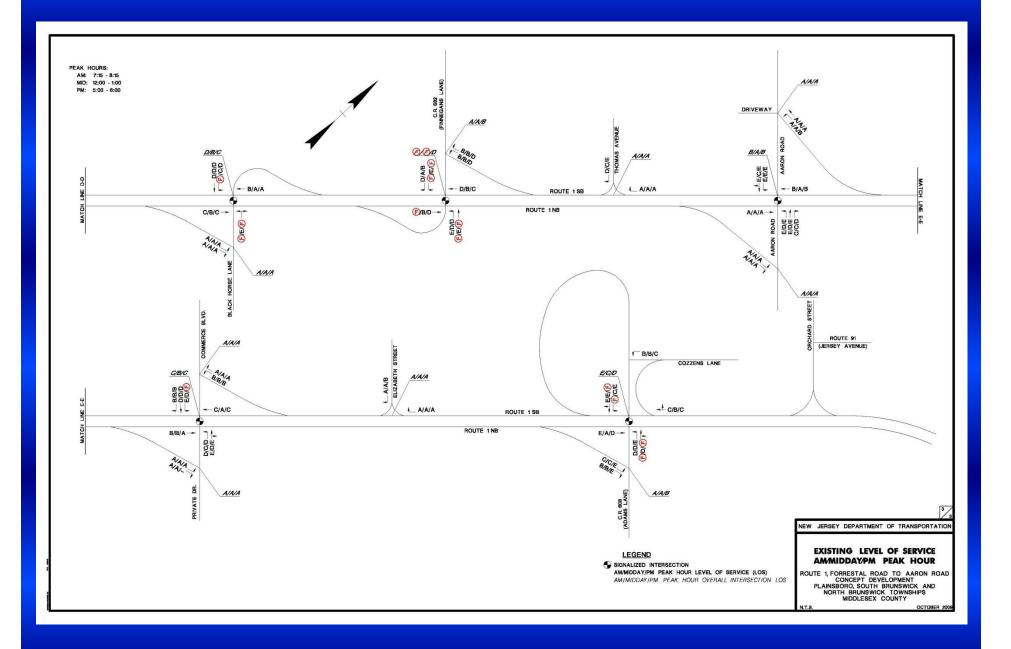
CMS Link Number	Begin Milepost	End Milepost	One-Way ADT (2006) (Veh./Day)	Overall Score	Priority Rating	System Top Percentil e	County Top Percentil e	MPO Top Percentile
FORRESTAL ROAD	12.4	13.4	29844	4.88	Low	55	68	60
COLLEGE ROAD	13.4	14.08	26686	4.36	Low	63	73	68
RIDGE ROAD	14.08	14.69	26686	7.94	High	9	12	12
CAMPUS DR/ DEER PARK PL	14.69	15.5	26686	6.96	Medium	20	34	23
RAYMOND ROAD	15.5	16.25	23248	6.03	Medium	35	52	41
PROMENADE BOULEVARD	16.25	16.7	28104	7.79	High	11	14	13
WYNWOOD DRIVE	16.7	17.2	28104	7.49	High	14	20	17
NEW ROAD	17.2	18	28104	8.66	High	4	4	5
SAND HILLS ROAD	18	18.35	28104	7.13	High	18	30	21
NORTH UMBERLAND WAY	18.35	19.35	28104	6.88	Medium	21	34	25
DEANS WAY/ HENDERSON ROAD	19.35	20.2	26624	7.16	High	17	29	21
BLACKHORSE LANE	20.2	20.7	31058	7.99	High	9	11	11
FINNEGANS LANE	20.7	21.2	32937	10	High	1	1	1
AARON ROAD	21.2	21.7	32937	5.66	Medium	42	58	47
COMMERCE BOULEVARD	21.7	22.4	36246	6.24	Medium	32	46	37
COZZENS LANE	22.4	22.7	36246	7.64	High	12	17	15

Priority Ratings are based on the Overall Score of 0 to 10, as follows: HIGH = 7.0+ MEDIUM = 5.0 - 6.9 LOW < 5.0

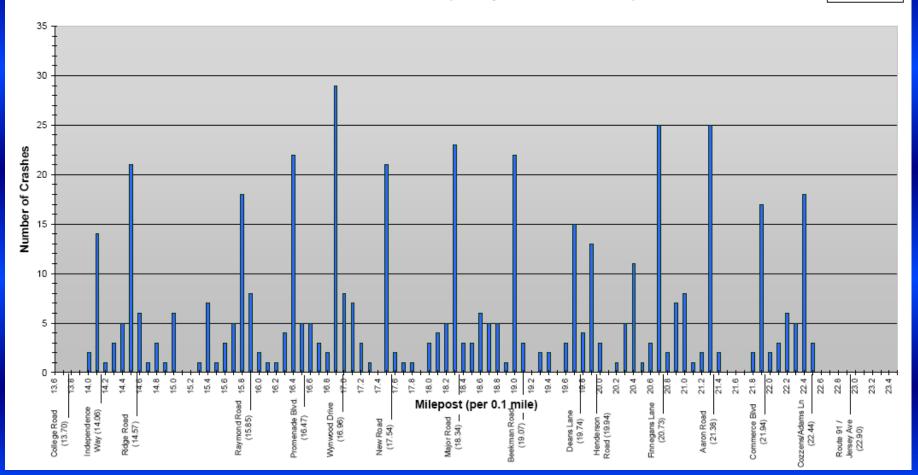








Route 1 Crashes (Mileposts 13.6-23.3)



2008 Crashes

POSSIBLE ENVIRONMENTAL CONSTRAINTS:

- WETLANDS
- RIPARIAN ZONES
- DEFORESTATION
- BALD EAGLE, WOOD TURTLE, BOG TURTLE AND INDIANA BAT HABITATS
- HISTORIC SITES
- MINORITY AND OVER 65 YEARS AGE POPULATIONS
- AREAS OF KNOWN CONTAMINATION

CONCEPT DEVELOPMENT DESIGN SCHEDULE

DEVELOP PURPOSE AND NEED STATEMENT MARCH 2010

DEVELOP ALTERNATIVES / IDENTIFY BREAKOUT PROJECTS JUNE 2010

COMPLETE CONCEPT DEVELOPMENT REPORT DECEMBER 2010

COMMUNITY OUTREACH

- COMMUNITY OUTREACH PROCESS
 - PROJECT WEBSITE

http://www.state.nj.us/transportation/works/ studies/rte1forrestaltoaaron/

- PUBLIC MEETINGS
- CORRIDOR ADVISORY COMMITTEE (CAC)
 - MEMBER'S LIST
 - POSSIBLE MEETING DATE
 - CAC PORTFOLIO

ANY QUESTIONS OR COMMENTS ?