

State of New Jersey Department of Environmental Protection Geological Survey

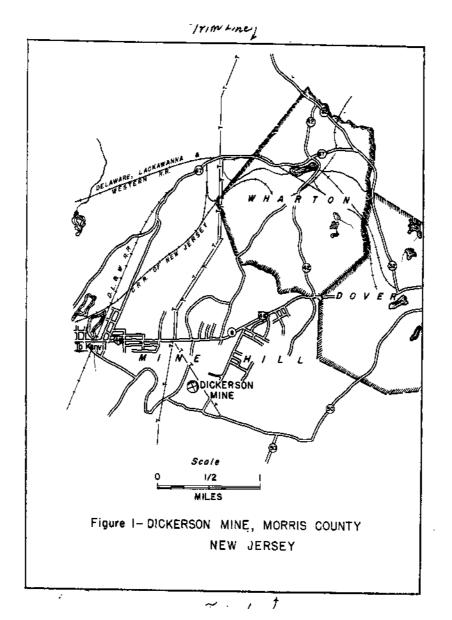


Information Disclaimer

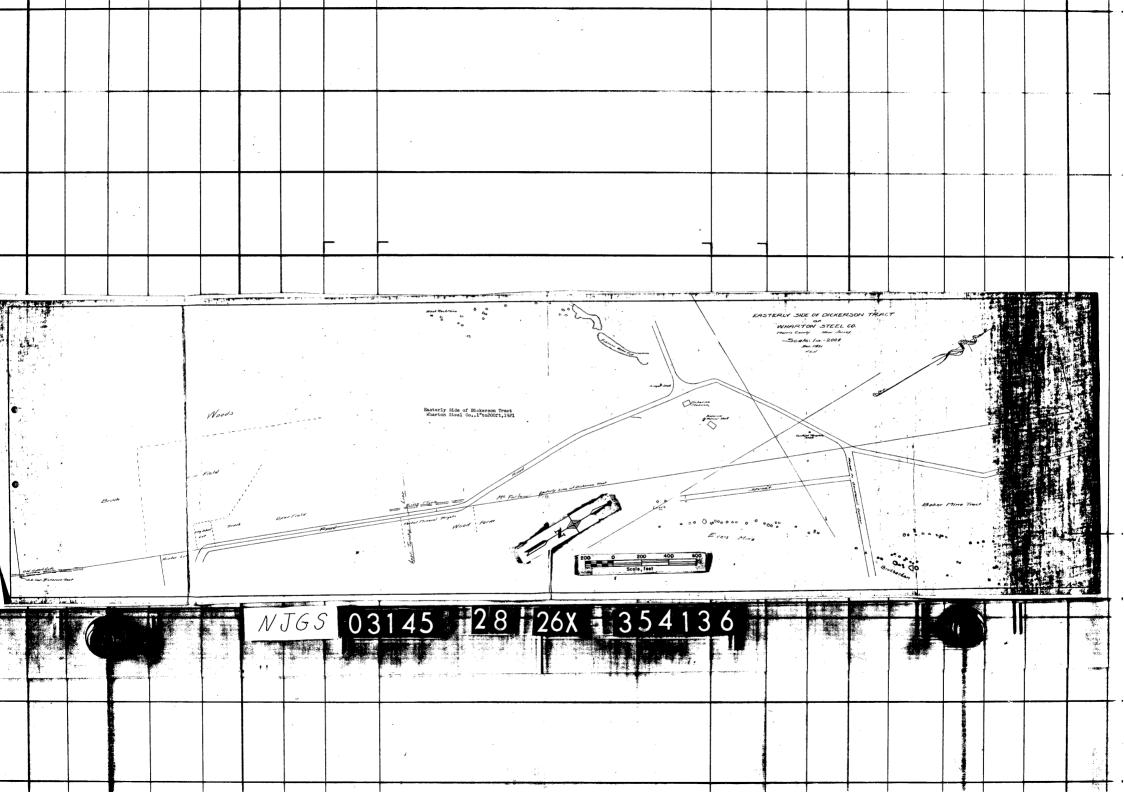
The State of New Jersey makes great effort to provide secure, accurate and complete information. However, portions of the information contained here may be incorrect or not current.

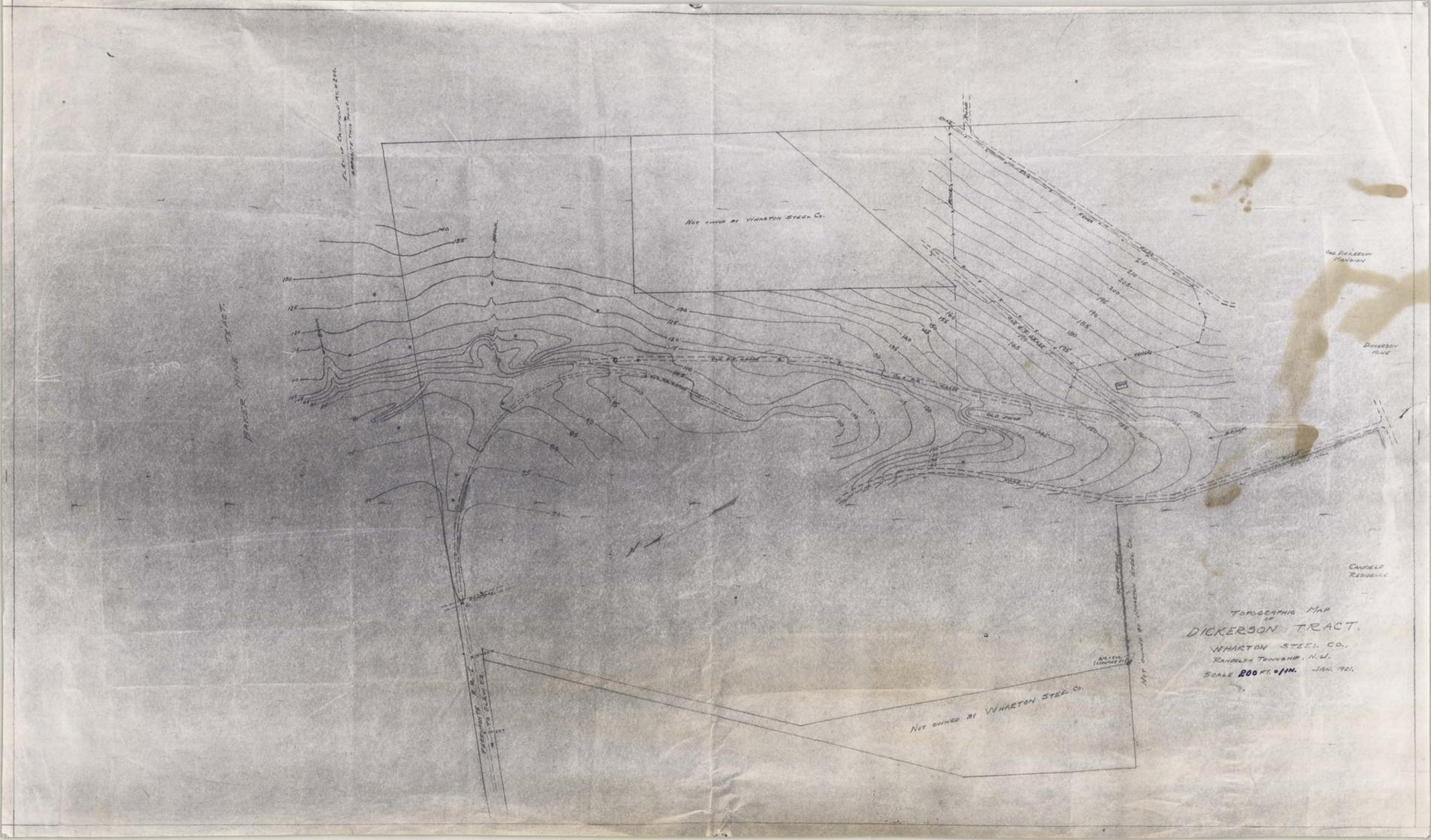
The State of New Jersey, its officers, employees or agents shall not be liable for damages or losses of any kind arising out of or in connection with the use or performance of information, including but not limited to, damages or losses caused by reliance upon the accuracy or timeliness of any such information, or damages incurred from the viewing, distributing, or copying of those materials.

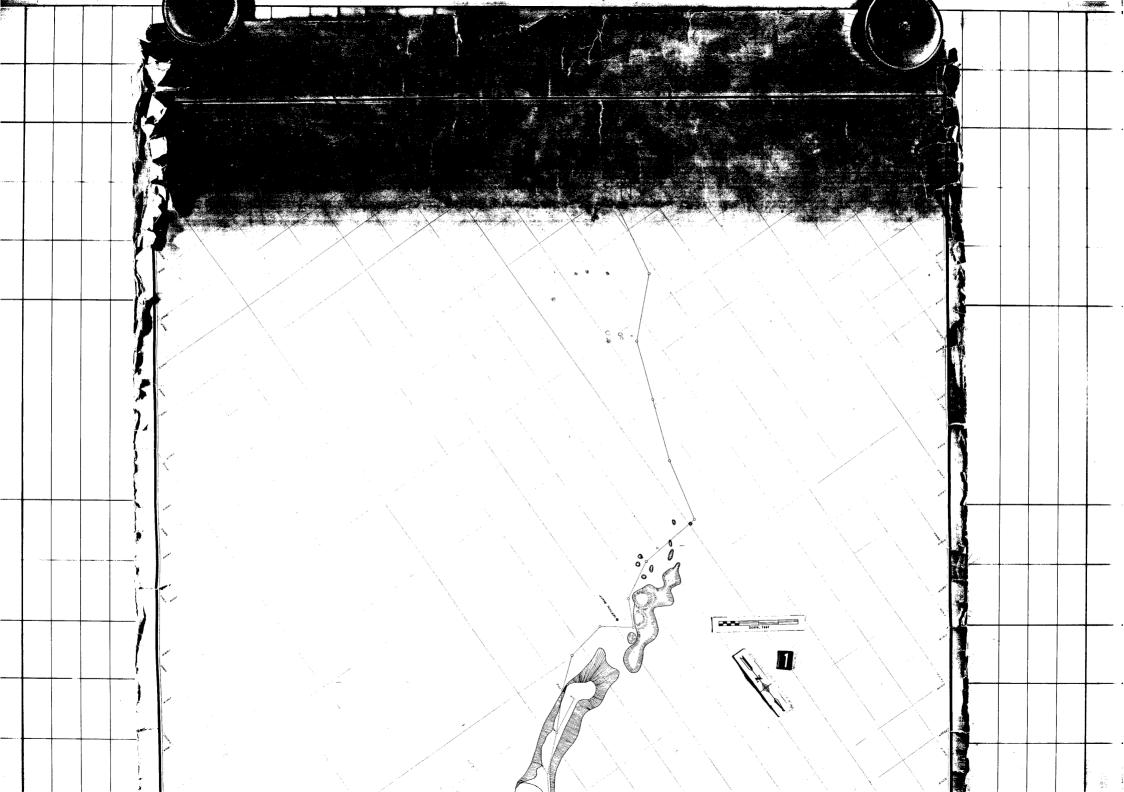
The materials and information provided here are provided "as is." No warranty of any kind, implied, expressed, or statutory, including but not limited to the warranties of non-infringement of third party rights, title, merchantability, fitness for a particular purpose, and freedom from computer virus, is given with respect to the contents of this document.



30002 325 14.5.1 300754







DICKERSON TRACT

MARREN FOUNDRY & PIPE CORP.

MT. HOPE MINE

WHARTON, N.J.

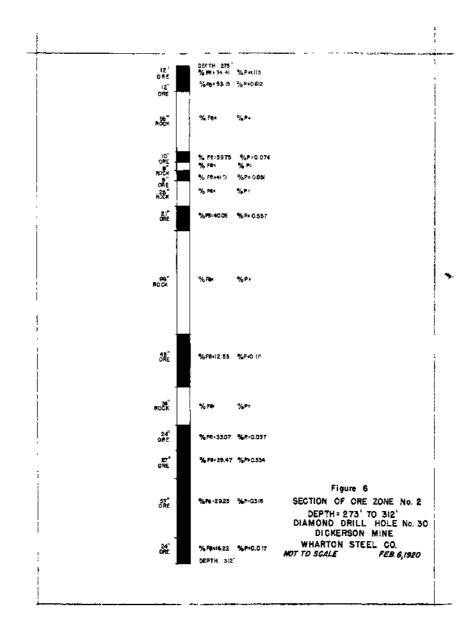
DATE: OCT. 28, 1942. COMP. DRWG'S: MIO

October 1970

ELEX = 923.13'.

ELEV. = + 900.00

FIG. 4



30002 320 14.5:1 300749