

State of New Jersey Department of Environmental Protection Geological Survey

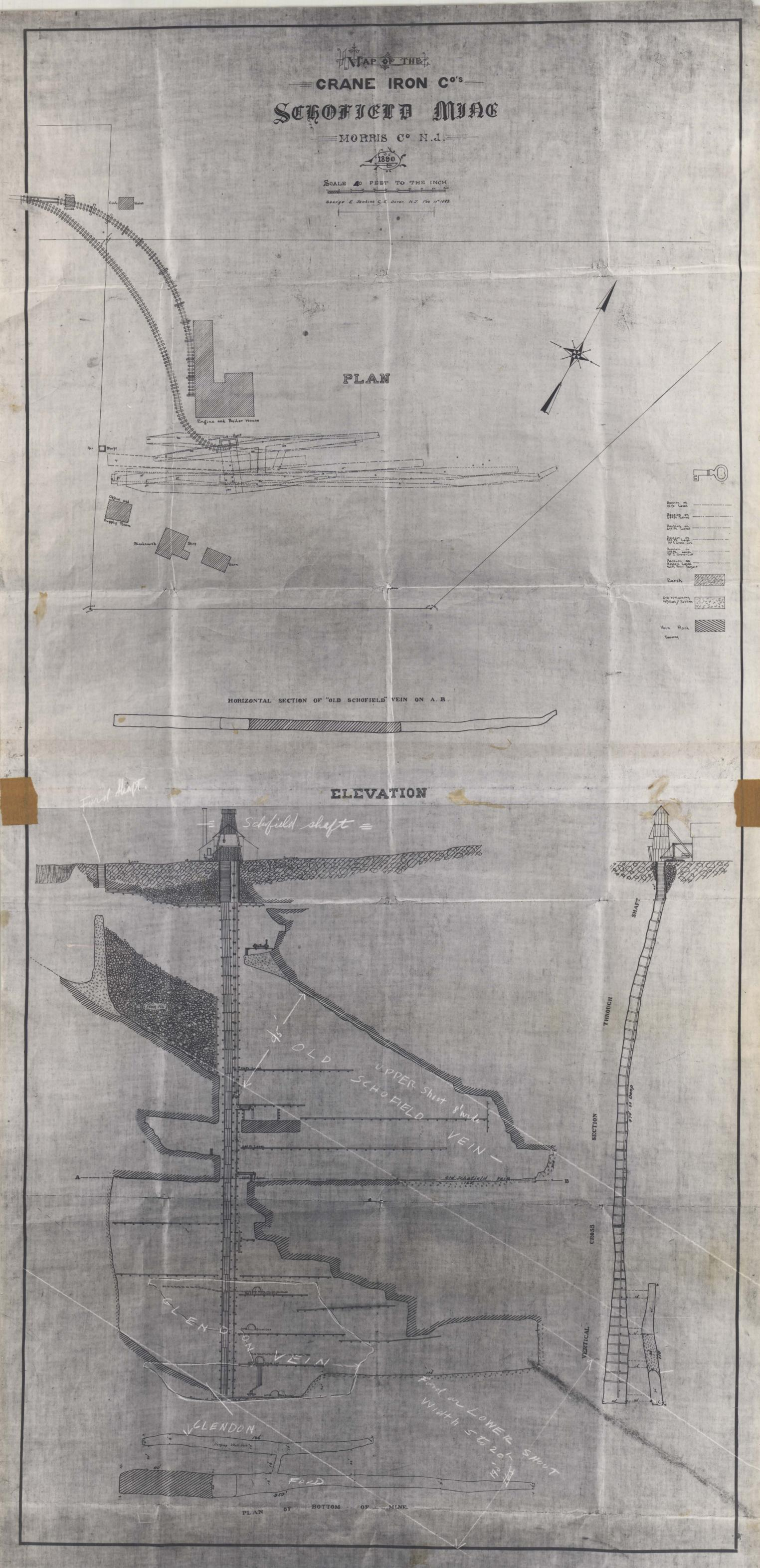


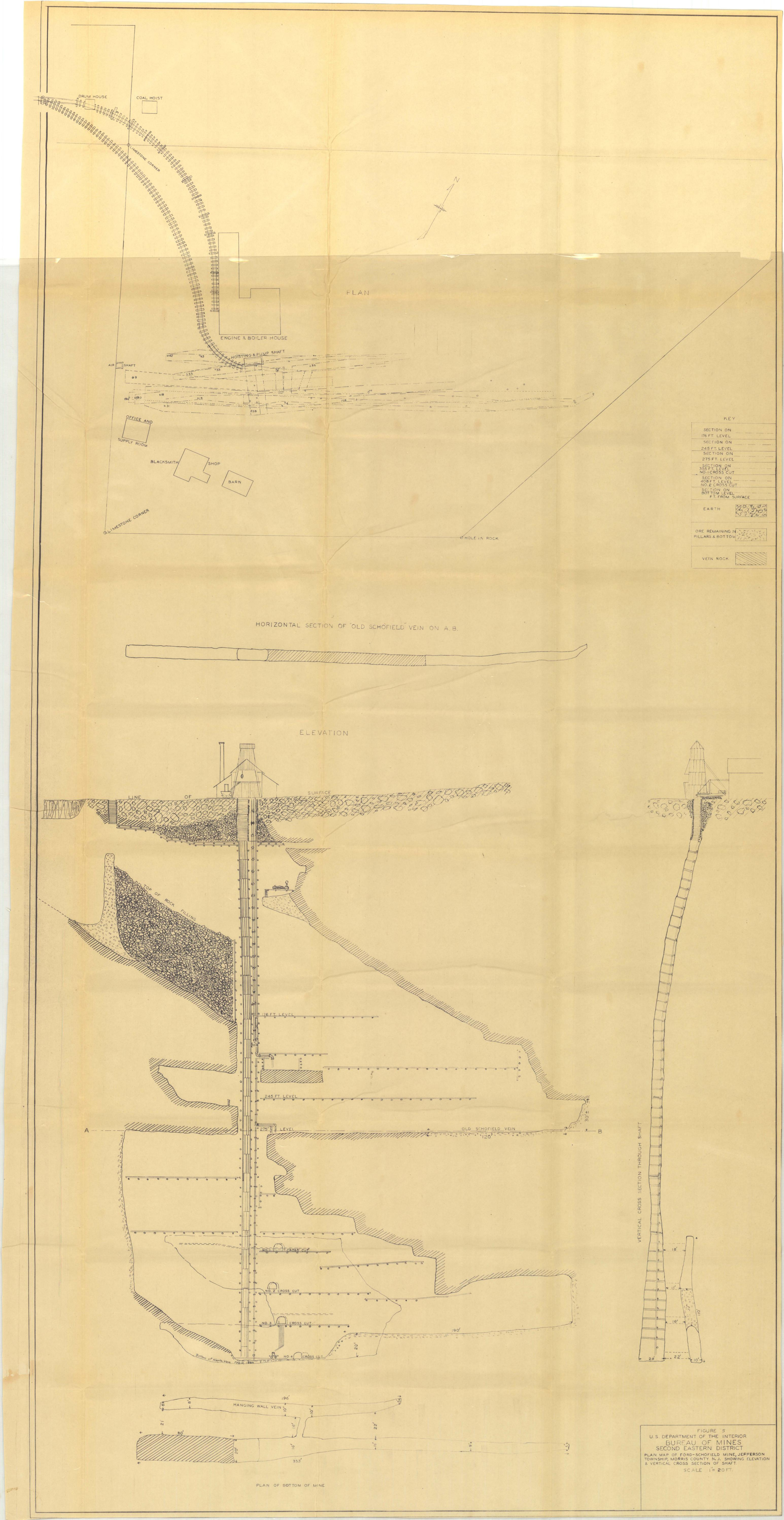
Information Disclaimer

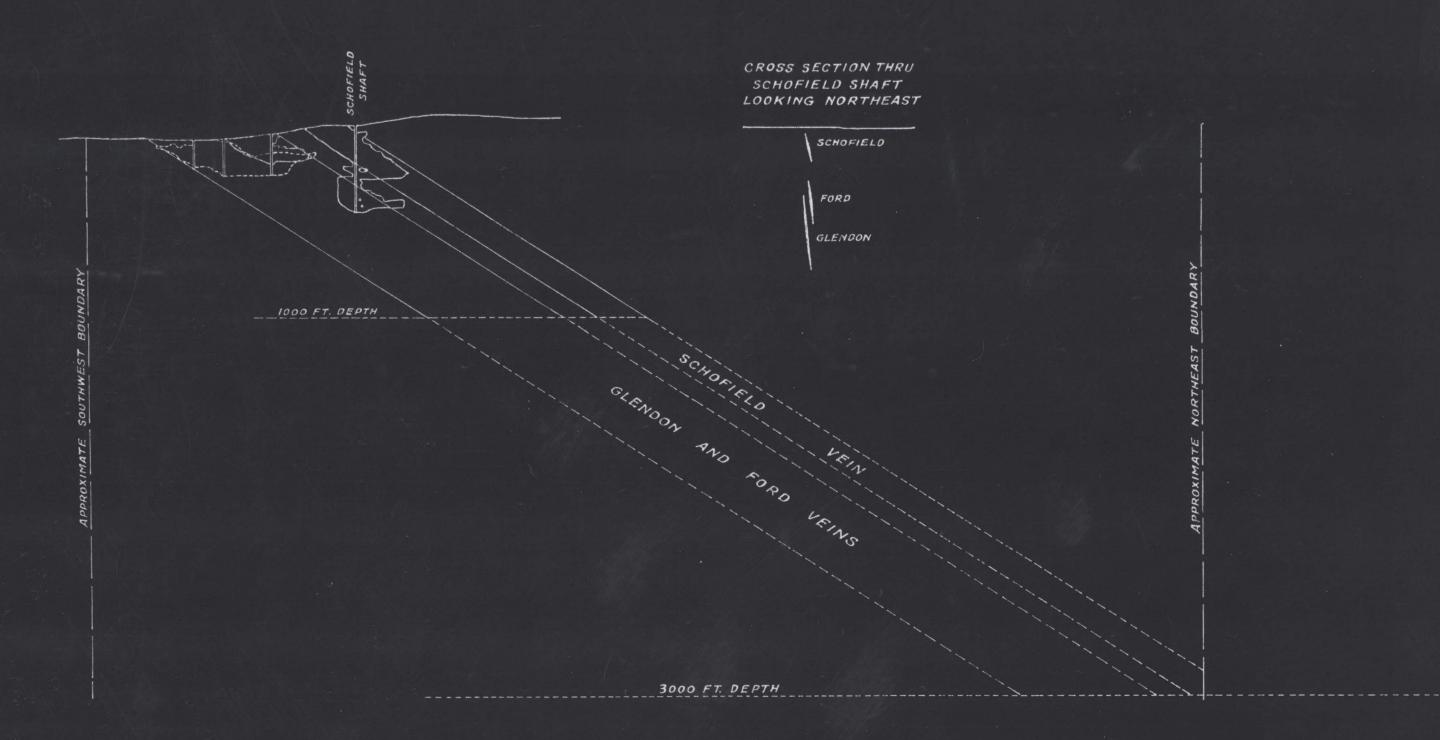
The State of New Jersey makes great effort to provide secure, accurate and complete information. However, portions of the information contained here may be incorrect or not current.

The State of New Jersey, its officers, employees or agents shall not be liable for damages or losses of any kind arising out of or in connection with the use or performance of information, including but not limited to, damages or losses caused by reliance upon the accuracy or timeliness of any such information, or damages incurred from the viewing, distributing, or copying of those materials.

The materials and information provided here are provided "as is." No warranty of any kind, implied, expressed, or statutory, including but not limited to the warranties of non-infringement of third party rights, title, merchantability, fitness for a particular purpose, and freedom from computer virus, is given with respect to the contents of this document.





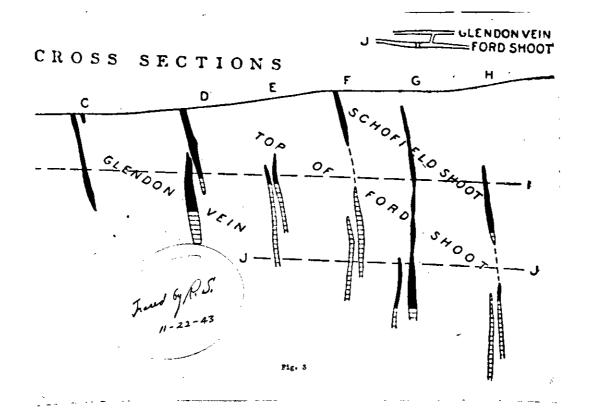


SCHOFIELD MINE LONGITUDINAL PROJECTION GLENDON, FORD AND SCHOFIELD VEINS

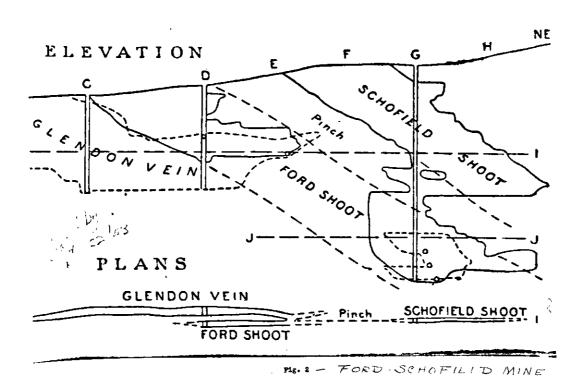
0 500 1000 150 SCALE OF FEET

REPORT OF W. SPENCER HUTCHINSON
MINING ENGINEER

BOSTON, MASS. JANUARY 30, 1923.



30002 412 14.5.1 300841



30002 411 14.5:12300840