

#### State of New Jersey Department of Environmental Protection Geological Survey

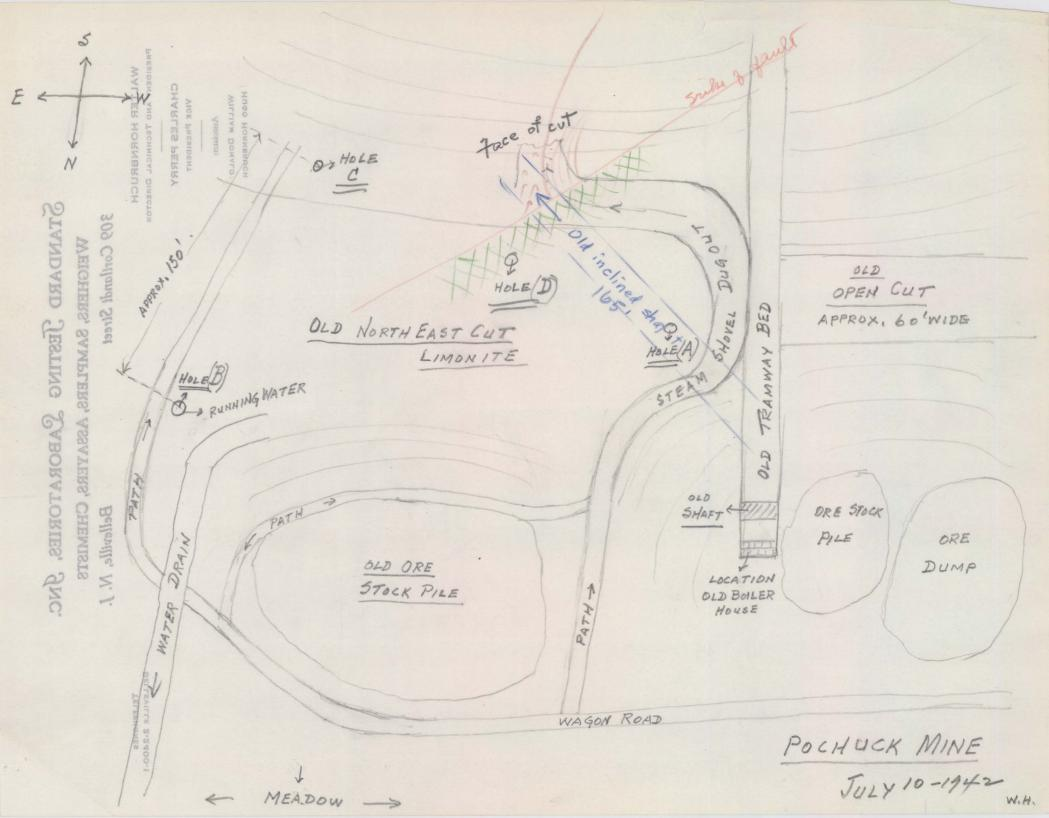


#### **Information Disclaimer**

The State of New Jersey makes great effort to provide secure, accurate and complete information. However, portions of the information contained here may be incorrect or not current.


The State of New Jersey, its officers, employees or agents shall not be liable for damages or losses of any kind arising out of or in connection with the use or performance of information, including but not limited to, damages or losses caused by reliance upon the accuracy or timeliness of any such information, or damages incurred from the viewing, distributing, or copying of those materials.

The materials and information provided here are provided "as is." No warranty of any kind, implied, expressed, or statutory, including but not limited to the warranties of non-infringement of third party rights, title, merchantability, fitness for a particular purpose, and freedom from computer virus, is given with respect to the contents of this document.




## · DIAMOND DRILL PROSPECT MOLES · POCHUCK MINE · M. AFEE · NEW JERSEY ·


### · DRILL HOLE ·



#### · DRILL HOLE ·




· DRILL HOLE ·



·DRILL HOLE ·

ATE	DRILLED	LOG	DEPTH	CORE	· REMARKS ·
APR.8	22.0"		0-0"	NONE	Drove 4" diameter casing through compact SAND & GRAVEL.
APR. 9	20:0:		-42-0*	NONE	Drove Casing through SAND & GRAVEL.
APR. 10	(13.0."		-55 <u>'</u> 0	,9~9	Drilled BROKEN, SEAMY LIMESTONE.
APR.13	,,0~//		-66-0	6-7.	On Apr. 11th. could not drill deeper than 55:0" so started new hole and drove casing to -42:0". Drilled with 3" shot bit to -55:0"  DRILLED SCAMY WHITE LIMESTONE with RED INTRUSIONS.
APR. 14	19:0.			13.4"	DRILLED SEAMY LIMESTONE, RED INTRUSIONS.
	8.0.1		85-0	1.4.	SEAMY & BROKEN LIMESTONE
APR. 15	,0,01		-90°0	0.00	SEAMY & BROKEN LIMESTONE N.B. WATER FLOWS FROM HOLE
	(2,-0.,		1/2 -00 0	10:5"	SEAMY & BROKEN LIMESTONE. RED INTRUSIONS.
APR. 16	5.0"		7 11 11-117-0	17.1	VERY SEAMY LIMESTONE HOLE CAVE
	* 4.0.		721'-0		VERY SERMY LIMESTONE.
	12:0"		7 7 7 7 7 7 7 7 7 7 7 7 7 7 7 7 7 7 7	0'	11002
90R.17	14.6"	A THE LEXT SEE THE	HINE THE HEAT 1425		SOFT & SEAMY LIMESTONE. HOLE CAVES BADLY.
A P.K. 18	* '9-'0/ >		H 7 158	ò	VERY SOFT LIMESTONE ,  HOLE CAVES BADLY.  Tred Stopped by MR SMITH ON APT. 18,  SEPTH 158-0".

# ·DRILL HOLE ·

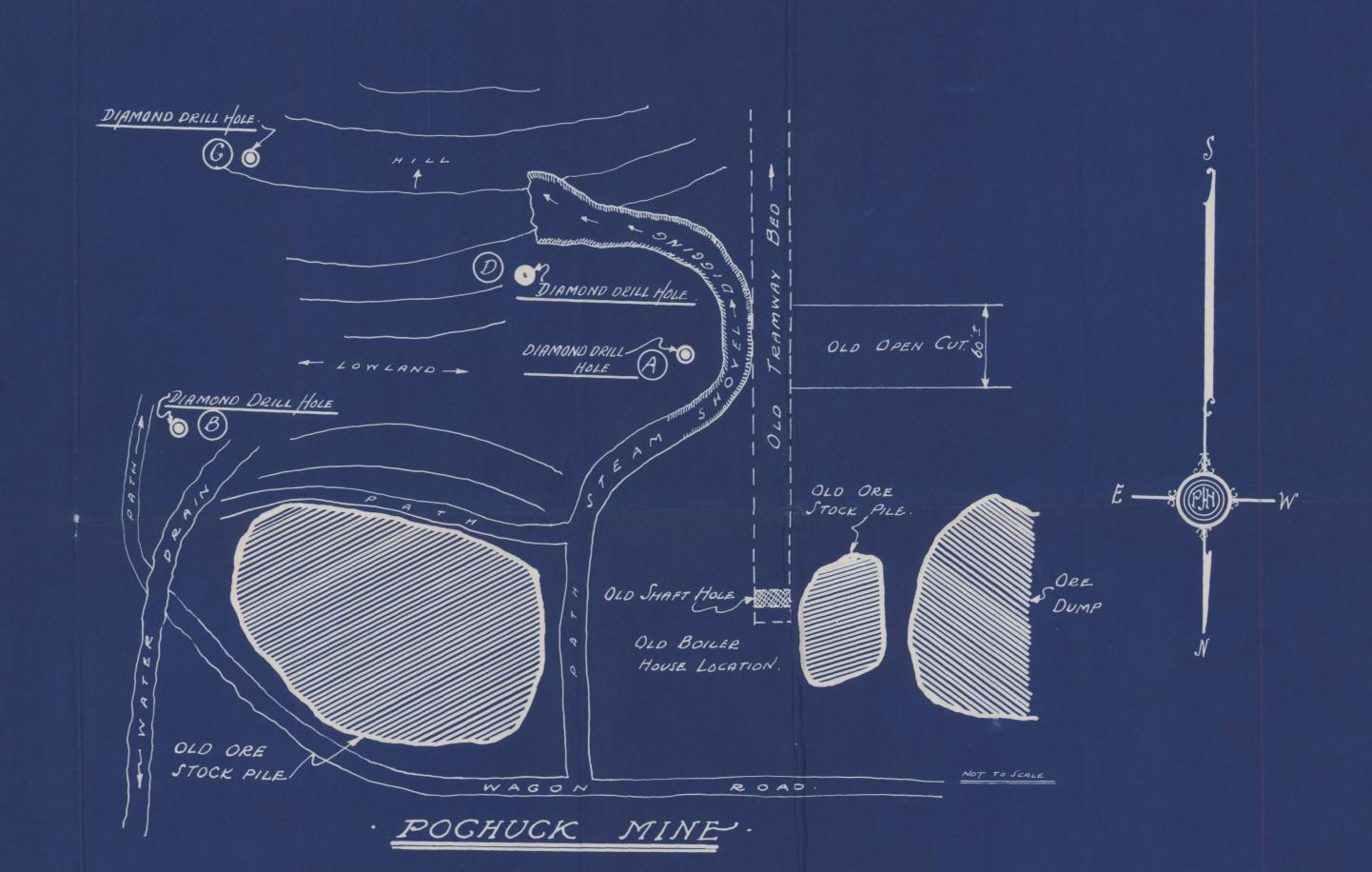


DRILL HOLE.

DATE	DRILLED	LOG		CORE	- REMARKS ·
APRIL 24	,0.9/		0-0"		BROWN SAND & CLAY.
APR11 25	32.20*		-48°0"	NONE	BROKEN ROCK, DRILLED.
APP16 27	32.0'		-50.0 -80.0	NONE 0-6"	HARD ROCK (IRON ORE)  BROKEN ROCK. DRILLED.
APRIL 28	× "0-"×		- <i>8</i> 5'0'	NONE	BROKEN ROCK, DRILLED,
APRIL 29	X .000		-94'0	NONE	BROKEN ROCK. DRILLED.

NOTE - DIAMETER CORE EXTRACTED 1 %.

ALL CORE SAMPLES ARE BOXED AND
LABELLED FOR READY IDENTIFICATION.



- · DIAMOND DRILL PROSPECTING ·
- · PUILID
- · PHILIP J. HEALEY · INC · CORE DRILL CONTRACTORS ~

· 4753·

MAY 27, 1942.

