



SUMMARY OF RESULTS – FIBI025



1. Stream Name: Peters Brook
2. Sampling Date: 06/06/2011

3. Sampling Location: Recreational Park at Park Avenue

4. Municipality Somerville 5. County: Somerset County

6. Watershed Management Area: 9
7. Contributing Drainage Area (Sq. Mi.): 9.5

8. Electrofishing Gear: 2 Backpacks

9. FIBI Score and Rating*: R1- 34(Fair)*, R2- 28(Poor), R3- 34(Fair)

10. Habitat Score and Rating: R1- 109(Marginal), R2- 102(Marginal), R3- 89(Marginal)

11. Fishable Species Present: Yes

12. Relevant ÂMNET¹ Station Data:

Proximity of FIBI station to AMNET station: 0.04mi. US AN0376

AMNET Rating:

13. Stream Chemistries:

 $\begin{array}{ccc} Dissolved Oxygen (mg/l) & 8.05 \\ Temperature \, ^0C. & 18.80 \\ pH & 7.31 \\ Conductivity (\mu mhos/cm) & 874 \\ 14. \ Length of Stream Sampled: & 150m \\ 15. \ Water Clarity: & Clear \\ \end{array}$

16. Average Open Forest Canopy: 18%17. Discharge: 1.31cfs

18. Substrate: 60% Gravel/Sand, 15% Cobble, 15% Silt, 10% Concrete

19. Habitat: 5% Riffle, 70% Run, 25% Pool

20. Snags:Yes21. Periphyton:Slight22. Submerged Aquatic Vegetation:No

23. Outfalls: 1- 30" Metal, 1- 18" Metal

24. Number of Fish Species Identified:2025. Total Number of Fish Collected:96026. Number of Fish With Anomalies:10

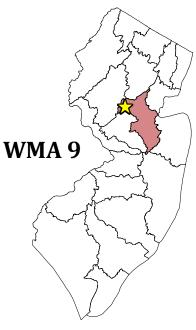
¹ AMNET is the acronym for the DEP's ambient benthic macroinvertebrate monitoring network – a series of 820 monitoring stations located throughout the state's waterways that collects data on the health of bottom dwelling stream fauna which in turn is used to assess general water quality

Round 1 data was scored prior to the FIBI metric recalibration.



FIBI025 - R3 Peters Brook Park Avenue

Somerville Boro
Somerset



- Start
- Finish

FIBI025- Peters Brook @ Park Avenue Date Sampled - 6/6/2011	Excellent	Good	Fair	Poor
# of Fish Species			Score 5	
# of Benthic Insectivorous Species (BI) (excluding White Suckers and Bullheads)			5	
# of Trout and Centrarchid Species (excluding Green Sunfish and Bluegill)			5	
# of Intolerant Species (IS)			3	
Proportion of Tolerant Individuals			3	
Proportion of Individuals as Generalists			1	
Proportion of Individuals as Insectivorous Cyp	prinids		1	
Proportion of Individuals as Trout OR	*whichever gives better	score		
Proportion of Individuals as Piscivores (exclu	ding American Eel)*		1	
# of Individuals in Sample (excluding Tolerant Species)			5	
Proportion of Individuals w/disease/anomalies (excluding blackspot)	S		5	
Total			34	

Stream Rating		
45-50	Excellent	
37-44	Good	
29-36	Fair	
10-28	Poor	

HABITAT ASSESSMENT FOR HIGH GRADIENT STREAMS - Peters Brook (FIBI025) - 6/6/2011

	Condition Category				
	Optimal	Suboptimal	Marginal	Poor	
1. Epifaunal Substrate /Available Cover	Greater than 70% of substrate favorable for epifaunal colonization and fish cover; mix of snags, submerged logs, undercut banks, cobble or other stable habitat and at stage to allow full colonization potential (i.e., logs/snags that are not new fall and not transient).	40-70% mix of stable habitat; well-suited for full colonization potential; adequate habitat for maintenance of populations; presence of additional substrate in the form of newfall, but not yet prepared for colonization (may rate at high end of scale).	20-40% mix of stable habitat; habitat availability less than desirable; substrate frequently disturbed or removed.	Less than 20% stable habitat; lack of habitat is obvious; substrate unstable or lacking.	
SCORE: 14	20 19 18 17 16	15 14 13 12 11	10 9 8 7 6	5 4 3 2 1 0	
2. Embeddedness	Gravel, cobble, and boulder particles are 0-25% surrounded by fine sediment. Layering of cobble provides diversity of niche space	Gravel, cobble, and boulder particles are 25-50% surrounded by fine sediment.	Gravel, cobble, and boulder particles are 50-75% surrounded by fine sediment.	Gravel, cobble, and boulder particles are more than 75% surrounded by fine sediment.	
SCORE: 11	20 19 18 17 16	15 14 13 12 11	10 9 8 7 6	5 4 3 2 1 0	
3. Velocity/Depth Regimes	All 4 velocity/depth regimes present (slow-deep, slow-shallow, fast-deep, fast-shallow). (slow is <0.3 m/s, deep is >0.5 m)	Only 3 of the 4 regimes present (if fast-shallow is missing, score lower than if missing other regimes).	Only 2 of the 4 habitat regimes present (if fast-shallow or slow-shallow are missing, score low).	Dominated by 1 velocity / depth regime (usually slow-deep).	
SCORE: 11	20 19 18 17 16	15 14 13 12 11	10 9 8 7 6	5 4 3 2 1 0	
4. Sediment Deposition	Little or no enlargement of islands or point bars and less than 5% (<20% for low-gradient streams) of the bottom affected by sediment deposition.	Some new increase in bar formation, mostly from gravel, sand or fine sediment; 5-30% (20-50% for low-gradient) of the bottom affected; slight deposition in pools.	Moderate deposition of new gravel, sand or fine sediment on old and new bars; 30-50% (50-80% for low-gradient) of the bottom affected; sediment deposits at obstructions, constrictions, and bends; moderate deposition of pools prevalent.	Heavy deposits of fine material, increased bar development; more than 50% (80% for low-gradient) of the bottom changing frequently; pools almost absent due to substantial sediment deposition.	
SCORE: 6	20 19 18 17 16	15 14 13 12 11	10 9 8 7 6	5 4 3 2 1 0	
5. Channel Flow Status	Water reaches base of both lower banks, and minimal amount of channel substrate is exposed.	Water fills >75% of the available channel; or <25% of channel substrate is exposed.	Water fills 25-75% of the available channel, and/or riffle substrates are mostly exposed.	Very little water in channel and mostly present as standing pools.	
SCORE: 17	20 19 18 17 16	15 14 13 12 11	10 9 8 7 6	5 4 3 2 1 0	
6. Channel Alteration	Channelization or dredging absent or minimal; stream with normal pattern.	Some channelization present, usually in areas of bridge abutments; evidence of past channelization, i.e., dredging, (greater than past 20 yr) may be present, but recent channelization	Channelization may be extensive; embankments or shoring structures present on both banks; and 40 to 80% of stream reach channelized and disrupted.	Banks shored with gabion or cement; over 80% of the stream reach channelized and disrupted. In stream habitat greatly altered or removed entirely.	
SCORE: 5	20 19 18 17 16	is not present. 15 14 13 12 11	10 9 8 7 6	5 4 3 2 1 0	
7. Frequency of Riffles (or bends)	Occurrence of riffles relatively frequent; ratio of distance between riffles divided by width of the stream <7:1 (generally 5 to 7); variety of habitat is key. In streams where riffles are continuous, placement of boulders or other large, natural obstruction is important.	Occurrence of riffles infrequent; distance between riffles divided by the width of the stream is between 7 to 15.	Occasional riffle or bend; bottom contours provide some habitat; distance between riffles divided by the width of the stream is between 15 to 25.	Generally all flat water or shallow riffles; poor habitat; distance between riffles divided by the width of the stream is a ratio of >25.	
SCORE: 4	20 19 18 17 16	15 14 13 12 11	10 9 8 7 6	5 4 3 2 1 0	
8. Bank Stability (score each bank) Note: determine left or right side by facing downstream.	Banks stable; evidence of erosion or bank failure absent or minimal; little potential for future problems. <5% of bank affected.	Moderately stable; infrequent, small areas of erosion mostly healed over. 5-30% of bank in reach has areas of erosion.	Moderately unstable; 30-60% of bank in reach has areas of erosion; high erosion potential during floods.	Unstable; many eroded areas; "raw" areas frequent along straight sections and bends; obvious bank sloughing; 60- 100% of bank has erosional scars.	
SCORE: 4 (LB)	Left 10 9	8 7 6	5 4 3	2 1 0	
9. Bank Vegetative Protection (score each bank)	Right 10 9 More than 90% of the streambank surfaces and immediate riparian zone covered by native vegetation, including trees, under story shrubs, or nonwoody macrophytes; vegetative disruption through grazing or mowing minimal or not evident;	8 7 6 70-90% of the streambank surfaces covered by native vegetation, but one class of plants is not well-represented; disruption evident but not affecting full plant growth potential to any great extent; more than one-half of the potential plant stubble height	5 4 3 50-70% of the streambank surfaces covered by vegetation; disruption obvious; patches of bare soil or closely cropped vegetation common; less than one-half of the potential plant stubble height remaining.	2 1 0 Less than 50% of the streambank surfaces covered by vegetation; disruption of streambank vegetation is very high; vegetation has been removed to 5 centimeters or less in average stubble height.	
	almost all plants allowed to grow	remaining.			
SCORE: 4 (LB)	almost all plants allowed to grow naturally. Left 10 9	8 7 6	5 4 3	2 1 0	
SCORE: 4 (LB) SCORE: 5 (RB)	almost all plants allowed to grow naturally.		5 4 3 5 4 3	2 1 0 2 1 0	
	almost all plants allowed to grow naturally. Left 10 9	8 7 6			

HABITAT SCORE

89

HABITAT SCORES	VALUE
OPTIMAL	160 - 200
SUB-OPTIMAL	110 - 159
MARGINAL	60 - 109
POOR	< 60

FIBI025-R3 Peters Brook

06/06/2011


Common Name	Scientific Name	Abundance	Size Range (inches)
Redbreast Sunfish	Lepomis auritus	223	1.7 - 5.5
White Sucker	Catostomus commersoni	163	-
Banded Killifish	Fundulus diaphanus	139	-
Tessellated Darter	Etheostoma olmstedi	115	-
Pumpkinseed	Lepomis gibbosus	80	1.6 - 3.8
Green Sunfish	Lepomis cyanellus	76	1.3 - 4.2
Common Shiner	Luxilus cornutus	35	-
American Eel	Anguilla rostrata	29	-
Spottail Shiner	Notropis hudsonius	20	-
Blacknose Dace	Rhinichthys atratulus	17	-
Spotfin Shiner	Cyprinella spiloptera	14	-
Creek Chub	Semotilus atromaculatus	12	-
Longnose Dace	Rhinichthys cataractae	12	-
Yellow Bullhead	Ameiurus natalis	8	2.4 - 4.7
Comely Shiner	Notropis amoenus	6	-
Margined Madtom	Noturus insignis	4	-
Swallowtail Shiner	Notropis procne	3	-
Satinfin Shiner	Cyprinella analostana	1	-
Brown Bullhead	Ameiurus nebulosus	1	5.7 - 5.7
Hybrid Green Sunfish x Pumpkinseed	Lepomis cxg	1	4.6 - 4.6
Smallmouth Bass	Micropterus dolomieu	1	5.9 - 5.9

FIBI025 - Peters Brook




American Eel

Anguilla rostrata



Green Sunfish
Lepomis cyanellus



Catostomus commersoni





Fundulus diaphanus



Redbreast Sunfish *Lepomis auritus*







FIBI025 - Peters Brook



Common Shiner Luxilus cornutus



Semotilus atromaculatus



Longnose Dace
Rhinicthys cataractae




Tessellated Darter

Etheostoma olmstedi




Satinfin Shiner



Swallowtail Shiner
Notropis procne



Blacknose Dace
Rhinicthys atratulus



FIBI025 - Peters Brook

