

### SUMMARY OF RESULTS

#### FIBI056 - Clove Bk



1. Stream Name:	Clove Bk
2. Sampling Date:	07-28-2003
3. Sampling Location:	Rt 23 - End of Smith Rd
4. Municipality	Wantage
5. County:	Sussex
6. Watershed Management Area:	2
7. Contributing Drainage Area:	17.8 Square Miles
8. Electrofishing Gear:	2 Backpack
9. FIBI Score and Rating:	46 - Excellent
10. Habitat Score and Rating:	165 - Optimal
11. Fishable Species Present:	Yes
12. Relevant AMNET <sup>1</sup> Station Data:	
Proximity of FIBI station to AMNET station:	2.3 mi upstream AN0309
AMNET Rating:	Round 1 - Moderate Round 2 - Moderate Round 3 - Moderate
13. Stream Chemistries:	
Dissolved Oxygen	7.95 mg/L
Temperature.	$21.6 {}^{0}\mathrm{C}$
pH	7.81
Conductivity	336 μmhos/cm
14. Number of Fish With Anomalies:	0
15. Length of Stream Segment Sampled	150 Meters
16. Water Clarity:	Clear
17. Average Forest Open Canopy:	37.4%
18. Discharge:	29 ft. <sup>3</sup> /sec
19. Substrate:	20% Gravel and Sand, 40% Cobble, 20% Boulder, 20% Silt
20. Habitat:	35% Riffle, 40% Run, 25% Pool
21. Snags	Yes
22. Periphyton	Moderate
23. Submerged Aquatic Vegetation	No
24. Other observations:	
25. Number of Fish Species Identified:	14
26. Total Number of Fish Collected:	387

<sup>1</sup> AMNET is the acronym for the DEP's ambient benthic macroinvertebrate monitoring network – a series of 820 monitoring stations located throughout the state's waterways that collects data on the health of bottom dwelling stream fauna which in turn is used to assess general water quality.

# FIBI056 CLOVE BROOK ROUTE 23 - END OF SMITH ROAD WANTAGE TOWNSHIP, SUSSEX COUNTY

tate

Smith Road

LEGEND START FINISH SEGMENT SAMPLED DIRECTION OF FLOW

Central School Road

FIBI056 - Clove Brook @ Rt 23, end of Smith Rd.ExcellentGoodDate Sampled - 7/28/2003	Fair Poor				
# of Fish Species	Score 5				
# of Benthic Insectivorous Species (BI)	5				
# of Trout and Centrarchid Species (trout, bass, sunfish, crappie)	5				
# of Intolerant Species (IS)	5				
Proportion of Individuals as White Suckers	3				
Proportion of Individuals as Generalists (carp, creek chub, banded killifish, goldfish, fathead minnow, green sunfish)	5				
Proportion of Individuals as Insectivorous <b>Cyprinids</b> (I and BI)	5				
Proportion of Individuals as Trout *whichever gives better score					
OR Proportion of Individuals as Piscivores (Excluding American Eel)* 3					
Number of Individuals in Sample	5				
Proportion of Individuals w/disease/anomalies (excluding blackspot)	5				
Total	46				
Stream Rating					
45-50 Excellent					
37-44 Good					

29-36

10-28

Fair

Poor

#### HABITAT ASSESSMENT FOR HIGH GRADIENT STREAMS

**Clove Brook (FIBI056) – 7/28/03** 

	Condition Category			
	Optimal	Suboptimal	Marginal	Poor
I. Epifaunal Substrate /Available Cover	Greater than 70% of substrate favorable for epifaunal colonization and fish cover; mix of snags, submerged logs, undercut banks, cobble or other stable habitat and at stage to allow full colonization potential (i.e., logs/snags that are not new fall and not transient).	40-70% mix of stable habitat; well-suited for full colonization potential; adequate habitat for maintenance of populations; presence of additional substrate in the form of newfall, but not yet prepared for colonization (may rate at high end of scale).	20-40% mix of stable habitat; habitat availability less than desirable; substrate frequently disturbed or removed.	Less than 20% stable habitat; la of habitat is obvious; substrate unstable or lacking.
SCORE 18	20 19 <b>18</b> 17 16	15 14 13 12 11	10 9 8 7 6	5 4 3 2 1
2. Embeddedness	Gravel, cobble, and boulder particles are 0-25% surrounded by fine sediment. Layering of cobble provides diversity of niche space	Gravel, cobble, and boulder particles are 25-50% surrounded by fine sediment.	Gravel, cobble, and boulder particles are 50-75% surrounded by fine sediment.	Gravel, cobble, and boulder particles are more than 75% surrounded by fine sediment.
SCORE 15	20 19 18 17 16	<b>15</b> 14 13 12 11	10 9 8 7 6	5 4 3 2 1
3. Velocity/Depth Regimes	All 4 velocity/depth regimes present (slow-deep, slow-shallow, fast-deep, fast-shallow). (slow is <0.3 m/s, deep is >0.5 m)	Only 3 of the 4 regimes present (if fast-shallow is missing, score lower than if missing other regimes).	Only 2 of the 4 habitat regimes present (if fast-shallow or slow- shallow are missing, score low).	Dominated by 1 velocity / depth regime (usually slow-deep).
SCORE 16	20 19 18 17 <b>16</b>	15 14 13 12 11	10 9 8 7 6	5 4 3 2 1
4. Sediment Deposition	Little or no enlargement of islands or point bars and less than 5% (<2% for low-gradient streams) of the bottom affected by sediment deposition.	Some new increase in bar formation, mostly from gravel, sand or fine sediment; 5-30% (20-50% for low-gradient) of the bottom affected; slight deposition in pools.	Moderate deposition of new gravel, sand or fine sediment on old and new bars; 30-50% (50- 80% for low-gradient) of the bottom affected; sediment deposits at obstructions, constrictions, and bends; moderate deposition of pools prevalent.	Heavy deposits of fine material, increased bar development; mou than 50% (80% for low-gradien of the bottom changing frequently; pools almost absent due to substantial sediment deposition.
SCORE 14	20 19 18 17 16	15 <b>14</b> 13 12 11	10 9 8 7 6	5 4 3 2 1
5. Channel Flow Status	Water reaches base of both lower banks, and minimal amount of channel substrate is exposed.	Water fills >75% of the available channel; or <25% of channel substrate is exposed.	Water fills 25-75% of the available channel, and/or riffle substrates are mostly exposed.	Very little water in channel and mostly present as standing pools
SCORE 17	20 19 18 17 16	15 14 13 12 11	10 9 8 7 6	5 4 3 2 1
6. Channel Alteration	Channelization or dredging absent or minimal; stream with normal pattern.	Some channelization present, usually in areas of bridge abutments; evidence of past channelization, i.e., dredging, (greater than past 20 yr) may be present, but recent channelization is not present.	Channelization may be extensive; embankments or shoring structures present on both banks; and 40 to 80% of stream reach channelized and disrupted.	Banks shored with gabion or cement; over 80% of the stream reach channelized and disrupted In stream habitat greatly altered or removed entirely.
SCORE 19	20 19 18 17 16	15 14 13 12 11	10 9 8 7 6	5 4 3 2 1
7. Frequency of Riffles (or bends)	Occurrence of riffles relatively frequent; ratio of distance between riffles divided by width of the stream <7:1 (generally 5 to 7); variety of habitat is key. In streams where riffles are continuous, placement of boulders or other large, natural obstruction is important.	Occurrence of riffles infrequent; distance between riffles divided by the width of the stream is between 7 to 15.	Occasional riffle or bend; bottom contours provide some habitat; distance between riffles divided by the width of the stream is between 15 to 25.	Generally all flat water or shallt riffles; poor habitat; distance between riffles divided by the width of the stream is a ratio of >25.
SCORE 18	20 19 18 17 16	15 14 13 12 11	10 9 8 7 6	5 4 3 2 1
<ol> <li>Bank Stability (score each bank) Note: determine left or right side by facing downstream.</li> </ol>	Banks stable; evidence of erosion or bank failure absent or minimal; little potential for future problems. <5% of bank affected.	Moderately stable; infrequent, small areas of erosion mostly healed over. 5-30% of bank in reach has areas of erosion.	Moderately unstable; 30-60% of bank in reach has areas of erosion; high erosion potential during floods.	Unstable; many eroded areas; "raw" areas frequent along straight sections and bends; obvious bank sloughing; 60- 100% of bank has erosional scar
SCORE <u>6</u> (LB) SCORE <u>7</u> (RB)	Left         10         9           Right         10         9	8 7 6 8 7 6		$\begin{array}{cccccccccccccccccccccccccccccccccccc$
9. Bank Vegetative Protection (score each bank)	Mgnt 10 More than 90% of the streambank surfaces and immediate riparian zone covered by native vegetation, including trees, under story shrubs, or nonwoody macrophytes; vegetative disruption through grazing or mowing minimal or not evident; almost all plants allowed to grow naturally.	70-90% of the streambank surfaces covered by native vegetation, but one class of plants is not well-represented; disruption evident but not affecting full plant growth potential to any great extent; more than one-half of the potential plant stubble height remaining.	50-70% of the streambank surfaces covered by vegetation; disruption obvious; patches of bare soil or closely cropped vegetation common; less than one-half of the potential plant stubble height remaining.	Less than 50% of the streamban surfaces covered by vegetation; disruption of streambank vegetation is very high; vegetation has been removed to 5 centimeters or less in average stubble height.
SCORE 10 (LB)	Left 10 9	<u>8 7 6</u> 8 7 6	<u>5 4 3</u>	$\begin{array}{c ccccccccccccccccccccccccccccccccccc$
SCORE9(RB) 10. Riparian Vegetative Zone Width (score each bank riparian zone)	Right     10     9       Width of riparian zone >18 meters; human activities (i.e., parking lots, roadbeds, clear-cuts, lawns, or crops) have not impacted zone.	8 7 6 Width of riparian zone 12-18 meters; human activities have impacted zone only minimally.	5 4 3 Width of riparian zone 6-12 meters; human activities have impacted zone a great deal.	2 1 0 Width of riparian zone <6 mete little or no riparian vegetation d to human activities.
SCORE 9_ (LB)	Left 10 9	8 7 6	5 4 3	2 1 0
SCORE 7 (RB)	Right 10 9	8 7 6	5 4 3	2 1 0

habitat score 165

 HABITAT SCORES
 VALUE

 OPTIMAL
 160-200

 SUB-OPTIMAL
 110-159

 MARGINAL
 60-109

 POOR
 <60</td>

FIBI056 07-28-2003


Clove Brook

#### LISTED IN ORDER OF ABUNDANCE FOUND


COMMON NAME	SCIENTIFIC NAME	# FOUND	SIZE RANGE (INCHES)
Longnose dace	Rhinichthys cataractae	108	
Creek chub	Semotilus atromaculatus	60	
Blacknose dace	Rhinichthys atratulus	57	
White sucker	Catostomus commersoni	44	
Pumpkinseed sunfish	Lepomis gibbosus	30	1 - 3.5
Common shiner	Luxilus cornutus	27	
Cutlips minnow	Exoglossum maxillingua	22	
Green sunfish	Lepomis cyanellus	10	2.8
Bluegill sunfish	Lepomis macrochirus	9	1.6 - 3.9
Redfin pickerel	Esox americanus americanus	8	2.6 - 3.5
Redbreast sunfish	Lepomis auritus	7	1.4 - 3.5
Margined madtom	Noturus insignis	2	
Tesselated darter	Etheostoma olmstedi	2	
Brook trout	Salvelinus fontinalis	1	10.8

\* Regulated as a fishable species under current New Jersey Fish and Wildlife codes


### Species Identified at Clove Brook (FIBI056) (Not to Scale)



**Common Shiner** 



**Cutlips Minnow** 




Longnose Dace



Creek Chub




Blacknose Dace




**Margined Madtom** 

### Species Identified at Clove Brook (FIBI056) (Not to Scale)




White Sucker



Pumpkinseed



**Brook Trout** 



**Tesselated Darter** 



**Redfin Pickerel** 





**Redbreast Sunfish** 

## Species Identified at Clove Brook (FIBI056) (Not to Scale)



Bluegill



Green Sunfish