

SUMMARY OF RESULTS

FIBI096 - Wanaque River



Stream Name: Wanaque River
 Sampling Date: 08-24-2004
 Sampling Location: Hamburg Turnpike
 Municipality Pompton Lakes
 County: Passaic
 Watershed Management Area: 3

7. Contributing Drainage Area:8. Electrofishing Gear:1368.2 Square Miles2 Backpack

9. FIBI Score and Rating: 30 - Fair

10. Habitat Score and Rating: 129- Sub-Optimal

11. Fishable Species Present: Yes

12. Relevant AMNET¹ Station Data:

Proximity of FIBI station to AMNET station: 0.74 mi. downstream AN0257

AMNET Rating:

Round 1 - Moderate Round 2 - Non-impaired Round 3 - Moderate

13. Stream Chemistries:

Dissolved Oxygen 8.3 mg/L
Temperature. 20.2 0 C
pH 7.35

Conductivity 302 µmhos/cm

14. Number of Fish With Anomalies:

15. Length of Stream Segment Sampled150 Meters16. Water Clarity: Slightly Turbid

17. Average Forest Open Canopy: 27.8%
18. Discharge: 20.9 ft. 3/sec

19. Substrate: 15% Gravel and Sand, 70% Cobble, 10% Mud, 5% Silt

20. Habitat: 5% Riffle, 50% Run, 45% Pool

21. SnagsNo22. PeriphytonModerate23. Submerged Aquatic VegetationNo

24. Other observations:

25. Number of Fish Species Identified:26. Total Number of Fish Collected:238

¹ AMNET is the acronym for the DEP's ambient benthic macroinvertebrate monitoring network – a series of 820 monitoring stations located throughout the state's waterways that collects data on the health of bottom dwelling stream fauna which in turn is used to assess general water quality.



FIBI096- @ Wanaque River Date Sampled - 8/24/2004	Excellent Good	Fair Poor
# of Fish Species		Score 3
# of Benthic Insectivorous Species (BI)		3
# of Trout and Centrarchid Species (trout, bass, s	unfish, crappie)	3
# of Intolerant Species (IS)		1
Proportion of Individuals as White Suckers		3
Proportion of Individuals as Generalists (carp, creek goldfish, fathead minnow, green sunfish)	chub, banded killifish,	5
Proportion of Individuals as Insectivorous Cyprini	ds (I and BI)	1
Proportion of Individuals as Trout *wh	ichever gives better score	
Proportion of Individuals as Piscivores (Excluding	American Eel)*	3
Number of Individuals in Sample		3
Proportion of Individuals w/disease/anomalies (ex	cluding blackspot)	5
Total		30

Stream Rating

45-50 Excellent 37-44 Good 29-36 Fair 10-28 Poor

HABITAT ASSESSMENT FOR *HIGH* GRADIENT STREAMS FIBI096 (FIBI096) – 8/24/04

1. Epifaunal Substrate /Available Cover	Optimal Greater than 70% of substrate favorable for epifaunal	Condition Suboptimal	Marginal	Poor
	Greater than 70% of substrate	•	Sa.	
	colonization and fish cover; mix of snags, submerged logs, undercut banks, cobble or other stable habitat and at stage to allow full colonization potential (i.e., logs/snags that are <u>not</u> new	40-70% mix of stable habitat; well-suited for full colonization potential; adequate habitat for maintenance of populations; presence of additional substrate in the form of newfall, but not yet prepared for colonization (may rate at high end of scale).	20-40% mix of stable habitat; habitat availability less than desirable; substrate frequently disturbed or removed.	Less than 20% stable habitat; lack of habitat is obvious; substrate unstable or lacking.
SCORE 10	fall and <u>not</u> transient). 20 19 18 17 16	15 14 13 12 11	10 9 8 7 6	5 4 3 2 1 0
2. Embeddedness	Gravel, cobble, and boulder particles are 0-25% surrounded by fine sediment. Layering of cobble provides diversity of niche space	Gravel, cobble, and boulder particles are 25-50% surrounded by fine sediment.	Gravel, cobble, and boulder particles are 50-75% surrounded by fine sediment.	Gravel, cobble, and boulder particles are more than 75% surrounded by fine sediment.
SCORE 18	20 19 18 17 16	15 14 13 12 11	10 9 8 7 6	5 4 3 2 1 0
3. Velocity/Depth Regimes	All 4 velocity/depth regimes present (slow-deep, slow-shallow, fast-deep, fast-shallow). (slow is <0.3 m/s, deep is >0.5 m)	Only 3 of the 4 regimes present (if fast-shallow is missing, score lower than if missing other regimes).	Only 2 of the 4 habitat regimes present (if fast-shallow or slow-shallow are missing, score low).	Dominated by 1 velocity / depth regime (usually slow-deep).
SCORE 14	20 19 18 17 16	15 14 13 12 11	10 9 8 7 6	5 4 3 2 1 0
4. Sediment Deposition	Little or no enlargement of islands or point bars and less than 5% (<20% for low-gradient streams) of the bottom affected by sediment deposition.	Some new increase in bar formation, mostly from gravel, sand or fine sediment; 5-30% (20-50% for low-gradient) of the bottom affected; slight deposition in pools.	Moderate deposition of new gravel, sand or fine sediment on old and new bars; 30-50% (50-80% for low-gradient) of the bottom affected; sediment deposits at obstructions, constrictions, and bends; moderate deposition of pools prevalent.	Heavy deposits of fine material, increased bar development; more than 50% (80% for low-gradient) of the bottom changing frequently; pools almost absent due to substantial sediment deposition.
SCORE 13	20 19 18 17 16	15 14 13 12 11	10 9 8 7 6	5 4 3 2 1 0
5. Channel Flow Status	Water reaches base of both lower banks, and minimal amount of channel substrate is exposed.	Water fills >75% of the available channel; or <25% of channel substrate is exposed.	Water fills 25-75% of the available channel, and/or riffle substrates are mostly exposed.	Very little water in channel and mostly present as standing pools.
SCORE 17	20 19 18 17 16	15 14 13 12 11	10 9 8 7 6	5 4 3 2 1 0
6. Channel Alteration	Channelization or dredging absent or minimal; stream with normal pattern.	Some channelization present, usually in areas of bridge abutments; evidence of past channelization, i.e., dredging, (greater than past 20 yr) may be present, but recent channelization is not present.	Channelization may be extensive; embankments or shoring structures present on both banks; and 40 to 80% of stream reach channelized and disrupted.	Banks shored with gabion or cement; over 80% of the stream reach channelized and disrupted. In stream habitat greatly altered or removed entirely.
SCORE 11	20 19 18 17 16	15 14 13 12 11	10 9 8 7 6	5 4 3 2 1 0
7. Frequency of Riffles (or bends)	Occurrence of riffles relatively frequent; ratio of distance between riffles divided by width of the stream <7:1 (generally 5 to 7); variety of habitat is key. In streams where riffles are continuous, placement of boulders or other large, natural obstruction is important.	Occurrence of riffles infrequent; distance between riffles divided by the width of the stream is between 7 to 15.	Occasional riffle or bend; bottom contours provide some habitat; distance between riffles divided by the width of the stream is between 15 to 25.	Generally all flat water or shallow riffles; poor habitat; distance between riffles divided by the width of the stream is a ratio of >25.
SCORE 9	20 19 18 17 16	15 14 13 12 11	10 9 8 7 6	5 4 3 2 1 0
8. Bank Stability (score each bank) Note: determine left or right side by facing downstream.	Banks stable; evidence of erosion or bank failure absent or minimal; little potential for future problems. <5% of bank affected.	Moderately stable; infrequent, small areas of erosion mostly healed over. 5-30% of bank in reach has areas of erosion.	Moderately unstable; 30-60% of bank in reach has areas of erosion; high erosion potential during floods.	Unstable; many eroded areas; "raw" areas frequent along straight sections and bends; obvious bank sloughing; 60- 100% of bank has erosional scars.
SCORE8 (LB) SCORE6 (RB)	Left 10 9 Right 10 9	8 7 6 8 7 6	5 4 3 5 4 3	2 1 0 2 1 0
9. Bank Vegetative Protection (score each bank)	More than 90% of the streambank surfaces and immediate riparian zone covered by native vegetation, including trees, under story shrubs, or nonwoody macrophytes; vegetative disruption through grazing or mowing minimal or not evident; almost all plants allowed to grow naturally.	70-90% of the streambank surfaces covered by native vegetation, but one class of plants is not well-represented; disruption evident but not affecting full plant growth potential to any great extent; more than one-half of the potential plant stubble height remaining.	50-70% of the streambank surfaces covered by vegetation; disruption obvious; patches of bare soil or closely cropped vegetation common; less than one-half of the potential plant stubble height remaining.	Less than 50% of the streambank surfaces covered by vegetation; disruption of streambank vegetation is very high; vegetation has been removed to 5 centimeters or less in average stubble height.
	Left 10 9	8 7 6	5 4 3 5 4 3	2 1 0 2 1 0
		4		_ 1 0
SCORE 7 (LB) SCORE 8 (RB) 10. Riparian Vegetative Zone Width (score each bank riparian zone) SCORE 2 (LB)	Right 10 9 Width of riparian zone >18 meters; human activities (i.e., parking lots, roadbeds, clear-cuts, lawns, or crops) have not impacted zone. Left 10 9	8 7 6 Width of riparian zone 12-18 meters; human activities have impacted zone only minimally.	Width of riparian zone 6-12 meters; human activities have impacted zone a great deal.	Width of riparian zone <6 meters: little or no riparian vegetation due to human activities.

HABITAT SCORE

129

HABITAT SCORES	VALUE
OPTIMAL	160 - 200
SUB-OPTIMAL	110 - 159
MARGINAL	60 - 109
POOR	< 60

FIBI096 08-24-2004

Wanaque River

LISTED IN ORDER OF ABUNDANCE FOUND

COMMON NAME	SCIENTIFIC NAME	# FOUND	SIZE RANGE (INCHES)
Tessellated Darter	Etheostoma olmstedi	73	
White Sucker	Catostomus commersoni	60	
Creek Chub	Semotilus atromaculatus	25	
Smallmouth Bass	Micropterus dolomieu	25	2.0 - 3.9
Green Sunfish	Lepomis cyanellus	20	1.8 - 4.9
Redbreast Sunfish	Lepomis auritus	13	3.0 - 6.9
Eastern Mudminnow	Umbra pygmaea	6	
Blacknose Dace	Rhinichthys atratulus	4	
Bluegill	Lepomis macrochirus	4	1.6 - 2.8
Brown Trout	Salmo trutta	4	3.9 – 12.2
Yellow Perch	Perca flavescens	2	2.2 - 2.6
Rockbass	Ambloplites rupestris	1	5.7
Yellow Bullhead	Ameiurus natalis	1	5.9

Species Identified at Wanaque River (FIBI096)

(Not to Scale)



John Scarola

Tessellated Darter

Konrad Schmidt

White Sucker



Creek Chub



Smallmouth Bass




Green Sunfish

Redbreast Sunfish

Species Identified at Wanaque River (FIBI096)


(Not to Scale)





Eastern Mudminnow






Brown Trout







Rockbass

Species Identified at Wanaque River (FIBI096)

(Not to Scale)



Yellow Bullhead