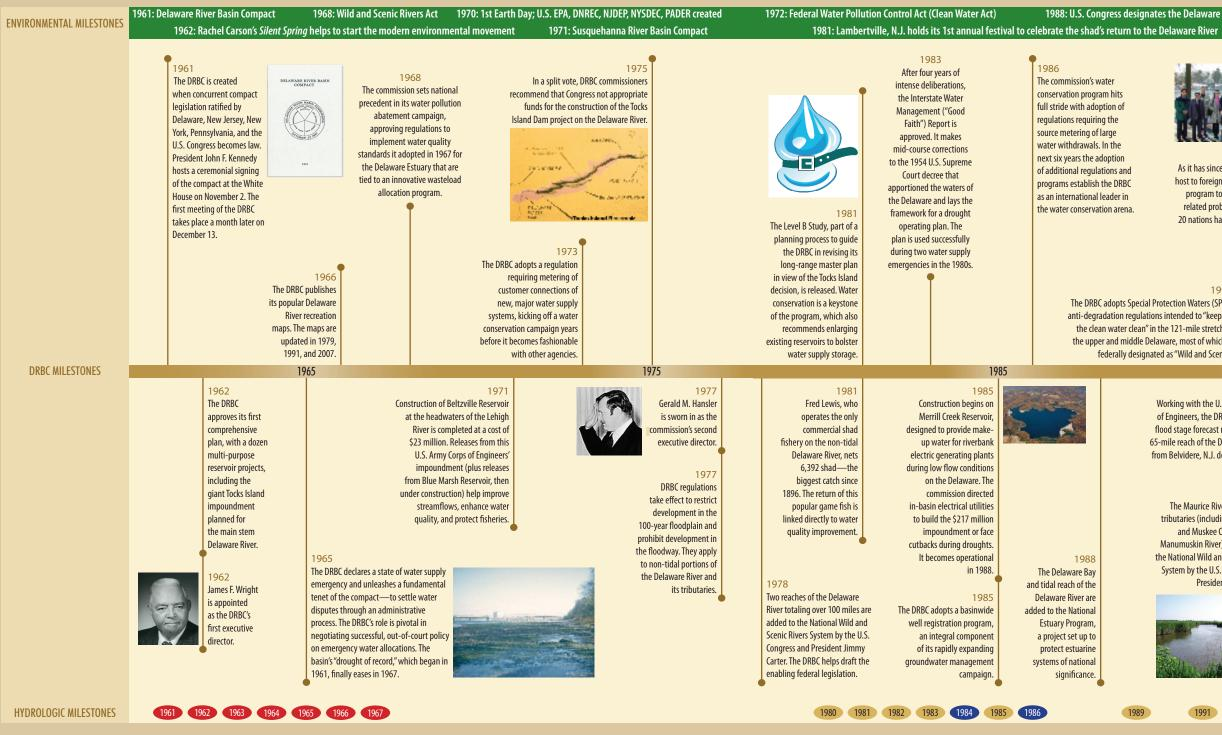
# Accomplishments and Milestones over the First 50 Years of the DELAWARE RIVER BASIN COMMISSION





endan Byrne, Delaware Gov. erman Tribbitt, Pennsylvania Gov. on Shapp, and Ogden Reid (New rk's alternate commissioner) at the y 31, 1975 meeting where the DRBC tes 3 to 1 against the construction Tocks Island Dam. Pennsylvania sented and the United States, as onsor of the project, abstained.

om left to right) New Jersey Gov.

Delaware River at Trenton, N. J. crests over Flood Stage DRBC-Declared **Drought Action** Drought of Record



From left to right) New York Gov. elson Rockefeller, Pennsylvania v. David Lawrence, Interior cretary Stewart Udall (President ennedy's appointed federal epresentative). New Jersev Gov. obert Meyner, and Norman Lack laware's alternate commissioner attending the DRBC's first meeting Princeton, N.J. on Dec. 13, 1961

# 1988: U.S. Congress designates the Delaware and Lehigh National Heritage Corridor 1992: U.S. Congress deauthorizes the Tocks Island Dam project

## 1998

The DRBC amends its regulations originally adopted in 1980 that protect the limited groundwater resources in heavily populated portions of southeastern Pennsylvania by establishing withdrawal limits for 14 watersheds.

## 1998

Carol R. Collier is sworn in as the commission's third executive director, becoming the first woman to head an interstate-federal compact agency.



1999

1999



### 199

As it has since its creation, the commission plays host to foreign delegations as part of an informal program to help friends overseas solve waterrelated problems. Delegations from more than 20 nations have toured the basin and visited the DRBC's offices over the years

## 1995

1995

1996

The DRBC adopts regulations governing the

discharge of toxic pollutants from wastewater

treatment plants to the tidal Delaware River.

Numerous toxic substances, some carcinogenic, are

The commission amends its Groundwater Protected

withdrawal limits on 62 additional watersheds.

Area Regulations for Southeastern Pennsylvania, placing

The four basin state governors sign a resolution directing

the commission to develop a visionary blueprint for the

watershed's future and calls for a Watershed Advisory

Council to help forge this plan. The Governors' Summit,

Jersey Gov. Christine Todd Whitman, was the second step

attended by Delaware Gov. Thomas Carper and New

in the year-long "Flowing Toward the Future" process that also included workshops held throughout the basin

and a watershed-wide conference in Philadelphia.

1996 1997 1998 1999

covered under the new rules.

A DRBC-sponsored project designed to prevent or reduce **Delaware River** flooding in the Port Jervis, N.Y.-area is completed.

# 1992

The DRBC adopts Special Protection Waters (SPW) anti-degradation regulations intended to "keeping the clean water clean" in the 121-mile stretch of the upper and middle Delaware, most of which is federally designated as "Wild and Scenic."

Working with the U.S. Army Corps of Engineers, the DRBC completes flood stage forecast mapping for a 65-mile reach of the Delaware River from Belvidere, N.J. downstream to Trenton, N.J.

# 1993

1993

The Maurice River and several tributaries (including Menantico and Muskee Creeks and the Manumuskin River) are added to the National Wild and Scenic River System by the U.S. Congress and President Bill Clinton



1991 1992

1993

ew Jersey Gov. Thomas Kean (second from right) heads up the Aerrill Creek Reservoir ground-breaking ceremonies on Sept. , 1985. Also digging in (from left to right) are Robert Touhey Delaware's alternate commissioner), R. Timothy Weston Pennsylvania's alternate commissioner), DRBC Executive irector Gerald Hansler, and Dirk Hofman (New Jersey's ternate commissioner). Storage in this reservoir, located near illipsburg, N.J., is used to replace evaporative water losses aused by power generation when the basin is under DRBC

drought operations



Delaware Gov. Thomas Carper signs the resolution calling for a new comprehensive water resources plan or the basin as New Jersey Gov. Christine Todd Whitman looks on. e signing ceremony took place ring the Governors' Summit held on Sept. 29, 1999 at the New Jersey State quarium (now known as Adventure juarium) in Camden.

# Accomplishments and Milestones over the First 50 Years of the DELAWARE RIVER BASIN COMMISSION

2000: U.S. Congress designates the Schuylkill River National Heritage Area

2004: 50th anniversary of the U.S. Supreme Court Decree that apportioned the waters of the Delaware River

2004

Delaware Gov. Ruth Ann Minner addresses elected

and environmental leaders along with other interested

watershed stakeholders at an event held in Wilmington on

blan." Joining her (from left to right) are Brig. Gen. Merdith

Temple (DRBC's federal representative), Bradley Campbell

New Jersey's alternate commissioner), Lt. Gov. Catherine

Baker Knoll (Pennsylvania), and Fred Nuffer (New York's

Corps of Engineers)

Iternate commissioner). (Photo courtesy of the U.S. Army

Sept. 13, 2004 to celebrate the completion of the "basin

2003

to the public

Updated Schuylkill River recreation maps prepared

by the DRBC in partnership with the Schuylkill River

Greenway Association and Pennsylvania's Department of

Conservation and Natural Resources are released for sale

2007: Bald eagle's population recovery allows it to be removed from the federal list of endangered and threatened wildlife



2007 The Delaware River Basin Interstate Flood Mitigation Task Force forwards to the four governors its action agenda with 45 recommendations for a more proactive, sustainable, and systematic approach to flood damage reduction. The formation of the task force was requested by the governors in September 2006 following three major main stem floods that took place between September 2004 and June 2006.










2008 The DRBC issues the first State of the Basin Report, which serves as a benchmark of

# 2008

The DRBC expands coverage of its SPW regulations by permanently adding the 76-mile-long stretch of the Lower Delaware. SPW designation now includes the entire non-tidal Delaware River from Hancock, N.Y. south to










signed into law by President George W. Bush adding yet another stretch of a Delaware River tributary to the National Wild and Scenic Rivers System.

2006

work conducted by the DRBC, U.S. EPA establishes a TMDL for PCBs in the Delaware Bay. It is built upon the TMDLs developed in 2003 for the 85-mile tidal section of the Delaware River.




On behalf of Delaware and New Jersey, and based on





ennsylvania Gov. Ed Rendell (right) and Assistant Secretary of the Army (Civil Vorks) John Paul Woodley, r. at the May 15, 2008 DRBC Federal Coordination ummit in Philadelphia. Photo courtesy of Khaalid Valls/U.S. Army Corps of aineers)





DRBC MILESTONES





2001

merican patriotism was unfurled n the Delaware River shortly after he Sept. 11, 2001 terrorist attacks gainst the United States. The rowboat isplaying the flag appeared one norning at the spot where George lashington and his Continental my crossed the ice-choked river on

ENVIRONMENTAL MILESTONES

# 2011: While the National Wild & Scenic Rivers System protects less than one-quarter of one percent of all U.S. rivers, 75 percent of the non-tidal Delaware is now included

# 2009

Building upon its previous water conservation program accomplishments, the DRBC implements an updated water audit approach to identify and control water loss. Commission staff and its Water Management Advisory Committee help to develop the software being used here and nationwide to implement the new methodology.

## 2009

The Delaware Bay **Oyster Restoration** Project, an ongoing effort by DRBC and its task force partners to revitalize Eastern oysters in the bay, receives the Coastal America Partnership Award given by the White House.

Bito

# 2011

The DRBC celebrates its 50th anniversary.

# 2011

The Delaware River is selected over five other finalists in an online voting contest to be designated as Pennsylvania's "River of the Year."



current conditions and provides a platform for measuring and reporting future progress.



# 2010

# The DRBC announces that it will postpone consideration of natural gas well pad applications until regulations are adopted. Draft natural gas development regulations are published in December for public review. Approximately 69,000 submissions commenting on the draft rules will be received by the end of the public comment period four months later.

# 2010

The third DRBC Federal Coordination Summit is held in October bringing together participants from 20 different federal, state, and other agencies to foster relationships and share information. Similar summits were held in 2006 and 2008.

## 2010

The DRBC updates water quality criteria for human health and aquatic life for toxic pollutants in the Delaware Estuary and extends the criteria to include the bay.





Anniversary Delaware River 1961-2011 Basin Commission