Exhibit A: Borough Highlands Preservation Area

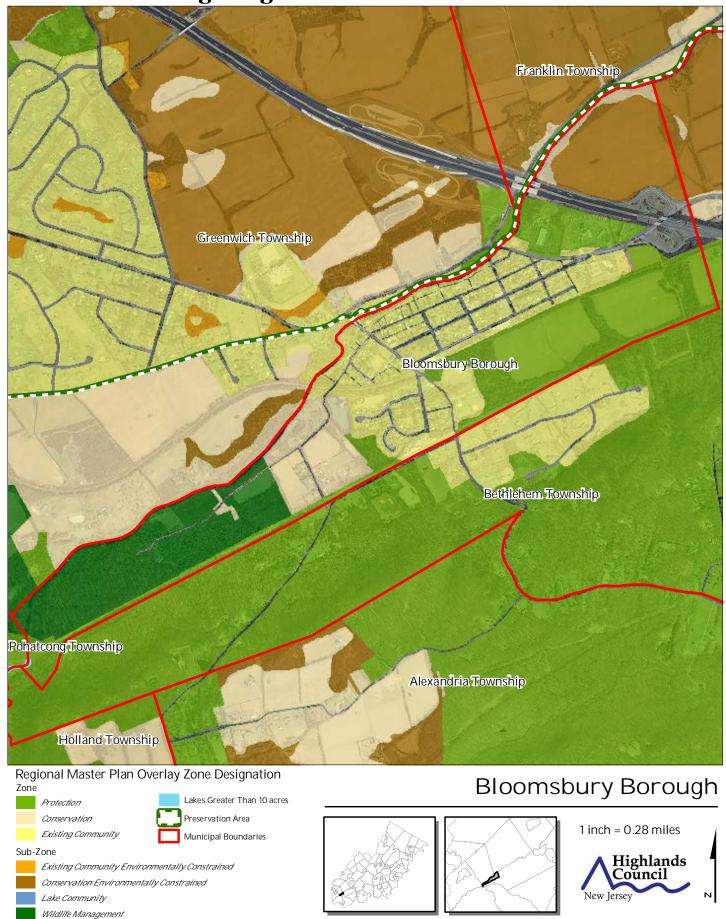
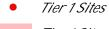


Exhibit C: Highlands Contaminated Sites Inventory

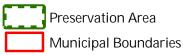


Highlands Contaminated Site Inventory



Tier 1 Sites (Polygons)

• Tier 2 Sites



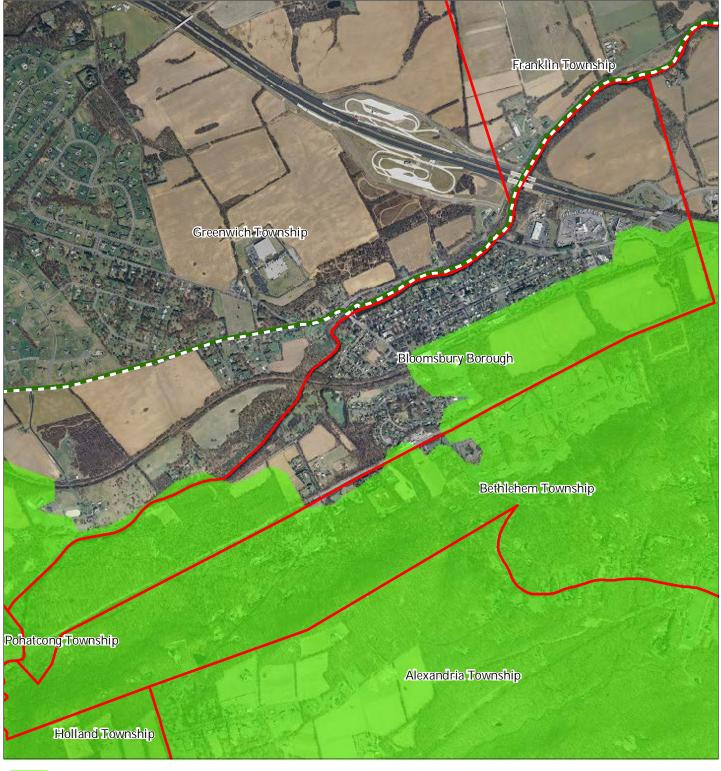


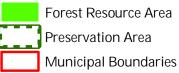




### BOROUGH OF BLOOMSBURY HIGHLANDS PRESERVATION AREA MASTER PLAN

# Exhibit E: Forest Resource Area







### BOROUGH OF BLOOMSBURY HIGHLANDS PRESERVATION AREA MASTER PLAN

# Exhibit F: Total Forest Area

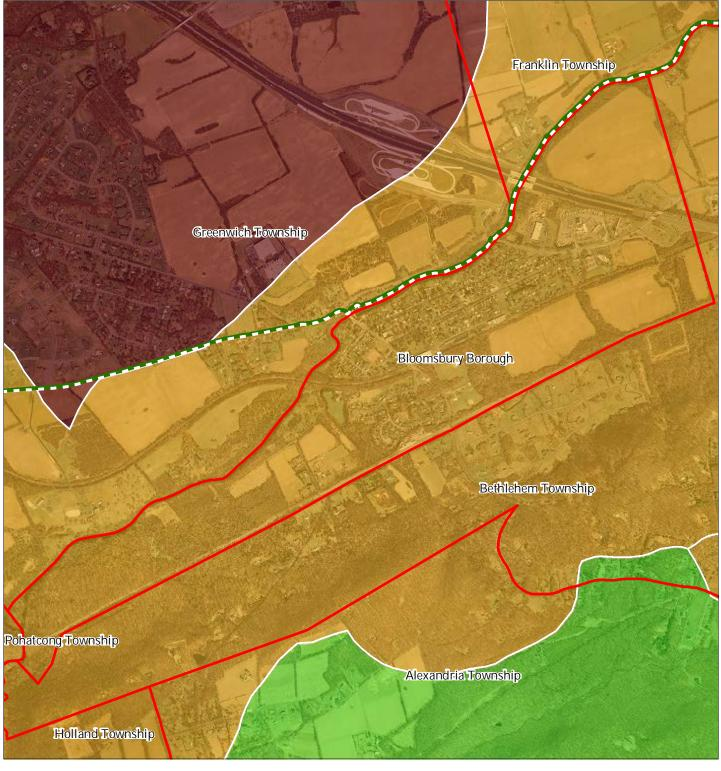








# Exhibit G: Forest Subwatersheds



Forest Integrity by HUC14 Subwatershed

Low

Moderate

High

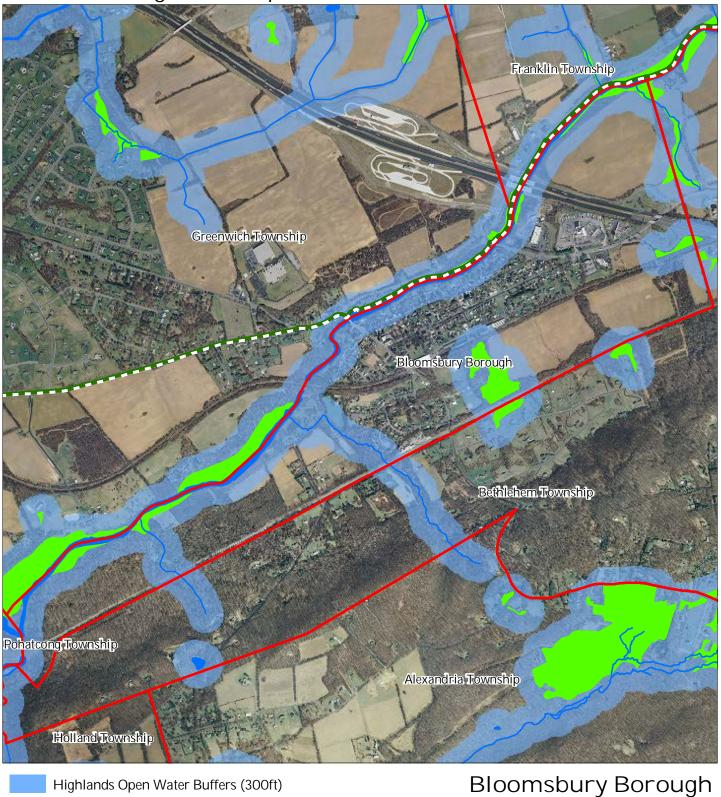
Preservation Area

Municipal Boundaries



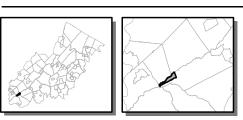


# Exhibit H: Highlands Open Waters





Municipal Boundaries





# Exhibit I: Highlands Riparian Areas

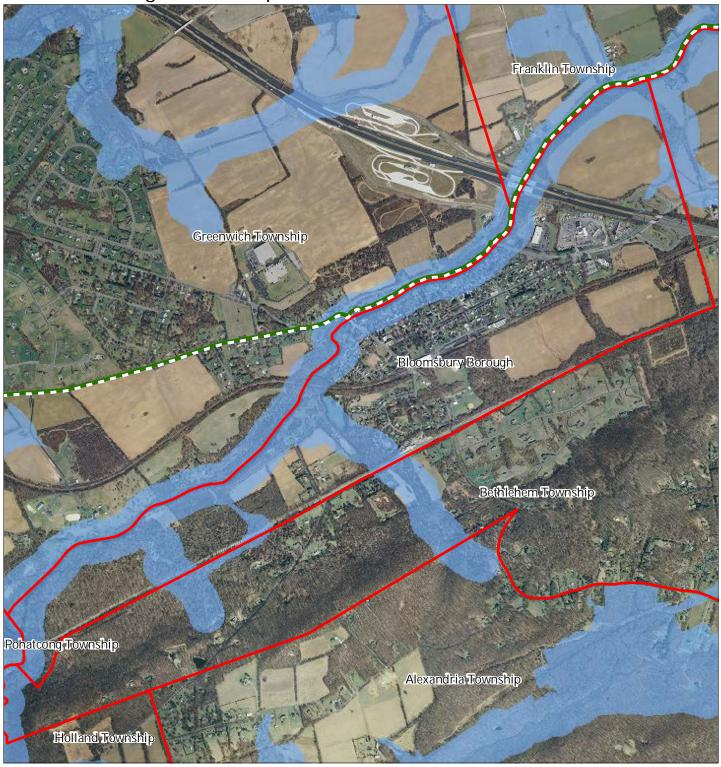
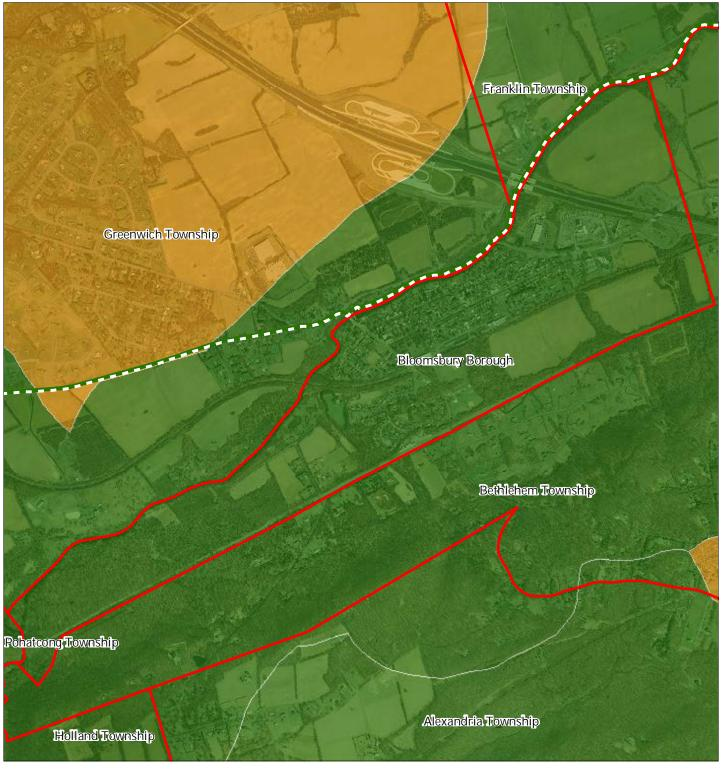






Exhibit J: Watershed Values



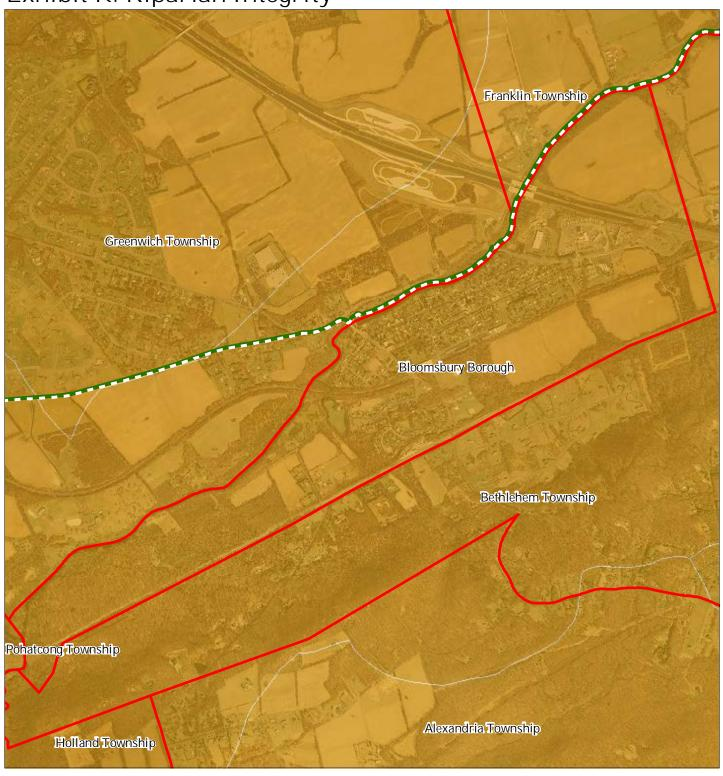
### Watershed Values by HUC14 Subwatershed

Municipal Boundaries





Exhibit K: Riparian Integrity



## Riparian Integrity by HUC14 Subwatershed







Exhibit L: Steep Slope Protection Areas

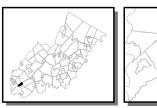




Moderate
Severe
Preservation

Preservation Area

Municipal Boundaries







### BOROUGH OF BLOOMSBURY HIGHLANDS PRESERVATION AREA MASTER PLAN

# Exhibit M: Critical Wildlife Habitat









# Exhibit N: Significant Natural Areas

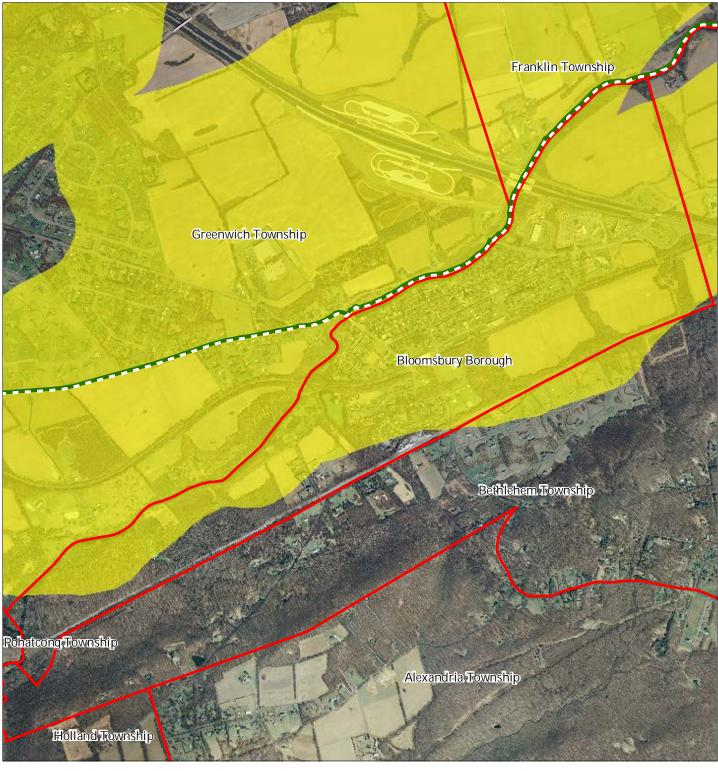


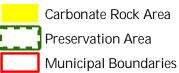






Exhibit P: Carbonate Rock Areas









# Exhibit R: Net Water Availability

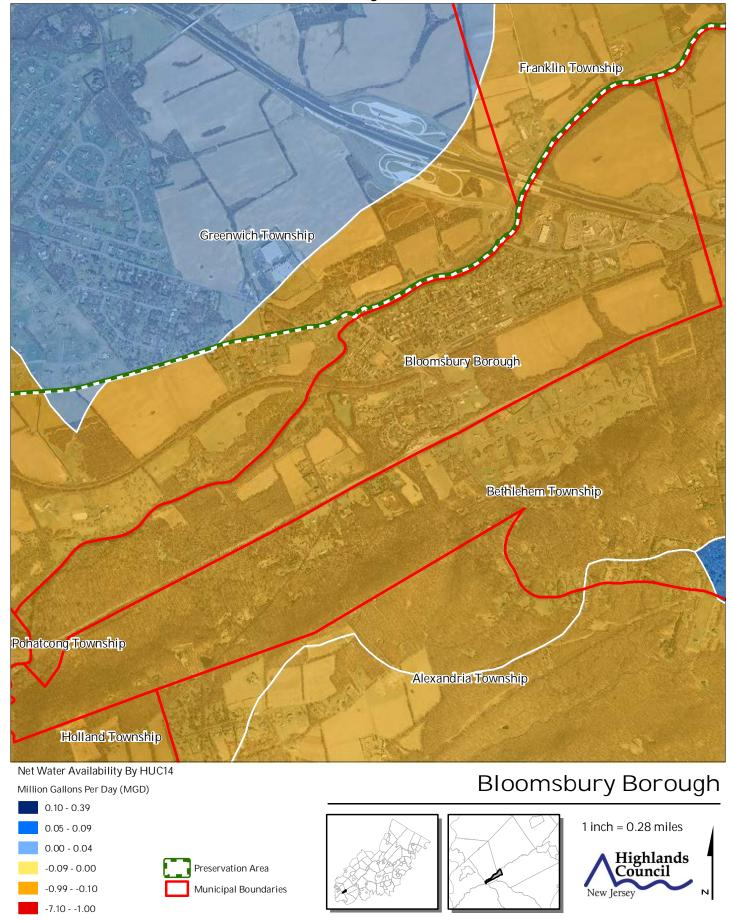


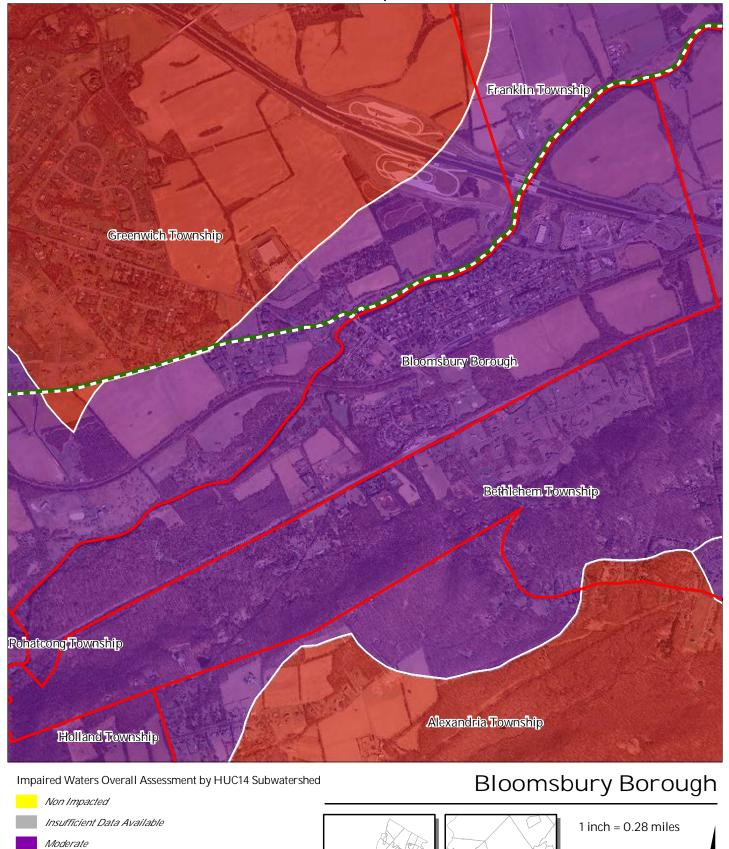
Exhibit S: Prime Ground Water Recharge Areas







Exhibit T: HUC 14s on NJDEP Impaired Waters List



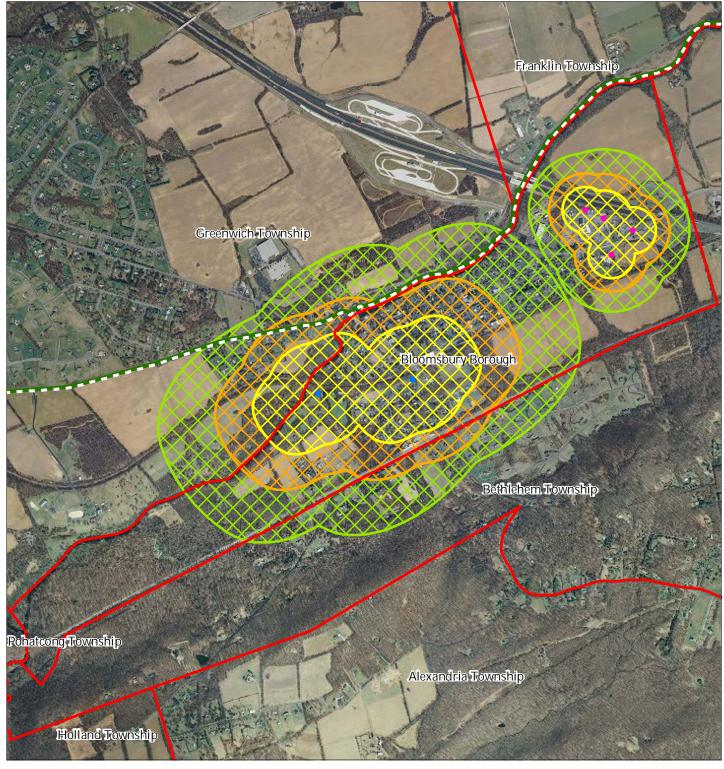
Water Quality Impaired
Preservation Area

Municipal Boundaries

Highlands Council

New Jersey

# Exhibit U: Wellhead Protection Areas



- **Public Community Wells**
- Public Non-Community Wells

### Wellhead Protection Areas



2-Year Tier



5-Year Tier

12-Year Tier









# Exhibit V: Public Community Water Systems









Exhibit Y: Highlands Roadway Network



### Roadway Network

Interstate Highways

U.S. Routes

State Routes

County Routes

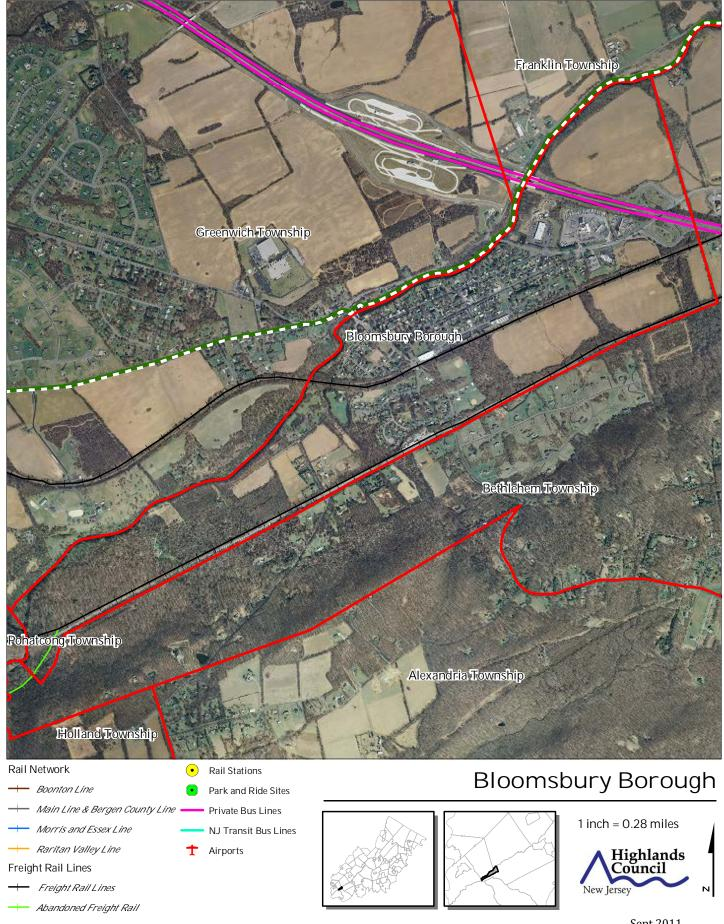
Preservation Area Local Routes Municipal Boundaries



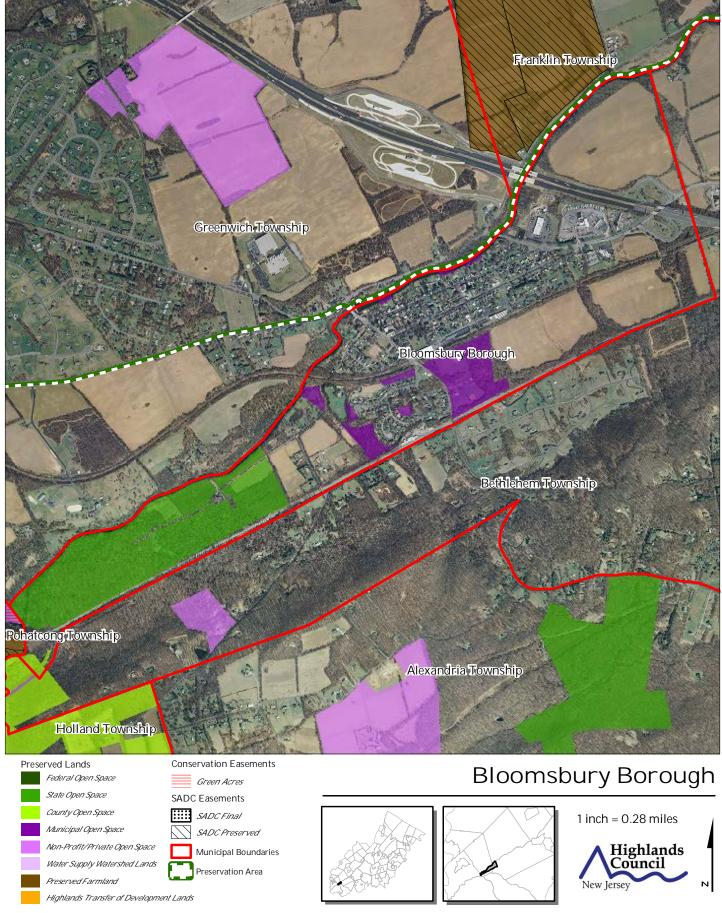




Exhibit Z: Highlands Transit Network



# Exhibit AA: Preserved Lands



# Exhibit BB: Highlands Conservation Priority Areas



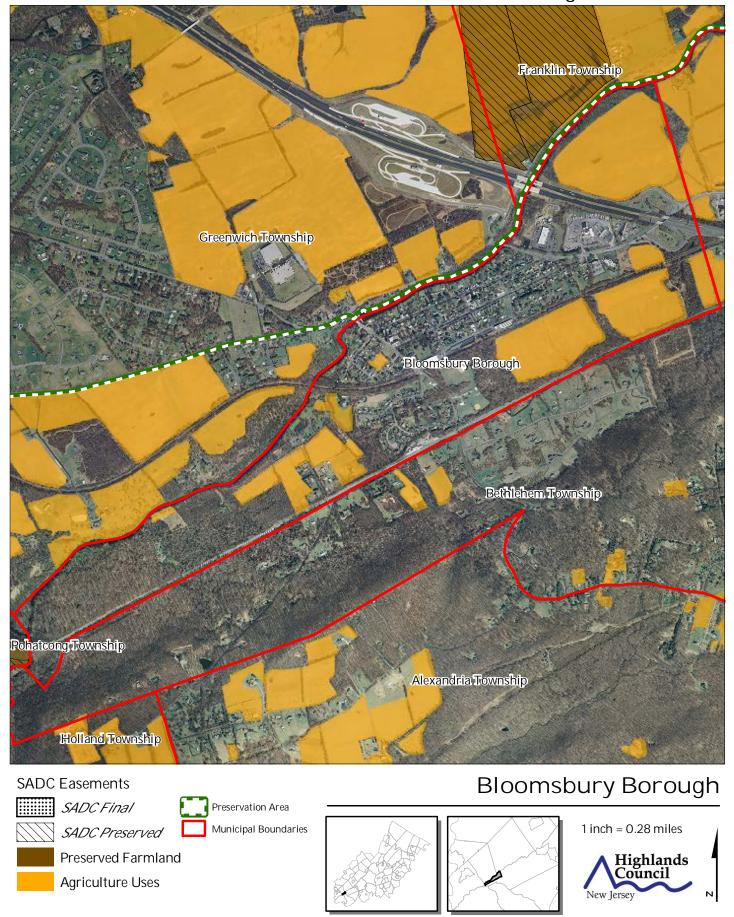
### Conservation Prioirity Area



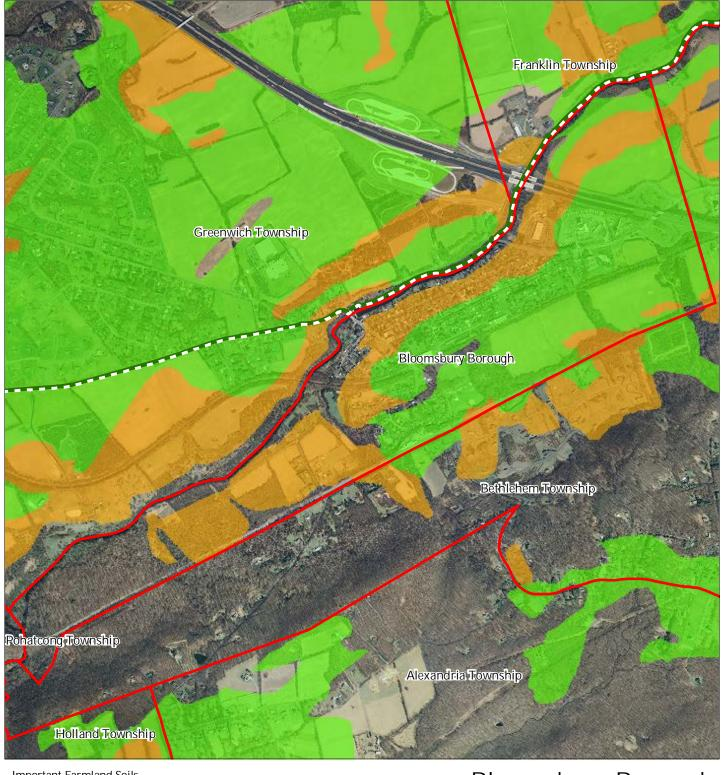




# Exhibit DD: Preserved Farms, SADC Easements, All Agricultural Uses



# Exhibit EE: Important Farmland Soils

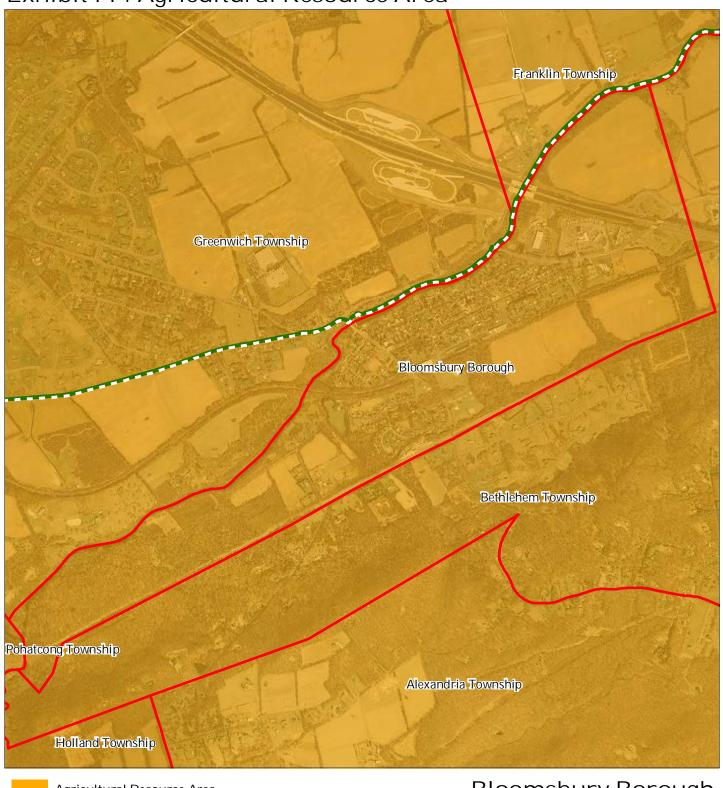


# Important Farmland Soils Prime Farmland Farmland of Local Importance Farmland of Statewide Importance Farmland of Unique Importance Preservation Area Municipal Boundaries





Exhibit FF: Agricultural Resource Area



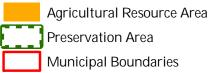
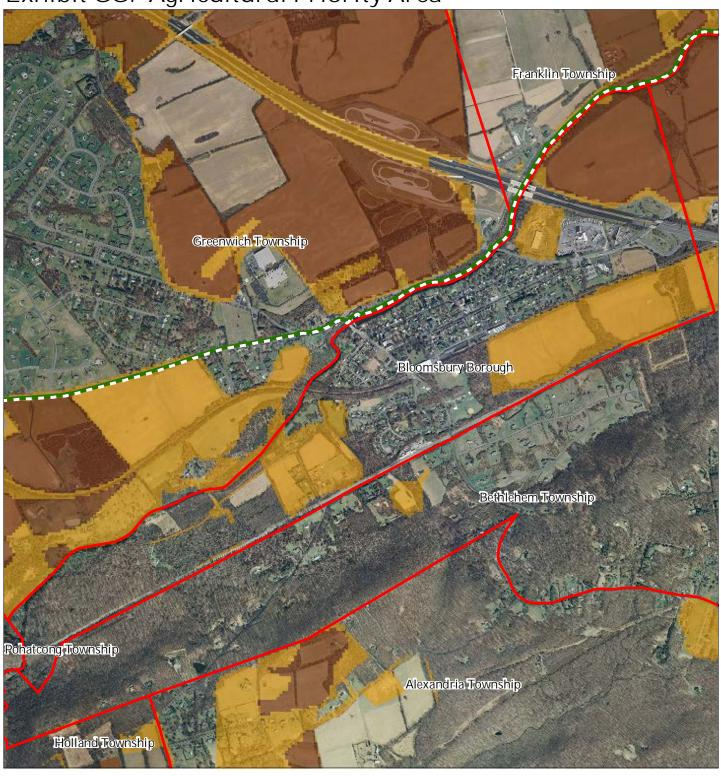






Exhibit GG: Agricultural Priority Area



## Agricultural Priority Area

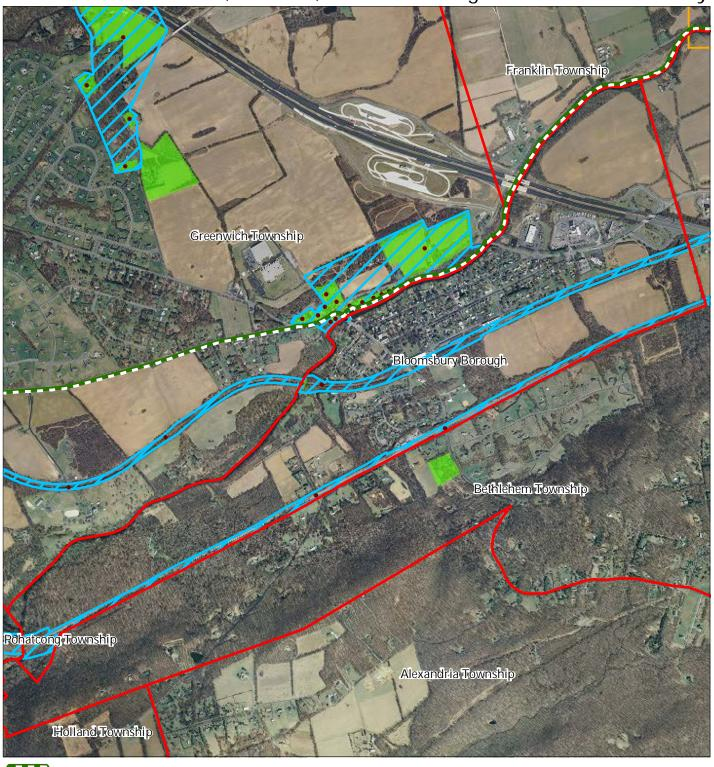






### BOROUGH OF BLOOMSBURY HIGHLANDS PRESERVATION AREA MASTER PLAN

# Exhibit HH: Historic, Cultural, and Archaeological Resource Inventory

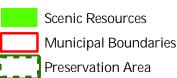






# Exhibit II: Baseline Scenic Resources Inventory









# Exhibit JJ: SDRP Planning Areas

