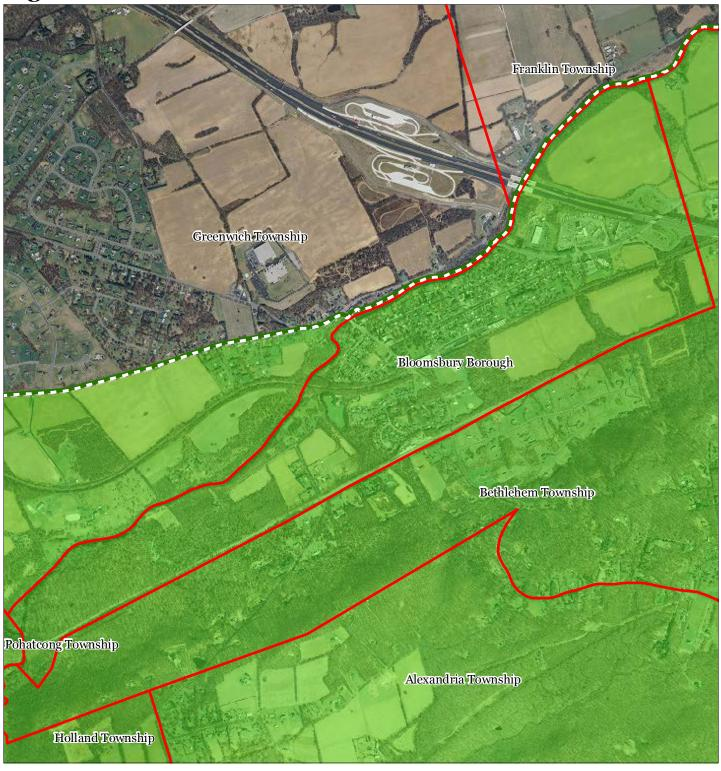
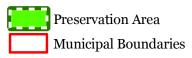
Figure 1: Preservation Area







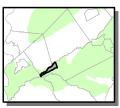




Figure 2: Land Use Capability Map Zones

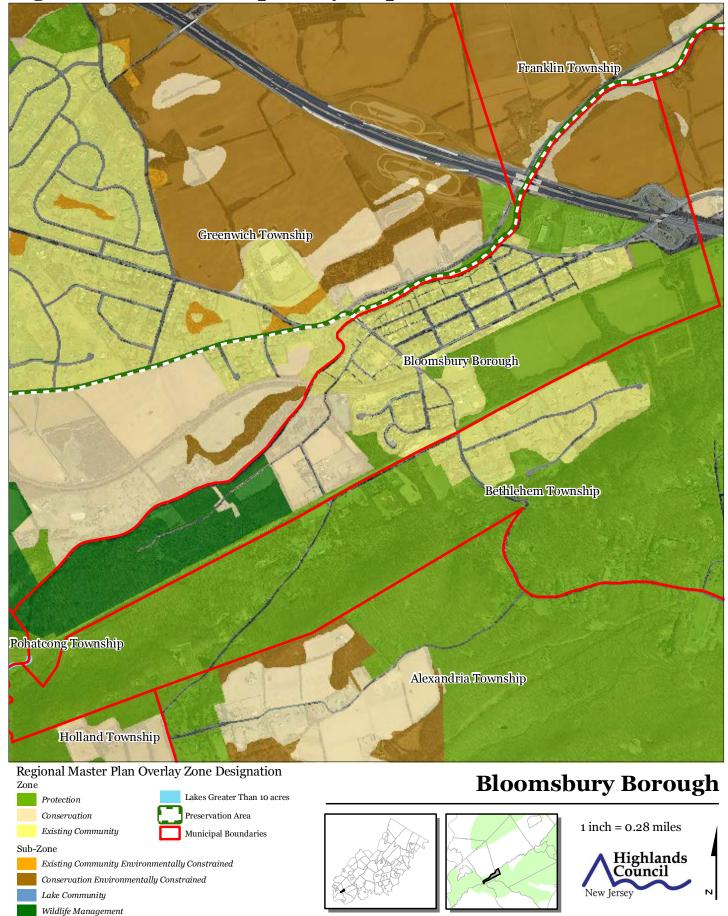
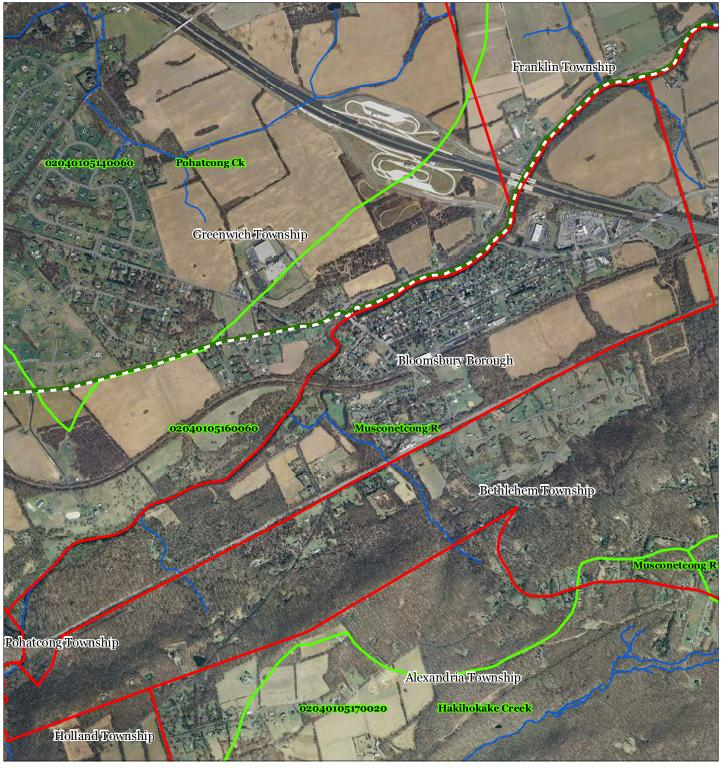
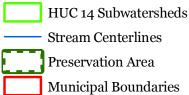


Figure 3: HUC 14 Boundaries



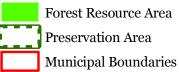






**Figure 4: Forest Resource Area** 



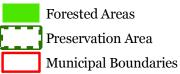


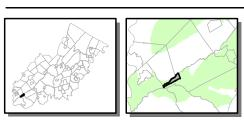




**Figure 5: Total Forest Area** 

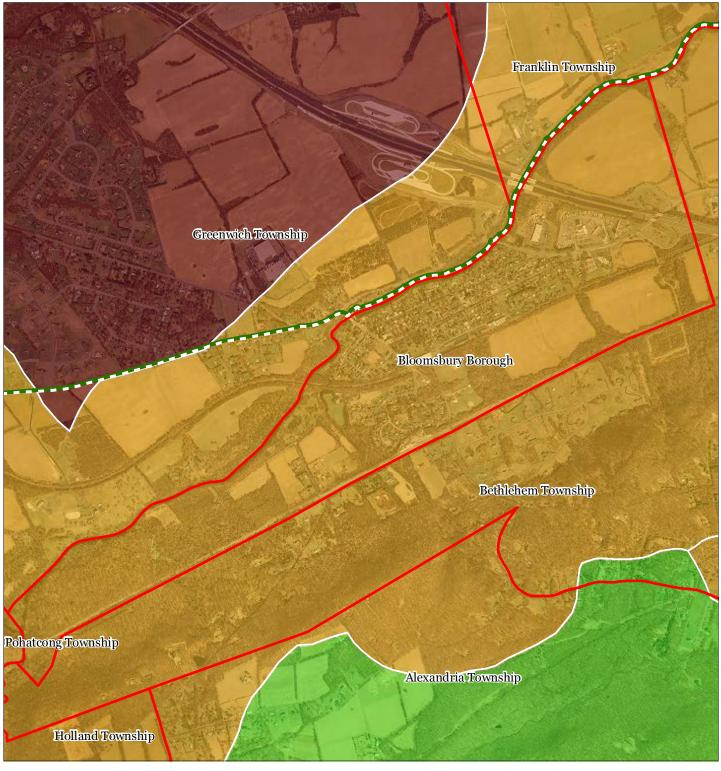








**Figure 6: Forest Subwatersheds** 



Forest Integrity by HUC14 Subwatershed

Low

Moderate

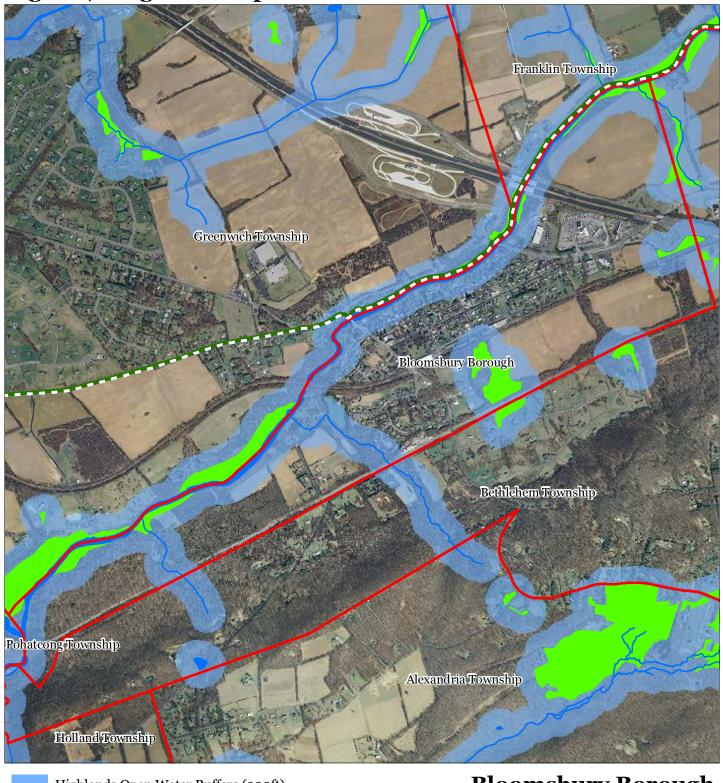
High

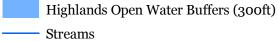
Preservation Area

Municipal Boundaries



Figure 7: Highlands Open Waters





Streams

Wetlands

Lakes & Ponds

Preservation Area

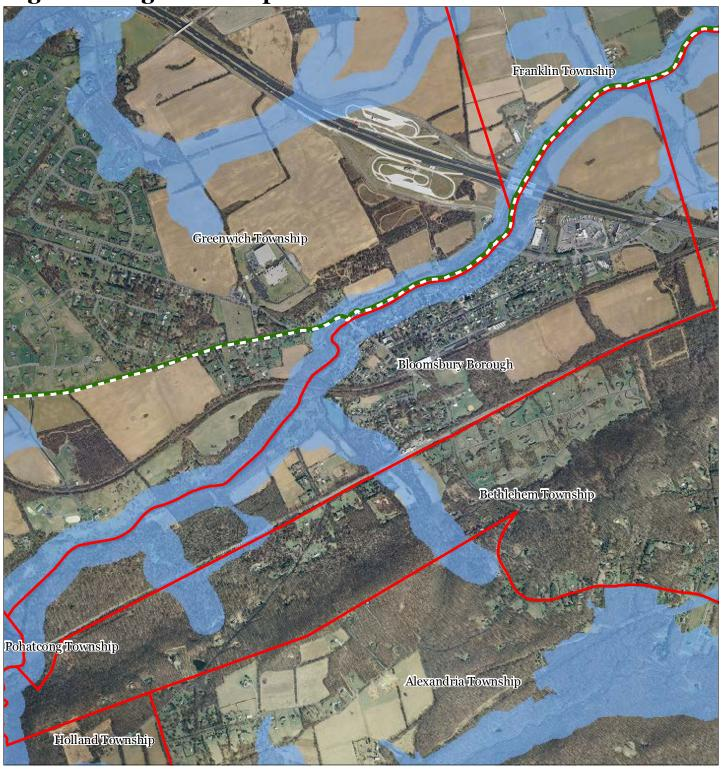
Municipal Boundaries







Figure 8: Highlands Riparian Areas

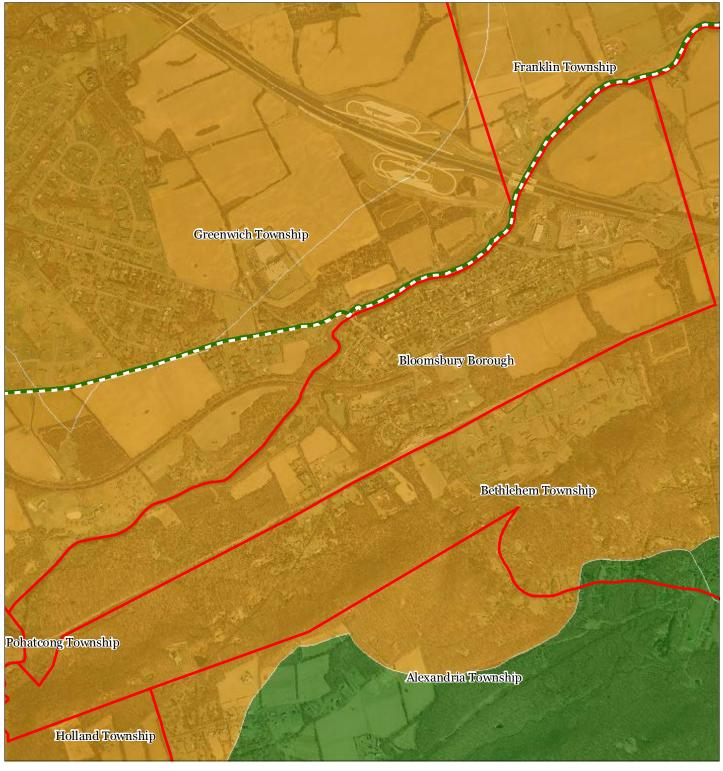








**Figure 9: Watershed Values** 

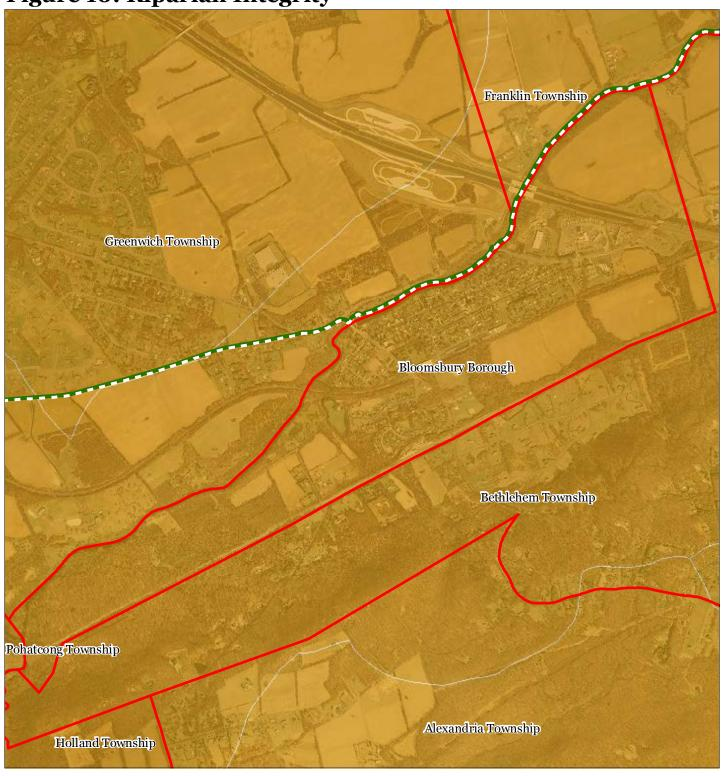


#### Watershed Values by HUC14 Subwatershed

# Low Moderate High Preservation Area Municipal Boundaries



Figure 10: Riparian Integrity



#### Riparian Integrity by HUC14 Subwatershed

# Low Moderate High Preservation Area Municipal Boundaries

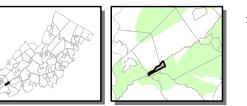




Figure 11: Steep Slope Protection Areas





**Municipal Boundaries** 

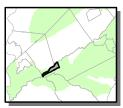
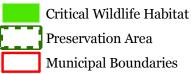




Figure 12: Critical Wildlife Habitat





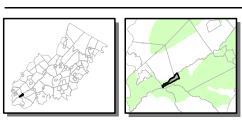




Figure 13: Significant Natural Areas



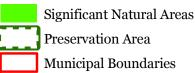






Figure 15: Preserved Lands

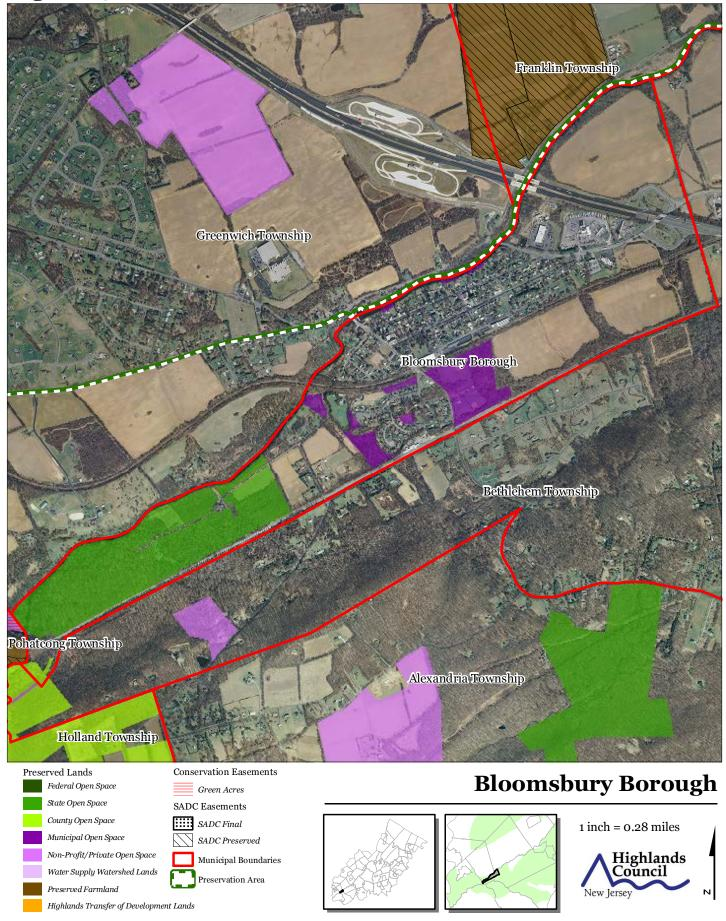


Figure 16: Highlands Conservation Priority Area

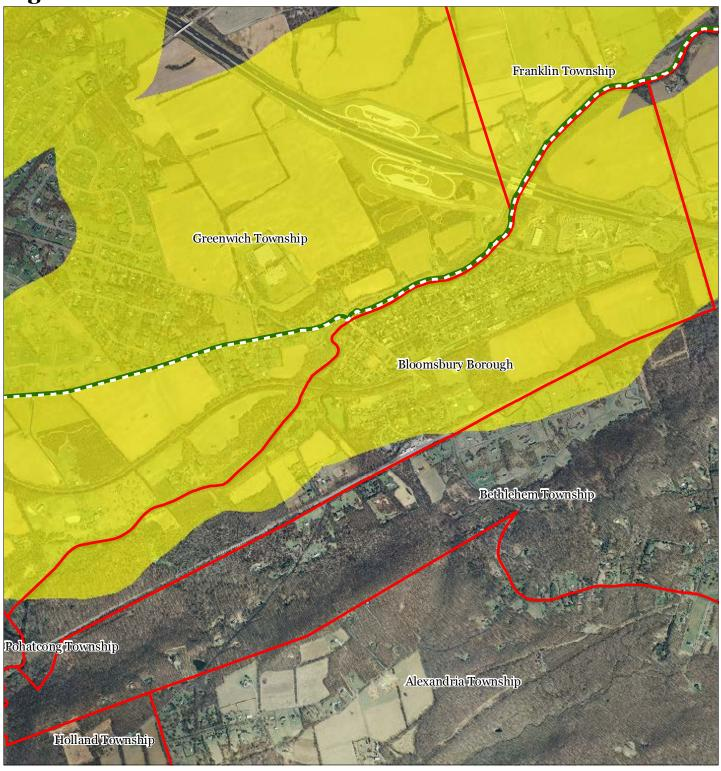








Figure 18: Carbonate Rock Area



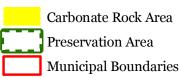






Figure 20: Net Water Availability

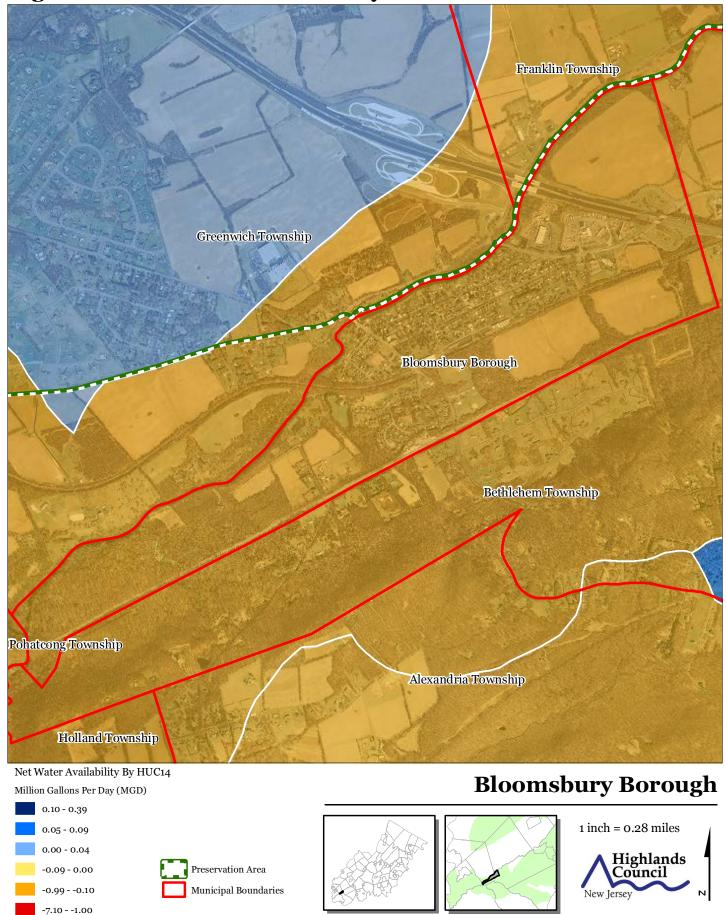
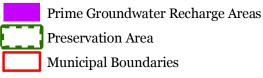
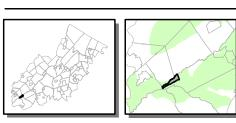


Figure 21: Prime Ground Water Recharge Areas

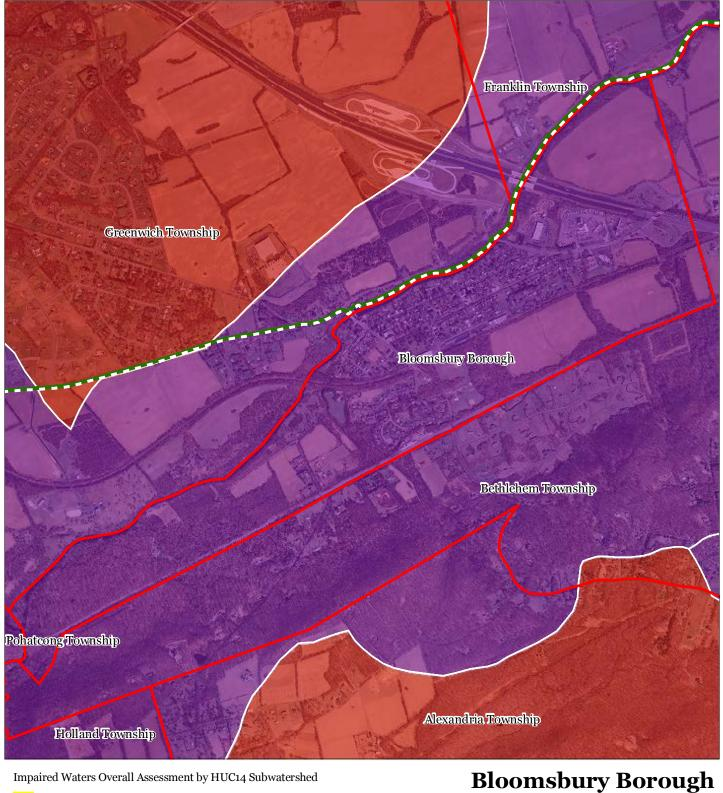












Impaired Waters Overall Assessment by HUC14 Subwatershed

Non Impacted Insufficient Data Available Moderate Water Quality Impaired Preservation Area

Municipal Boundaries

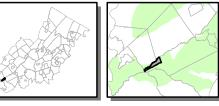
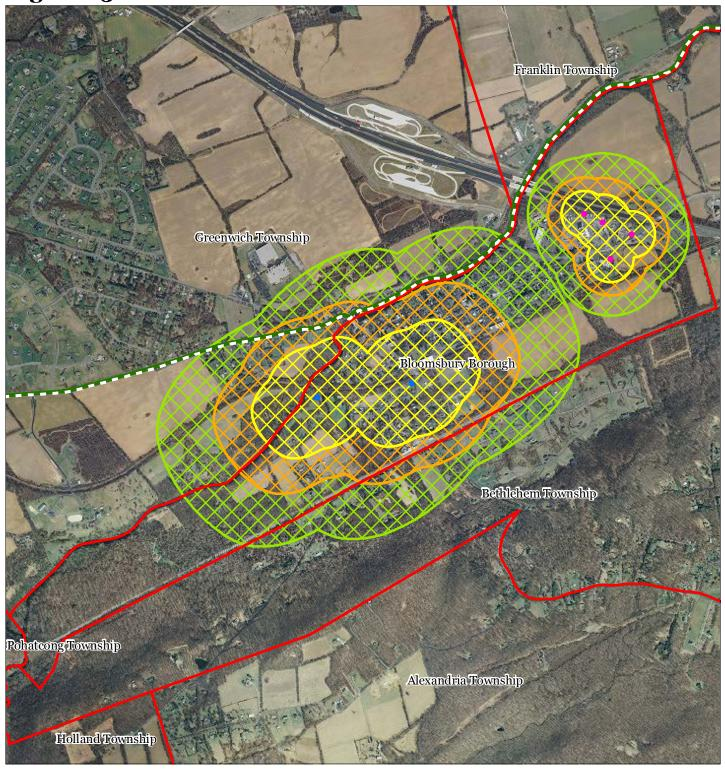


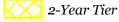


Figure 23: Wellhead Protection Areas



- Public Community Wells
- Public Non-Community Wells

#### Wellhead Protection Areas



5-Year Tier

12-Year Tier





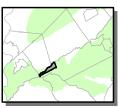
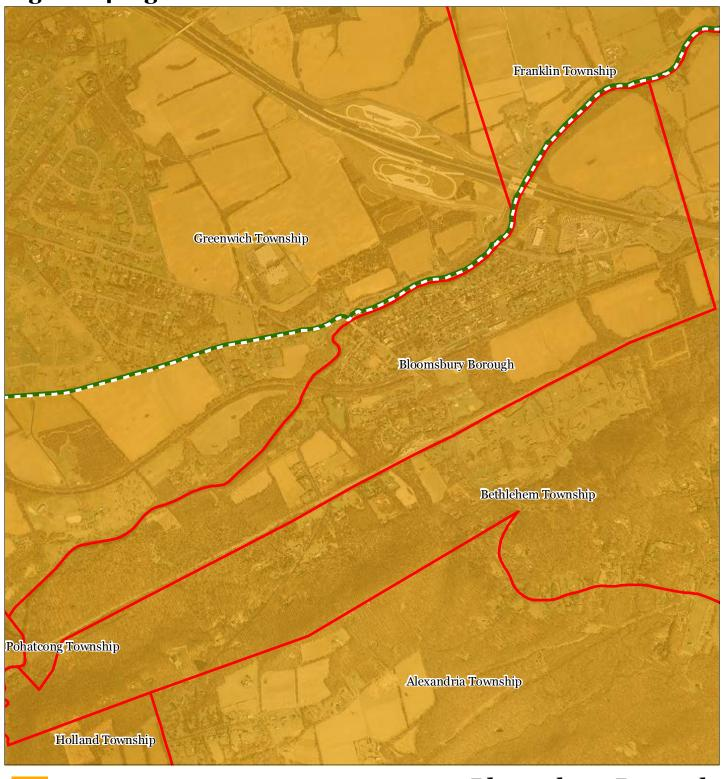
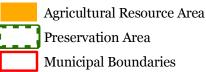




Figure 24: Agricultural Resource Area





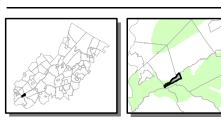
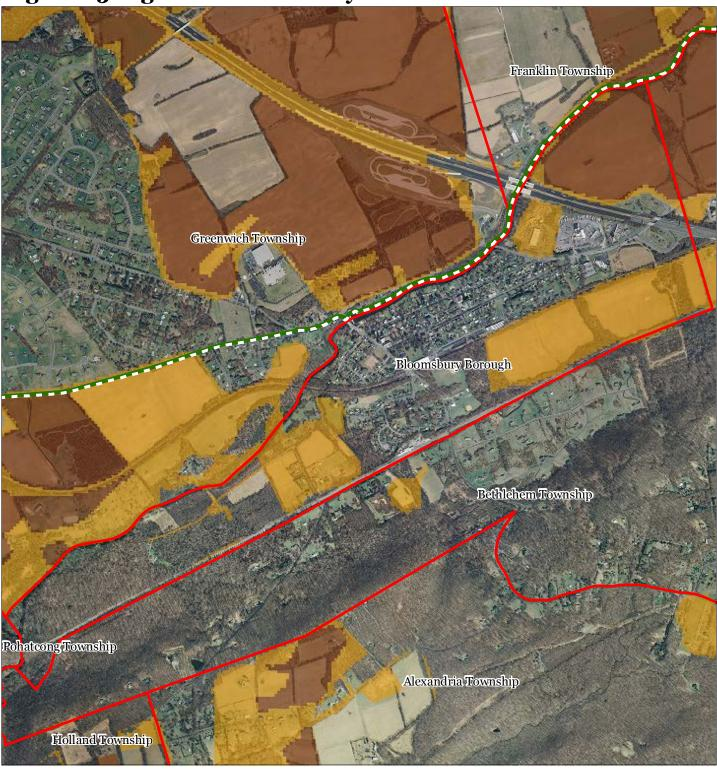
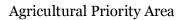




Figure 25: Agricultural Priority Area





Moderate
High
Preservation Area
Municipal Boundaries





Figure 26: Preserved Farms, SADC Easements, All Agricultural Uses

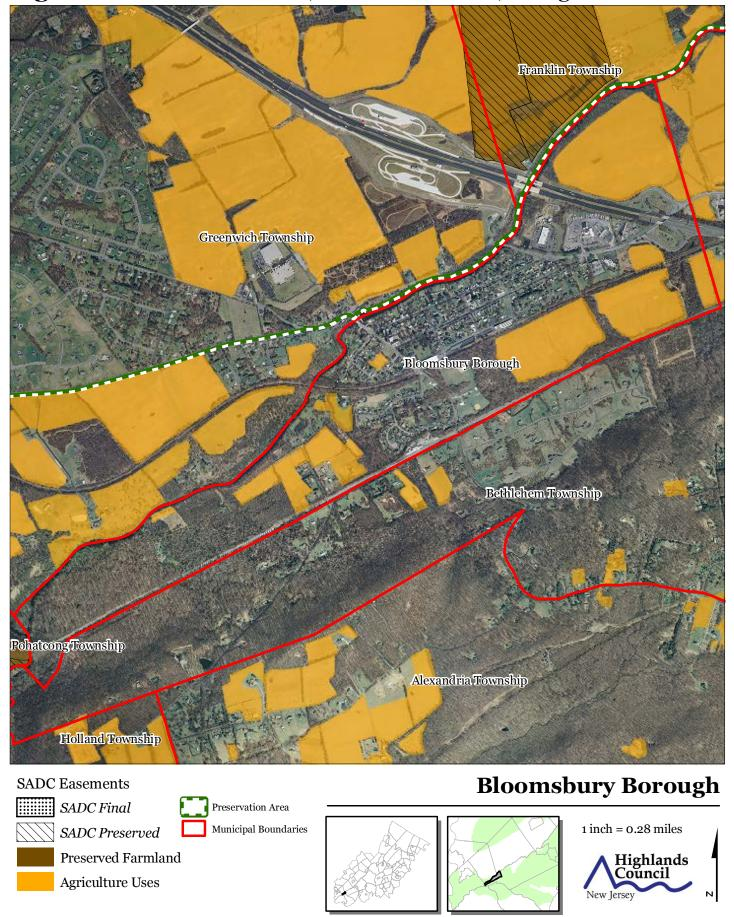
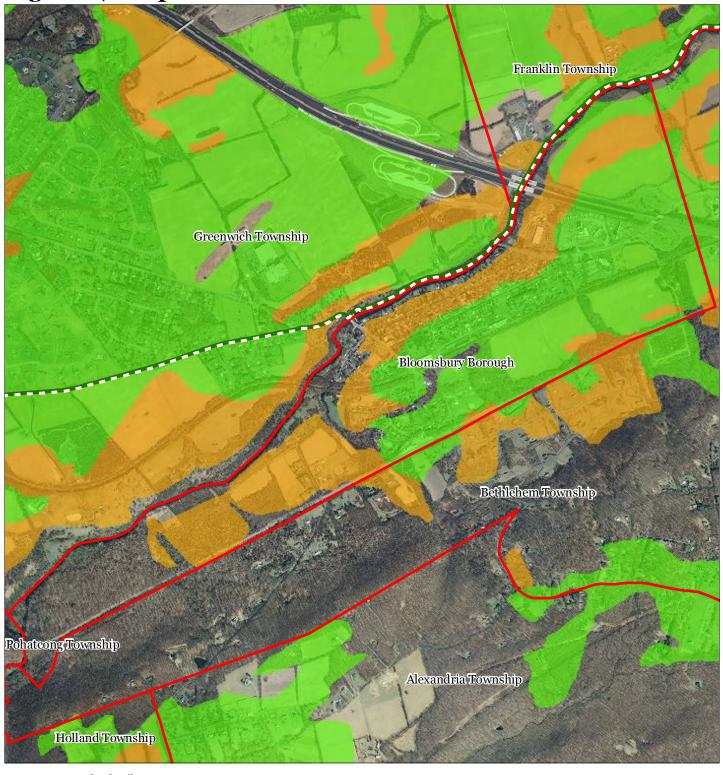


Figure 27: Important Farmland Soils



# Important Farmland Soils Prime Farmland Farmland of Local Importance Farmland of Statewide Importance Farmland of Unique Importance Preservation Area Municipal Boundaries

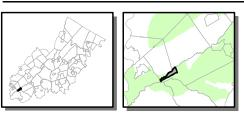




Figure 28: Historic, Cultural, and Archaeological Resources Inventory

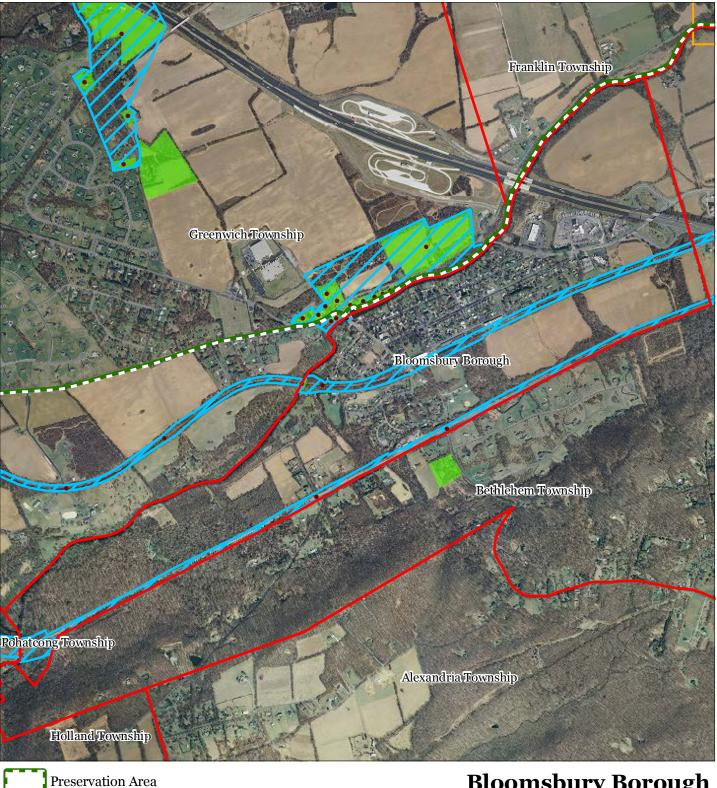








Figure 29: Baseline Scenic Resources Inventory



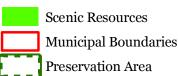




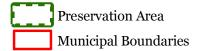


Figure 30: Highlands Contaminated Site Inventory



**Highlands Contaminated Site Inventory** 

- Tier 1 Sites
- Tier 1 Sites (Polygons)
- Tier 2 Sites



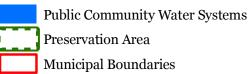






**Figure 31: Public Community Water Systems** 





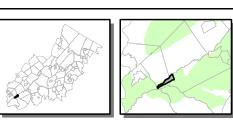




Figure 33: Highlands Roadway Network



#### Roadway Network

—— Interstate Highways

U.S. Routes

----- State Routes

——— County Routes

Local Routes

Preservation Area

Municipal Boundaries



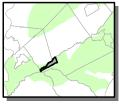




Figure 34: Highlands Transit Network

