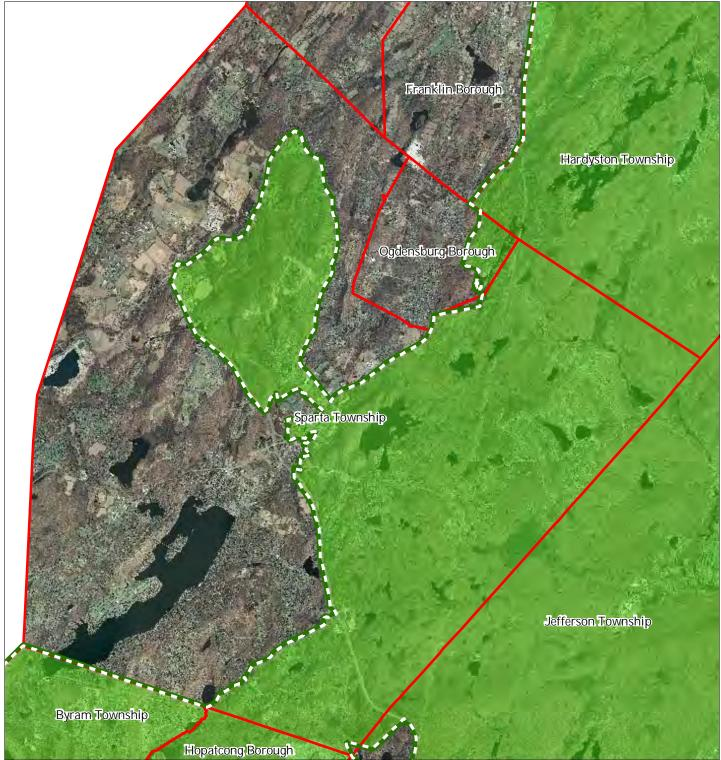
## Figure 1: Preservation Area



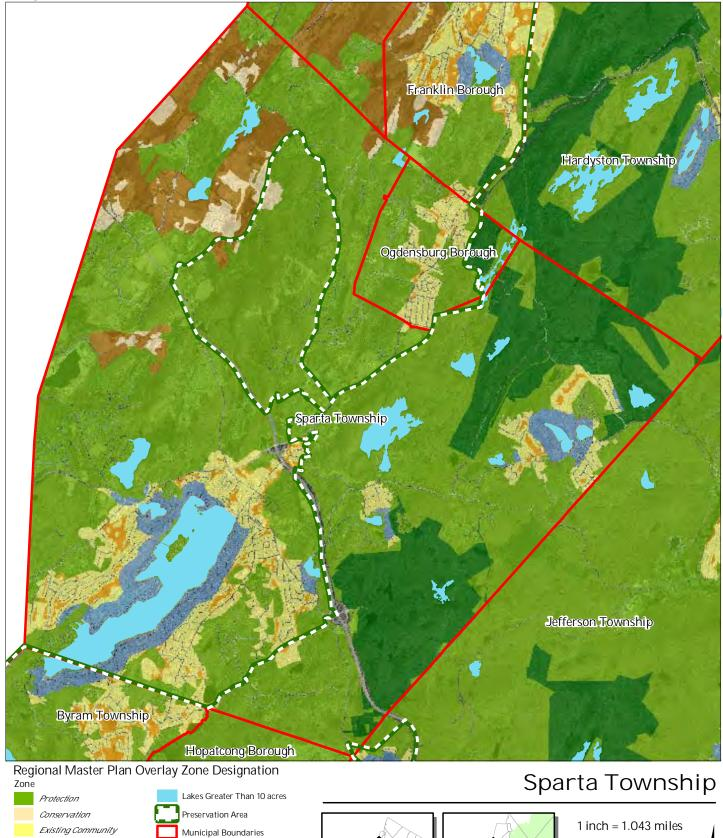
# Sparta Township

Preservation Area Municipal Boundaries





#### Figure 2: Land Use Capability Map Zones



Sub-Zone

Existing Community Environmentally Constrained Conservation Environmentally Constrained

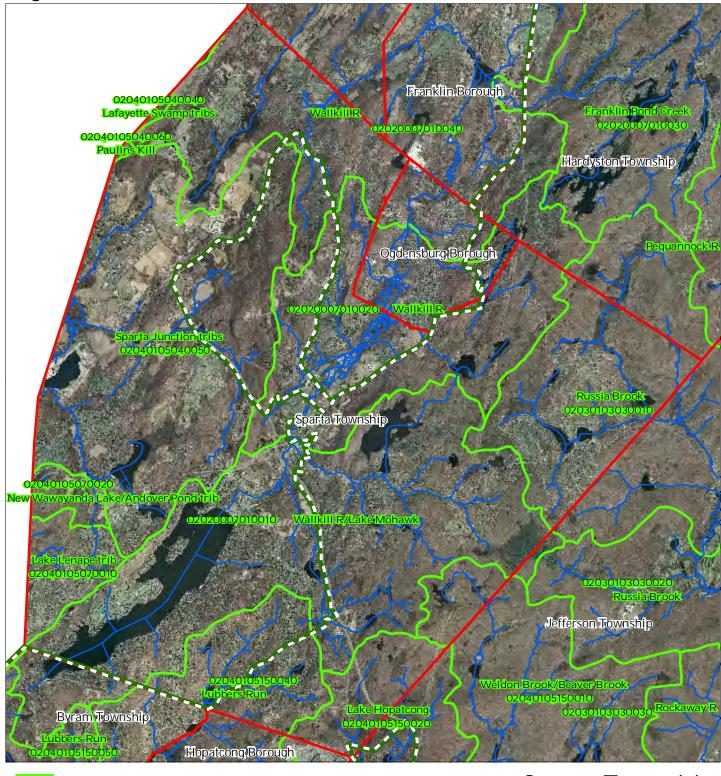
Lake Community

Wildlife Management





#### Figure 3: HUC 14 Boundaries



HUC 14 Subwatersheds Stream Centerlines

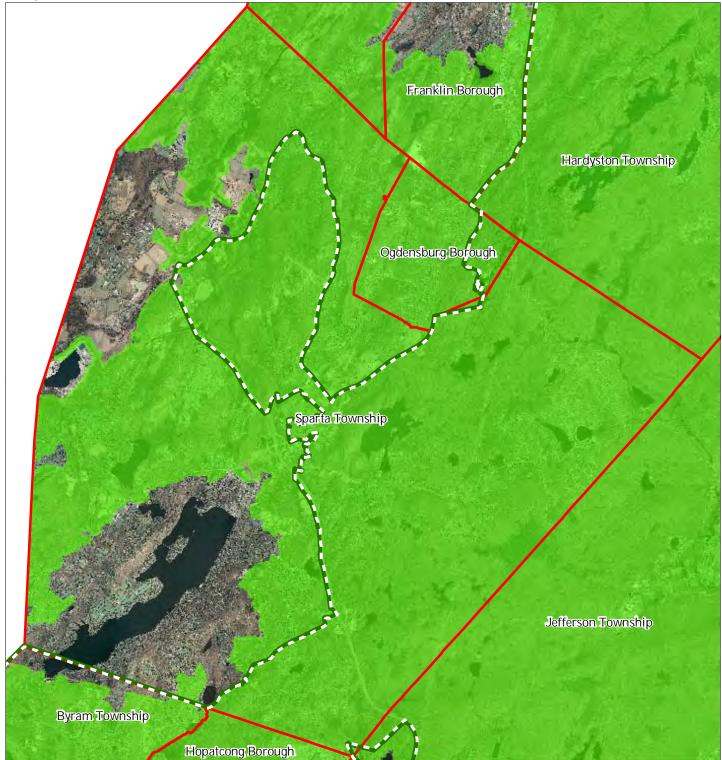
Preservation Area

Municipal Boundaries

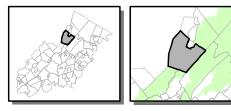




## Figure 4: Forest Resource Area

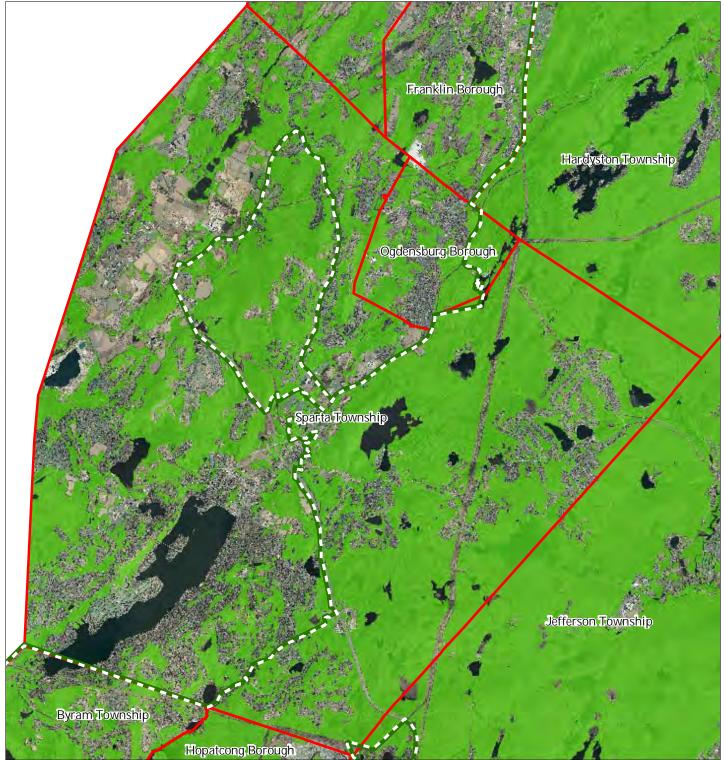








#### Figure 5: Total Forest Area

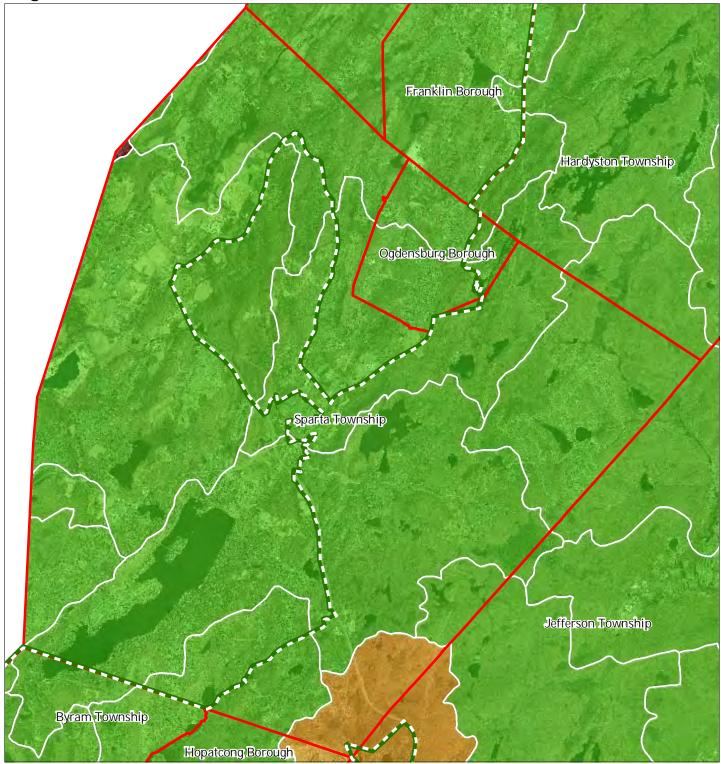






#### 1 inch = 1.043 miles Highlands Council New Jersey №

#### Figure 6: Forest Subwatersheds



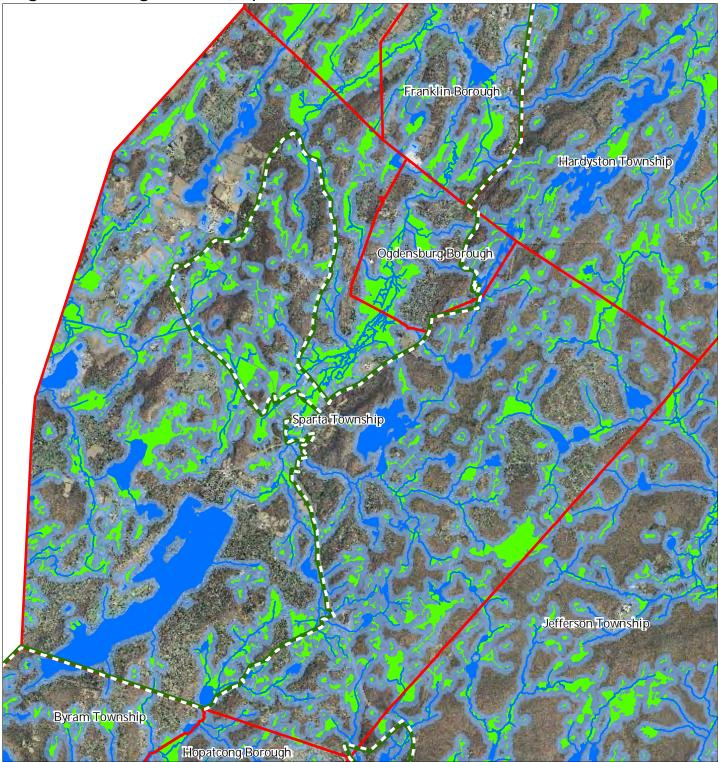
#### Forest Integrity by HUC14 Subwatershed







## Figure 7: Highlands Open Waters



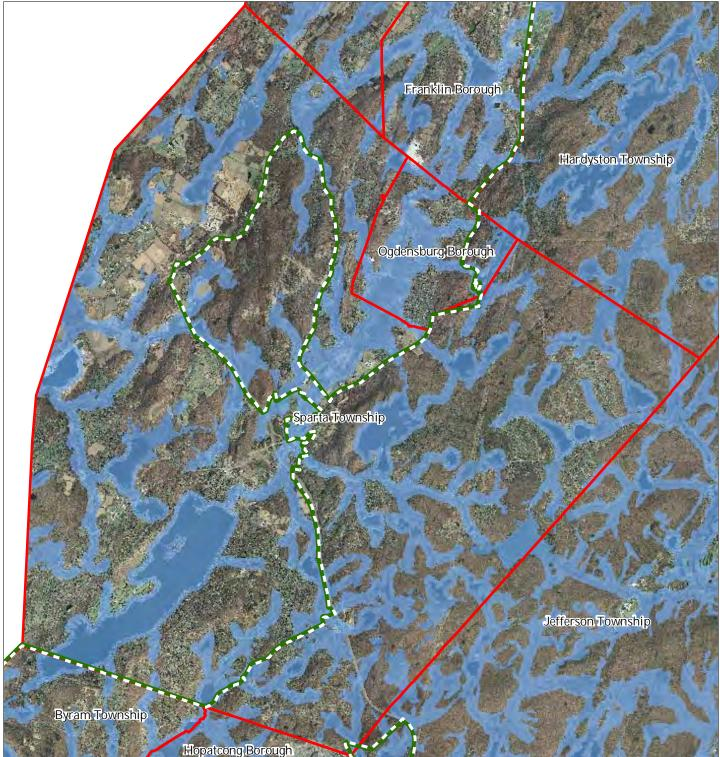
Highlands Open Water Buffers (300ft)

- Streams
- Wetlands
- Lakes & Ponds
- Preservation Area
- Municipal Boundaries





## Figure 8: Highlands Riparian Areas

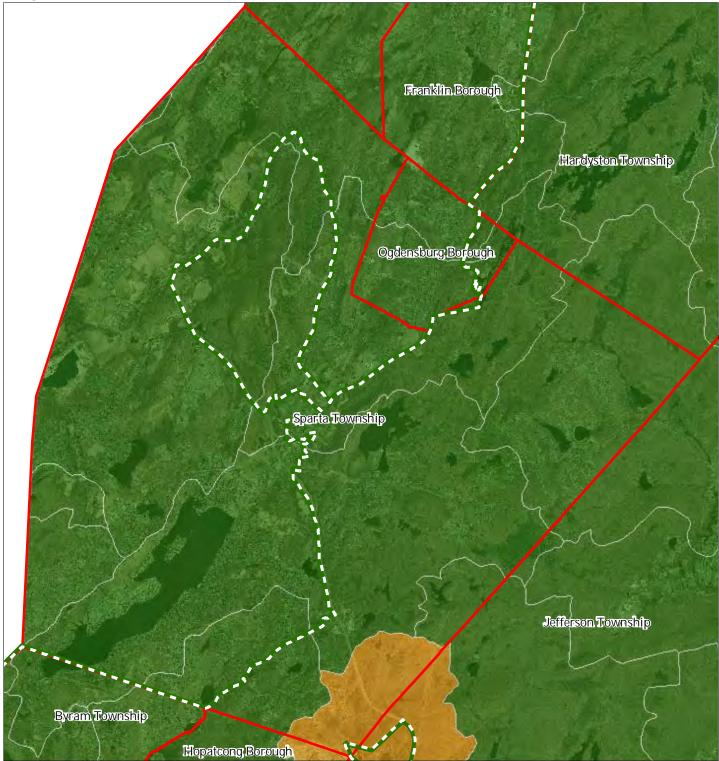








#### Figure 9: Watershed Values

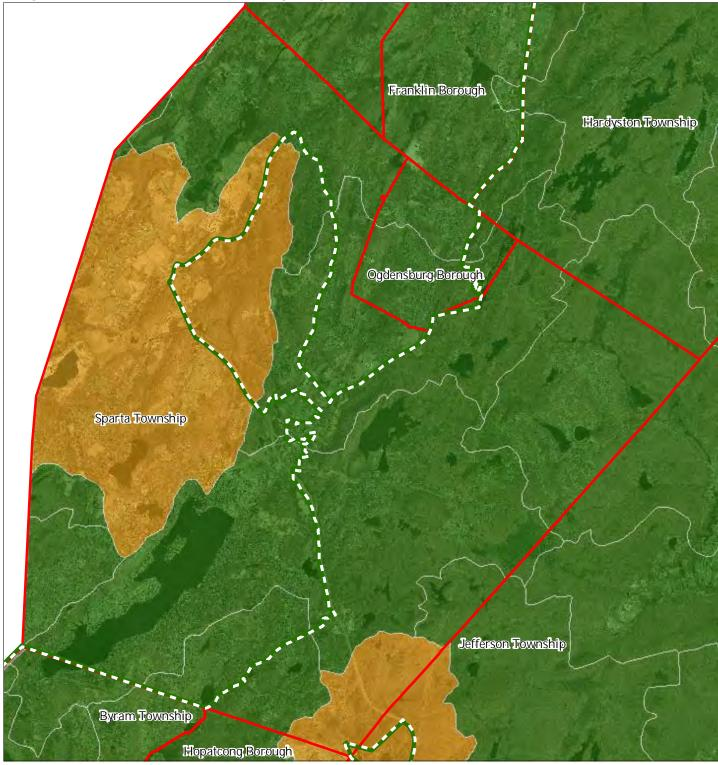


#### Watershed Values by HUC14 Subwatershed





## Figure 10: Riparian Integrity



#### Riparian Integrity by HUC14 Subwatershed

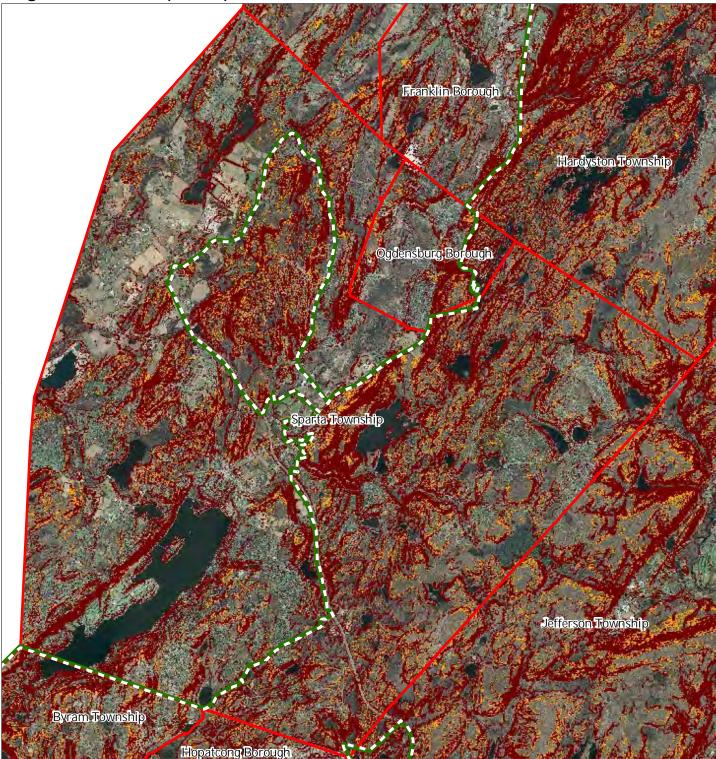








## Figure 11: Steep Slopes Protection Areas



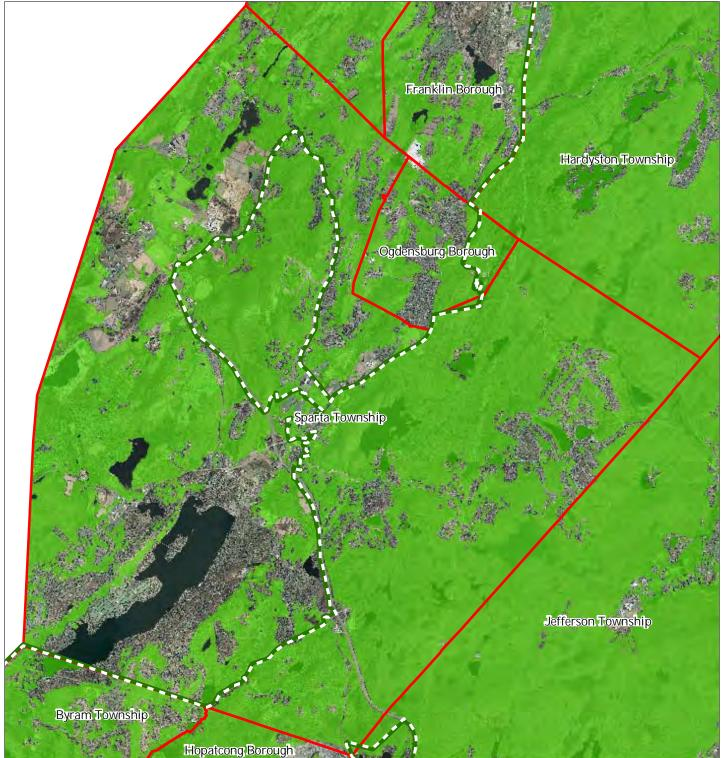
#### Steep Slopes

*Moderate Severe*Preservation Area
Municipal Boundaries

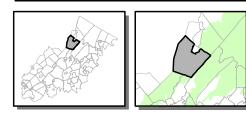




## Figure 12: Critical Wildlife Habitat





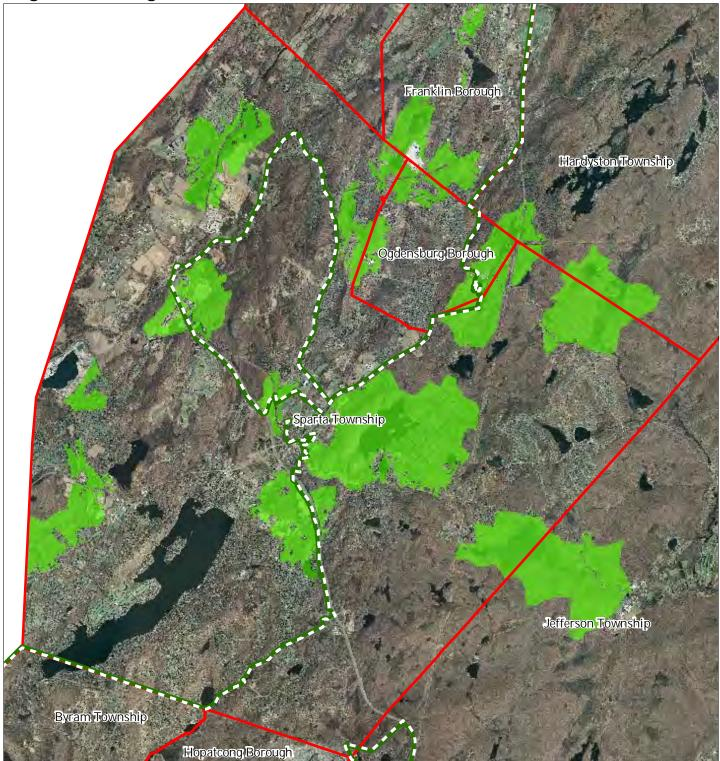


#### 1 inch = 1.043 miles Highlands Council

Sparta Township

New Jersey

## Figure 13: Significant Natural Areas

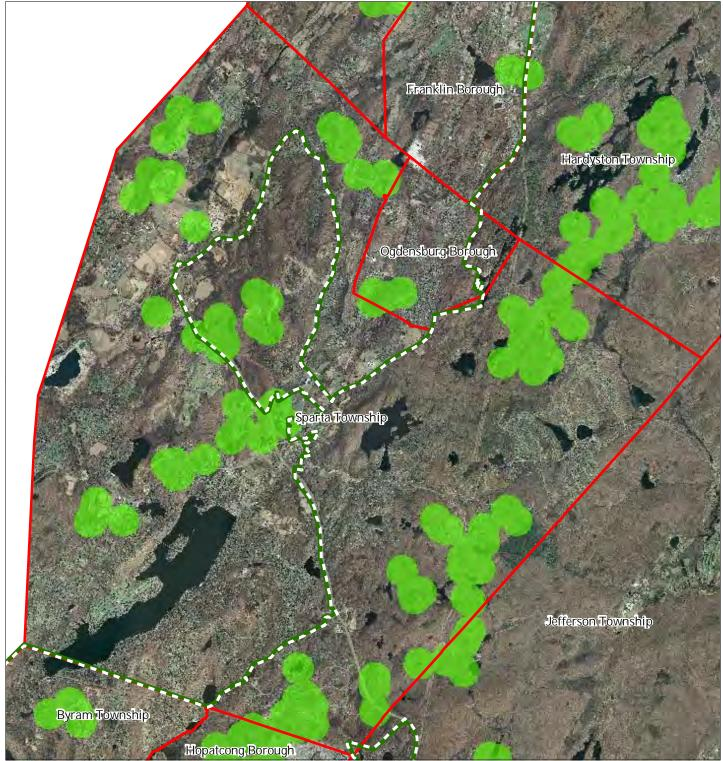


Significant Natural Areas Preservation Area Municipal Boundaries





## Figure 14: Vernal Pools



Vernal Pools + 1000ft Buffer Preservation Area Municipal Boundaries





#### Figure 15: Preserved Lands

County Open Space

Municipal Open Space

Preserved Farmland

Non-Profit/Private Open Space

Water Supply Watershed Lands

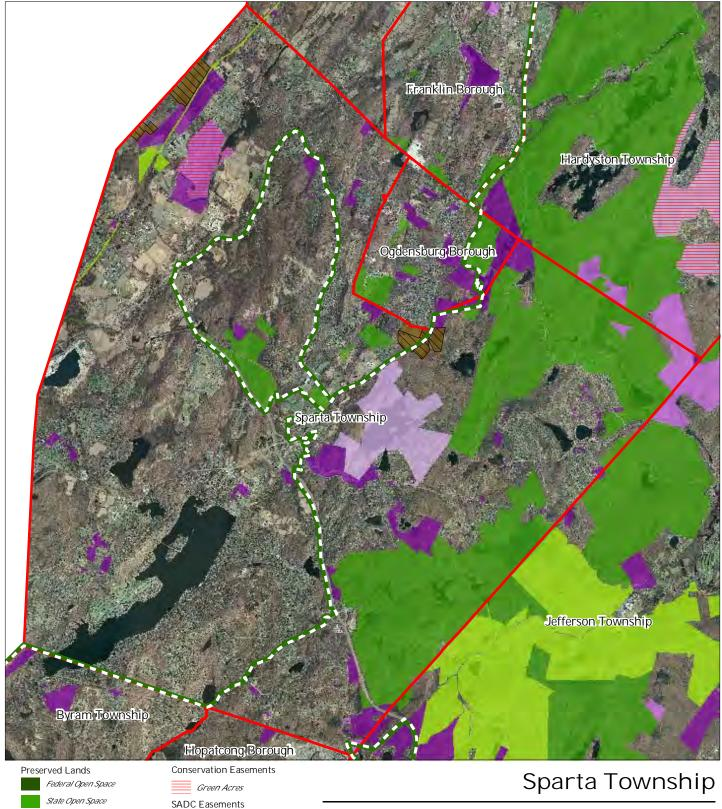
Highlands Transfer of Development Lands

SADC Final

SADC Preserved

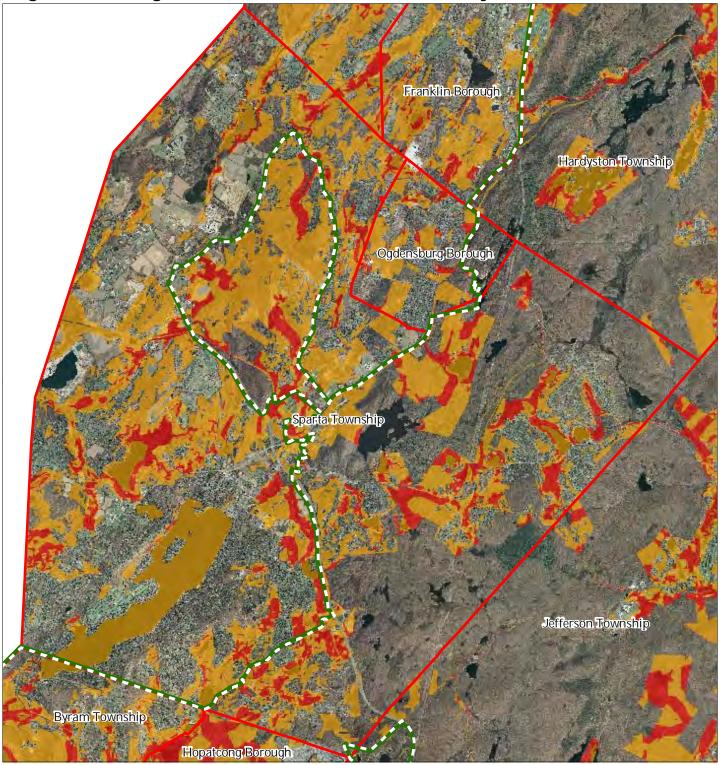
Preservation Area

Municipal Boundaries





#### Figure 16: Highlands Conservation Priority Areas



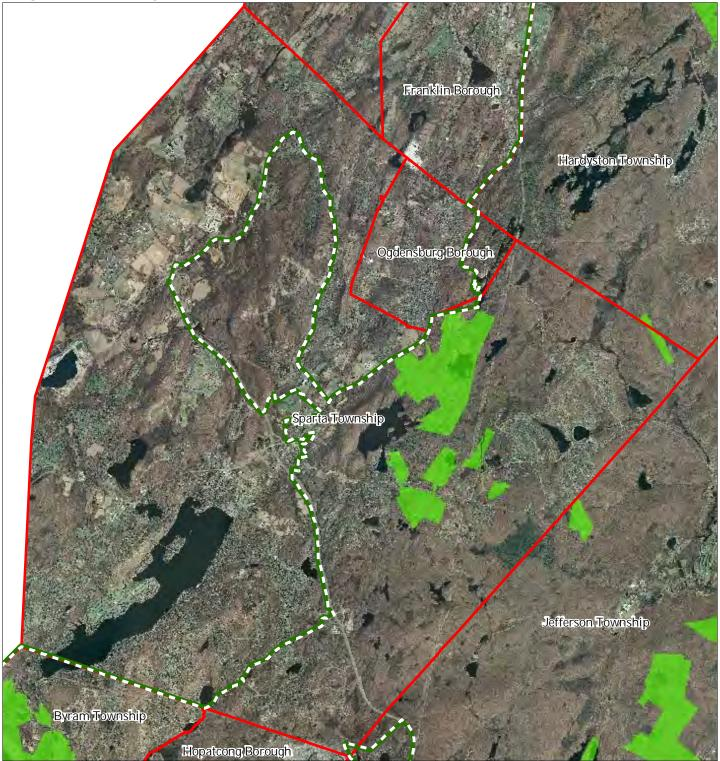
#### Conservation Prioirity Area







## Figure 17: Highlands Special Environmental Zone

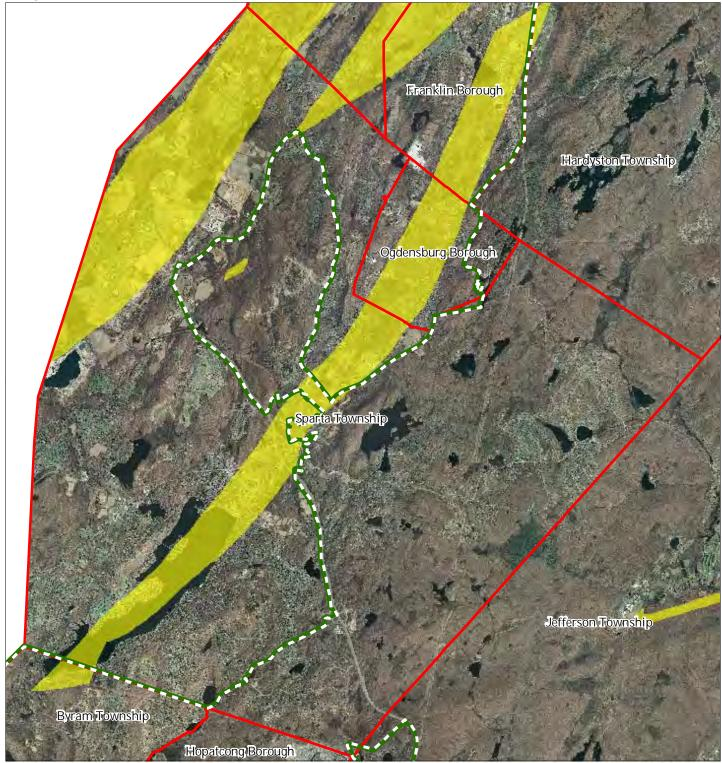


Special Envrionmental Zones Preservation Area Municipal Boundaries





#### Figure 18: Carbonate Rock Areas

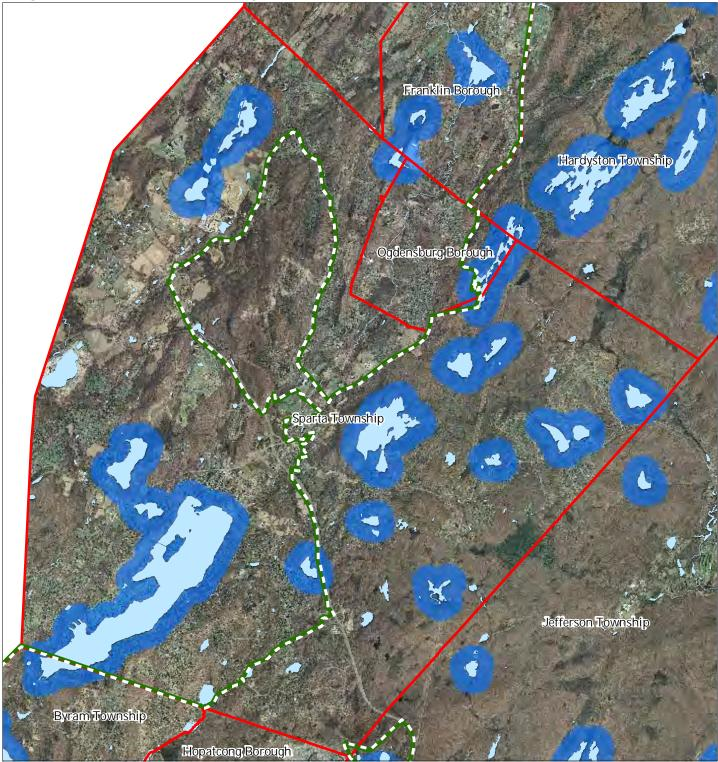


Carbonate Rock Area Preservation Area Municipal Boundaries





## Figure 19: Lake Management Area

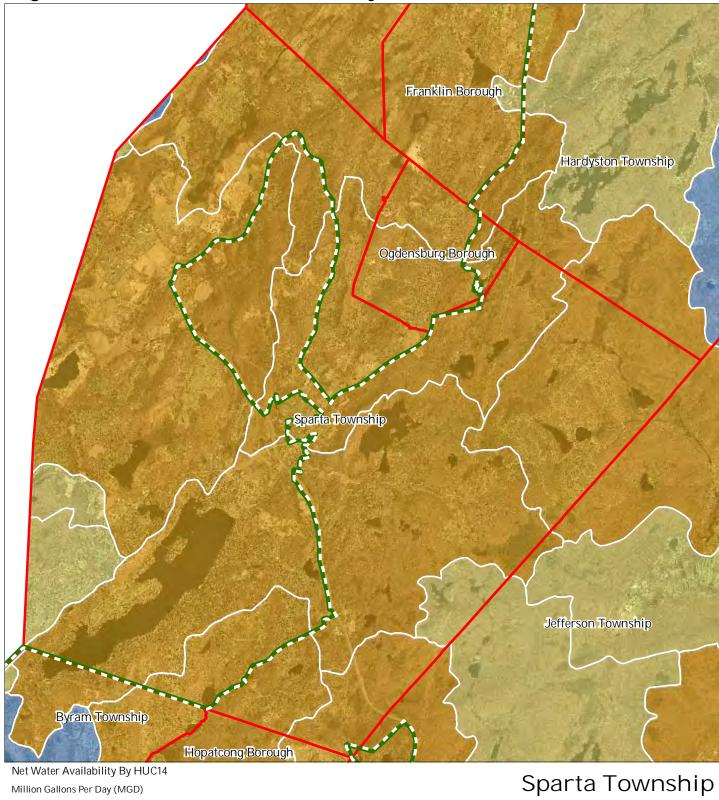


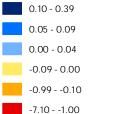
Lakes & Ponds Lake Management Areas Preservation Area Municipal Boundaries





## Figure 20: Net Water Availability





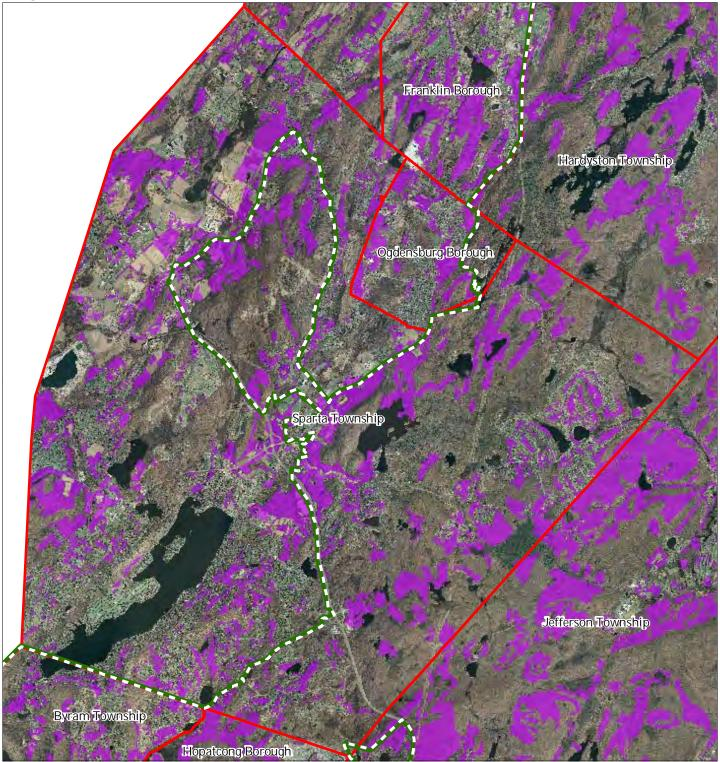








## Figure 21: Prime Ground Water Recharge Areas

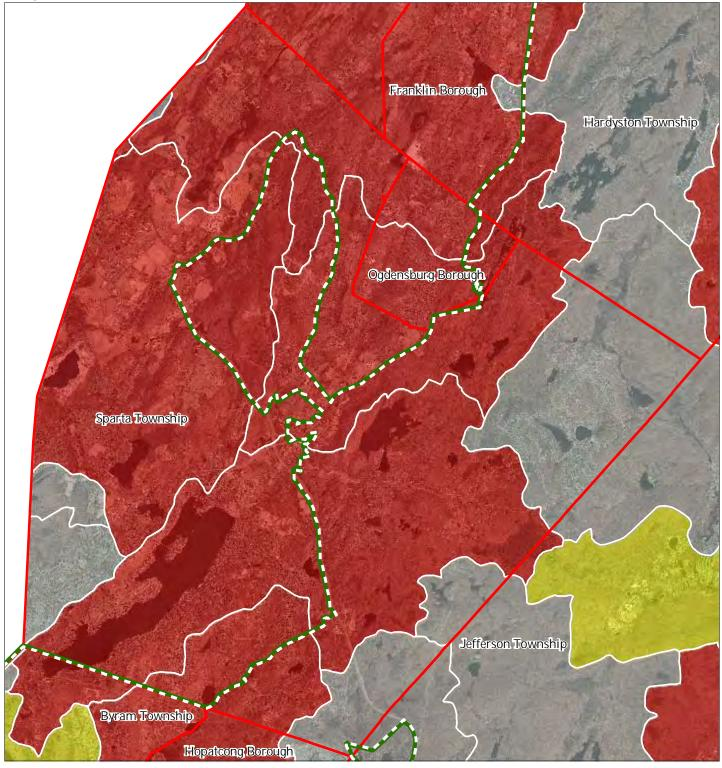


Prime Groundwater Recharge Areas Preservation Area Municipal Boundaries





## Figure 22: HUC 14s on NJDEP Impaired Waters List



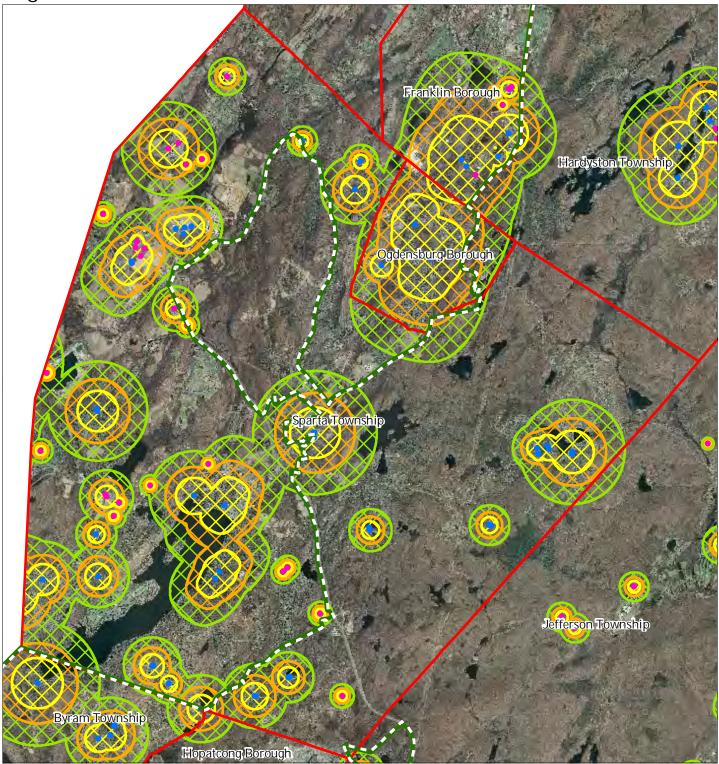
Impaired Waters Overall Assessment by HUC14 Subwatershed

- Non Impacted Insufficient Data Available Moderate Water Quality Impaired Preservation Area
  - Municipal Boundaries





## Figure 23: Wellhead Protection Areas



- Public Community Wells
- Public Non-Community Wells

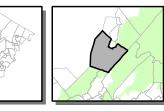
#### Wellhead Protection Areas



5-Year Tier

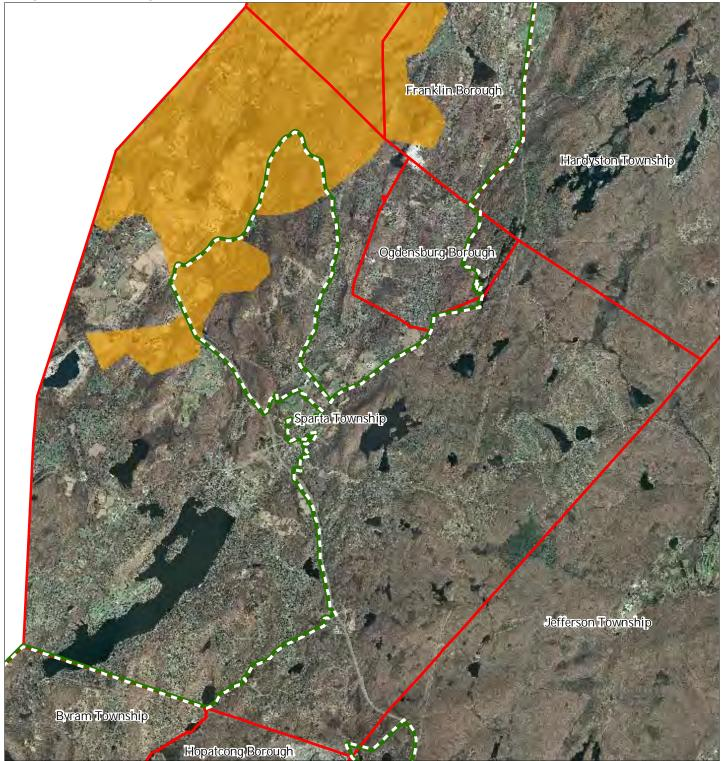
12-Year Tier







#### Figure 24: Agricultural Resource Area



Agricultural Resource Area Preservation Area Municipal Boundaries

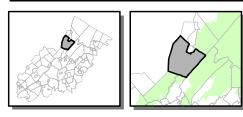
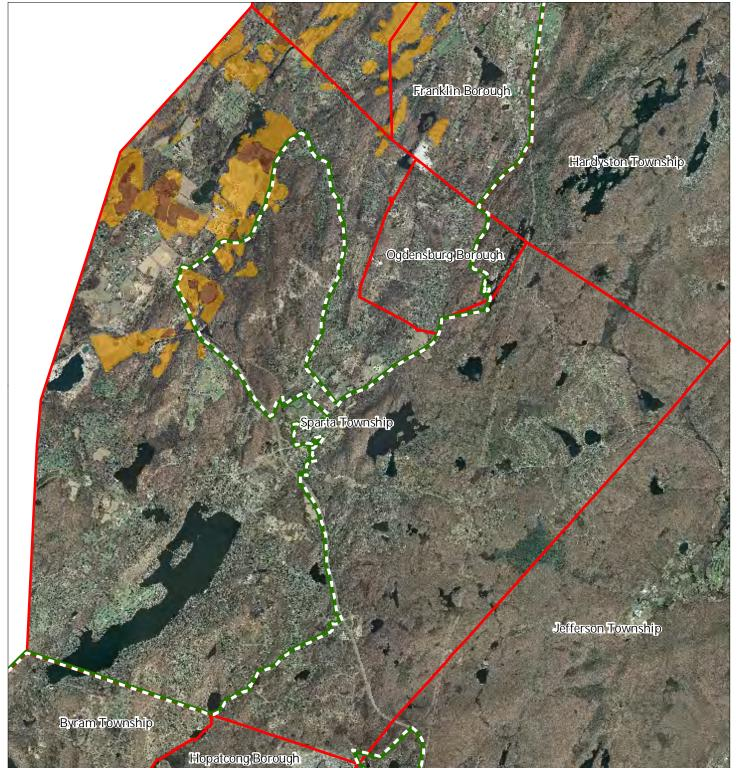




Figure 25: Highlands Agricultural Priority Area



#### Agricultural Priority Area







# Franklin Borough Hardyston Township Ogdensburg Borough Sparta Township Jefferson Township Byram Township

## Figure 26: Preserved Farms, SADC Easements, All Agricultural Uses

#### SADC Easements



SADC Final SADC Preserved

**Preserved Farmland** 

Agriculture Uses



Hopatcong Borough

Municipal Boundaries



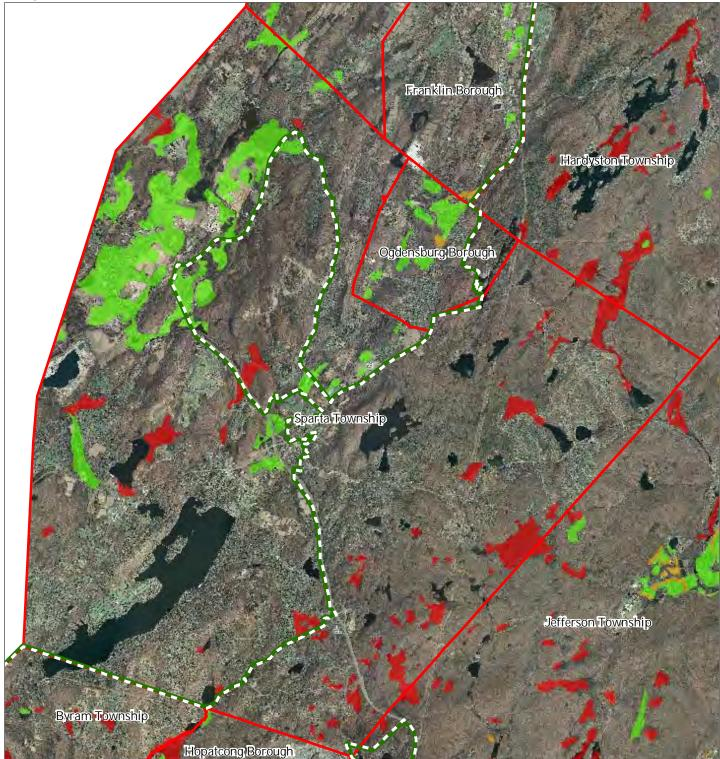




Sparta Township

08/2011

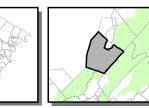
## Figure 27: Important Farmland Soils



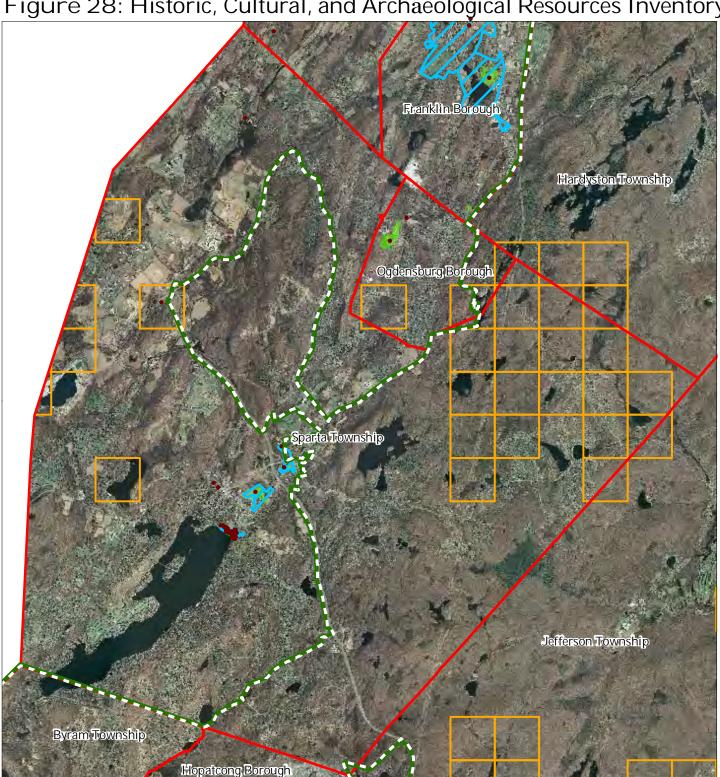
#### Important Farmland Soils

#### Prime Farmland Farmland of Local Importance Farmland of Statewide Importance Farmland of Unique Importance Preservation Area









#### Figure 28: Historic, Cultural, and Archaeological Resources Inventory



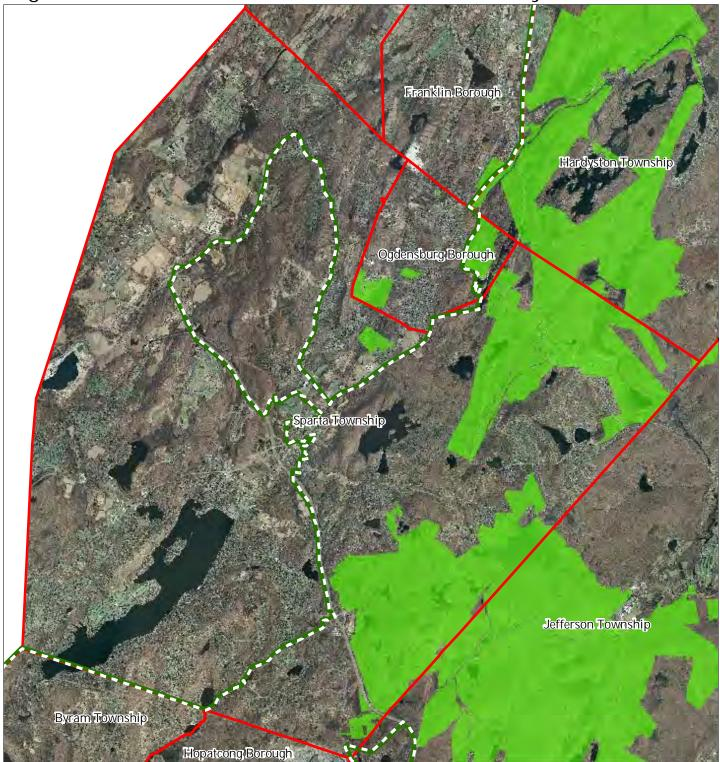
**Preservation Area Municipal Boundaries** Archaeological Grids (1 sqmi) NJ Historic Districts **Historic Property Points** 

Historic Property Polygons





#### Figure 29: Baseline Scenic Resources Inventory

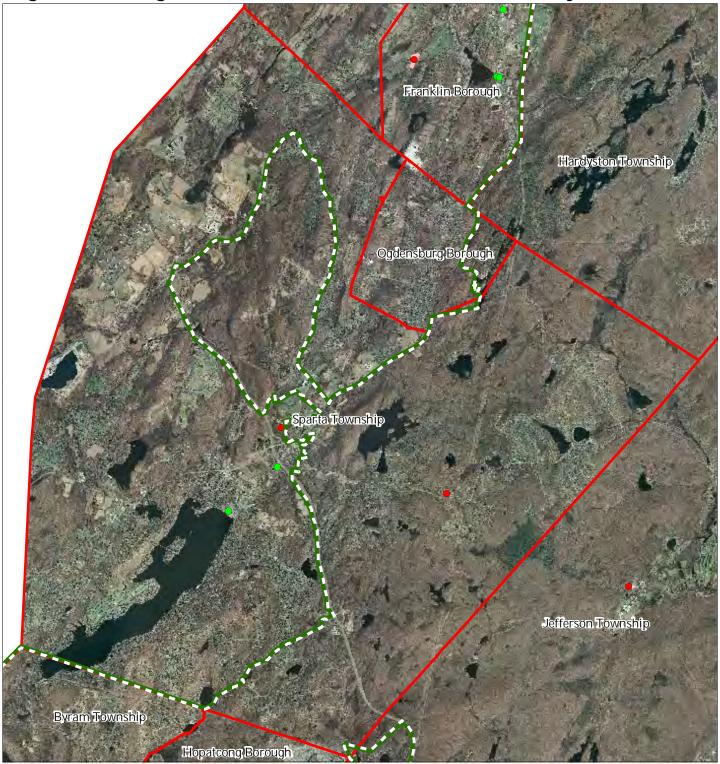


Scenic Resources Municipal Boundaries Preservation Area





#### Figure 30: Highlands Contaminated Site Inventory



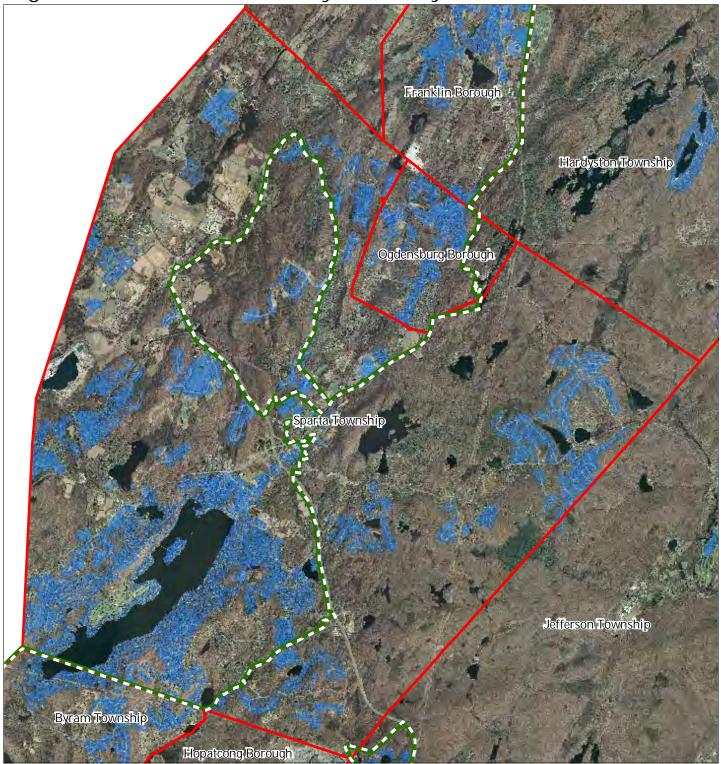
#### Highlands Contaminated Site Inventory

- Tier 1 Sites
  - Tier 1 Sites (Polygons)
- Tier 2 Sites
  - Preservation Area
    - Municipal Boundaries





## Figure 31: Public Community Water Systems

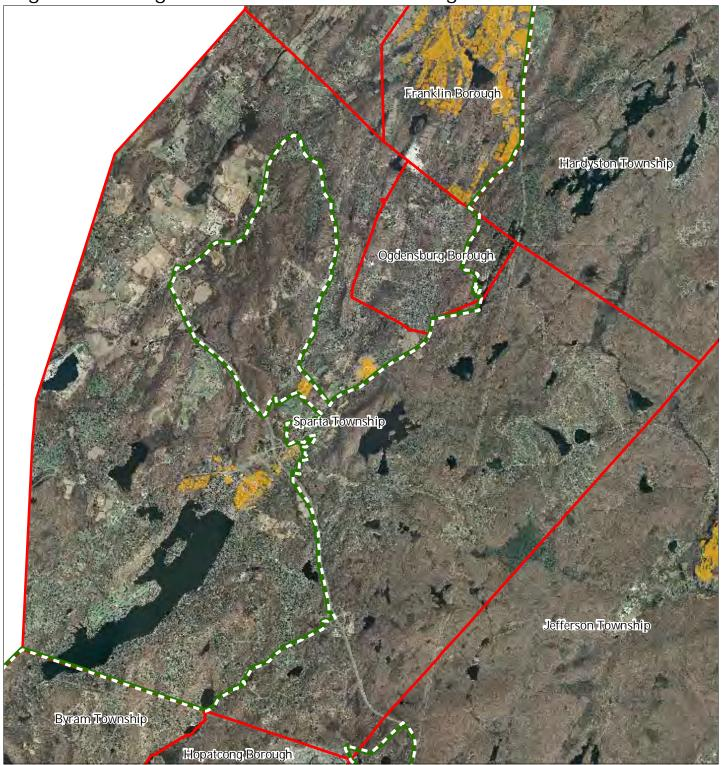


Public Community Water Systems Preservation Area Municipal Boundaries





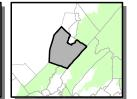
#### Figure 32: Highlands Domestic Sewerage Facilities



#### Highlands Domestic Sewerage Facilities

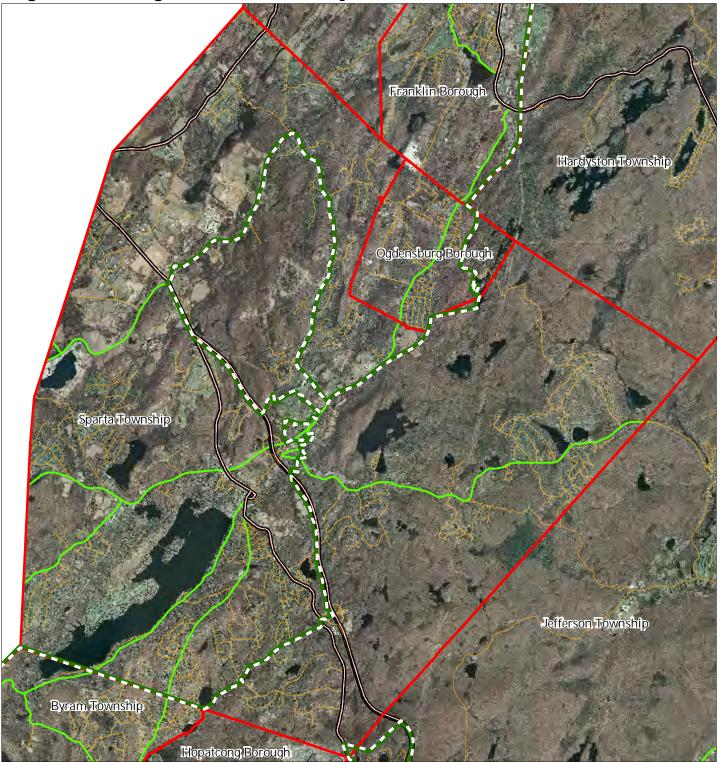
*Existing Area Served* Preservation Area Municipal Boundaries





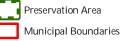


## Figure 33: Highlands Roadway Network



#### Roadway Network

- Interstate Highways
- U.S. Routes
- State Routes
  - County Routes
  - Local Routes







## Figure 34: Highlands Transit Network

