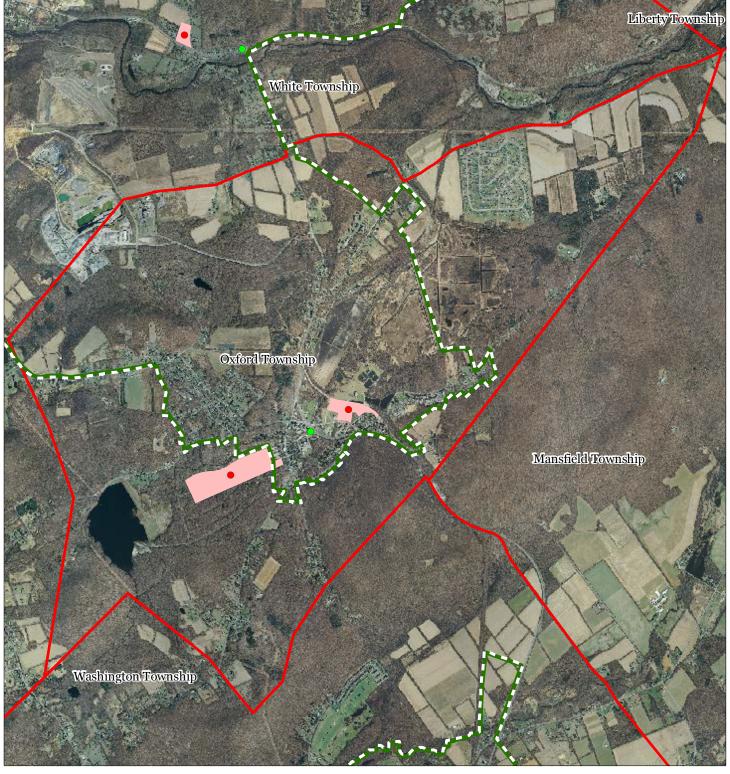
Exhibit A: Hckbg\]d'<][\`UbXg'5fYU



Regional Master Plan Overlay Zone Designation Zone Protection Lakes Greater Than 10 acres Conservation Preservation Area Existing Community Municipal Boundaries Sub-Zone Existing Community Environmentally Constrained Conservation Environmentally Constrained Lake Community Wildlife Management

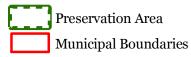


Exhibit C: Highlands Contaminated Site Inventory



Highlands Contaminated Site Inventory

- Tier 1 Sites
- Tier 1 Sites (Polygons)
- Tier 2 Sites





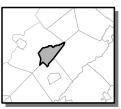
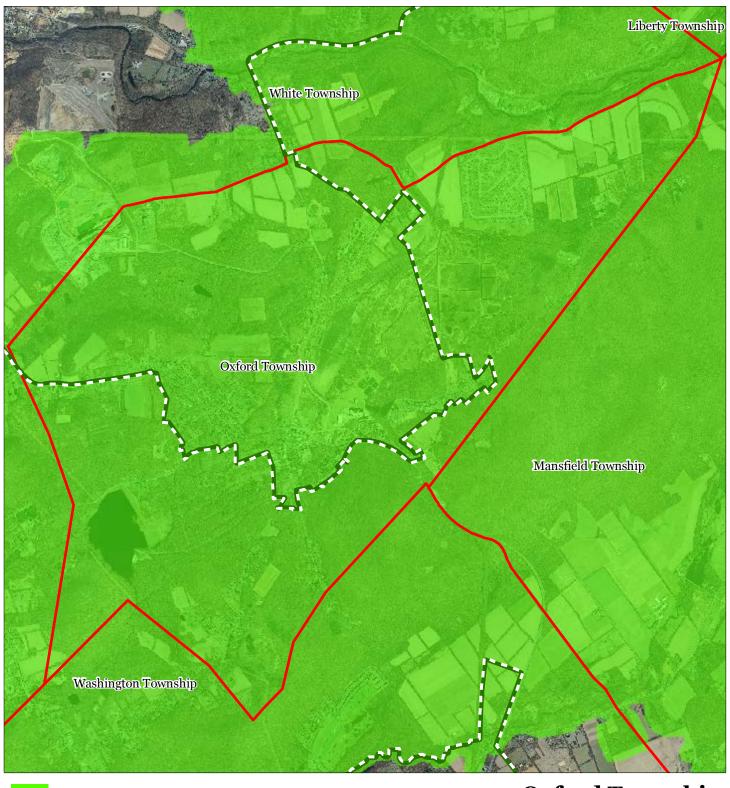




Exhibit 8: Forest Resource Area



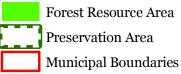






Exhibit 9: Total Forest Area

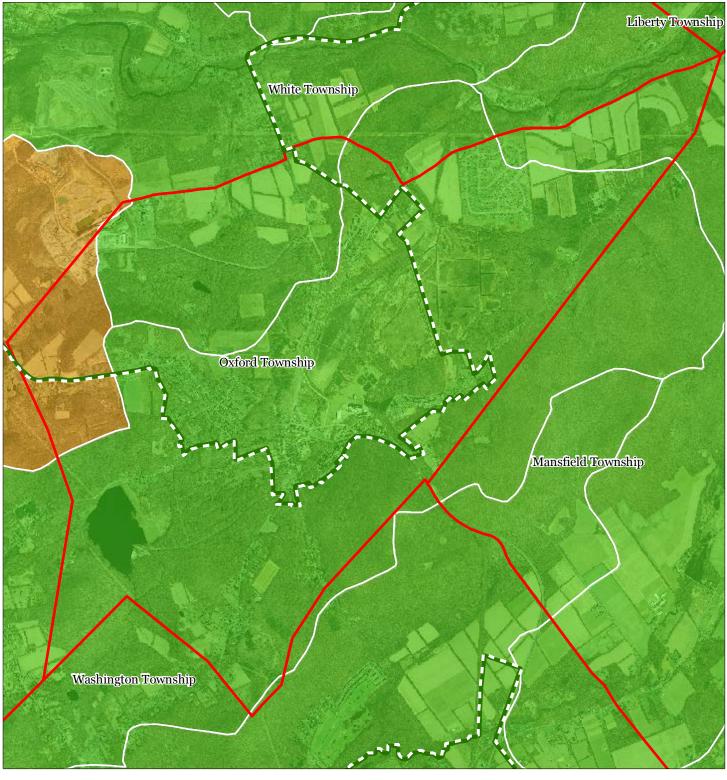


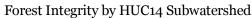




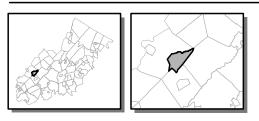


Exhibit:: Forest Subwatersheds



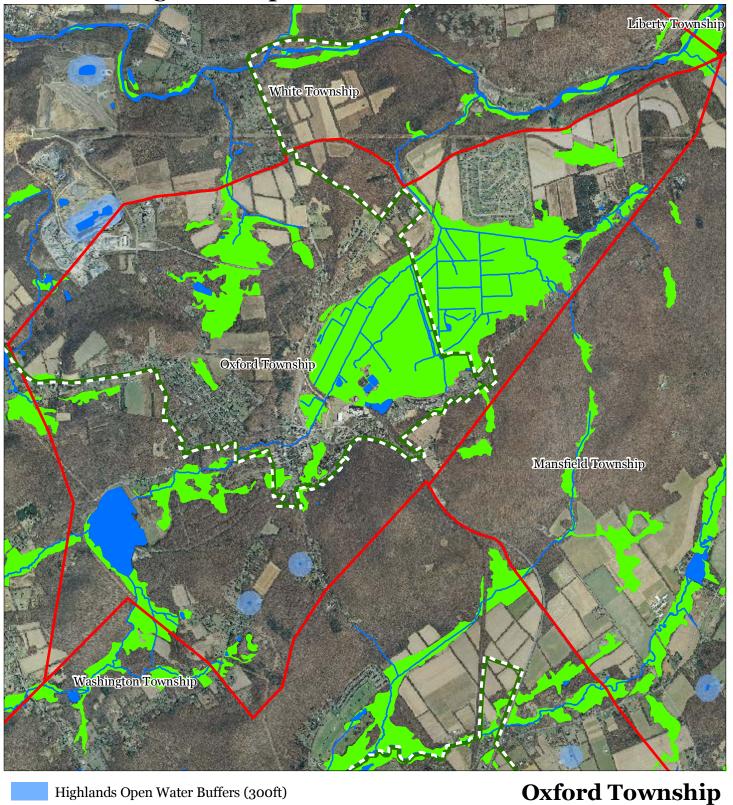








Exhibit;: Highlands Open Waters





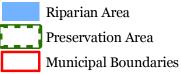
Oxiora Township





Exhibit < : Highlands Riparian Areas





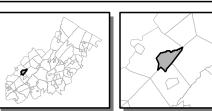
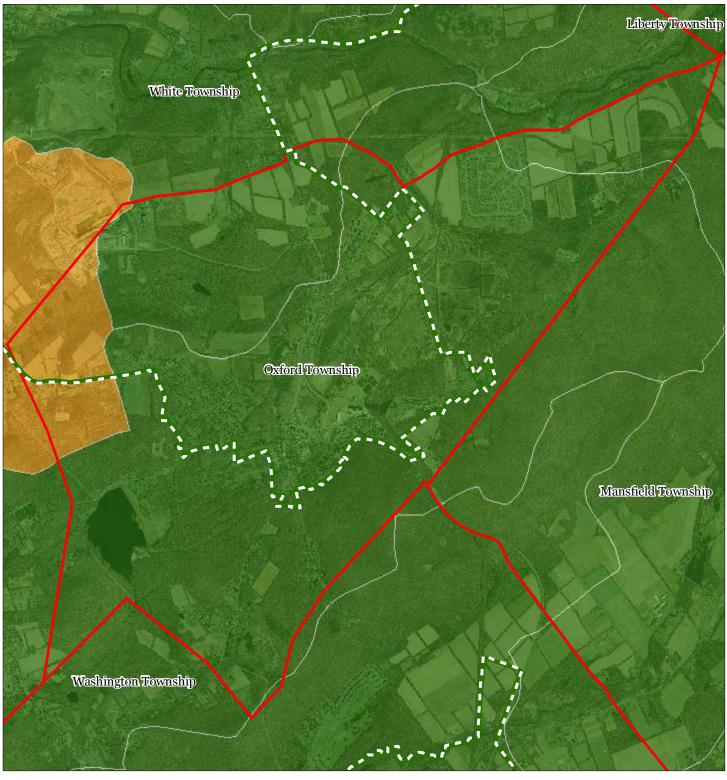




Exhibit ≠ Watershed Values



Watershed Values by HUC14 Subwatershed



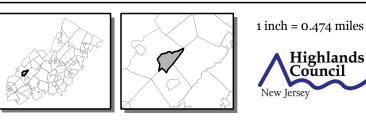
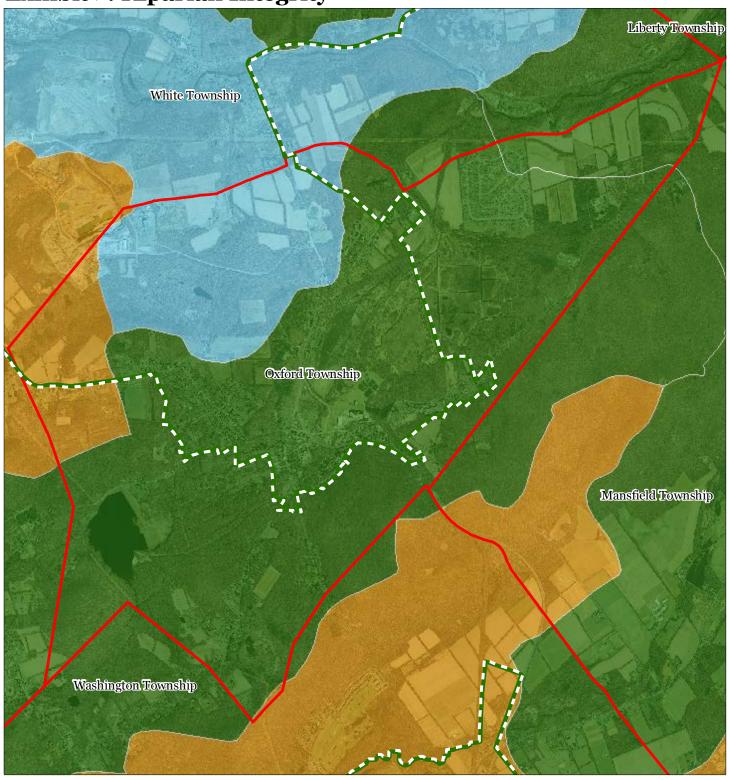


Exhibit >: Riparian Integrity



Riparian Integrity by HUC14 Subwatershed







Exhibit?: Steep Slope Protection Areas

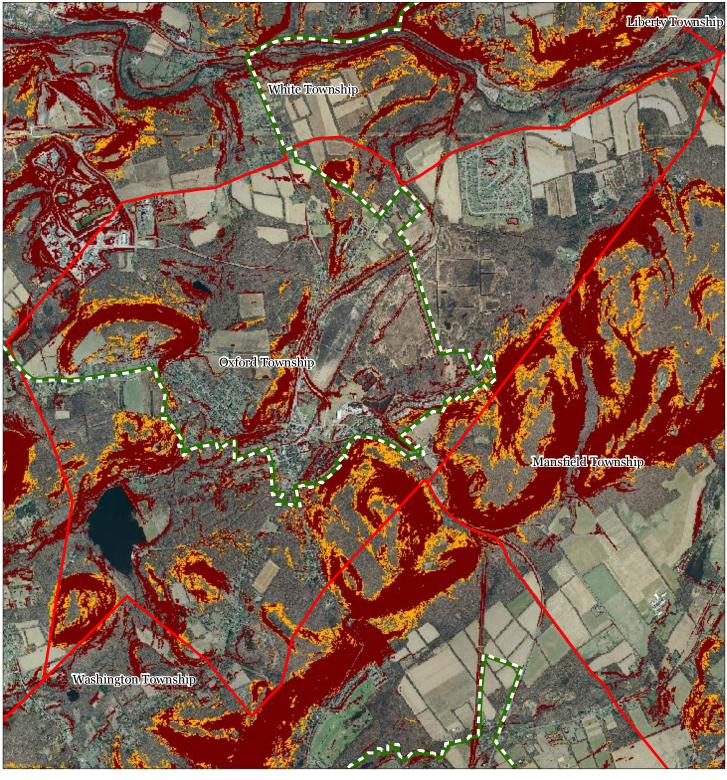






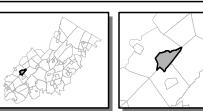




Exhibit @: Critical Wildlife Habitat







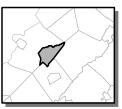
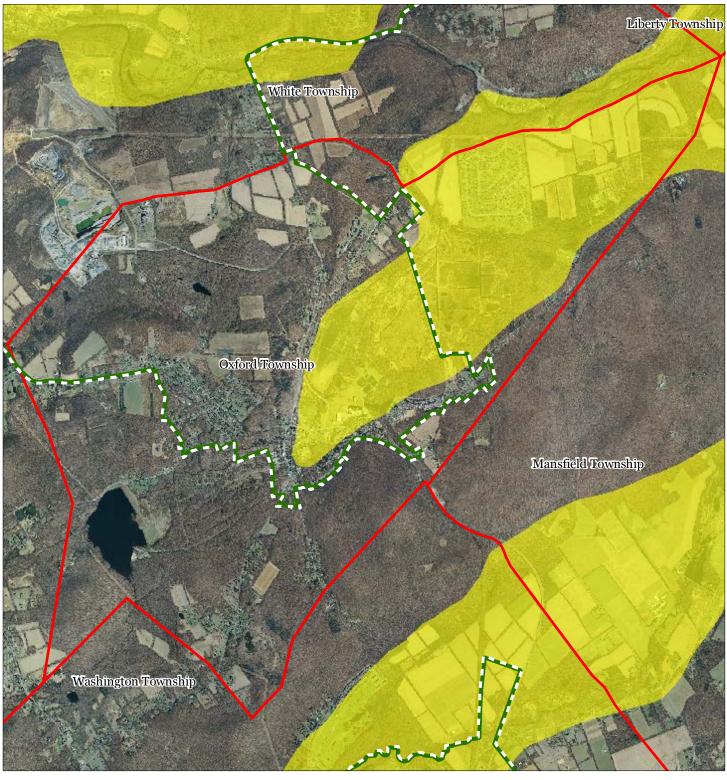




Exhibit C: Carbonate Rock Area



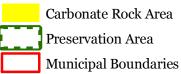






Exhibit D: Lake Management Area

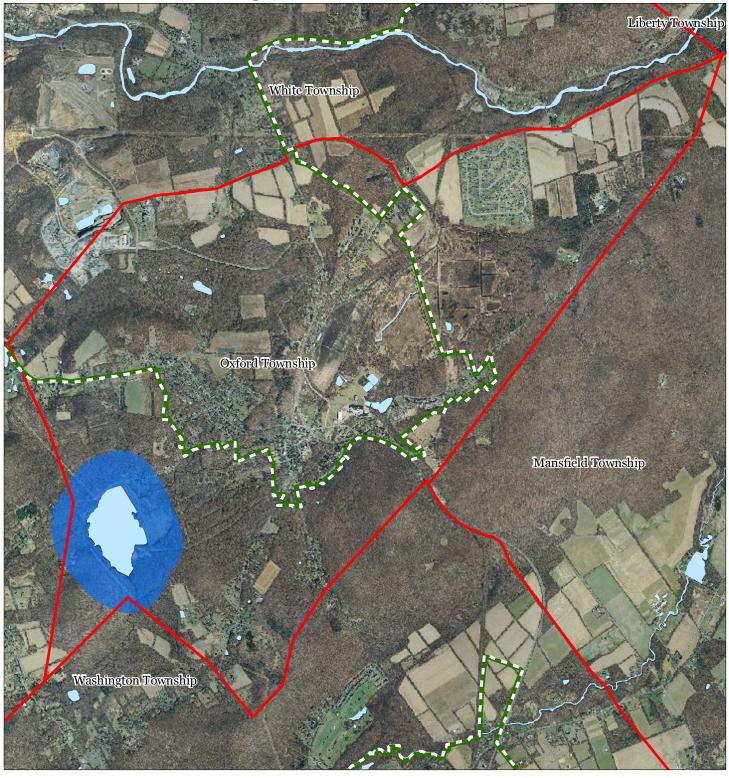
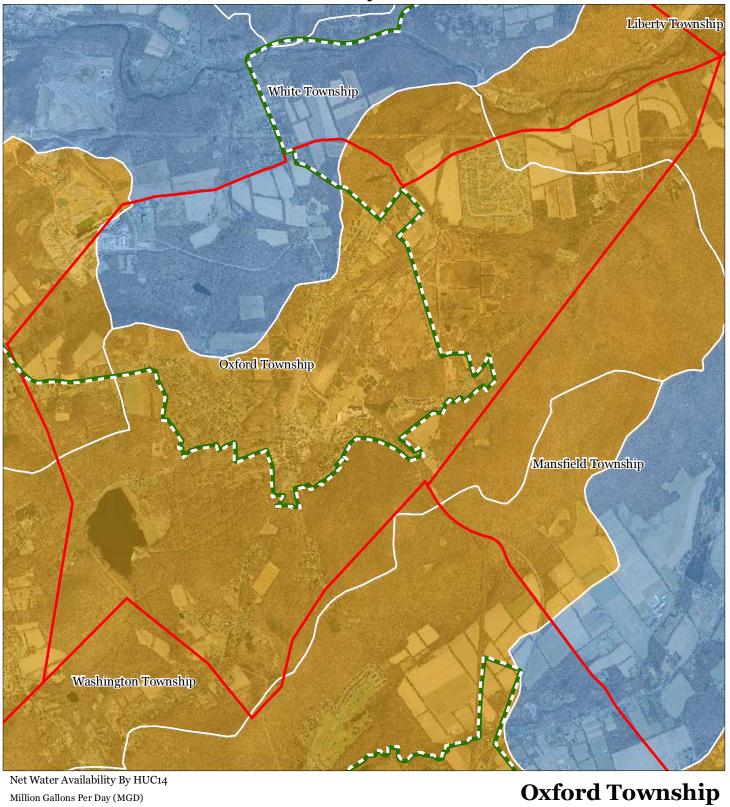


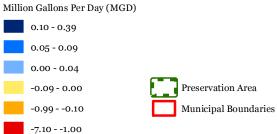






Exhibit E: Net Water Availability







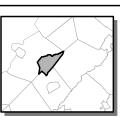
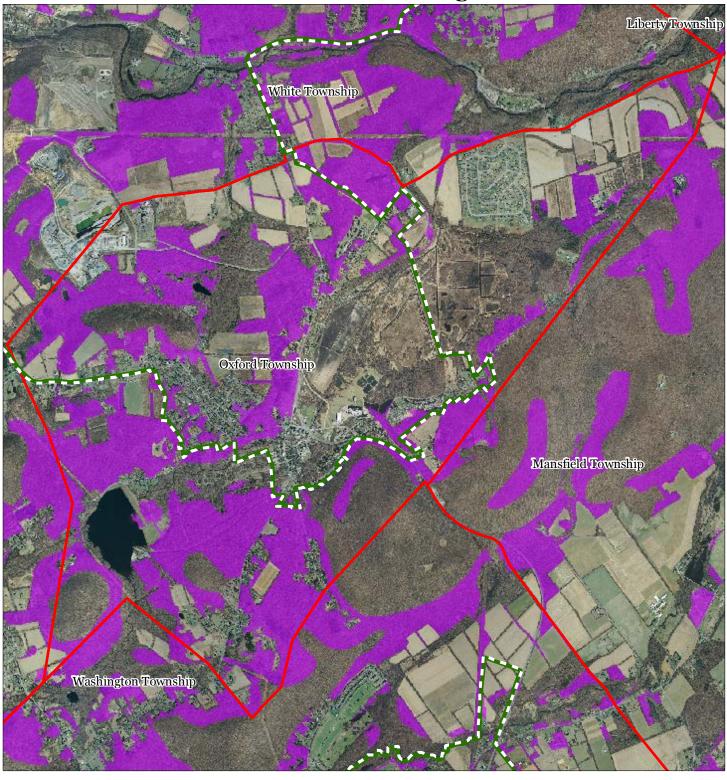




Exhibit F: Prime Ground Water Recharge Areas



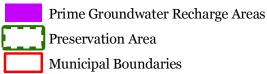
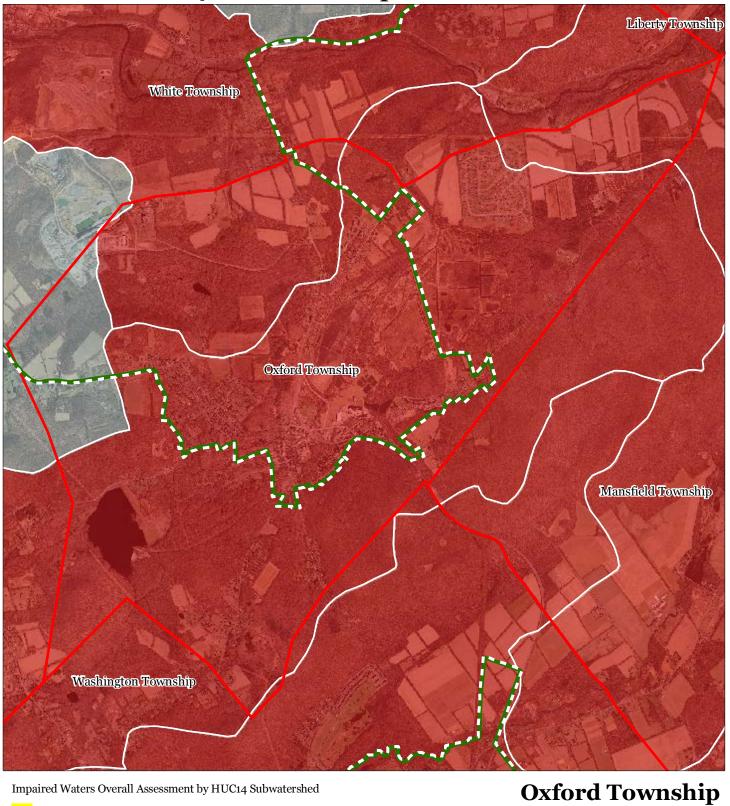






Exhibit & HUC 14s on NJDEP Impaired Waters List



Impaired Waters Overall Assessment by HUC14 Subwatershed

Non Impacted Insufficient Data Available Moderate Water Quality Impaired Preservation Area Municipal Boundaries



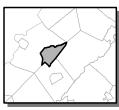
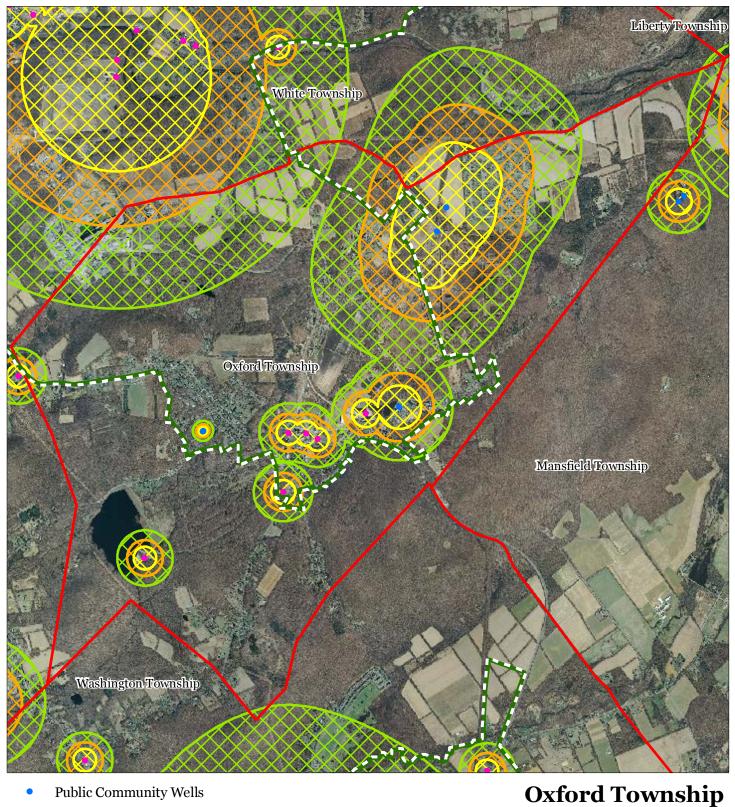




Exhibit T: Wellhead Protection Areas



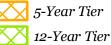
- **Public Community Wells**
- Public Non-Community Wells

Wellhead Protection Areas



2-Year Tier







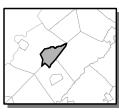




Exhibit I : Public Community Water Systems



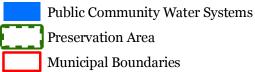
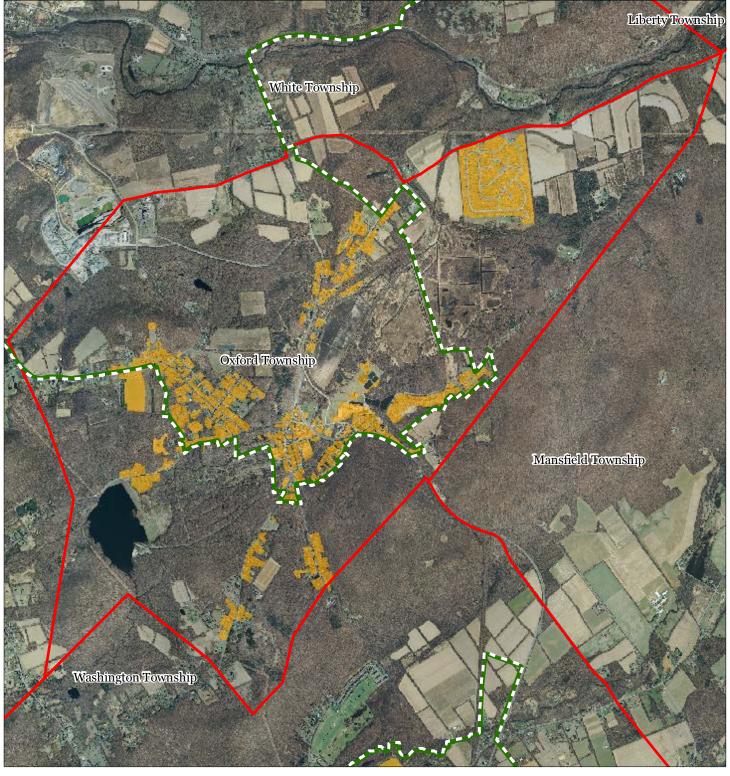






Exhibit J: Highlands Domestic Sewerage Facilities



Highlands Domestic Sewerage Facilities

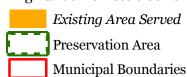






Exhibit L: Highlands Roadway Network



Roadway Network

Interstate Highways

— U.S. Routes

State Routes

— County Routes

Local Routes

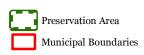






Exhibit M Highlands Transit Network

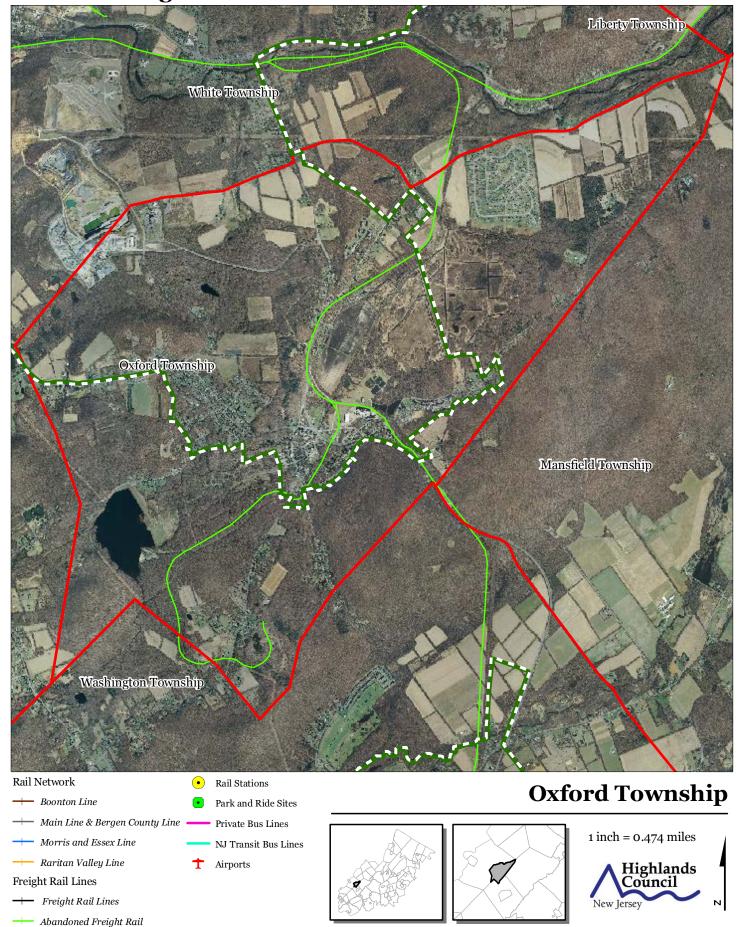


Exhibit N: Preserved Lands

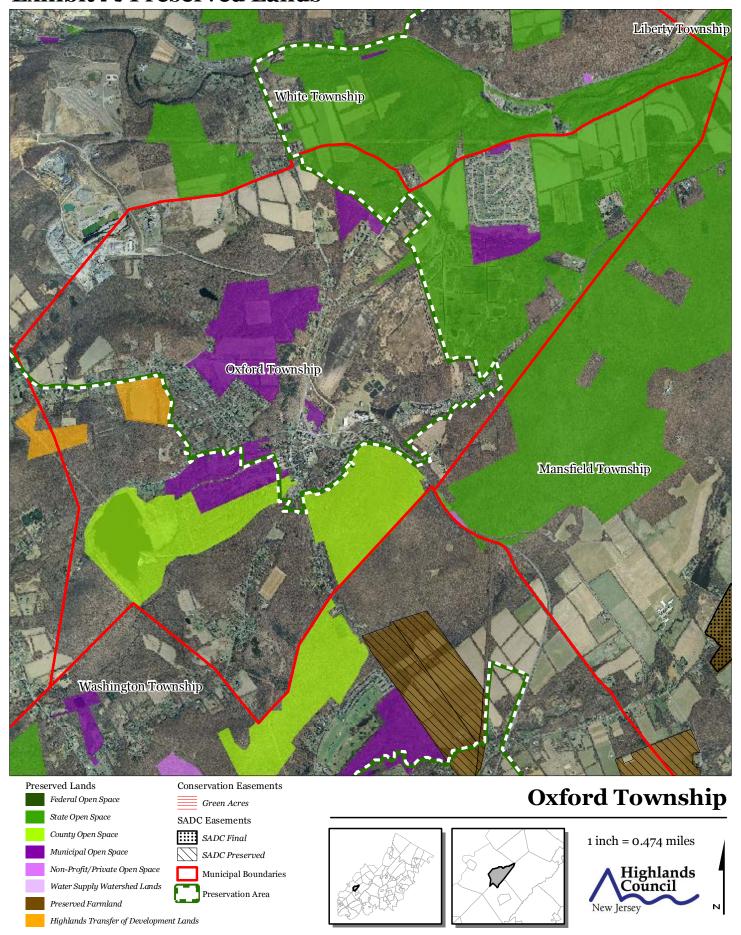


Exhibit 55: Highlands Conservation Priority Areas







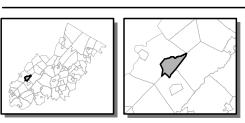




Exhibit 66: Highlands Special Environmental Zone



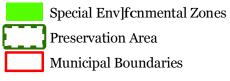
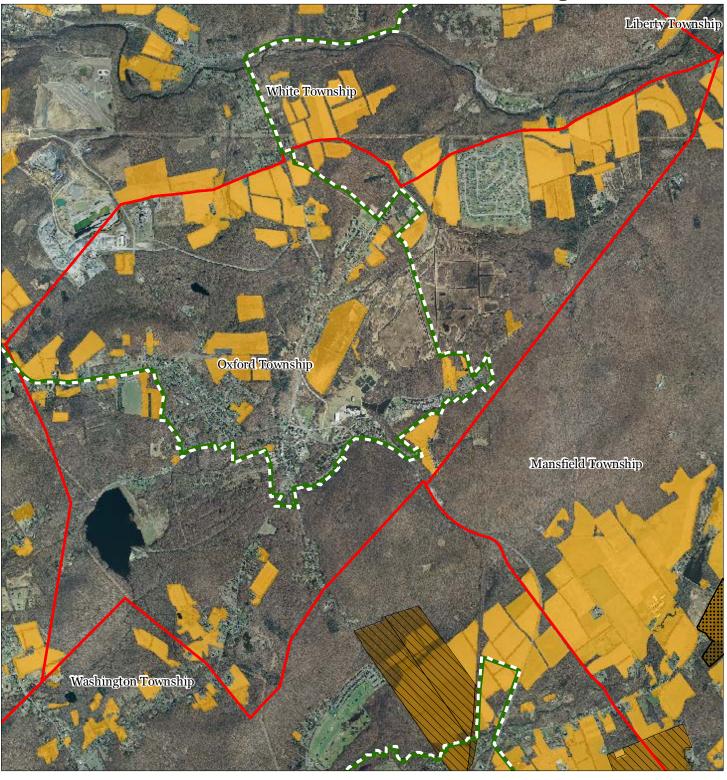






Exhibit 77: Preserved Farms, SADC Easements, All Agricultural Uses



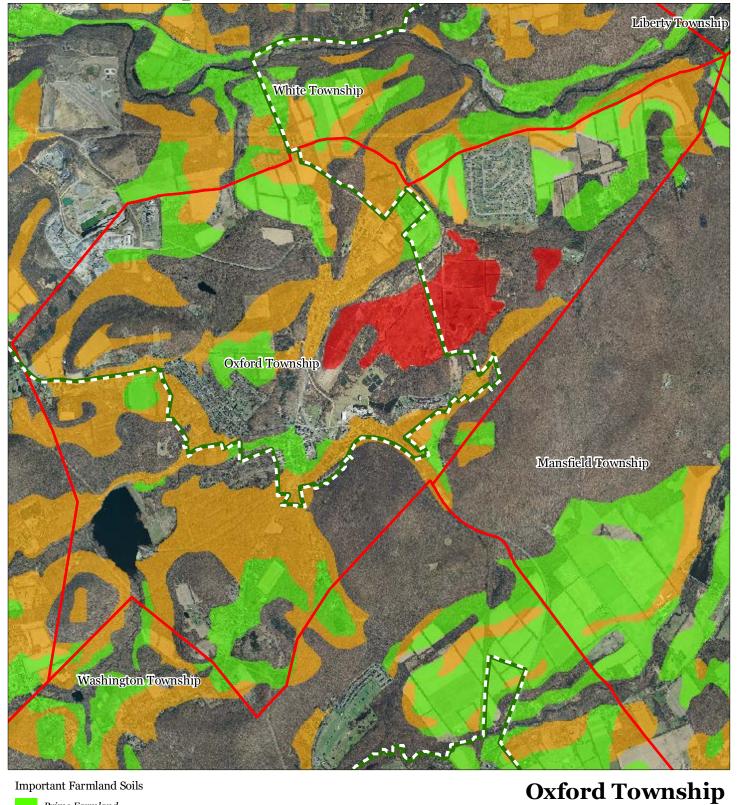


Oxford Township 1 inch = 0.474 miles





Exhibit 88: Important Farmland Soils



Prime Farmland Farmland of Local Importance Farmland of Statewide Importa

Farmland of Statewide Importance

Farmland of Unique Importance

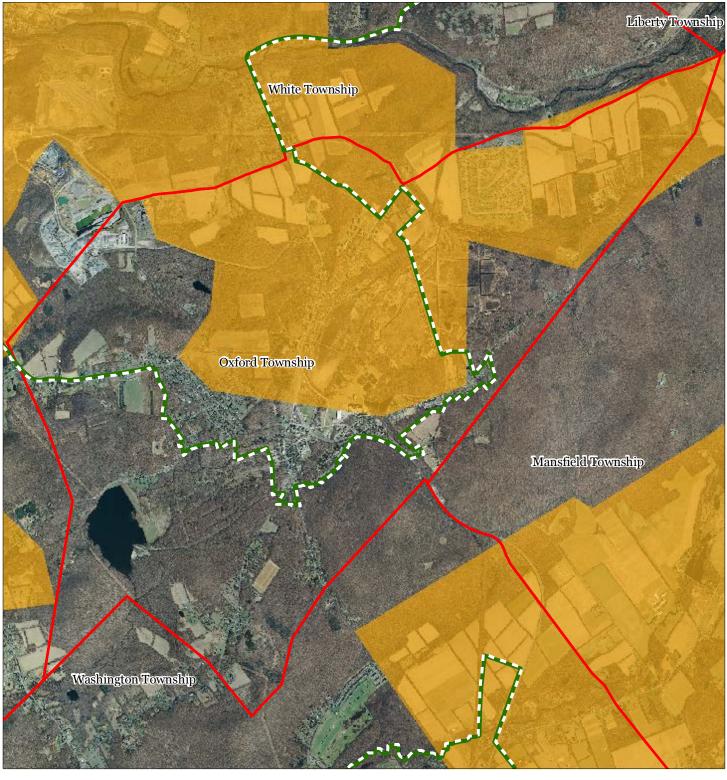
Preservation Area

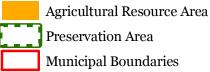
Municipal Boundaries





Exhibit 99: Agricultural Resource Area





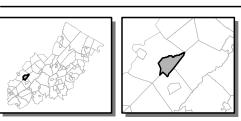
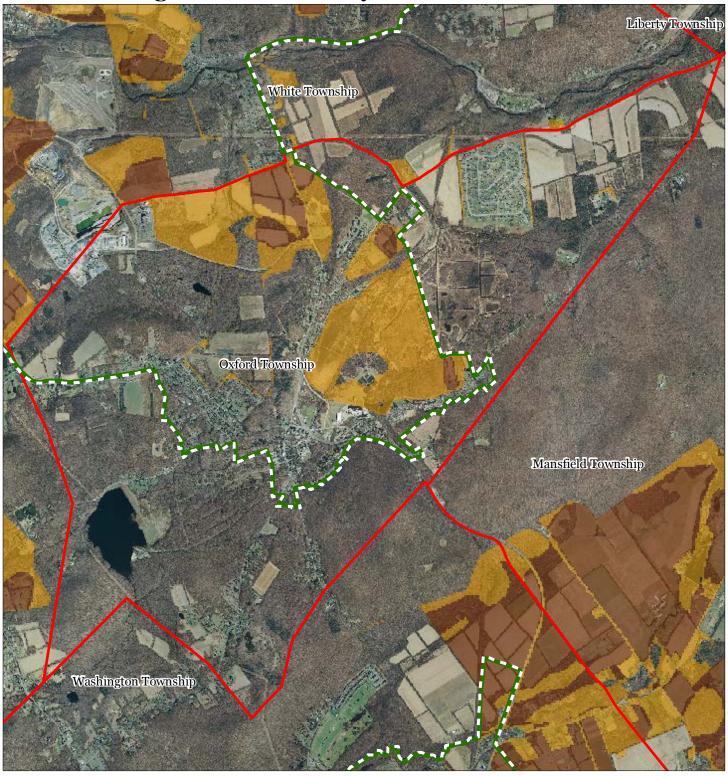




Exhibit::: Agricultural Priority Area



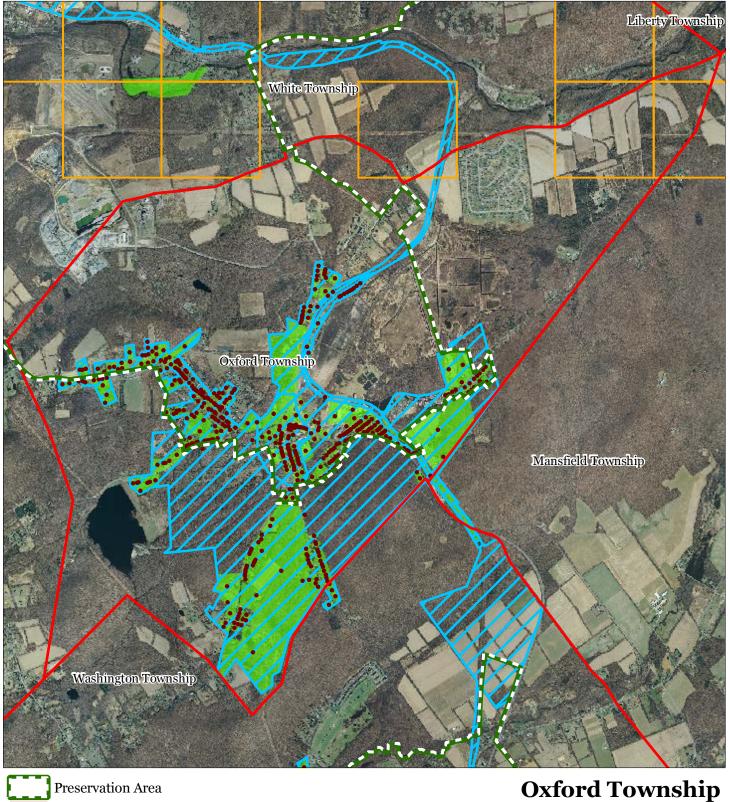




Municipal Boundaries



Exhibit GG: Historic, Cultural, and Archaeological Resources Inventory







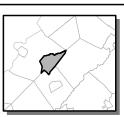




Exhibit < < : Baseline Scenic Resources Inventory



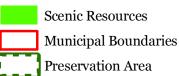
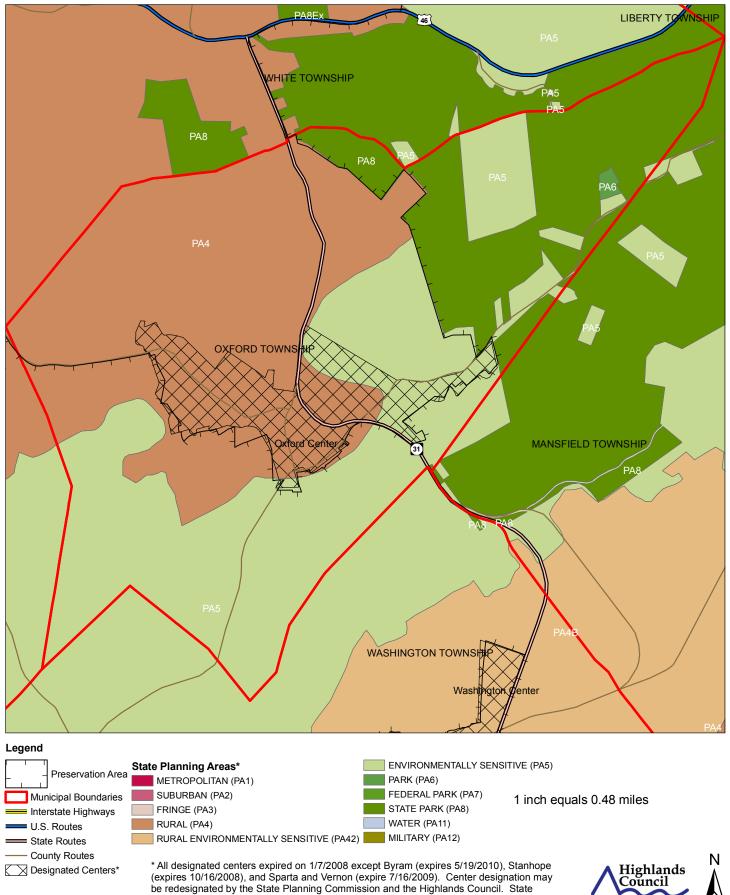






Exhibit II: S8FDPlanning Areas & Designated Centers



Planning Areas are from the State Development and Redevelopment Plan.

