

PHILIP D. MURPHY Governor SHEILA Y. OLIVER Lt. Governor

State of New Jersey

THE PINELANDS COMMISSION PO Box 359 New Lisbon, NJ 08064 (609) 894-7300 www.nj.gov/pinelands



RICHARD PRICKETT Chairman NANCY WITTENBERG Executive Director

General Information: Info@pinelands.nj.gov Application Specific Information: AppInfo@pinelands.nj.gov

MEMORANDUM

To:	CMP Policy & Implementation Committee
-----	---------------------------------------

From: Susan R. Grogan

Date: March 17, 2021

Subject: March 26, 2021 Committee meeting

Enclosed please find the agenda for the Committee's upcoming meeting on March 26, 2021. We have also enclosed the following:

- The minutes from the Committee's February 26, 2021 meeting;
- A draft resolution and report on the Barnegat Township ordinance listed on the agenda;
- A memorandum outlining our recommendations for a new round of land acquisition using the Pinelands Conservation Fund;
- Revised draft CMP amendments related to stormwater management and a memorandum explaining the changes we've incorporated following the February 26, 2021 Committee meeting; and
- A letter received from Mark Demitroff expressing concerns with redevelopment in the Pinelands, along with the Commission staff's new and previous responses.

The Committee meeting will be conducted via teleconference. Specific access information will be provided to all Committee members in a separate email. The public will be able to view and participate in the meeting through the following YouTube link:

https://www.youtube.com/channel/UCBgpC8sbR3Acrjo7ppxs3Uw

/CS15

cc: All Commissioners (agenda only)



PHILIP D. MURPHY Governor SHEILA Y. OLIVER LL Governor

State of New Jersey

THE PINELANDS COMMISSION PO Box 359 New Lisbon, NJ 08064 (609) 894-7300 www.nj.gov/pinelands



RICHARD PRICKETT Chairman NANCY WITTENBERG Executive Director

General Information: Info@pinelands.nj.gov Application Specific Information: AppInfo@pinelands.nj.gov

CMP POLICY & IMPLEMENTATION COMMITTEE MEETING

March 26, 2021 - 9:30 a.m.

Pinelands Commission YouTube link: https://www.youtube.com/channel/UCBgpC8sbR3Acrjo7ppxs3Uw

To Provide Public Comment, Please Dial: 1-929-205-6099 Meeting ID: 833 5477 1666

Agenda

- 1. Call to Order
- 2. Adoption of minutes from the February 26, 2021 CMP Policy & Implementation Committee meeting

3. Executive Director's Reports

Barnegat Township Ordinance 2021-4, amending Chapter 55 (Land Use) by revising and adding conditional uses in the C-N (Neighborhood Commercial) Zone

4. **Pinelands Conservation Fund**

Consideration of priorities and schedule for a new round of land acquisition

5. **Stormwater Management**

Review of revised draft amendments and rule proposal

- 6. Continued discussion of Comprehensive Management Plan application exemptions and procedures (N.J.A.C. 7:50-4.1)
- 7. Public Comment

CMP POLICY & IMPLEMENTATION COMMITTEE MEETING

This meeting was conducted remotely All participants were present via Zoom conference The public could view/comment through Pinelands Commission YouTube link: <u>https://www.youtube.com/channel/UCBgpC8sbR3Acrjo7ppxs3Uw</u> Moeting ID: 822 5477 1666

Meeting ID: 833 5477 1666 February 26, 2021 - 9:30 a.m.

MINUTES

MEMBERS IN ATTENDANCE: Chairman Richard Prickett, Alan Avery, Jerome H. Irick, Ed Lloyd and Mark Lohbauer

MEMBERS ABSENT: Jordan Howell

STAFF PRESENT: Nancy Wittenberg, Stacey P. Roth, Susan R. Grogan, Charles Horner, Ed Wengrowski, Brian Szura, Marci Green, Brad Lanute, Paul Leakan, Ernest Deman, Jessica Lynch, and Betsy Piner.

1. Call to Order

Chairman Prickett called the Comprehensive Management Plan (CMP) Policy and Implementation (P&I) Committee meeting to order at 9:32 a.m. and Ms. Wittenberg identified all staff attending/participating in the meeting,

2. Adoption of minutes from the January 29, 2021 CMP Policy and Implementation Committee meeting

Commissioner Lohbauer moved the adoption of the minutes of the January 29, 2021 Committee meeting. Commissioner Avery seconded the motion. Chairman Prickett requested a revision to the minutes on page 12 to insert that "he agreed with Commissioner Avery" to convene a symposium. With both Commissioners Lohbauer and Avery agreeing to this amendment, all voted in favor of adopting the minutes.

During the course of the meeting, there were issues with garbled voices and some lagging of the presentation. Ms. Lynch said Verizon had notified her at 9:20 a.m. that they were having technical issues. This remains evident in the YouTube recording.

3. Review of draft Comprehensive Management Plan amendments for stormwater management

Ms. Grogan said the draft stormwater amendments presented today are the result of collaboration among several offices with a team including Ed Wengrowski, Brian Szura, Marci Green, Nancy Wittenberg, Stacey Roth, Chuck Horner and herself. She said they had been in close contact with the New Jersey Department of Environmental Protection (NJDEP) and they have been very helpful. She noted that, although the meeting packet had contained draft language, staff was still doing some refining and tweaking but the rules are in a near-finished form that she believed was ready to present to the Committee.

Ms. Green presented a slideshow, assisted by Mr. Leakan (*Attachment A to these minutes and available on the Commission's website at:* <u>https://www.state.nj.us/pinelands/home/presentations/022621%20Stormwater%20presentation.p</u> <u>df</u>).

Ms. Green asked the Committee to recall the presentation staff made last September on how staff planned to implement the stormwater management rules adopted by NJDEP last year. She said the CMP currently incorporates key provisions of NJDEP stormwater rules so staff needed to look closely to see what modifications were needed to ensure that the CMP was not being less restrictive. This process is similar to what the Commission undertook in 2006 after NJDEP had modified its stormwater rules in 2004.

As described on the slides, Ms. Green reviewed the key features of the new NJDEP rules, noting the mandatory use of green infrastructure best management practices as a key new provision. She said the three major policy goals of the Commission will be: to harmonize the NJDEP new stormwater rules in a manner best suited for the Pinelands Area; to minimize the impacts of increased stormwater runoff due to climate change; and to strengthen and enhance stormwater management in the Pinelands Area while establishing reasonable requirements for home builders and developers.

Ms. Green said the proposed rule changes will require stormwater runoff management for minor residential development (\leq 4 units), allow variances and exceptions for developments that can't meet CMP stormwater management on-site and add a specific recharge standard for nitrogen removal.

Ms. Green said most applications in the Pinelands Area are for minor development, which will now be required to retain stormwater onsite through such mechanisms as dry wells and rain gardens. These green infrastructure measures will need to be designed in accordance with the NJDEP Best Management Practices (BMP) Manual, which will be incorporated by reference into the new rules.

Mr. Wengrowski said rooftop runoff is about the cleanest stormwater one can find and it will be recharged through green infrastructure. He said he and Mr. Szura had met with various scientists and engineers, one of whom suggested that dry wells could become traps for reptiles and amphibians. He said now a provision unique to the Pinelands Area will require that dry wells be

designed to prevent such entrapment. He said this was the result of a great interaction with outside experts who expressed a legitimate concern.

Ms. Grogan said by extending the retention of stormwater to minor development, a much larger universe of development applications will be captured. She said staff found that, since January 2010, there were 50 applications for major residential development (\geq 5 units) ranging from five to 777 units received and completed. During that same interval, 767 applications for minor residential development were received and completed, none of which required stormwater management. She noted that while managing stormwater from minor development will be a good thing, it will require a significant amount of work on the part of staff and the municipalities to administer this much larger universe of applications.

Mr. Wengrowski added that this sets the Pinelands Area apart from other parts of the State as NJDEP does not require stormwater management for minor development.

Mr. Szura said one of the challenges in synthesizing the rules is that NJDEP does not regulate stormwater for minor development. Furthermore, NJDEP has a different definition of minor development: the clearing of one acre or the creation of ¼ acre of impervious surface. He said staff struggled with such issues as, for example, a 2 lot subdivision in the Rural Development Area (RDA). He said under NJDEP rules, the first house would be considered minor development but, when a second house is added, likely that would become major development. He said similarly, a single unit in the Forest Area (FA) could easily require an acre of clearing. He said that rather than wrestle with the distinction between NJDEP and Pinelands definitions between minor and major development, staff determined if infiltration is required for <u>all</u> single family dwellings, then it would meet the standards for both agencies.

In response to Commissioner Avery's question as to how much rain is generated by a 10-year, 24-hour storm (the volume of water required to be retained and infiltrated on-site), Mr. Wengrowski said that varies by county but is roughly a 5" storm event.

Commissioner Avery noted that on a 3.2 acre lot in the RDA, retaining that much water should not be much of a problem.

Mr. Wengrowski concurred as it is only the water from the rooftop surface that is being collected.

In response to a question from Chairman Prickett if there is any evaluation of the types of soil on a property during the design of these projects, Mr. Wengrowski said back in 2004 to 2006 when Pinelands staff was developing the model stormwater ordinances, there were specific and rigorous soil testing requirements. He said, in the intervening years, NJDEP has caught up and incorporated into its BMP manual, the type of testing in design and after construction with follow-up testing to confirm. Rather than having two separate standards, the CMP will now rely on the BMP manual.

Ms. Green said the draft proposal has a provision that explains what minor development applicants are required to submit in their applications. This is one of the 'tweaks' that staff is still developing.

In response to questions from Commissioner Irick about runoff rates, Mr. Wengrowski said there are two components to runoff volume. He said there is the volume that is required to remain onsite and, for flood control purposes, the volume that cannot leave the site at a rate that exceeds the pre-development rate. Mr. Szura added that for minor development, the calculations do not mean much for a small property but the addition of the required green infrastructure will result in a reduction of offsite runoff.

Commissioner Irick said he agreed.

Ms. Green said the new standard for minor non-residential development will apply to development that results in an increase of more than 1,000 square-feet of regulated motor vehicle surfaces and requires infiltration and recharge onsite.

Mr. Wengrowski this applies to parking lots and cartways because it is known that vehicles leak chemicals and these pollutants tend to bind with soil. He said the total suspended solids must be captured and removed to prevent the pollutants from entering groundwater. He said this rule relates to a lower storm event, the water quality design storm, which is a 1-1/4" storm over a 24 hour period. He said in a heavy downpour, much of the suspended solids is swept away in the first 1" of rainfall. That is the water that is most polluted and is to be captured and contained.

Mr. Szura said this definition is in the current NJDEP rules and is a good distinction between other impervious surfaces. He said the CMP will adopt this definition by reference.

Ms. Green said the NJDEP rules require the removal of nitrogen to the maximum extent practicable but the CMP will set an actual standard by requiring a minimum of 65% removal of the total nitrogen load from turf and managed vegetative areas. She said this is likely to be another area of the proposal where the language will have some refinements.

Mr. Wengrowski said nitrogen has been the major pollutant of concern going back to the studies by the consultants who assisted in the development of the CMP. He said this is why the Commission has the alternate design septic system program, which also requires 65% nitrogen reduction in septic effluent. To achieve that 65% reduction in stormwater will take some effort. He said NJDEP has identified only one BMP capable of reducing nitrogen to that level but, by combining two BMPs in series, such as directing stormwater across a vegetative swale and then into an infiltration basin, 65% nitrogen removal is attainable. He said this is an improvement over the current "maximum extent practicable" language in the CMP.

In response to Commissioner Lohbauer's question, Mr. Wengrowski confirmed that lawn and garden fertilizers were the primary sources of nitrogen in stormwater.

In response to Commissioner Avery's question, Ms. Grogan said this requirement applies only to major development.

Mr. Wengrowski added that the Committee might recall that the stormwater from minor residential development deals with that coming from rooftops.

Ms. Green said currently the CMP has provisions for the Commission to grant exceptions to projects that cannot meet stormwater requirements onsite. She said the new NJDEP stormwater rules provide more detail and staff is proposing adoption of these provisions for offsite mitigation with some modifications. She said while NJDEP allows mitigation within the same HUC-14 watershed, these proposed rules will expand that to allow it within the same HUC-11 watershed as the proposed development if there are no sites within the HUC-14. The current draft rules indicate that the mitigation must occur within the Pinelands Area and within the same municipality. However staff wants the Committee to consider mitigation within the same watershed, even if it is outside the municipal boundary of the project.

Mr. Szura said the CMP currently allows granting of an exception with mitigation, but there is little specificity to provide guidance to staff. The new NJDEP stormwater rules provide a lot of help by requiring the mitigation project be selected and approved prior to the approval of the development project and that the mitigation project be built before or concurrently with the development project. He said staff feels that there may be a benefit to allowing a project in a municipality that shares a common stream with an adjacent municipality to provide mitigation in that second municipality if there is a more worthy mitigation project to be addressed. It might be difficult and would require the cooperation and approval of both municipalities but it could be done.

Mr. Wengrowski provided an example of a public development project (athletic fields) for which the clay soils prevented groundwater recharge onsite. He said he and Mr. Szura identified some other areas of the municipality with pre-Pinelands development where flooding and discharge to wetlands were occurring. He said mitigation for the development project could have been offset by creating an infiltration system to resolve the flooding issues in a different area of the municipality.

In response to Commissioner Irick's statement that maybe the project should not have been allowed to proceed due to the soils, Mr. Wengrowski said that under the CMP, it could not have gone forward had they been unable to find a suitable mitigation project, and, in fact, the project was never completed.

Commissioner Irick said he was not in favor of allowing mitigation projects outside the municipality.

Commissioner Lohbauer said it was more important to make sure the stormwater is discharged into the same watershed. He stated that he was concerned that concentrating stormwater in one area might create a problem for wetlands elsewhere.

Mr. Szura said no project would be permitted that would increase the rate of runoff or discharge to wetlands. Staff saw this as a possible means to remedy a pre-existing condition that would result in a better outcome for wetlands.

In response to Commissioner Lohbauer's concern that the language be clear that the offsite mitigation must meet CMP criteria, Ms. Grogan said staff will carefully review that section.

In response to Ms. Grogan's question if he knew the number of projects for which offsite mitigation projects had been approved since 2006 (when the CMP was amended to permit offsite mitigation projects), Mr. Szura said perhaps a handful as typically the issues are resolved onsite.

Ms. Grogan said primarily it is the expansion of existing or pre-existing development that requires offsite mitigation, not new projects.

Mr. Szura provided an example of the development of a parking lot at a transit stop in Egg Harbor City where, as an offset, they proposed removing some sections of impervious surface that was discharging directly to wetlands.

Ms. Grogan reminded the Commission that such public development applications would come directly before the Commission to review and be satisfied that all the standards were met.

In response to Commissioner Lloyd's question as to what criteria a developer would need to use to prove that the mitigation could not be met onsite, Mr. Horner said typically roads and bridges are physically constrained and stormwater cannot be contained onsite, usually because the entity does not own the land outside the right of way or there are development or wetlands at the edge of the paved area or a seasonal high water table issue.

Mr. Szura said NJDEP regulations state that if it is technically impractical to meet the standards onsite due to engineering, environmental or safety concerns, then offsite mitigation is permitted. But, he added, Commission staff is experienced enough that it will not allow offsite mitigation when the standards can be met onsite.

Commissioner Avery said he didn't think it mattered if the offset were in the same municipality as long as it was within the same watershed, and Commissioner Lohbauer concurred.

Ms. Grogan said as long as the offset is within the Pinelands Area and within the same watershed, she felt the municipal boundary should not be as important, particularly for public development projects that often involve counties. She said she agreed that the municipal limitation should be removed from the proposed rules.

Ms. Green said a municipal variance providing for offsite mitigation cannot allow any decrease in the volume of stormwater required to be infiltrated. She said this is more stringent than what NJDEP requires.

In response to comments by Commissioner Lohbauer who referenced the presentation before the Land Use, Climate Impacts and Sustainability (LUCIS) Committee by NJDEP Assistant Commissioner Mazzei regarding increased future rainfall (<u>https://www.state.nj.us/pinelands/home/presentations/100720_LUCIS%20presentation.pdf</u>), Mr. Wengrowski said a joint study between NJDEP and Rutgers and Cornell universities will update projected rainfall and will be incorporated into the NJDEP Manual, so will automatically be reflected in the Commission's rules by reference.

Ms. Green said the Commission can grant exceptions for public linear projects, e.g. roads, if the application meets certain conditions.

Mr. Wengrowski read the relevant excerpt from the NJDEP manual, highlighting the need to condemn existing structures upstream in order to receive this exception.

Ms. Green said one additional change to the draft rules is that the requirement for post construction testing to show that the stormwater measures were functioning as designed will not apply to minor residential development.

Ms. Green closed by summarizing how the CMP will exceed NJDEP standards. She said although currently the CMP is more stringent, including requiring infiltration of the 10-year storm rather than the NJDEP 100-year storm, there are additional protections that will be incorporated. She said the anticipated schedule would result in adoption of the amendments in October 2021.

Ms. Grogan noted that, if during the public comment period the Commission were to receive a lot of comment, as had NJDEP, there could be a delay while staff evaluates and responds to such comment. Also, she said the Pinelands municipalities will need to adopt implementing ordinances, as they are currently for their non-Pinelands areas to meet NJDEP requirements. She said, in the interim, it will be confusing for officials and developers to deal with two sets of rules. She hoped to shorten the time between the NJDEP rules, effective March 2, 2021, and the effective date of the Commission's rules as much as possible

In response to Commissioner Avery's question as to how much land was being taken away from development to accommodate these stormwater measures, Mr. Wengrowski said he had never been involved with that type of analysis.

In response to Commissioner Lohbauer's question if Commissioner Avery were anticipating opposition from developers to these new rules, Commissioner Avery said the development potential in the RGA is tied to affordable housing and the PDC program. He said he had no

concerns with the stormwater rules but wanted to raise this issue such as the required safety ledge that reduces the storage capacity of basins, thus requiring their areas to be larger.

Commissioner Irick said the area for development will be significantly reduced by green infrastructure.

Mr. Szura said the safety ledge has always been a NJDEP requirement. He said adding dry wells for minor development will not reduce the overall development area. The NJDEP is requiring multiple smaller basins throughout the site, something that is already in the CMP. He said there is no change to the 10-year stormwater volume requirement.

Mr. Wengrowski said a creative designer who incorporates green infrastructure can use permeable pavement to reduce the amount of water directed to a basin and similarly, a rain garden could serve as an aesthetic feature while serving to collect stormwater, potentially reducing basin size.

Commissioner Avery asked if NJDEP would undergo a formal, public process before changing its rules as the result of the collaborative rainfall study. Ms. Grogan said staff would discuss that question with NJDEP. Furthermore, she said she would also check with NJDEP to see if there were issues related to stormwater management for agricultural structures.

In response to Commissioner Lohbauer's questions about the need to regulate fertilizer, Mr. Wengrowski said commercial fertilizers are now required to contain an organic nitrogen component that is slow release compared with synthetic nitrogen. He said also there are seasonal application limitations. He said the 65% nitrogen reduction might receive some pushback from developers but staff will be prepared to address that during the public comment period. Mr. Wengrowski said he would make the link to the NJDEP BMP manual available.

Chairman Prickett thanked staff for the development of these rules.

4. Overview of redevelopment in the Pinelands Area

Ms. Wittenberg said Commissioner Irick has raised the issue of redevelopment several times and staff is responding with this presentation today.

Mr. Lanute made a presentation (*Attachment B to these minutes and available on the Commission's website at*

https://www.nj.gov/pinelands/home/presentations/Redevelopment%20in%20the%20Pinelands_final.pdf.

As detailed on the slides, Mr. Lanute said, under the Local Redevelopment and Housing Law, redevelopment is a tool municipalities can use "to rebuild or restore an area in a measurable state of decline, disinvestment or abandonment." He provided an overview of the redevelopment process in New Jersey and discussed the various criteria for determining areas of rehabilitation

and redevelopment, the required provisions of a redevelopment plan and the financial tools to incentivize private investment in redevelopment to make projects viable.

Mr. Lanute then discussed redevelopment in the Pinelands and the Commission's role. He said while some municipalities consult the Commission when they initiate the redevelopment process, others do not notify the Commission until well into the process or even after adoption of a redevelopment plan. He said since 2003, municipalities have been required to submit their redevelopment designations to the Department of Community Affairs (DCA), which, in turn, notifies the Commission. If a municipality then proceeds to adopt a redevelopment plan, it must be submitted directly to the Commission for review and certification. The Commission also reviews any development applications within that redevelopment area. He said redevelopment plans, like all municipal ordinances, must be compliant with the CMP.

Mr. Lanute said the Commission has approved 56 redevelopment plans, predominantly in the RGA and Pinelands Town management area. He noted that roughly 20 of these plans were subsequently amended, often due to sunset clauses, or, after a period of stagnation, to meet the needs of a new redeveloper with different ideas from what had been originally envisioned. Mr. Lanute provided a summary of four such plans.

Mr. Lanute summarized CMP standards for the RGA and reviewed two redevelopment plans previously certified by the Commission in the RGA.

He said the Pemberton Township Browns Mills Town Center Redevelopment Plan, as certified by the Commission in 2018, was a revision to the original 1995 Redevelopment Plan. He said DCA worked actively with Pemberton in developing this plan for an area with existing development and a variety of uses. He said the 2018 amendment maintained the existing redevelopment area boundary but adopted a new simplified zoning plan.

Mr. Lanute said the Hamilton Township Landfill Redevelopment Plan was for a single lot in the Township's Industrial Business Park zone where solar facilities were added as a principal use in this zone. He said the goal was to install a solar facility once the landfill was capped. Although this plan was approved in 2010, there has been no progress towards that goal.

Mr. Lanute then reviewed CMP standards for Pinelands Towns and reviewed two certified redevelopment plans.

Mr. Lanute said the Borough of Wrightstown Redevelopment Plan 2020 Amendment encompasses most of the Borough. He said the Borough was working with a developer who had a very specific plan in mind with some 400 residential units, up to 20,000 square-feet of commercial development and a variety of housing types.

Finally, Mr. Lanute described the Manchester Township 2121 Lake Road Redevelopment Plan and noted that this redevelopment plan added mini warehouses and self-storage units to the permitted uses in the Whiting Town Office Professional Zone to effectuate the development of a vacant 6.23 acre lot. Mr. Lanute noted how rapidly this had occurred with the designation as an area in need of redevelopment in January 2020, the adoption of the redevelopment plan in September 2020 and a certificate of filing issued for construction in December 2020.

Commissioner Irick said his concern was that certain redevelopment plans erode the CMP and its relation to the number of permitted residential units. He asked if there is a maximum number of units permitted in a redevelopment plan.

Ms. Grogan responded that the CMP prescribes minimum base densities (3.5 units per acre) and requires that municipalities provide for at least 50% bonus density (5.25 units per acre). The RGA is where the CMP directs and encourages residential development. She said redevelopment plans have proven to be a critical tool used by municipalities in accommodating affordable housing and implementing their affordable housing settlement agreements. The CMP encourages and targets the RGA for development, and usually the increased densities are not for a municipality's entire RGA but rather for smaller discrete areas for specific projects.

In response to Commissioner Irick's question if the Commission should consider imposing a maximum density, Ms. Grogan said she did not feel that is necessary. She said the Commission's Housing Task Force concluded that low-density single family dwellings lead to sprawl. She said to promote the efficient use of land, the Commission needs to be supportive of higher density, mixed-use development in appropriate locations. She reminded the Commission that development in the RGA is what supports the PDC program. She said allowing higher density development in the RGA will ultimately decrease pressure to expand the RGA into the Rural Development and Forest Area. She said she did not see a reason to establish a maximum cap on density or units in redevelopment plans.

Commissioner Irick said he understood the need to conserve resources but he was concerned with development at 20 units per acre.

Ms. Grogan said yes, that is a high number but, for example, that density in Monroe (*the St. Mary's Redevelopment Plan*) will be accommodated by one or two apartment buildings on a four acre property. She said that is quite different from 20 units per acre on a 100 acre property or throughout an entire municipal RGA. She said staff does consider permitted density when evaluating proposals, along with environmental constraints, infrastructure available and the accommodation of opportunities for the use of PDCs.

Commissioner Lohbauer said there are practical upper limits such as water and sewer allocations.

Ms. Grogan said all CMP standards must be met by any proposed development or redevelopment. Also, Pinelands municipalities frequently add additional standards, such as heights of buildings and compatibility with the surrounding area.

Commissioner Avery said most high-density projects allow the municipalities to meet their constitutionally required obligations to provide affordable housing.

Ms. Grogan concurred and said within the last 10 years, many of the rezoning proposals and redevelopment plans submitted to the Commission have been prompted by municipal affordable housing obligations. Municipalities are increasingly zoning for mixed-use development and apartments. She said 20 years ago, Pinelands municipalities objected to anything but single family dwellings. She said this has been great news for the PDC program as the obligation for PDCs can be built into the new ordinances. She said the price of PDCs is rapidly rising in response to increased demand.

Commissioner Lohbauer said he agreed with Commissioner Irick's concerns and said this discussion should remind the Committee of the need to re-evaluate water use in the Pinelands.

Ms. Grogan said the Kirkwood-Cohansey water supply rules will likely be the next CMP amendment as the Commission deals with water supply and conservation measures.

Ms. Grogan said the Committee will continue to have the opportunity to review and discuss density issues as additional redevelopment plans and ordinances come before it for review.

Commissioner Avery said he saw rehabilitation and redevelopment plans as additional tools the municipalities can use to meet their goals. He cited the abandoned shopping center on County Route 530 in Browns Mills, noting that he'd prefer to see that area built up rather than expanding commercial development to a pristine area of Pemberton Township. He said he did not want to see any changes to what a municipality is permitted.

Ms. Grogan concluded the discussion by reminding the Committee that all redevelopment plans must be consistent with CMP land use environmental standards and all development or redevelopment that occurs in redevelopment areas must be consistent with the CMP.

5. Discussion of committee framework for review of agricultural issues

Chairman Prickett said he had suggested this agenda item at the Commission meeting. He wanted to create an avenue for discussion of any agricultural issues that come before the Commission, perhaps through the CMP P&I Committee or the LUCIS Committee.

Commissioner Lohbauer said he was interested in the concept but would like to know more about how this was expected to work. For instance, would the Committee be looking at development applications if they included an agricultural component?

Chairman Prickett said although he felt there were not enough items to reconvene the Agriculture Committee, he wanted its members to weigh in on any issues that might be under the Commission's radar. He said he would consult with those Committee members further. Ms. Grogan noted that when the agenda for this meeting was released, State Agricultural Development Committee (SADC) staff offered to help with such discussions and serve as a resource.

6. Public Comment

Ms. Rhyan Grech, with the Pinelands Preservation Alliance (PPA), commended staff on the stormwater rule development and presentation. She said when incorporating green infrastructure into the design, developers should not be clearing trees and replacing them with rain gardens, that they should be required to landscape with native plants and there should be a bonding requirement to guarantee that the systems will function in the future. She asked if an offset is required when an exception is granted for public linear projects. Also, she asked if public linear development included pipelines and if the NJDEP/Cornell/Rutgers rainfall study will address Pinelands conditions specifically. She said she agreed with Commissioner Irick's statement that a project that cannot meet stormwater requirements onsite should not be built, but, if there is an inter-municipal agreement, the mitigation should occur within the same HUC-14, not expanded to include the HUC-11. Finally, she asked if the protection afforded wildlife from entrapment in dry wells on minor development projects was applicable to dry wells everywhere.

Chairman Prickett said following the Committee's discussion of exemptions at its January 29, 2021 meeting, he had asked Commissioners and the public to submit their suggestions to Ms. Wittenberg. He said Commissioner Lohbauer was interested in horizontal directional drilling (HDD) and he, himself, was interested in bentonite (*the drilling mud used in HDD*) and has learned that it can contain lead and has a pH of 9. He asked how that could be compatible with Pinelands soils that have a pH of only 5. He said similarly, Commissioner Avery was interested in the inadvertent return rate of 50%.

Commissioner Irick said he has reviewed several technical papers on HDD and concluded that he didn't know enough about the process. He said due to concerns with fluid pressure, the soils need to be tested before HDD is performed. He said the Commission needs a hydrogeologist to provide more information.

At 12:28 p.m., Chairman Prickett closed public comment and thanked Ms. Lynch for dealing with the technical issues today.

Chairman Lohbauer thanked staff for the exemplary work on the stormwater rules.

Commissioner Avery said that the Commission needs to be cautious about not overburdening staff. He said commissioners need to be mindful of the thoroughness with which staff addresses various topics such as the two excellent presentations today. He said it was important that the Commission not slow the process of moving forward with the stormwater and Kirkwood-Cohansey amendments.

Commissioner Lohbauer moved the adjournment of the meeting at 12:31 p.m. Commissioner Avery seconded the motion and all voted in the affirmative.

Certified as true and correct

Pier March 12, 2021

Betsy Piner Principal Planning Assistant

Stormwater management in the Pinelands Area

Rule Proposal



DEP recently amended its stormwater rules, effective March 2021

- Mandatory use of Green Infrastructure BMPs to manage stormwater close to
- Treat stormwater runoff through infiltration into the subsoil
- Treat stormwater through filtration by vegetation or soil
- Store stormwater runoff for reuse
- Create hydrologically functional landscapes to maintain or reproduce the natural hydrologic cycle for the developed area

Policy Goals

- Harmonize CMP stormwater provisions with DEP's new stormwater management rule in a manner best suited for the Pinelands Area
- Minimize impacts of increased stormwater runoff due to climate change
- Strengthen and enhance stormwater management in the Pinelands Area while establishing reasonable requirements for home builders and * while estab developers

Overview of proposed rule changes

- Require stormwater management for minor residential development and some minor non-residential development
- Allow variances and exceptions for developments that can't meet CMP stormwater management on-site
- * Add specific recharge standard for nitrogen removal

Minor residential development

Stormwater generated from the roof of a house will be retained and infiltrated onsite through one
or more green infrastructure (GI) BMPs, including rain gardens and dry wells.

Per all advant howingsmants, as defined at H.J.A.C. 1760 Z.U., that instaines the constrainties advines of firms describing cache, the meaning generated from the total need area of the disading(d) by a 10-year, 74-hour steers shall be examined and infiliated as follows:

(A) Installation of one or more of the full-wring grace: Infinistrature accurrence management mestatrass designed in accordances with the New Janese Parameterization and the Management Prodifies (NMP) Manaa Las defauid In NJ, AL, N. (2019), and any other statistical performance accurrence of the Management Prodifies (NMP) Manaa Las defauid In NJ, AL, 2019, Instrumental activity professiona accurrence of the Management Prodifies (NMP) Manaa Las defauid In NJ, AL, 2019, Instrumental Activity professiona accurrence of the Management Prodifies (NMP) (NMP) Registion Management Prodifies Instrumental Instrumentation (NMP) Management Prod (NMP) Registion (NMP) Registion (NMP) (NMP) (NMP) (NMP) (NMP) (NMP) Registion (NMP) (NMP)

- (1) Day wella, designation as portrain nonseave by neighbolism and register; (2) Periodesa gammania deplacement; (20) Resolt Basils backwardstation approximation from particular strain generators; and (20) Other genera informations transmiss likel satisfies the generatorstate readings: seguitarization of [add/bbl] deforms.

Minor non-residential development

Stormwater generated on motor vehicle surfaces will be infiltrated and recharged onsite to reduce pollutants for development that results in an increase of 1,000 square feet of regulated motor vehicle surface.

(A) If the proposed development will result in an increase of 1,000 square feet (A) It me projects coveropinch win result in an increase of 1,000 square rect or more of regulated motor which surfaces as defined at N.J.A.C. 7:8-1.2, the stormwater runoff quality standards contained in N.J.A.C. 7:8-5.5 shall apply. The water quality design storm volume generated from these surfaces shall be recharged onsite; and

Stricter recharge standard for nitrogen removal

Require reduction of total nitrogen load in stormwater runoff by a minimum of 65% from new development site, including turf and managed vegetated areas.

(5) Stormwater management measures shall also be designed to achieve a minimum of 65% (5) Stornwater management measures shall also be designed to achieve a minimum of 65% reduction of the pose-construction total nitrogen load from the developed site, including turf and all managed vegetated areas, in stornwater runoff generated from the water quality design of the site shall include green infrastructure in accordance with the BMP Manual and shall optimize nutrient removal. The minimum 65% total introgen enduction may be achieved by using a singular stormwater management measures in series.

Off-site mitigation

If stormwater management requirements cannot be met on-site, applicants may request:

- > a municipal variance (for private development) or
- A an exception from the Commission (for public non-linear development) to implement stormwater measures off-site.

Adopt DEP's provisions for off-site mitigation, with modifications

(continued)

Off-site mitigation (Municipal variance)

If standards can be met onsite, variance could <u>not</u> be granted.

Off-site stormwater management measures (mitigation) have to be located in Pinelands Area, same municipality, and same HUC-14 or HUC-11 watershed area as the development.

(A) All mitigation projects shall be located in the Pinelands Area and in the same municipality and HUC 14 as the parcel proposed for development. If the applicant demonstrates that no such mitigation project is available, the municipality may approve a variance that provides for mitigation within the same HUC 11 as the parcel proposed for development, provided the mitigation project is located in the Pinelands Area and in the same municipality as the parcel proposed for development.



• there can be no decrease in total volume of stormwater required to be infiltrated

(C) Any variance from the on-site recharge standards set forth at (a)6iv above (c) in the term of the construction of the con

Off-site mitigation (Exceptions)

Commission can grant exceptions for public linear projects (e.g., roads) that can't meet stormwater standards on-site

- adopt DEP rule that allows waiver of stormwater management requirements for certain public linear projects, like the enlargement of an existing public road, if the application meets certain conditi
 - (2) For applications submitted pursuant to N.J.A.C. 7:50-4.51 through 4.60, the Commission may grant an exception from the on-site design and performance standards for stormwater management set forth herein, provided that:
 - (A) Exceptions granted for the enlargement of an existing public roadway or railroad or the construction or enlargement of a public pedestrian access shall be consister with N.J.A.C. 7:8-5.2(e), as amended; and

CMP will exceed DEP standards

Proposed additions:

Require stormwater management for more development: all minor residential development and some minor non-residential development


In most cases, these changes will result in a much larger amount of stormwater being

- retained and infiltrated than DEP stormwater rule require More stringent conditions for off-site recharge of stormwater More stringent recharge standard for nitrogen removal

Current CMP:

- More stringent recharge requirement
- Prohibition on discharging stormwater to wetlands/streams Special treatment of runoff from high pollutant areas Emphasis on soil testing and as-built certification

April 2021 Commission reviews and authorizes rule proposal April 2021 Rule proposal filed with Office of Administrative Law May 2021 Rule proposal published in New Jersey Register June 2021 Public hearing July 2021 End of 60-day comment period August 2021 P&I Committee reviews rule adoption September 2021 Commission reviews public comment and adopts rules September 2021 Adoption notice filed with Office of Administrative Law		Next steps
May 2021 Rule proposal published in New Jersey Register June 2021 Public hearing July 2021 End of 60-day comment period August 2021 P&I Committee reviews rule adoption September 2021 Commission reviews public comment and adopts rules September 2021 Adoption notice filed with Office of Administrative Law	April 2021	Commission reviews and authorizes rule proposal
June 2021 Public hearing July 2021 End of 60-day comment period August 2021 P8I Committee reviews rule adoption September 2021 Commission reviews public comment and adopts rules September 2021 Adoption notice filed with Office of Administrative Law	April 2021	Rule proposal filed with Office of Administrative Law
July 2021 End of 60-day comment period August 2021 P8I Committee reviews rule adoption September 2021 Commission reviews public comment and adopts rules September 2021 Adoption notice filed with Office of Administrative Law	May 2021	Rule proposal published in New Jersey Register
August 2021 P&I Committee reviews rule adoption September 2021 Commission reviews public comment and adopts rules September 2021 Adoption notice filed with Office of Administrative Law	June 2021	Public hearing
September 2021 Commission reviews public comment and adopts rules September 2021 Adoption notice filed with Office of Administrative Law	July 2021	End of 60-day comment period
September 2021 Adoption notice filed with Office of Administrative Law	August 2021	P&I Committee reviews rule adoption
	September 2021	Commission reviews public comment and adopts rules
	September 2021	Adoption notice filed with Office of Administrative Law
October 2021 Amendments take effect	October 2021	Amendments take effect



Local Redevelopment and Housing Law (LRHL) (N.J.S.A. 40A:12A-1 et seq.)

- Adopted in 1992, and since amended, this law consolidated and updated New Jersey's prior urban renewal statutes from the 1950s
- \circ Enables municipalities to undertake redevelopment (including use of eminent domain powers)
- Provides enhanced planning, zoning, contracting and financial powers as well as greater control over project design and development than otherwise provided by the MLUL
- $^\circ$ The law and its various applications are complex; details provided here are tailored to the type of municipally-led redevelopment common in the Pinelands

Presentation outline

• Overview of the redevelopment process in New Jersey

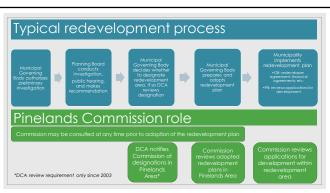
- Summary of redevelopment in the Pinelands Area and the role of the Pinelands Commission
- Four examples of certified redevelopment plans

Local Redevelopment and Housing Law (LRHL) (N.J.S.A. 40A:12A-1 et seg.)

Relevant contents of the law:

- \circ Defines the roles and responsibilities of the governing body, planning board, and redevelopment entity
- Defines the criteria and procedures for designating: (1) areas in need of redevelopment and (2) areas in need of rehabilitation
- Describes the contents required of a redevelopment plan
- \circ Establishes the powers of the redevelopment entity to implement the redevelopment plan and administer redevelopment projects

What is redevelopment? A process to rebuild or restore an area in a measurable state of decline, disinvestment, or abandonment. Redevelopment may be publicly or privately initiated, but [in New Jersey] it is commonly recognized as the process governed by the Local Redevelopment and Housing Law and undertaken in accordance with a redevelopment plan adopted by a municipality. The Redevelopment Handbook – A Guide to Rebuilding New Jersey's Communities, Slachetka and Roberts, 2011



Criteria for determining an area in need of redevelopment


a. The generality of buildings are substandard, unsafe, unsanitary, dilapidated, or obsolescent, or possess any of such characteristics, or are so lacking in light, air, or space, as to be conducive to unwholesome living or working conditions.

b. The discontinuance of the use of a building or buildings previously used for commercial, retail, shopping mails or plazas, office parks, manufacturing, or industrial purposes; the abandoment of such building or buildings; significant vacancies of such building or buildings for at least two consecutive years; or the same being allowed to fall into so great a state of disrepair as to be untenantable.

c. Land that is owned by the municipality, the county, a local housing authority, redevelopment agency or redevelopment entity, or unimproved vacant land that has remained so for a period of ten, years pirot for adoption of the resolution, and that by reason of its location, remoteness, lack of means of access to developed sections or portions of the municipality, or topography, or nature of the soil, is not likely to be developed through the instrumentality for private capital.

(N.J.S.A. 40A:12A-5)

	teria for determining an ea in need of rehabilitation
(1) a s	ignificant portion of structures therein are in a deteriorated or substandard conditio
(2) mo	ore than half of the housing stock in the delineated area is at least 50 years old;
(3) the	ere is a pattern of vacancy, abandonment or underutilization of properties in the are
(4) the	ere is a persistent arrearage of property tax payments on properties in the area;
	vironmental contamination is discouraging improvements and investment in rties in the area; or
	najority of the water and sewer infrastructure in the delineated area is at least 50 ye ad is in need of repair or substantial maintenance.
	(N.J.S.A. 40A:12A-14)



Criteria for determining an area in need of redevelopment

g. In any municipality in which an enterprise zone has been designated pursuant to the "New Jersey Urban Enterprise Zones Act." P.L.1983, c.303 (C.52:27H-60 et seq.) The execution of the actions prescribed in that cat for the adoption by the municipality and approval by the New Jersey Urban Enterprise Zone Authority of the zone development plan for the area of the enterprise zone shall be considered sufficient for the determination that the area is in need of redevelopment....

h. The designation of the delineated area is consistent with smart growth planning principles adopted pursuant to law or regulation.

(N.J.S.A. 40A:12A-5)



Area in need of redevelopment vs. area in need of rehabilitation

Different statutory criteria for designation

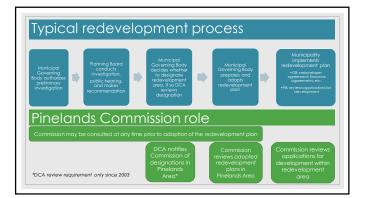
Easier burden to prove that an area meets the criteria for being in need of rehabilitation vs. in need of redevelop

Different procedural requirements for designation Area in need of rehabilitation does not require a preliminary investigation from the Planning Board only a non-binding review and recommendation

rent redevelopment tools available to municipality

- Condemnation redevelopment (eminent domain) may only be undertaken as part of an area in need of redevelopment
- Long-term tax exemption may only be granted for projects within an area in need of redevelopment Redevelopment plan can be adopted for rehabilitation area

Examples of redevelopment plans in RGAs and Pinelands Towns



Pinelands regional growth areas

- Areas of existing development and adjacent lands that have the infrastructure (sewers, roads and other utilities) necessary to accommodate new development
- Future growth is targeted to and encouraged in the RGAs as a way of preventing scattered and piecemeal development and relieving development pressure in other more sensitive portions of the Pinelands Area
- CMP permits municipalities to zone for any use not otherwise limited by subchapter 6
- Pinelands Development Credit (PDC) receiving area
- About 8% of the land within the Pinelands Area

Pinelands Commission certification of redevelopment plans Commission review process of redevelopment plans

Same as the review of any other amendment to a municipality's land use ordinances (N.J.A.C. 7:50-3.39)

Must meet CMP standards for land uses and intensities (subchapter 5)
 Must meet CMP minimum environmental standards (subchapter 6)

Certified redevelopment plans by Pinelands management area

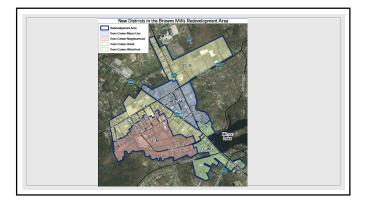
PAD SAPA FA APA RDA PV PT RGA Township-Wide Total Total 1* - - - 3 5 17 28 3** 56***

*Whiling Landfill Redevelopment Plan **Galloway, Hamilton, and Mourice River Townships ** Rowan College Builtington Countly Redevelopment Plan included land within both RGA and RDA



Pemberton Township Browns Mills Town Center Redevelopment Plan







Pemberton Township Browns Mills Town Center Redevelopment Plan

• Designated as an area in need of redevelopment 1995


- Initial Redevelopment Plan adopted 1995; last amended in 2018 (Ord. 13-2018) certified by the Commission (10/12/2018)
- Contains extensive areas of existing development and variety of uses
- 2018 amendment maintained existing redevelopment area boundary but adopted a new simplified zoning plan and architectural standards

Hamilton Township Landfill Redevelopment Plan

- Designated as an area in need of redevelopment 5/7/2007
- Redevelopment plan adopted 12/6/2010 (Ord. 1680-2010)
- \circ Executive Director determined that the Ord. 1680-2010 raised no substantial issues with respect to the CMP (12/29/2010)
- Area is a single lot in the Township's Industrial Business Park (IBP) zone
- Redevelopment plan goal is to effectuate the closure of the landfill
- \circ Incorporates existing permitted uses of the IBP zone with the addition of principal use solar energy facilities

Pinelands town management area

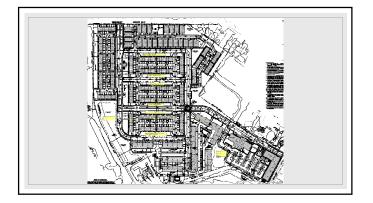
- CMP permits municipalities to zone for any use not otherwise limited by subchapter 6, provided that
 Public service infrastructure necessary to support the use is available
 Compatibility with existing structures and uses
- No minimum or maximum prescribed residential density
- PDC program does not apply
- About 2% of the land within the Pinelands Area





Borough of Wrightstown Redevelopment Plan - 2020 Amendment

- Designated as an area in need of redevelopment 6/9/1999
- Redevelopment plan adopted 9/8/1999 (Ord. 1995-05),
- last amended 11/24/2020 (Ord. 2020-08)
- Executive Director determined that Ord. 2020-08 raised no substantial issues with respect to the CMP (12/18/2020)
- Redevelopment area contains 39 acres made up of numerous contiguous lots Goal of the plan is to facilitate a new traditional neighborhood development
- Permits up to 440 residential units (Single family, townhomes and apts.); Maximum of 20,000 square feet of commercials uses, including a hotel and mixed-use buildings with residential on top of commercial



Manchester Township 2121 Lake Road Redevelopment Plan



Manchester Township 2121 Lake Road Redevelopment Plan

- Designated as an area in need of redevelopment on 1/27/2020
- Redevelopment plan adopted 9/14/2020 (Ord. 20-031)
- Executive Director determined that Ord. 20-031 raised no substantial issues with respect to the CMP (9/18/2020)
- \circ Area is a single lot, 6.23 acres, in the Township's Whiting Town-Office Professional (WT-OP) Zone
- $^\circ$ Goal of the plan is to effectuate the improvement of the area, which has remained vacant and undesirable to developers for more than 10 years
- Incorporates existing permitted uses of the WT-OP zone with the addition of mini-warehouses and self-storage units
 CF issued for construction of 45,000 sqft commercial self-storage facility (12/2/2020)





RESOLUTION OF THE NEW JERSEY PINELANDS COMMISSION

NO. PC4-21-____

TITLE: Issuing an Order to Certify Ordinance 2021-4, Amending Chapter 55 (Land Use) of the Code of Barnegat Township

 _____ moves and Commissioner _____

WHEREAS, on April 8, 1983, the Pinelands Commission fully certified the Master Plan and Land Use Ordinances of Barnegat Township; and

WHEREAS, Resolution #PC4-83-29 of the Pinelands Commission specified that any amendment to the Township's certified Master Plan and codified Land Use Ordinances be submitted to the Executive Director in accordance with N.J.A.C. 7:50-3.45 (Submission and Review of Amendments to Certified Master Plans and Land Use Ordinances) of the Comprehensive Management Plan to determine if said amendment raises a substantial issue with respect to conformance with the Pinelands Comprehensive Management Plan; and

WHEREAS, Resolution #PC4-83-29 further specified that any such amendment shall only become effective as provided in N.J.A.C. 7:50-3.45 of the Comprehensive Management Plan; and

WHEREAS, on February 2, 2021, Barnegat Township adopted Ordinance 2021-4, amending Chapter 55, Land Use, of the Code of Barnegat Township by, among other things, revising conditionally permitted uses and standards in the C-N (Neighborhood Commercial) Zone West of the Garden State Parkway; and

WHEREAS, the Pinelands Commission received a certified copy of Ordinance 2021-4 on February 5, 2021; and

WHEREAS, by letter dated February 8, 2021, the Executive Director notified the Township that Ordinance 2021-4 would require formal review and approval by the Pinelands Commission; and

WHEREAS, a public hearing to receive testimony on Ordinance 2021-4 was duly advertised, noticed and remotely held on March 3, 2021 at 9:30 a.m. with live broadcast on the Pinelands Commission's public YouTube channel and opportunity for the public to call-in; and

WHEREAS, the Executive Director has found that Ordinance 2021-4 is consistent with the standards and provisions of the Pinelands Comprehensive Management Plan; and

WHEREAS, the Executive Director has submitted a report to the Commission recommending issuance of an order to certify that Ordinance 2021-4, amending Chapter 55, Land Use, of the Code of Barnegat Township, is in conformance with the Pinelands Comprehensive Management Plan; and

WHEREAS, the Commission's CMP Policy and Implementation Committee has reviewed the Executive Director's report and has recommended that Ordinance 2021-4 be certified; and

WHEREAS, the Pinelands Commission has duly considered all public testimony submitted to the Commission concerning Ordinance 2021-4 and has reviewed the Executive Director's report; and

WHEREAS, the Pinelands Commission accepts the recommendation of the Executive Director; and

WHEREAS, pursuant to N.J.S.A. 13:18A-5h, no action authorized by the Commission shall have force or effect until ten (10) days, Saturdays, Sundays and public holidays excepted, after a copy of the minutes of the meeting of the Commission has been delivered to the Governor for review, unless prior to

NOW, THEREFORE BE IT RESOLVED that

- 1. An Order is hereby issued to certify that Ordinance 2021-4, amending Chapter 55, Land Use, of the Code of Barnegat Township, is in conformance with the Pinelands Comprehensive Management Plan.
- 2. Any additional amendments to Barnegat Township's certified Master Plan and Land Use Ordinances shall be submitted to the Executive Director in accordance with N.J.A.C. 7:50-3.45 to determine if said amendments raise a substantial issue with respect to the Comprehensive Management Plan. Any such amendment shall become effective only as provided in N.J.A.C. 7:50-3.45.

Record of Commission Votes

	AYE	NAY	NP	A/R*		AYE	NAY	NP	A/R*		AYE	NAY	NP	A/R*
Avery					Irick					Pikolycky				
Christy					Jannarone					Quinn				
Higginbotham					Lloyd					Rohan Green				
Howell					Lohbauer					Prickett				
*A = Abs	tained / F	R = Recus	sed											

Adopted at a meeting of the Pinelands Commission

Date:

Nancy Wittenberg Executive Director Richard Prickett Chairman



PHILIP D. MURPHY Governor SHEILA Y. OLIVER Lt. Governor

State of New Jerzey

THE PINELANDS COMMISSION PO Box 359 New Lisbon, NJ 08064 (609) 894-7300 www.nj.gov/pinelands



RICHARD PRICKETT Chairman NANCY WITTENBERG Executive Director

General Information: Info@pinelands.nj.gov Application Specific Information: AppInfo@pinelands.nj.gov

<u>REPORT ON ORDINANCE 2021-4, AMENDING CHAPTER 55 (LAND USE)</u> <u>OF THE CODE OF BARNEGAT TOWNSHIP</u>

March 26, 2021

Barnegat Township 900 West Bay Avenue Barnegat, NJ 08005

FINDINGS OF FACT

I. <u>Background</u>

The Township of Barnegat is located in southern Ocean County in the eastern portion of the Pinelands Area. Pinelands municipalities that border Barnegat Township include the Townships of Lacey, Ocean, Stafford and Little Egg Harbor in Ocean County, and the Townships of Bass River and Woodland in Burlington County.

On April 8, 1983, the Pinelands Commission fully certified the Master Plan and codified Land Use Ordinances of Barnegat Township.

On February 2, 2021, Barnegat Township adopted Ordinance 2021-4, amending Chapter 55 (Land Use) of the Code of Barnegat Township. Ordinance 2021-4 adds hotels, motels, reception and banquet halls as well as assisted living facilities, nursing and convalescent homes and long-term care facilities as conditionally permitted uses in the Neighborhood Commercial (C-N) Zone West of the Parkway. Within the Pinelands Area portion of the Township, the ordinance limits these uses to the C-N Zone located within the Township's Regional Growth Area. For assisted living facilities within the C-N Zone, the ordinance establishes a base density of 8 units per acre, a bonus density of 12 units per acre through the use of Pinelands Development Credits, and a maximum bonus density of 20 units per acre.

The Pinelands Commission received a certified copy of Ordinance 2021-4 on February 5, 2021. By letter dated February 8, 2021, the Executive Director notified the Township that Ordinance 2021-4 would require formal review and approval by the Pinelands Commission.

II. Master Plans and Land Use Ordinances

The following ordinance has been submitted to the Pinelands Commission for certification:

* Ordinance 2021-4, amending Chapter 55 (Land Use) of the Code of Barnegat Township, introduced on January 1, 2021 and adopted on February 2, 2021.

This ordinance has been reviewed to determine whether it conforms with the standards for certification of municipal master plans and land use ordinances as set out in N.J.A.C. 7:50-3.39 of the Pinelands Comprehensive Management Plan (CMP). The findings from this review are presented below. The numbers used to designate the respective items correspond to the numbers used to identify the standards in N.J.A.C. 7:50-3.39.

1. Natural Resource Inventory

Not applicable.

2. Required Provisions of Master Plans and Land Use Ordinances Relating to Development Standards

Ordinance 2021-4 amends Chapter 55 (Land Use) of the Code of Barnegat Township by permitting hotels and motels as well as assisted living facilities, nursing and convalescent homes and long-term care facilities in the C-N Zone as conditional uses. The ordinance also conditionally permits reception and banquet halls as accessory uses to a hotel.

Prior to the adoption of Ordinance 2021-4, permitted uses in the C-N Zone were limited to various retail and service uses, professional offices, self-storage facilities, churches, libraries, and other institutional uses. Mixed-use development, consisting of commercial uses and age-restricted apartments, are also permitted in certain portions of the C-N Zone, as are condominiums.

According to the standards adopted by Ordinance 2021-4, the newly permitted conditional uses must be located within 1,000 feet of the Garden State Parkway. The Township's certified zoning map includes three discrete C-N zones within the Pinelands Area. The condition requiring a 1,000-foot proximity to the Parkway limits these uses to the C-N Zone located within the Township's Regional Growth Area. The C-N Zone in the Regional Growth Area is located along West Bay Avenue, immediately to the north of Ocean Acres (see Exhibit #1).

Other standards adopted by Ordinance 2021-4 include a maximum permitted height of 60 feet for hotels and motels. Assisted living facilities, nursing and convalescent homes and long-term care facilities are required to have a minimum lot size of five acres and a maximum building height of 50 feet. Ordinance 2021-4 also establishes a maximum building coverage limitation of 50% when an assisted living, nursing and convalescent home and long-term care facility is developed in association with a mixed-use commercial development. Maximum permitted building coverage decreases to 20% for "stand-alone" assisted living, nursing and convalescent home and long-term care facilities.

With respect to assisted living facilities, which are defined by the CMP as residential uses, Ordinance 2021-4 establishes a maximum permitted density. The ordinance establishes a base density of 8 units per acre, a bonus density of up to 12 units per acre through the use of Pinelands Development Credits, and a maximum density of 20 units per acre. Consistent with the CMP, only the portion of a tract devoted to the assisted living facility is included in the calculation of density (N.J.A.C. 7:50-5.34(a)5). Long-term care beds within nursing and convalescent facilities are considered institutional uses under the CMP and are not counted towards the maximum density requirement nor are they required to use Pinelands Development Credits. Additionally, the ordinance adds the CMP definition of "assisted living facilities" as part of Chapter 55.

There is only one parcel in the C-N Zone that could satisfy the new conditional use standards for assisted living facilities. The parcel is approximately 22.5 acres and is composed of six contiguous lots in common ownership (Block 92.112; Lots 42.05, 42.06, 42.07, 42.09, 42.10, 42.11; see exhibit 1). Ordinance 2021-4 therefore creates the potential for approximately 450 new assisted living units in the C-N Zone. The purchase of PDCs would be necessary for 90 of these potential units, or approximately 20% of the total units. These numbers presume the entire parcel is developed as an assisted living facility, an outcome that is unlikely given the mixture of commercial, residential and institutional uses envisioned under Ordinance 2021-4.

It is worth noting that within Regional Growth Areas, the CMP provides that Pinelands municipalities may permit any use, with the exception of certain waste management facilities, provided residential density and opportunities for the use of Pinelands Development Credits are appropriately accommodated. The CMP also expressly authorizes assisted living facilities as a permitted use in Regional Growth Areas pursuant to N.J.A.C. 7:50-5.34, which sets forth specific standards for such uses. Among these standards is the establishment of a permitted residential density applicable to assisted living facilities. Ordinance 2018-19 satisfies this requirement by establishing a permitted density of 20 units per acre, which while quite a bit higher than the minimum required by the CMP for Barnegat's Regional Growth Area, is nevertheless appropriate given the intensity of surrounding development, developability of vacant lands in the C-N Zone and availability of infrastructure.

The standards adopted by Ordinance 2021-4 for the conditional uses permitted in the C-N Zone are appropriate for a Regional Growth Area. In addition, the ordinance provides a new opportunity for assisted living facilities within Barnegat's Regional Growth Area in a manner that achieves an appropriate balance between "base" units and those requiring the use of Pinelands Development Credits. Therefore, Ordinance 2021-4 is consistent with the land use and development standards of the Comprehensive Management Plan and this standard for certification is met.

3. Requirement for Certificate of Filing and Content of Development Applications

Not applicable.

4. Requirement for Municipal Review and Action on All Development

Not applicable.

5. Review and Action on Forestry Applications

Not applicable.

6. **Review of Local Permits**

Not applicable.

7. Requirement for Capital Improvement Program

Not applicable.

8. Accommodation of Pinelands Development Credits

The CMP permits assisted living facilities within Regional Growth Areas and specifies that such facilities may only exceed a density of eight units per acre through the use of Pinelands Development Credits (N.J.A.C. 7:50-5.34(a)2). Ordinance 2021-4 permits assisted living facilities in Barnegat Township's C-N Zone as a conditional use. Such facilities will have a permitted base density of eight units per acre. This density may be increased to 12 units per acre through the use of PDCs. Ordinance 2021-4 also provides that once a density of 12 units per acre is achieved through the use of PDCs, assisted living facilities are eligible for additional bonus density without the use of PDCs. The ordinance establishes an overall maximum density for assisted living facilities of 20 units per acre.

The density structure adopted by Ordinance 2021-4 is appropriate for a Regional Growth Area and consistent with CMP standards for assisted living facilities. It should be noted that the CMP (N.J.A.C. 7:50-5.28(a)7i) expressly provides Pinelands municipalities with the ability to employ additional density bonus or incentive programs in their Regional Growth Areas, provided such programs do not interfere with or otherwise impair requirements for the use of PDCs. In this case, Ordinance 2021-4 appropriately provides for additional bonus density only after all required PDCs have been redeemed.

This standard for certification is met.

9. Referral of Development Applications to Environmental Commission

Not applicable.

10. General Conformance Requirements

Ordinance 2021-4 is consistent with the standards and provisions of the Pinelands Comprehensive Management Plan.

Therefore, this standard for certification is met.

11. Conformance with Energy Conservation

Not applicable.

12. Conformance with the Federal Act

Ordinance 2021-4 is consistent with the standards and provisions of the Pinelands Comprehensive Management Plan. No special issues exist relative to the Federal Act.

Therefore, this standard for certification is met.

13. Procedure to Resolve Intermunicipal Conflicts

The Neighborhood Commercial (C-N) Zone does not border any neighboring municipalities of Barnegat Township. As such, no intermunicipal conflicts are expected.

Therefore, this standard for certification is met.

PUBLIC HEARING

A public hearing to receive testimony concerning Barnegat Township's application for certification of Ordinance 2021-4 was duly advertised, noticed and held on March 3, 2021 at 9:30 a.m. Ms. Grogan conducted the hearing, which was held remotely and broadcasted live on the Pinelands Commission's public YouTube channel. The public was provided the opportunity to call-in during the public hearing to provide testimony. The following oral testimony was provided:

• Matthew R. von der Hayden, Township Administrator, Stafford Township, shared concerns about added stormwater from Barnegat Township flowing into Ocean Acres in Stafford Township. He said that new residential development in Barnegat Township along the border has been causing more stormwater to flow into Stafford's stormwater system. He made specific reference to impacts along Compass Road and Swordfish Road. He said that the basin at the end of Neptune Drive is taking on more sediment and water, requiring additional maintenance on the system.

(Please note that Mr. von der Hayden supplemented his oral testimony with written comments that are attached in Exhibit 2 of this report.)

• **Charles Cunliffe**, a resident of Barnegat Township, shared concerns about the impact on open space at Cloverdale Park and Natural Trust Lands adjacent to the C-N Zone as well as the added impact of stormwater run-off that this zoning change could allow in the area in addition to existing projects and projects under construction.

There being no further testimony, the hearing was concluded at 9:40 a.m.

Written comments on Ordinance 2021-4 were accepted through March 8, 2021, and were submitted by the following parties:

- Matthew R. von der Hayden, Township Administrator, Stafford Township
- Charles O'Connell
- Deborah Scott
- Florence Bogaenko
- Eileen Anglin
- David Kruczek
- Ron Naples
- Betty Ann Bleakly
- Christopher J. Dasti, Township Attorney, Barnegat Township
- Andrew Gold, Legal Director, Pinelands Preservation Alliance

All written comments received are included in Exhibit 2 of this report.

EXECUTIVE DIRECTOR'S RESPONSE

The comments received on Ordinance 2021-4 range from concerns with stormwater runoff, impacts on other residential and open space areas, overdevelopment, residential density, housing types and building standards applicable to the new conditional uses permitted in the C-N Zone.

Ordinance 2021-04 permits a variety of new conditional uses in Barnegat Township's C-N Zone, including hotels and assisted living facilities. Conditional use standards for these new uses limit them to areas within 1,000 feet of the Garden State Parkway in the Pinelands Regional Growth Area. This effectively limits the new uses to a single 22.5-acre parcel that is adjacent to the Garden State Parkway Exit 67. Ordinance 2021-04 does not expand the C-N Zone, nor does it expand the boundaries of the Township's Regional Growth Area.

The CMP provides that Regional Growth Areas are areas of existing growth that can accommodate regional growth influences while protecting the essential character and environment of the Pinelands. As noted above, the uses permitted by this ordinance are consistent with what the CMP allows in a Regional Growth Area. Barnegat Township has incorporated the CMP's minimum environmental standards into its land development ordinance, including those related to stormwater management, and they are applicable to any development that is proposed within the C-N Zone. These existing provisions, together with the conditional use standards adopted by Ordinance 2021-4, will allow for development appropriate for a Regional Growth Area while protecting the essential character and environment of the Pinelands. It is worth noting that 77% of Barnegat Township's Pinelands Area is designated as either Preservation Area District or Forest Area, the most conservation-oriented Pinelands management areas. Only 23% of the Township's Pinelands Area is designated as a Regional Growth Area and slated for development. To date, nearly 9,000 acres in the Township's Pinelands Area have been permanently preserved.

Regarding a concern over impacts to Cloverdale Farm County Park and a Natural Lands Trust property (Lin Lee Preserve), these lands are located outside of Barnegat Township's C-N Zone. Given both the limited area within the C-N Zone where the newly permitted uses could be developed and the CMP's requirements for on-site retention of stormwater, development in general, and stormwater runoff in particular, is not expected to impact these or any other preserved lands.

A suggestion was also made that hotels in the C-N Zone be limited to three stories in height. Ordinance 2021-4 permits hotels of up to 60 feet in height. The CMP does not impose any height limitations on buildings in Regional Growth Areas (N.J.A.C. 7:50-5.4). Municipalities are provided flexibility to establish height limitations in Regional Growth Areas based on local knowledge of community preferences and context of the area. In this case, the Township has determined that a height of 60 feet for hotels and 50 feet for assisted living and nursing homes is appropriate in this small portion of the C-N Zone.

Finally, the comments received from the Pinelands Preservation Alliance ask that the following two issues be addressed by the Executive Director: (1) Ordinance 2021-4 permits a density of over eight units per acre without the use of PDCs; and (2) Ordinance 2021-4 does not provide opportunities for the use of PDCs in association with single-family detached dwellings.

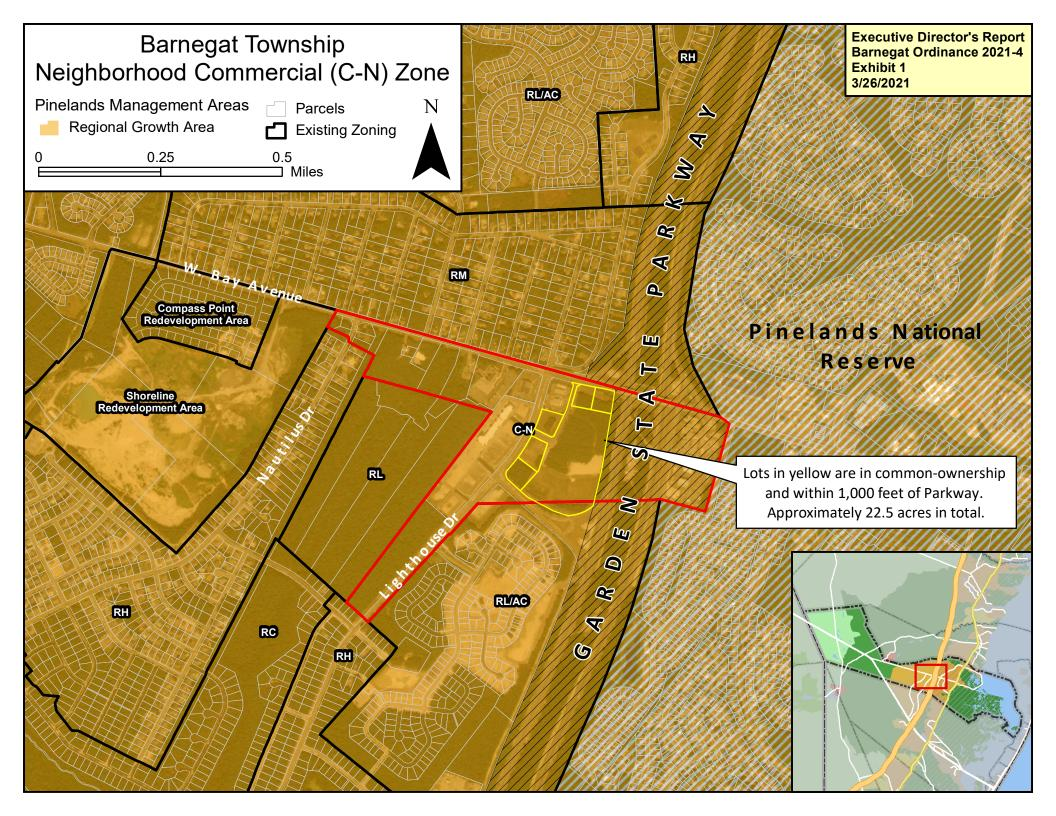
With respect to the issue of residential density, the only residential use permitted by Ordinance 2021-4 is assisted living facilities. Specific standards for such facilities are set forth at N.J.A.C. 7:50-5.34, including a requirement that PDC use be accommodated *when permitted density exceeds eight units per acre*. Ordinance 2021-4 complies with this requirement by permitting a base density of eight units per acre and requiring the use of PDCs to increase that density to 12 units per acre. In addition, Ordinance 2021-4 contains conditional use standards that effectively restrict the development of assisted living facilities to one parcel in the Township's Regional Growth Area, in close proximity to an existing Garden State Parkway interchange and other development. This will serve as a limitation on the number of potential assisted living facility units that can ultimately be developed.

With respect to the use of PDCs in association with single-family detached dwellings, the CMP does not require that each and every Regional Growth Area zoning district accommodate PDC use or a particular type of housing unit. Rather, N.J.A.C. 7:50-5.28(a)3 requires that municipalities accommodate PDC use in a manner that assures a "reasonable proportion of the density increase" permits the development of single family detached dwellings. Barnegat Township's certified zoning plan for its Regional Growth Area meets this standard. This zoning plan permits single-family detached dwellings in a number of Regional Growth Area zoning districts, as well as the Shoreline Sand and Gravel and Compass Point Redevelopment Areas, and provides ample opportunities for the use of PDCs in association with these units. Large planned adult communities consisting entirely of single-family detached dwellings have been developed in Barnegat's Regional Growth Area. Development of such homes continues in the Ocean Acres portion of the municipality, where an opportunity to build on lots of a certain size is permitted through the use of PDCs. The Township has elected to permit a wider variety of housing types in its C-N Zone, including apartments as part of mixed-use developments, condominiums and, through Ordinance 2021-4, assisted living facilities. The use of PDCs is required for all of these residential uses, which satisfies the requirements of N.J.A.C. 7:50-5.28(a)3.

CONCLUSION

Based on the Findings of Fact cited above, the Executive Director has concluded that Ordinance 2021-4, amending Chapter 55 (Land Use) of the Code of Barnegat Township, complies with the Comprehensive Management Plan standards for the certification of municipal master plans and land use ordinances. Accordingly, the Executive Director recommends that the Commission issue an order to certify Ordinance 2021-4 of Barnegat Township.

SRG/DBL/CBA Attachments



Executive Director's Report Barnegat Ordinance 2021-4 Exhibit 2 3/26/2021

Barnegat Township Ordinance 2021-4 Public Comments Received

Names of commenters (in the order they were received):

- Matthew R. von der Hayden, Township Administrator, Stafford Township
- Charles O'Connell
- Deborah Scott
- Florence Bogaenko
- Eileen Anglin
- David Kruczek
- Ron Naples
- Betty Ann Bleakly
- Christopher J. Dasti, Township Attorney, Barnegat Township
- Andrew Gold, Legal Director, Pinelands Preservation Alliance

[EXTERNAL] RE: Barnegat Ordinance 2021-4 Public Hearing Comments

Matthew von der Hayden < mvonderhayden@staffordnj.gov>

Wed 3/3/2021 1:00 PM

To: Lanute, Brad <Brad.Lanute@pinelands.nj.gov>
Cc: Grogan, Susan <Susan.Grogan@pinelands.nj.gov>
Good Afternoon Brad and Susan,

I just received the general notice so I didn't realize the area. Understanding this, I do not see any issues with the development.

The issues we are seeing are on the Barnegat line, along Fawcett Boulevard which connects to the Township's stormwater system. Barnegat, their engineers and developer have been very helpful resolving short term issues. My concern are the long term issues as the topography of this area all leads south through Stafford which puts that stormwater and debris into the Township's stormwater system.

Again thank you for the clarification.

All the best,

Matt

Matthew R. von der Hayden Township Administrator Township of Stafford 260 East Bay Avenue Manahawkin, NJ 08050 Phone: 609-597-1000 Extension 8516 Email: <u>MvonderHayden@staffordnj.gov</u>

From:	charles oconnell <njcoc79@aol.com></njcoc79@aol.com>
Sent:	Wednesday, March 3, 2021 7:24 PM
То:	Comments, PC
Subject:	Public Comment Submissions

Below is the result of your feedback form. It was submitted by charles oconnell (<u>njcoc79@aol.com</u>) on Wednesday, March 3, 2021 at 19:23:35

email: njcoc79@aol.com

subject: Public Comment Submissions

Name: charles oconnell

Mailing Address: 31 spruce circle south po box 657 barnegat nj 08005

Phone Number: 6096612905

Comment Topic: selected=

Message: as a 43 year resident of barnegat i am very much in favor of allowing a hotel, banquetfaclity and assisted living facility in the township. it would be nice to have such a facility in town instead of traveling when they are needed. it would be a great fit for the town. if the person from stafford township was so concerned about runoff it certainty doesn't stop stafford township from their ongoing development, if runoff is a concern it can be addressed in the development plan so it is not an issue . maybe the official is more concern about competition. the second charles cunliffe has no credibility on this subject. moved to the town like 8 year ago, to new construction, he was ok with that.as long as it was his house no problem with cutting down trees.mr cunliffe ran in the last election for council in Barnegat who's theme was overdependent. mr cunliffe lost by a huge majority. the residents of barnegat have already spoken on this project. the officials that are looking for approval of this plan won the last election in a landslide.

Submit: Submit

From:	Mary Nevins <malvern062@aol.com></malvern062@aol.com>
Sent:	Friday, March 5, 2021 6:17 AM
То:	Planning, PC
Subject:	Re: [EXTERNAL] Barnegat

Yes. Deborah Scott. 972 West Bay Avenue. Barnegat Ann 08005

Sent from the all new Aol app for iOS

On Friday, March 5, 2021, 5:40 AM, Planning, PC planning@pinelands.nj.gov> wrote:

Could you kindly provide your name and mailing address? Thank you

Betsy Piner Principal Planning Assistant Planning Office and Pinelands Development Credit (PDC) Bank P.O. Box 359 New Lisbon, NJ 08064-0359

Confidentiality Notice:

This E-mail is protected by the Electronic Communications Privacy Act, 18 U.S.C. Sections 2510-2521. This email and its contents are intended for the sole use of the persons or entities that are the addressees and may be Privileged & Confidential, subject to Attorney- Client Privilege, Attorney Work Product Privilege, Deliberative Process or exempted from disclosure under New Jersey's Open Public Records Act, N.J.S.A. 47:1A-1 et seq.. If you are not an intended recipient of this email, please do not read, print, retain, disseminate, copy, act upon, disclose or use this E-mail or its content. If you received this E-mail in error, please notify the sender and delete it.

-----Original Message-----From: malvern062 [mailto:<u>malvern062@aol.com</u>] Sent: Thursday, March 4, 2021 11:54 AM To: Planning, PC Subject: [EXTERNAL] Barnegat

It is time to stop all the overdevelopment going on. All the trees and wildlife being destroyed for overdevelopment in an area

Sent from my iPhone

From:	Florence Bogaenko <floboisin@gmail.com></floboisin@gmail.com>
Sent:	Thursday, March 4, 2021 1:46 PM
То:	Comments, PC
Subject:	Public Comment Submissions

Below is the result of your feedback form. It was submitted by Florence Bogaenko (<u>floboisin@gmail.com</u>) on Thursday, March 4, 2021 at 13:45:44

email: floboisin@gmail.com

subject: Public Comment Submissions

Name: Florence Bogaenko

Mailing Address: 4 Boiling Springs Drive

Phone Number: 1732735361

Comment Topic: selected=

Message: OVERBUILDING has begun in Barnegat Township NJ. Water and wildlife displacement has already become a problem. The current builder of a new modular home development on West Bay Avenue is facing huge fines on Long Beach Island. I object to this overbuilding in Barnegat and voice serious concerns about the future of our Township.

Submit: Submit

From:	Eileen Anglin <whiterose@whiterosepath.com></whiterose@whiterosepath.com>
Sent:	Thursday, March 4, 2021 7:03 PM
То:	Comments, PC
Subject:	Public Comment Submissions

Below is the result of your feedback form. It was submitted by Eileen Anglin (<u>whiterose@whiterosepath.com</u>) on Thursday, March 4, 2021 at 19:03:19

email: whiterose@whiterosepath.com

subject: Public Comment Submissions

Name: Eileen Anglin

Mailing Address: 1 Rifle Court

Phone Number: 6094885321

Comment Topic: selected=

Message: I am concerned with the overdevelopment and the changes to building and it's effects on the Barnegat watershed and bay. I am also concerned about the natural preserved land and the water runoff. This is polluting our bay and is unsustainable.

With so many empty buildings, lots and malls, why are we not focusing on having businesses build on them, give them tax breaks if they do and stop cutting down our open lands. This also makes our area look less economically depressed.

Submit: Submit

From:	Dave Kruczek <djkruczek@yahoo.com></djkruczek@yahoo.com>
Sent:	Thursday, March 4, 2021 7:57 PM
То:	Comments, PC
Subject:	Public Comment Submissions

Below is the result of your feedback form. It was submitted by Dave Kruczek (<u>djkruczek@yahoo.com</u>) on Thursday, March 4, 2021 at 19:57:16

email: djkruczek@yahoo.com

subject: Public Comment Submissions

Name: Dave Kruczek

Mailing Address: 186 Chestnut Dr. Barnegat, NJ 08005

Phone Number: 6092902188

Comment Topic: selected=

Message: Please do not approve this request.

I've been a resident of a Manufactured Housing Community (Pinewood Estates Rte.72W) that borders the Pinelands for the past decade.

In that short time, increased development of residential communities West of the parkway has drastically impacted the area.

I'm neither a hunter nor an environmentalist, and understand both when intelligently applied.

Combine the increasing developments with the summer traffic nightmare, and a more rapid destruction of these lands is inevitable.

Recent improvements in a neighboring community septic system necessitated destruction of a few acres of pines and can see as a normal result of "progress".

Dirt bikes and assorted ATVs are hear almost every weekend.

There is also a "sports club" within walking distance, and gun shots (target practice perhaps) are frequent at this limited use site.

A noticeable decline in wildlife, native plants, migratory birds and insects are visible to the most casual observer.

I can not implicate a cause to the effects, simply provide a personal observation and a solution- deny this petition.

Yes, a few will lose major profits, many citizens will be denied the potentially opportunity to purchase residences valued at at least a half-million dollars-based on current market availability and developments.

You were entrusted to protect the Pinelands and you can prevent the loss of this public asset for the financial gain of private individuals.

Recently, the Commission prevented a natural gas pipeline construction intrusion into the Pinelands- please continue along this path.

Respectfully summited, David Kruczek Barnegat,NJ

From:	rnaples <rnaples@aol.com></rnaples@aol.com>
Sent:	Thursday, March 4, 2021 9:33 PM
То:	Planning, PC
Subject:	[EXTERNAL] Please dont let Barnegat give conditional usenpermits fo hotel and banquet
-	facilities.

The township is delinquent in policing sites already. Just look at the trash and dangerous parking at plaza 67.

The township is tax hungry but cant handle the policing from a permit perspective.

Thanks Ron Naples 153 Brighton Rd Barnegat, NJ 08005

Sent via the Samsung Galaxy A10e, an AT&T 4G LTE smartphone

From:	BettyAnn Bleakley <bableak@comcast.net></bableak@comcast.net>
Sent:	Friday, March 5, 2021 8:04 AM
То:	Comments, PC
Subject:	Public Comment Submissions

Below is the result of your feedback form. It was submitted by BettyAnn Bleakley (<u>bableak@comcast.net</u>) on Friday, March 5, 2021 at 08:04:04

email: bableak@comcast.net

subject: Public Comment Submissions

Name: BettyAnn Bleakley

Affiliation: Resident and Member- Barnegat Shade Tree Commission

Mailing Address: 265 BayShore Dr., Barnegat NJ

Phone Number: 609-709-7813

Comment Topic: selected=

Message: I believe that a hotel with a restaurant would be a good addition to our community, but perhaps limiting the height to 3 stories. An assisted/independent living facility would also be welcome and is greatly needed. If you can approve so many neighborhoods, you need to approve things for the residents to do. Just try not to remove so many trees.

Submit: Submit

DASTI&ASSOCIATES

Christopher J. Dasti

Joseph C. Falk* Jeffrey D. Cheney

*Rule 1:40 Mediator

A Professional Corporation Attorneys At Law 310 Lacey Road P.O. Box 779 Forked River, New Jersey 08731 609-549-8990 Fax: 609-549-5043 www.DastiLaw.com

File No. GL-1011

March 8, 2021

Via Email Susan R. Grogan, Director of Planning Brad Lanute, Resource Planner New Jersey Pinelands Commission PO Box 359 New Lisbon, NJ 08064

Re: Barnegat Township Ordinance 2021-4

Dear Mr. Lanute and Ms. Grogan:

As you are aware, this firm services as Township Attorney for the Township of Barnegat. Please accept this correspondence in response to the comments received by the Pinelands Commission regarding Barnegat Ordinance 2021-4.

The vast majority of the comments that have been received by the Pinelands Commission that have been forwarded to this office, seem to make clear that there must be a misunderstanding with regard to the area affected by Ordinance 2021-4.

Ordinance 2021-4 allows for certain development in close proximity to the Garden State Parkway. Most of the comments with regard to the Ordinance address concerns in Ocean Acres as well as Pinewood Estates, which is on Route 72. Neither Pinewood Estates, the Route 72 Corridor, or Ocean Acres would be affected in any way whatsoever by Ordinance 2021-4. The Ordinance completely encapsulates any possible development affected by the Ordinance within the Garden State Parkway interchange. The Ordinance was carefully crafted so as to not have a detrimental affect to the residents of Barnegat Township or the Pinelands Comprehensive Management Plan.

By simply reviewing the area affected the area included in the Ordinance and the Route 72 and Ocean Acres areas, it is clear that they would be completely unaffected by the Ordinance.

Susan R. Grogan, Director of Planning Brad Lanute, Resource Planner Re: Barnegat Township Ordinance 2021-4 March 8, 2021 Page 2

If you have any questions, please do not hesitate to contact me.

Very truly yours,

/s/ Christopher J. Dasti

CHRISTOPHER J. DASTI

CJD: bm



PINELANDS PRESERVATION ALLIANCE

Bishop Farmstead • 17 Pemberton Road • Southampton, NJ 08088 Phone: 609-859-8860 • ppa@pinelandsalliance.org • www.pinelandsalliance.org

March 8, 2021

Susan Grogan Director of Planning Pinelands Commission 15 Springfield Road New Lisbon, NJ 08064

Dear Director Grogan:

Please accept these comments as Pinelands Preservation Alliance's submission with respect to the recently adopted Ordinance in 2021-4 in Barnegat Township, creating new "C-N Neighborhood Commercial Zones" east and west of the Garden State Parkway, and whose approval is currently pending before the Pinelands Commission. We have a few brief questions which we request be addressed in the Commission's report on the ordinance.

Under <u>N.J.A.C.</u> 7:50-5.28(a)(1)(i), Barnegat Township may permit up to 2 dwelling units per acre in developable areas of the Regional Growth Area within the town. This density may be exceeded within certain ranges if 50% of such exceedance is accomplished through the use of Pinelands Development Credits (PDCs). For each range (e.g., nine to twelve dwelling units per acre, or twelve and greater), a number higher than the lowest within each range may be applied only through density bonuses for use of PDCs. Additionally, a "reasonable proportion" of the density increase must permit development of single family detached residences.

Under Barnegat's amendment, Chapter 55, § 57(10)(c)[4] of the town's code would allow a conditional use for Assisted living facilities, nursing and convalescent homes, and long-term care facilities with a maximum density of 20 units per acre (without counting long-term care beds for density or PDC purposes). Under § 57(10)(c)[5], the base density without use of PDCs is 8 units per acre. There also does not appear to be any provision for the development of single family detached residences.

Under the Comprehensive Management Plan, any increase in density in the Regional Growth Area in Barnegat beyond 2 units per acre requires the use of PDCs. As a result, the allowed density sections of the Barnegat ordinance of 8 units per acre, without use of PDCs, do not appear to comply with the CMP. We respectfully request that Commission staff address this and the absence of single family dwelling development in your forthcoming report.

Thank you for your consideration of these comments.

Sincerely,

andre Isk

Andrew Gold Legal Director



PHILIP D. MURPHY Governor SHEILA Y. OLIVER Lt. Governor

State of New Jersey

THE PINELANDS COMMISSION PO Box 359 New Lisbon, NJ 08064 (609) 894-7300 www.nj.gov/pinelands



RICHARD PRICKETT Chairman NANCY WITTENBERG Executive Director

General Information: Info@pinelands.nj.gov Application Specific Information: AppInfo@pinelands.nj.gov

MEMORANDUM

То:	Members of the Land Use, Climate Impacts and Sustainability Committee Members of the Policy & Implementation Committee
From:	Gina Berg Calo
Date:	March 18, 2021
Subject:	Revised Recommendations for a new round of acquisition using the Pinelands Conservation Fund

We had previously prepared a memo regarding a new round of land acquisition through the Pineland Conservation Fund (PCF) and that memo was shared with the LUCIS committee. After recommendations during the March 17, 2021 meeting of the LUCIS committee, we have made changes to the project evaluation matrix. The climate change factors have been re-weighted to account for the recommendations. Additionally, the flood hazard map has been revised to include all management areas. This memo is a revision of the earlier memo to include the recommended changes to the matrix, below.

Since 2008, the Pinelands Commission has administered the PCF. The overall purpose of the PCF is to further the Pinelands protection program and ensure a greater level of protection of the unique resources of the Pinelands Area. One of the PCF's principal objectives is permanent protection of important natural, cultural, historical, and agricultural resources in the Pinelands Area through purchase and deed restriction of land. Through eight prior rounds of funding, the Commission has supported project partners in the protection of 8,969 acres of land.

For each round of land acquisition, the Commission identified priority characteristics of projects to be funded. Several geographical "focus" areas helped prioritize acquisitions. Those were the 502 target areas, 18 planning areas, sub-regional plan areas (Toms River Corridor and Southern Medford/Evesham), and the Garden State Parkway/Ocean County Forest Area. A matrix of other characteristics, such as other funding sources, critical environmental resources, or land maintenance capabilities, has been used to evaluate candidate projects.

In 2019, the Commission executed an amendment to its agreement with the South Jersey Transportation Authority that resulted in additional reserves accrued to the PCF for land acquisition. Along with the additional funds, the agreement stipulated that threatened and endangered grassland bird habitat be prioritized for protection. In addition, we would recommend some additional project evaluation criteria. Prior land preservation success in the focus areas makes it likely that projects in those focus areas will rank more highly using the evaluation matrix suggested for a proposed new round of funding to be offered this year.

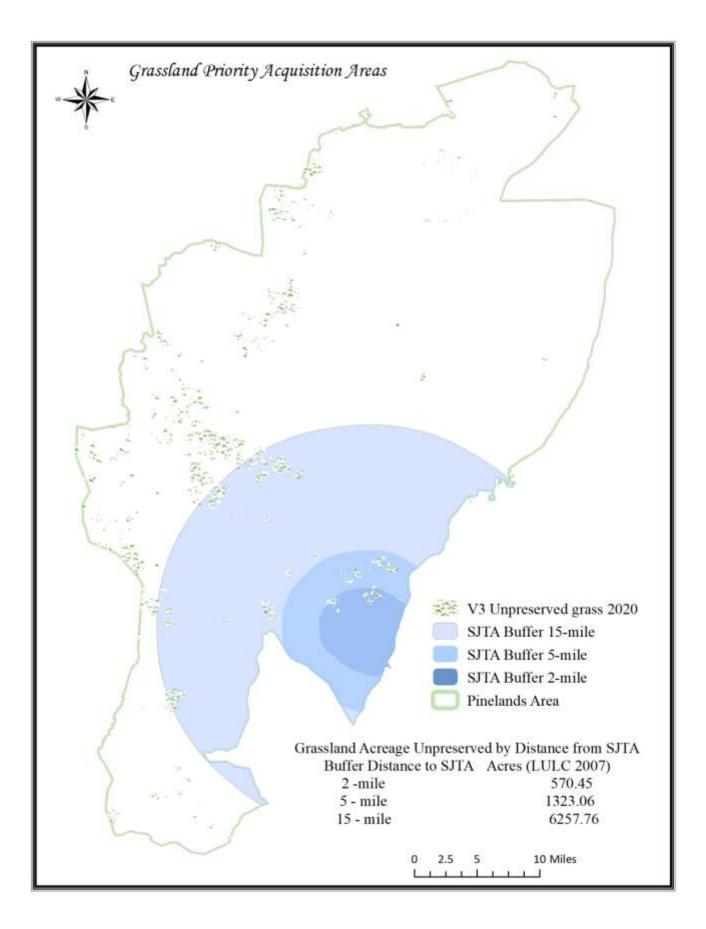
The Commission staff is proposing a new round of land acquisition, with the following recommendations:

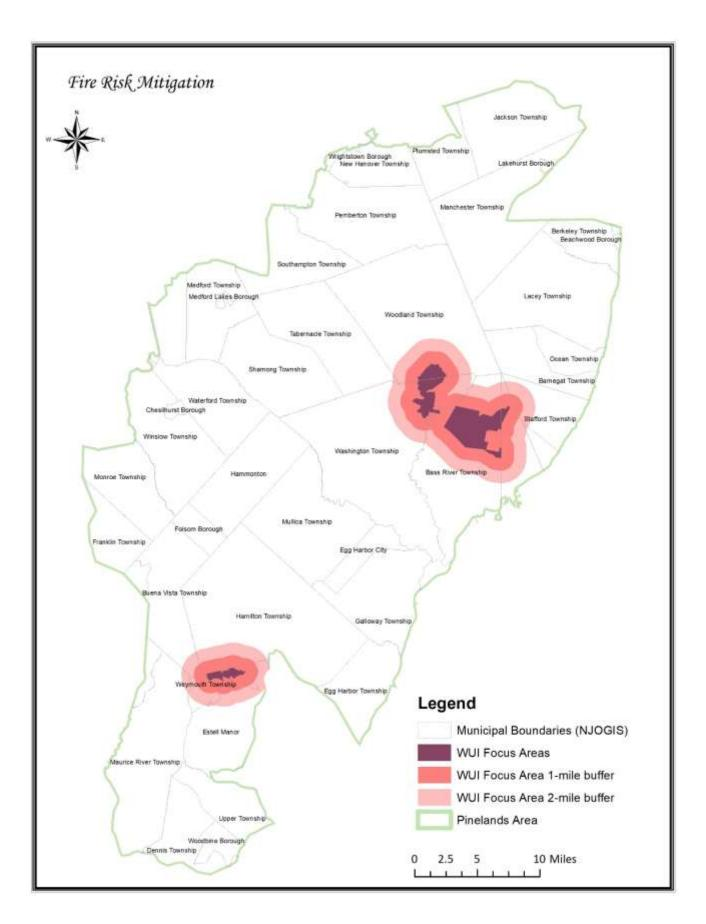
- Dedicate \$1,000,000 of the current PCF Land Acquisition account for funding of a new round of projects to permanently protect important natural, cultural, historic and agricultural resources through the purchase of land interests.
- Prioritize allocations to:
 - Sites that contain suitable habitat for threatened and endangered grassland birds centered on the SJTA site and that can be maintained as suitable grassland
 - Sites intended to offset or to mitigate climate change impacts such as the wildfire-urban interface, flood hazards, or carbon sequestration
 - Lands in areas identified for acquisition using federal funding pursuant to Section 502 of the 1978 National Parks and Recreation Act, of which approximately 12,000 acres remain unpreserved
 - The 20 Planning Areas previously identified by the Commission's Permanent Land Protection Committee as containing sensitive ground and surface water resources, threatened and endangered species habitat and unbroken forest cover, of which approximately 60% remains unpreserved; and
- Approval of the allocation of funds must be granted by:
 - The Policy and Implementation (P&I) Committee for lands located within the above "priority allocation" areas; and
 - The full Pinelands Commission for "contingency" projects on lands located outside of the "priority allocation" areas.
- Allocation of funds may be made up to a maximum 33.3% of the project's total cost, unless otherwise approved by the P&I Committee.
- Deed of Conservation Restriction language will be reviewed and tailored to the acquisition priority identified by the applicant. Deed of Conservation Restriction language from prior PCF rounds will be used as a model but will be revised to maintain grassland habitat or other important habitats.

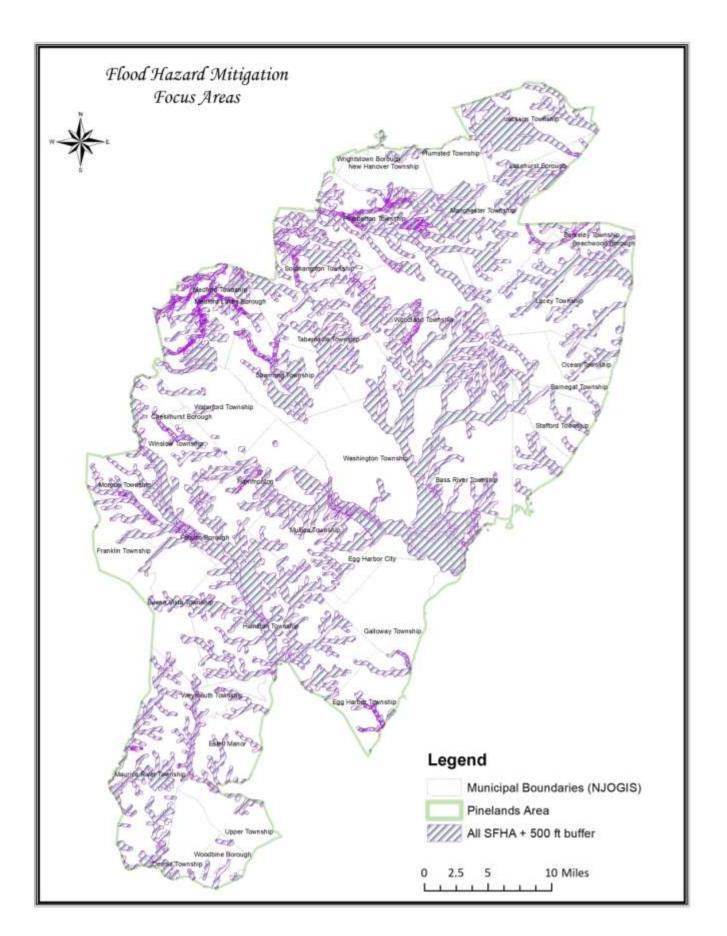
A matrix of criteria to evaluate projects is included below. The intent of this matrix is to weigh potential projects against the priorities discussed above: protecting grassland habitat, offsetting climate change impacts, continuing protection of 502 target areas and the 20 Planning areas, along with considering cost sharing and long-term monitoring and maintenance of preserved lands.

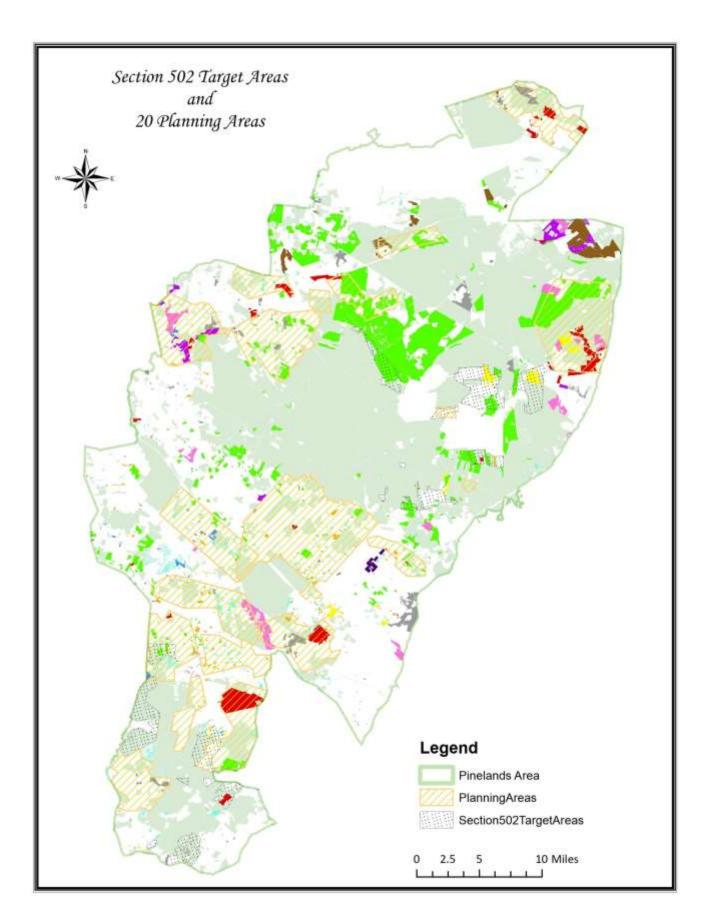
At this time, we are seeking authorization to proceed with a new round of PCF acquisition based on the outlined priorities. Upon authorization by the P&I Committee, staff will distribute information to and invite applications from local, statewide, and regional land conservation entities on or about April 7, 2021. Submitted applications will be reviewed and projects are anticipated to be recommended to the P&I Committee at its July 30, 2021 meeting.

Priority Matrix			
Factor	Low (1)	Medium (3)	High (5)
Location: Is the project	In RGA, Town, Village	In designated focus	Within a five-mile
in PCF focus area	or Rural Development	areas and PAD, SAPA,	radius of SJTA and
	Area AND none of the	APA or Forest Area	inside the State
	designated focus areas		Pinelands Area
T&E Habitats:	No state/federal T&E	T&E habitat exists	Grassland habitat exists
	habitat per NJDEP	based upon NJDEP	based upon NJDEP
	Landscape Model AND	Landscape model	Landscape model
	no NJPC and ENSP	and/or NJPC and ENSP	and/or NJPC and ENSP
	sightings	sightings	sightings
Size:	Less than 50 acres	Between 50 and 100	100 acres or more; add
		acres	3 additional points if
			greater than 500 acres
Contiguity:	Greater than one mile	Less than one mile	Contiguous with
	from preserved habitat	from known grassland	preserved habitat or
	or open space	T&E habitats but not	open space
		contiguous	
Partner Contribution:	67.7% of acquisition	At least 75%	Greater than 75%
	costs	acquisition costs	acquisition costs
Long-Term	No monitoring or	Proposed Monitoring	Established Monitoring
Maintenance	maintenance plan/ no	and maintenance plan;	and maintenance
Capability:	identified land steward	Not previously	program / Gov't.
		implemented	agency or NGO is
			prepared to manage
			land
Climate Change or	Flood Hazard	Wildfire Management	Carbon Sequestration/
Impacts of Change	Mitigation		Storage
Mitigation:			
Purpose:	Historic Preservation	Open Space	T & E or Climate
			Change











PHILIP D. MURPHY Governor SHEILA Y. OLIVER Lt. Governor

State of New Jersey

THE PINELANDS COMMISSION PO Box 359 New Lisbon, NJ 08064 (609) 894-7300 www.nj.gov/pinelands



RICHARD PRICKETT Chairman NANCY WITTENBERG Executive Director

General Information: Info@pinelands.nj.gov Application Specific Information: AppInfo@pinelands.nj.gov

MEMORANDUM

To:	CMP Policy & Implementation Committee
From:	Susan R. Grogan Mo Director of Planning
Date:	March 18, 2021
Subject:	Revised Draft Stormwater Management Amendments

Attached for the Committee's review are revised draft amendments to the Comprehensive Management Plan related to stormwater management. We've revised the amendments in response to questions and suggestions made during the Policy & Implementation Committee's February 26, 2021 meeting.

The following clarifications have been made:

- The proposed application requirements for minor development at N.J.A.C. 7:50-6.84(a)6iv(4) have been simplified. Applicants will still be required to submit a certified plan showing the location of proposed green infrastructure measures and the associated soil profile, soil permeability test elevation, soil permeability rate and the elevation of and vertical separation to the seasonal high water table. The design engineer must also certify that no proposed green infrastructure measures will adversely impact basements or septic systems. (page 4)
- The 65% nitrogen removal standard at N.J.A.C. 7:50-6.84(a)6iv(6) has been clarified to specifically state that it applies only to major development. In addition, the phrase "turf and all managed vegetated areas" has been replaced with the phrase "permanent lawn or turf areas that are specifically intended for active human use as described in N.J.A.C. 7:50-6.24(c)3". This new wording mirrors identical language used by the CMP with respect to landscaping and revegetation. (page 6)
- Language has been added to clarify that the requirement for groundwater mounding analysis at N.J.A.C. 7:50-6.84(a)(6)v(3) applies only to major development. (page 8-9)
- Language has been added to clarify that the as-built requirements at N.J.A.C. 7:50-6.84(a)6vi apply only to major development. (page 11)

Much of the discussion at the February 26th Committee meeting focused on concerns with the granting of exceptions or variances from CMP stormwater management standards. In response, staff completed a detailed review of the relevant sections of NJDEP's new stormwater regulations and also reviewed and discussed existing CMP requirements and their application over the past 15 years.

Our original proposal was to adopt all of NJDEP's waiver, variance and exemption provisions. This would have meant that certain linear public projects (roads, pedestrian accessways) might no longer have to mitigate once a demonstration was made that stormwater standards could not be met on-site. In the case of pipelines, an exemption from stormwater management requirements would have been provided at the outset. Such an outcome would have been consistent with the treatment of such projects outside the Pinelands Area. However, it would be fundamentally inconsistent with the ways in which the Commission has traditionally addressed public development in the Pinelands Area that cannot meet all CMP standards. Such development must either seek a Waiver of Strict Compliance to relieve an extraordinary hardship or satisfy a compelling public need, or seek a Memorandum of Agreement with the Commission that provides for a deviation from CMP standards. In either case, waiver or MOA, offsetting measures are required to ensure the protection of Pinelands resources. These offsetting measures most often take the form of land preservation or redemption of Pinelands Development Credits. We recommend that offsetting measures (in the form of off-site mitigation) continue to be required whenever the Commission grants relief from CMP stormwater standards for a public development application. We further recommend that no outright exemptions from stormwater management standards be provided in the CMP. This means that the Commission's standards will continue to be more stringent than those applicable in the rest of the State. We believe this is an appropriate outcome that better protects the Pinelands and is fully in keeping with long-standing Commission policy.

The draft CMP amendments reflect the following changes relative to variances and exceptions:

- For private development: municipalities will retain the ability to grant variances when stormwater management requirements cannot be met on-site. In such instances, an off-site mitigation project will be required. That mitigation project will need to be located in the Pinelands Area and within the same HUC 14 or, if necessary, HUC 11 as the proposed development. We have eliminated the requirement at N.J.A.C. 7:50-6.84(a)6vii(1) to locate the mitigation project in the same municipality as the proposed development, thereby leaving open the likely remote possibility that two municipalities might decide to coordinate their stormwater management efforts. (page 12)
- For public development: N.J.A.C. 7:50-6.84(a)6vii(2) has been revised so that <u>all</u> public development projects will be required to comply with the same mitigation requirements as private development projects. Any exception granted by the Commission for a public development project that cannot meet all stormwater standards on-site will require mitigation, even those projects that constitute linear infrastructure (e.g., roads, pedestrian accessways, pipelines). (page 13)
- For all development: N.J.A.C. 7:50-6.84(a)6vii(3) has been added to make clear that the NJDEP exemptions, exceptions and waiver provisions do not apply in the Pinelands Area unless specifically cited in the CMP. Finally, N.J.A.C. 7:50-6.84(a)6vii(4) has been added to expressly state that no variance or exception may be granted from the CMP's prohibition on direct

discharge of stormwater runoff to wetlands, wetlands transition areas or surface water bodies. (pages 13-14)

Draft CMP Amendments: Stormwater Management Revised March 16, 2021

7:50-2.11 Definitions

"HUC 11" or "hydrologic unit code 11" means an area within which water drains to a particular receiving surface water body, also known as a subwatershed, which is identified by an 11-digit hydrologic unit boundary designation, delineated within New Jersey by the United States Geological Survey.

"HUC 14" or "hydrologic unit code 14" means an area within which water drains to a particular receiving surface water body, also known as a subwatershed, which is identified by a 14-digit hydrologic unit boundary designation, delineated within New Jersey by the United States Geological Survey.

7:50-6.84 Minimum standards for point and non-point source discharges

- (a) The following point and non-point sources may be permitted in the Pinelands:
 - 6. Surface water runoff in accordance with N.J.A.C. 7:8-4.6, 5 and 6, as amended, except as modified and supplemented as follows:
 - For purposes of this section, the definitions of terms adopted by the New Jersey Department of Environmental Protection at N.J.A.C. 7:8-1.2 are incorporated herein, unless a term is defined differently at N.J.A.C. 7:50-2.11, in which case the definition in this Plan shall apply.

- ii. Runoff rate and volume, runoff quality and groundwater recharge methodologies shall comply with the following standards:
 - (1) Stormwater runoff rates and volumes shall be calculated in accordance with N.J.A.C. 7:8-5.7, except that the Rational Method for peak flow and the Modified Rational Method for hydrograph computations shall not be used; and
 - In calculating stormwater runoff using the NRCS methodology, the appropriate 24-hour rainfall depths developed by the National Oceanic and Atmospheric Administration,
 <u>https://hdsc.nws.noaa.gov/hdsc/pfds/pfds_map_cont.html?bkmrk=</u>

nj, shall be used.

- iii. Runoff shall meet the requirements set forth at N.J.A.C. 7:8-5.6 and (1) and (2) below:
 - (1) There shall be no direct discharge of stormwater runoff from any point or nonpoint source to any wetland, wetlands transition area or surface waterbody. In addition, stormwater runoff shall not be directed in such a way as to increase the volume and rate of discharge into any wetland, wetlands transition area or surface water body from that which existed prior to development of the parcel; and
 - (2) To the maximum extent practical, there shall be no direct discharge of stormwater runoff onto farm fields to protect farm crops from

damage due to flooding, erosion, and long-term saturation of cultivated crops and cropland.

- iv. Recharge standards:
 - For all major development, as defined at N.J.A.C. 7:50-2.11, the total runoff volume generated from the net increase in impervious surfaces by a 10-year, 24-hour storm shall be retained and infiltrated onsite;
 - (2) For all minor development, as defined at N.J.A.C. 7:50-2.11, that involves the construction of four or fewer dwelling units, the runoff generated from the total roof area of the dwelling(s) by a 10-year, 24-hour storm shall be retained and infiltrated as follows:
 - (A) Installation of one or more green infrastructure stormwater management measures designed in accordance with the New Jersey Stormwater Best Management Practices (BMP) Manual as defined in N.J.A.C. 7:8-1, incorporated herein by reference as amended and supplemented and available at https://www.nj.gov/dep/stormwater/bmp_manual2.htm (hereinafter referred to as "BMP Manual" or "New Jersey Stormwater Best Management Practices Manual"). Appropriate green infrastructure stormwater management measures include, but are not limited to:
 - (I) Dry wells;

- (II) Pervious pavement systems; and
- (III) Small scale bioretention systems, including, but not limited to, rain gardens;
- (3) For minor development, as defined at N.J.A.C. 7:50-2.11, that involves any nonresidential use, the following standards shall apply:
 - (A) If the proposed development will result in an increase of 1,000 square feet or more of regulated motor vehicle surfaces as defined at N.J.A.C. 7:8-1.2, the stormwater runoff quality standards contained in N.J.A.C. 7:8-5.5 shall apply. The water quality design storm volume generated from these surfaces shall be recharged onsite; and
 - (B) If the proposed development involves the grading, clearing or disturbance of an area in excess of 5,000 square feet within any five-year period, the standards for major development set forth at (a)6i through ix shall also apply;
 In order to demonstrate compliance with the requirements of (2) or
 - (4) In order to demonstrate compliance with the requirements of (2) or(3) above, applications for minor development shall include at least the following information:
 - (A) A plan, certified by a design engineer, that includes the type and location of each green infrastructure stormwater management measure and a cross section drawing of each such measure showing the associated soil profile, soil

permeability test elevation, soil permeability rate and the elevation of and vertical separation to the seasonal high water table;

- (B) A certification by the design engineer that no green infrastructure stormwater management measure will adversely impact basements or septic systems of the proposed development;
- In high pollutant loading areas (HPLA) and areas where
 stormwater runoff is exposed to source material, as defined at
 N.J.A.C. 7:8-5.4(b)3i and ii, the following additional water quality
 standards shall apply:
 - (A) The areal extent and amount of precipitation falling directly on or flowing over HPLAs and areas where stormwater is exposed to source material shall be minimized through the use of roof covers, canopies, curbing or other physical means to the maximum extent practical in order to minimize the quantity of stormwater generated from HPLA areas;
 - (B) The stormwater runoff originating from HPLAs and areas where stormwater runoff is exposed to source material shall be segregated and prohibited from co-mingling with stormwater runoff originating from the remainder of the

parcel unless it is first routed through one or more stormwater management measure required in (C), below;

- (C) The stormwater runoff from HPLAs and areas where stormwater runoff is exposed to source material shall incorporate stormwater management measures designed to reduce the post-construction load of total suspended solids (TSS) by at least 90 percent in stormwater runoff generated from the water quality design storm established in N.J.A.C. 7:8-5.5(d) using one or more of the measures identified in (I) and (II) below. In meeting this requirement, the minimum 90 percent removal of total suspended solids may be achieved by utilizing multiple stormwater management measures in series:
 - (I) Any measure designed in accordance with the New Jersey Stormwater Best Management Practices Manual to remove total suspended solids. Any such measure must be constructed to ensure that the lowest point of infiltration within the measure maintains a minimum of two feet of vertical separation from the seasonal high water table; and
 - (II) Other measures certified by the Department of Environmental Protection, including a Media
 Filtration System manufactured treatment device

with a minimum 80 percent removal of total suspended solids as verified by the New Jersey Corporation for Advanced Technology; and

- (D) If the potential for contamination of stormwater runoff by petroleum products exists onsite, prior to being conveyed to the stormwater management measure required in (C) above, the stormwater runoff from the HPLAs and areas where stormwater runoff is exposed to source material shall be conveyed through an oil/grease separator or other equivalent manufactured filtering device providing for the removal of petroleum hydrocarbons;
- (6) For all major development, as defined at N.J.A.C. 7:50-2.11, stormwater management measures shall be designed to achieve a minimum of 65% reduction of the post-construction total nitrogen load from the developed site, including permanent lawn or turf areas that are specifically intended for active human use as described in N.J.A.C. 7:50-6.24(c)3, in stormwater runoff generated from the water quality design storm. In achieving a minimum 65% reduction of total nitrogen, the design of the site shall include green infrastructure in accordance with the BMP Manual and shall optimize nutrient removal. The minimum 65% total nitrogen reduction may be achieved by using a singular stormwater management measure or multiple stormwater management measures in series.

- v. Stormwater management measure design, siting and construction standards:
 - Stormwater management measures designed to infiltrate stormwater shall be designed, constructed and maintained to provide a minimum separation of at least two feet between the elevation of the lowest point of infiltration and the seasonal high water table;
 - (2) Stormwater management measures designed to infiltrate stormwater shall be sited in suitable soils verified by testing to have permeability rates between one and 20 inches per hour. A factor of safety of two shall be applied to the soil's permeability rate in determining the infiltration measure's design permeability rate. If such soils do not exist on the parcel proposed for development or if it is demonstrated that it is not practical for engineering, environmental or safety reasons to site the stormwater infiltration measures(s) in such soils, the stormwater infiltration measure(s) may be sited in soils verified by testing to have permeability rates in excess of 20 inches per hour, provided that stormwater is routed through a bioretention system prior to infiltration. Said bioretention system shall be designed, installed and maintained in accordance with the New Jersey Stormwater Best Management Practices Manual;
 - (3) For all major development, as defined at N.J.A.C. 7:50-2.11, groundwater mounding analysis shall be required for purposes of assessing the hydraulic impacts of mounding of the water table resulting from infiltration of stormwater runoff from the maximum storm designed for infiltration. The mounding analysis shall provide details and supporting

documentation on the methodology used. Groundwater mounds shall not cause stormwater or groundwater to breakout to the land surface or cause adverse impacts to adjacent water bodies, wetlands or subsurface structures, including, but not limited to basements and septic systems. Where the mounding analysis identifies adverse impacts, the stormwater management measure shall be redesigned or relocated, as appropriate;

- (4) The use of stormwater management measures that are smaller in size and distributed spatially throughout the parcel, rather than the use of a single, larger stormwater management measure shall be required;
- (5) Methods of treating stormwater prior to entering any stormwater management measure shall be incorporated into the design of the stormwater management measure to the maximum extent practical.
- (6) To avoid sedimentation that may result in clogging and reduction of infiltration capability and to maintain maximum soil infiltration capacity, the construction of stormwater management measures that rely upon infiltration shall be managed in accordance with the following standards:
 - (A) No stormwater management measure shall be placed into operation until its drainage area has been completely stabilized. Instead, upstream runoff shall be diverted around the measure and into separate, temporary stormwater management facilities and sediment basins. Such temporary facilities and basins shall be installed and utilized for stormwater management and sediment

control until stabilization is achieved in accordance with N.J.A.C. 2:90, Standards for Soil Erosion and Sediment Control in New Jersey;

- (B) If, for engineering, environmental or safety reasons, temporary stormwater management facilities and sediment basins cannot be constructed on the parcel in accordance with (A) above, the stormwater management measure may be placed into operation prior to the complete stabilization of its drainage area provided that the measure's bottom during this period is constructed at a depth at least two feet higher than its final design elevation. When the drainage area has been completely stabilized, all accumulated sediment shall be removed from the stormwater management measure, which shall then be excavated to its final design elevation; and
- (C) To avoid compacting the soils below a stormwater management measure designed to infiltrate stormwater, no heavy equipment, such as backhoes, dump trucks or bulldozers shall be permitted to operate within the footprint of the stormwater management measure. All excavation required to construct a stormwater management measure that relies on infiltration shall be performed by equipment placed outside the footprint of the stormwater management measure. If this is not possible, the soils within the excavated area shall be renovated and tilled after construction is

completed. Earthwork associated with stormwater management measure construction, including excavation, grading, cutting or filling, shall not be performed when soil moisture content is above the lower plastic limit.

- (7) Dry wells shall be designed to prevent access by amphibian and reptiles.
- vi. As-built requirements for major development, as defined at N.J.A.C. 7:50-2.11:
 - (1) After all construction activities have been completed on the parcel and finished grade has been established in each stormwater management measure designed to infiltrate stormwater, replicate post-development permeability tests shall be conducted to determine if as-built soil permeability rates are consistent with design permeability rates. The results of such tests shall be submitted to the municipal engineer or other appropriate reviewing engineer. If the results of the post-development permeability tests fail to achieve the minimum required design permeability rate, utilizing a factor of safety of two, the stormwater management measure shall be renovated and re-tested until the required permeability rates are achieved; and
 - (2) After all construction activities and required field testing have been completed on the parcel, as-built plans, including as-built elevations of all stormwater management measures shall be submitted to the municipal engineer or other appropriate reviewing engineer to serve as a document of record. Based upon that engineer's review of the as-built plans, all

corrections or remedial actions deemed necessary due to the failure to comply with design standards and/or for any reason concerning public health or safety, shall be completed by the applicant. In lieu of review by the municipal engineer, the municipality may engage a licensed professional engineer to review the as-built plans and charge the applicant for all costs associated with such review; and

vii. Exceptions:

- (1) For applications submitted pursuant to N.J.A.C. 7:50-4.31 through 4.50, a municipality may grant a variance in accordance with N.J.A.C. 7:8-4.6, as amended, from the on-site design and performance standards for green infrastructure, the standards for groundwater recharge, stormwater runoff quality, and stormwater runoff quantity at N.J.A.C. 7:8-5.3, 5.4, 5.5, and 5.6, and the on-site recharge standards set forth at (a)6iv above, provided that:
 - (A) All mitigation projects shall be located in the Pinelands Area and same HUC 14 as the parcel proposed for development. If the applicant demonstrates that no such mitigation project is available, the municipality may approve a variance that provides for mitigation within the same HUC 11 as the parcel proposed for development, provided the mitigation project is located in the Pinelands Area;

- (B) The proposed mitigation project shall be consistent with the stormwater management plan certified by the Commission pursuant to N.J.A.C. 7:50-3 for the municipality in which the proposed mitigation project is located, unless said stormwater plan does not identify appropriate parcels or projects where mitigation may occur; and
- (C) Any variance from the on-site recharge standards set forth at (a)6iv above shall require that the total volume of stormwater infiltrated by the mitigation project equals or exceeds the volume required by (a)6iv.
- (2) For applications submitted pursuant to N.J.A.C. 7:50-4.51 through 4.60, the Commission may grant an exception in accordance with the standards contained in N.J.A.C. 7:50-4.6, as amended, from the on-site design and performance standards for green infrastructure, the standards for groundwater recharge, stormwater runoff quality, and stormwater runoff quantity at N.J.A.C. 7:8-5.3, 5.4, 5.5, and 5.6, and on-site recharge standards set forth at (a)6iv above, provided the conditions set forth at (1) above are met.
- Unless specifically included in (1) or (2) above, the exemptions,
 exceptions, applicability standards and waivers of strict compliance for
 stormwater management described in N.J.A.C. 7:8 shall not apply.
- (4) No variances or exceptions shall be granted from iii(1), above, which prohibits the direct discharge of stormwater runoff to any wetland,

wetlands transition area or surface waterbody and the direction of stormwater runoff in such a way as to increase in volume and rate of discharge into any wetland, wetlands transition area or surface water body from that which existed prior to development of the parcel.

- viii. Maintenance standards:
 - (1) For all major development, as defined at N.J.A.C. 7:50-2.11, the following standards shall apply:
 - (A) Maintenance plans shall be required pursuant to N.J.A.C. 7:8-5.8 and shall be supplemented to include reporting of inspection and repair activities. Said plans shall include accurate and comprehensive drawings of all stormwater management measures on a parcel, including the specific latitude and longitude and block/lot number of each stormwater management measure. Maintenance plans shall specify that an inspection, maintenance and repair report will be updated and submitted annually to the municipality;
 - (B) Stormwater management measure easements shall be provided by the property owner as necessary for facility inspections and maintenance and preservation of stormwater runoff conveyance, infiltration, and detention areas and facilities. The purpose of the easement shall be specified in the maintenance agreement; and
 - (C) An adequate means of ensuring permanent financing of the inspection, maintenance, repair and replacement plan shall be

implemented and shall be detailed in the maintenance plan. Financing methods shall include, but not be limited to:

- (I) The assumption of the inspection and maintenance program by a municipality, county, public utility or homeowners association; or
- (II) The required payment of fees to a municipal stormwater fund in an amount equivalent to the cost of both ongoing maintenance activities and necessary structural replacements.
- (2) For all minor development, as defined at N.J.A.C. 7:50-2.11, the following standards shall apply:
 - (A) Maintenance plans shall be required for all stormwater management measures installed in accordance with (a)6iv(2) and (3), above. The BMP Manual may be utilized as a guide for developing maintenance plans which shall include, at minimum:
 - (1) A copy of the certified plan required pursuant to (a)6iv(4);
 - (2) A description of the required maintenance activities for each stormwater management measure; and
 - (3) The frequency of each required maintenance activity.
 - (B) Responsibility for maintenance of stormwater management measures may be assigned or transferred to the owner or tenant of the parcel.

ix. Unless specifically mandated pursuant to (a)6i through viii above, the New Jersey
 Stormwater Best Management Practices Manual may be utilized as a guide in
 determining the extent to which stormwater management activities and measures
 meet the standards of (a)6i through viii above.

Email from Mark Demitroff

From: Mark Demitroff [mailto:mark@buckhorn-gsi.com]
Sent: Monday, March 1, 2021 1:38 PM
To: AppInfo, PC
Subject: [EXTERNAL] Attn: Pinelands Policy and Implementation Committee

Dear Pinelands Policy and Implementation Committee,

During the PP&IC meeting of February 26, 2021 you made a request for feedback from the public related to Pinelands redevelopment.

In response I seek PP&IC's opinion on three issues related to Pinelands redevelopment (1-3, below).

1) What are PP&IC's thoughts on the invocation of eminent domain, a development-tool power not in the CMP?

Eminent domain is vested in State Development and Redevelopment Law, but not addressed in the CMP. Personally, I find it unsettling that the Pinelands Commission would imperil the very people and their cultural resources that they are charged to protect for the benefit of an outside entity.

YOUR PROPERTY MAY BE CONDEMN

97 | 13 | 2005 Posted by bill Mark & Comments / Questions (0)

AN EMINENT DOMAIN EUPHEMISM: An Area in Need of Redevelopment

NOTICE - YOUR PROPERTY MAY BE CONDEMNED

If you own a property in an "area in need of redevelopment," ta.k.a "blighted area") you might expect to see those exact words at the top of the notice you receive from the municipality prior to passing the ordinance which declares your property will be included in the area of the redevelopment project.

Think again. What you are likely to receive is something that begins like this:

TO: ALL PROPERTY OWNERS WITHIN THE BOUNDRIES OF THE PROPOSED RICHLAND REDEVELOPMENT AREA; AND; TO: PROPERTY OWNERS AND PARTIES IN INTEREST WITHIN 200 FT. OF THE BOUNDRY OF THE <u>RICHLAND REDEVELOPMENT AREA</u> PLEASE TAKE NOTICE that on Monday July 18, 2005, at 8:00 p.m. a hearing will be held before the Buena Vista Township Committee at the Municipal Building, 890 Harding Highway, Buena, New Jersey, to determine whether certain property more fully described below, or any part thereof, should or should not be designated a "Redevelopment Area" in accordance with the New Jersey Local Redevelopment and Housing Law, N.J.S.A, 48:12A-1 et seq.

This notice is typical of the kind we have seen in Bloomfield, Long Branch, Jersey City, and other municipalities which have undertaken redevelopment projects. Many owners have not understood, ignored, or simply not been served personally with notice of the pending muncipal action. None of the notices alert the property owner to the prospect of condemnation through eminent domain proceedings after the ordinance is adopted. The notice provision of the Local Redevelopment Housing La must be changed. It must mandate personal service by certil the property owner and, when there is publication in the new both notices must say clearly that the properties included m acquired by eminent domain proceedings by the municipalit

The current practice is for the notice to list the properties by block. Sometimes only the street boundaries are given, like t the Press of Atlantic City published on July 8 about the <u>Bichli</u> <u>Redevelopment Project</u> in Buena Vista Township in Atlantic C see a copy of the text of the notice, click on the link and you <u>New Jersey Public Notice</u> website, a public service by the mei New Jersey Press Association. Of course, the hard-copy new of the adoption of the ordinance, which must be published t printed in 6 pt. font and can only be read with a magnifying

We suggest that property owners visit the <u>New Jersey Public</u> website and perform a search for "an area in need of redevel their county to keep abreast of the activities of their elected proposed projects that may affect them.

The Passaic Redevelopment Agency justified taking Shennett Executive Director Donna Rendeiro said, "I don't believe we s property. We did what we were legally required to do."

This is not enough. The notice requirement does not spell of what the ultimate outcome will be; in this case, condemnate acquisition of the property through eminent domain process this due process?

Shennett, the son of sharecroppers, says it best: "My great i me this house and always tried to keep it all straight thn years. And they just came and took it. There ain't no goo here."

p.s., in the case of Richland Village numerous statutes were violated; *e.g.*, no public notice, no planning board hearing, no required resolution to move ahead with redevelopment. The above notice was about a meaningless courtesy hearing.

2) Where does a Pinelands resident go when redevelopment rules are violated within the PNR?

I have been repeatedly told that the Pinelands Commission does not certify redevelopment plans. However, this capture of your presentation slide leaves an impression that you do.

Pinelands Commission certification of redevelopment plans											Brad Lanute
Comm	lssion r	eview	/ proc	ess of	redeve	lopm	ent pl	ans			
	ne as th J.A.C. 7			ny oth	ier ame	ndme	nt to a	municipo	ality's land use	ordinances	
				rts for le	nduses	ondin	tencitie	(subchap	ter SL		
Contraction of the second	이 가지, 여기, 말을 했다.	Last in a trible	at a second a second second	15. N. (1966) (1987)		CALL STREET		ubchapter			
Certifie	ed rede	velop	ment	plans	by Pine	eland	s man	agemen	t area		
	PAD	SAPA	FA	АРА	RDA	PV	PT	RGA	ownship-Wid	e Total	
Total	1.	•			3	5	17	28	3**	56***	
**Gallow	Landfill Re ay, Hamilt n College	on, and	Mourice	River Too		t Plan in	cuded k	and within b	oth RGA and RDA		

• On multiple occasions the PC indicated they had no such authority (see attached item "a").

• In addition, the DCA indicated it has no authority to review or enforce Pinelands redevelopment rules (development tools):

In addition, you inquired as to whether the Office of Smart Growth was aware of six points relating to the project. While we are aware that you have concerns regarding the process by which the Township has conducted their redevelopment activity, that issue must be addressed at the local level. The Office of Smart Growth has not been actively involved in assisting Buena Vista Township in its redevelopment efforts, and as a result is unable to comment on their activities.

(*above*) Excerpt from DCA's Acting Executive Director, D. Rendeiro, Office of Smart Growth, response to M. Demitroff's query, October 1, 2009.

• In addition, the NJ LFB indicated it has no authority to review or enforce Pinelands redevelopment rule:

was secured. (or attempted to be secured). Please also be advised that the Board has no jurisdiction over the Pinelands Commission, the Local Redevelopment and Housing Law or the Municipal Land Use Law It is suggested that you speak to a private attorney concerning the possibility of filing civil action to represent your interests in a court of law.

(above) Excerpt from NJLFB Chair, T. Neff, response to M. Demitroff's query, February 28, 2011

Please note that even the State Attorney General was unable to articulate who had authority over Pinelands Redevelopment, but her note to me seems to place the issue into the Pinelands Commission's bailiwick (*see* excerpt from letter from M. Demitroff to the Directory of Planning Advocacy, March 26, 2012).

REDEVELOPMENT LACKS OVERSIGHT – There doesn't seem to be an entity that has oversight of Pinelands redevelopment law. PC plan endorsement only provides an illusion of due process. In practice, State redevelopment statutes (development tools) can be cited but then can be ignored with impunity within the PNR. We are left with better redevelopment safeguards outside the PNR than within.

3) Can PP&IC respond to three questions that were proposed to Mr. Horner on a couple occasions (see attached)?

In absence of his formal response I was hoping that PP&IC would provide their opinion on the matter by responding to those yet-open questions.

Sincerely,

Mark Demitroff


------ Forwarded Message ------Subject:Attn: Mr Chuck Horner Date:Wed, 17 Apr 2019 09:38:03 -0400 From:Mark Demitroff smalle:mark@buckhorn-gsi.com To:AppInfo smalle:mark@buckhorn-gsi.com

Mr. Horner,

Attached is a request for clarification in response to our recent phone conversation.

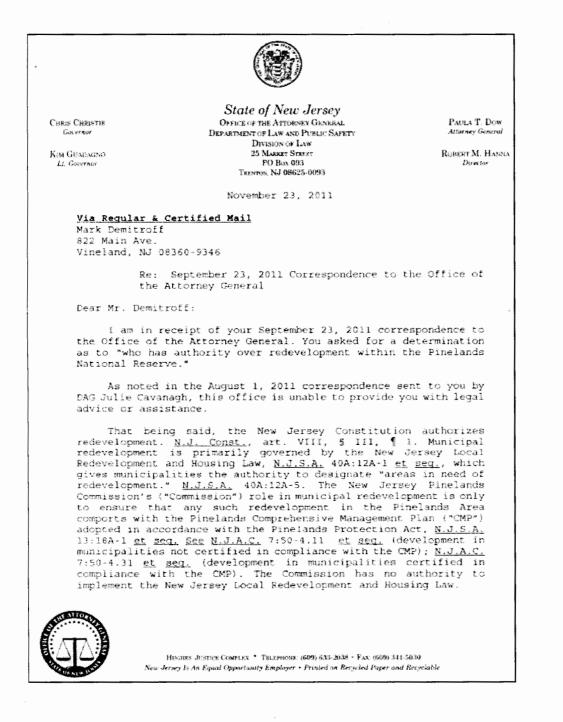
Please respond,

Mark Demitroff



March 1, 2021 email from Mark Demitroff Attachment A

PAGE9



PAGE 10

November 23, 2011 Page 2

Finally, it should be clarified that, since your letter asks who has authority over redevelopment in the "Pinelands National Reserve," the Commission's authority is limited to the "Pinelands Area" as defined by N.J.S.A. 13:18A-11. See also N.J.S.A. 13:18A-3; N.J.S.A. 13:18A-8. Although the CMP constitutes the management plan called for by the National Parks and Recreation Act of 1978, 16 U.S.C. \$4711(f), the Commission's jurisdiction is limited to those portions of the Pinelands National Reserve that overlap with the Pinelands Area. The New Jersey Department of Environmental Protection has primary jurisdiction over those portions of the Pinelands National Reserve located outside the Pinelands Area within the Coastal Area. See N.J.S.A. 13:18A-23 and N.J.A.C. 7:7E-3.44 which provides that "[w] ithin the Pinelands National Reserve, the Pinelands Commission will serve as a reviewing agency for the coastal construction permit applications."

Sincerely yours,

PAULA T. DOW ATTORNEY GENERAL OF NEW JERSEY

By: N4 Kristen D. Heinzerling

Deputy Attorney General

C: AAG Kevin Auerbacher AAG Robert H. Stoloff DAG John Renella DAG Christine Piatek

856 696-9759 Telephone 822 MAIN AVENUE VINELAND, NJ 08360-9346 ADDRESS

Mark Demitroff email 03-01-2021 Attachment B

MARK DEMITROFF 822 MAIN AVENUE, VINELAND (RICHLAND), NJ 08360-9346

RE: REDEVELOPMENT ISSUES

Three Questions...

Pinelands Commission PO Box 359 New Lisbon, NJ 08064

Attn: Mr. Chuck Horner

Mr. Horner,

April 17, 2019

Thank you for your phone conversation on the morning of April 16. The gist of the conversation was that the Pinelands Commission (PC) does not approve redevelopment *per se*, but delegates that process to the Department of Community Affairs (DCA).

I already knew that position, as evinced in recent testimony (January 03, 2019) to the Proposed Amendment of the Pinelands Infrastructure Master Plan (PIMP). My testimony in part states:

a – On multiple occasions the PC indicated they had no such authority;

The third reason for your appeal request is alleged deficiencies by Buena Vista Township under the New Jersey Local Redevelopment and Housing Law, The Pinelands Commission has no authority to enforce the requirements of this Law. The Commission's authority is limited to its enabling act, the Pinelands Protection Act. The Executive Director's recommended approval

(*above*) Excerpt from a letter by Pinelands Senior Counselor S. Roth to M. Demitroff denying his appeal to the Office of Administrative Law, May 12, 2010, even though I lived within 200-feet of the parcel in question and was not notified pursuant to N.J.S.A. 40:55D-12.

With respect to the question concerning the review and enforcement of local redevelopment and housing laws, the Executive Director would only submit that the Pinelands Commission's authority is limited to determinations of whether municipal redevelopment plans are consistent with the Pinelands Protection Act and the Comprehensive Management Plan. The Commission does not have the authority to review or enforce local redevelopment and housing laws. To the

(*above*) Excerpt from CMP Policy & Implementation Committee Meeting, September 24, 2010.

856 696-2527 <u>MARK@BUCKHORN-GSI.COM</u> TELEPHONE E-MAIL Permitting, of this comment. <u>Public Comment:</u> Additional comments regarding "redevelopment lands" and authority of the Township Engineer to proceed with developing Sawmill Park were offered by the commentor. <u>Staff Response:</u> These matters are not regulated by the Commission.

(*above*) Excerpt from Pinelands Commission Report on an Application for Public Development, June 24, 2011.

Your supposition was that the DCA approves redevelopment plans in the Pinelands National Reserve. I disagreed and directed you to the PIMP testimony that neither DCA or the Local Finance Board (LFB) have any standing to do so:

b – *The DCA indicated it has no authority to review or enforce Pinelands redevelopment rules;*

In addition, you inquired as to whether the Office of Smart Growth was aware of six points relating to the project. While we are aware that you have concerns regarding the process by which the Township has conducted their redevelopment activity, that issue must be addressed at the local level. The Office of Smart Growth has not been actively involved in assisting Buena Vista Township in its redevelopment efforts, and as a result is unable to comment on their activities.

(*above*) Excerpt from DCA's Acting Executive Director, D. Rendeiro, Office of Smart Growth, response to M. Demitroff's query, October 1, 2009.

c – The NJ LFB indicated it has no authority to review or enforce Pinelands redevelopment rules;

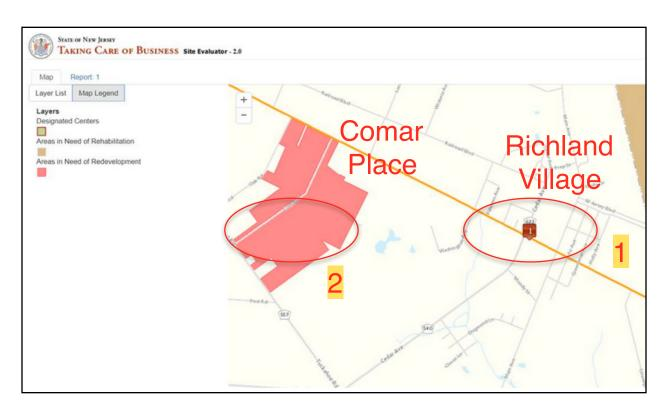
was secured, (or attempted to be secured). Please also be advised that the Board has no jurisdiction over the Pinelands Commission, the Local Redevelopment and Housing Law or the Municipal Land Use Law. It is suggested that you speak to a private attorney concerning the possibility of filing civil action to represent your interests in a court of law.

(*above*) Excerpt from NJLFB Chair, T. Neff, response to M. Demitroff's query, February 28, 2011.

For reasons stated in my PIMP testimony (*see* Discussion arguments 1–6), redevelopment does not exist in the Pinelands National Reserve and by extension in Buena Vista Township (BVT).

In BVT example, Richland Village (#1) is not recognized by the DCA as a bonafide "Area in Need of Redevelopment" on the State's current official redevelopment map. However, the State does recognize BVT redevelopment at Comar Place even though that development in plan is largely neither within a designated growth zone (i.e., Pinelands Town, Village).

PAGE 3



Map of Areas in Need of Redevelopment, accessed April 16, 2019. https://njgin.state.nj.us/OIT_BusinessMap2/

In reminder, you (Mr. Horner) deferred to the DCA as the entity in charge of redevelopment. It appears that Richland Village (#1) is not a DCA officially recognized redevelopment zone, although Comar Place (#2) is an officially recognized redevelopment zone even though it is largely not within a growth zone. To the latter the DCA approved a redevelopment zone that is in direct conflict with the ruling Comprehensive Management Plan, as it is not in a growth area.

In essence Buena Vista Township is wrongfully and—in deception improperly invoking redevelopment for their own economic benefit. The Pinelands Commission has a custodial duty to address the issue, particularly if fraud is involved. Please respond to these three BVT Pinelands redevelopment-related questions:

- 1) Can BVT commence in Richland Village redevelopment if the DCA does not recognize its extant?
- 2) Can BVT commence in Comar Place redevelopment if the DCA has errantly recognized its extant, but to do so is in conflict with local zoning and in State-issued redevelopment statutes?
- 3) Can BVT conduct Richland Village redevelopment as both the (re)developer and the redevelopment entity so as to circumvent their own Planning and Zoning Board, which I argue is in violation with their Pinelands approved master plan and redevelopment plan?

I await your response.

Sincerely,

Mark Demitroff



PHILIP D. MURPHY Governor SHEILA Y. OLIVER Lt. Governor

State of New Jersey

THE PINELANDS COMMISSION PO Box 359 New Lisbon, NJ 08064 (609) 894-7300 www.nj.gov/pinelands



RICHARD PRICKETT Chairman NANCY WITTENBERG Executive Director

General Information: Info@pinelands.nj.gov Application Specific Information: AppInfo@pinelands.nj.gov

March 17, 2021

Mark Demitroff 822 Main Avenue Vineland, NJ 08360-9346

Dear Mr. Demitroff:

I am writing to confirm receipt of your March 1, 2021 email about redevelopment in the Pinelands. Your email and attachments will be shared with all CMP Policy & Implementation Committee members prior to their next meeting.

Based on your March 1, 2021 email and prior correspondence with our office, it is clear that your questions largely relate to the process a municipality undertakes to determine whether a particular area or property qualifies as an area in need of redevelopment under the Local Redevelopment and Housing Law. Your additional questions are focused on the review of such designations by the New Jersey Department of Community Affairs (NJDCA) and actions taken by a municipality subsequent to DCA's review. Specific issues raised in your most recent email include the use of eminent domain in redevelopment areas and what recourse a Pinelands resident has when a municipality violates "redevelopment rules".

As we've discussed with you on many occasions over the years, the Commission does not enforce the Local Redevelopment and Housing Law. The Commission is not responsible for determining whether a Pinelands municipality has appropriately followed the procedures set forth in the Local Redevelopment and Housing Law for designation of a redevelopment or rehabilitation area. The Commission's authority is limited to determining whether a redevelopment plan, adopted by municipal ordinance, is consistent with the Comprehensive Management Plan (CMP). The Commission also is responsible for determining whether any proposed development projects in the Pinelands Area comply with CMP land use and environmental standards.

The CMP does not authorize, limit or otherwise refer to the use of eminent domain in redevelopment areas or elsewhere in the Pinelands. Other aspects of the Local Redevelopment and Housing Law, including the designation of redevelopment entities, notification of property owners, negotiation of financial incentives and the NJDCA's review process, are similarly not addressed by the CMP or regulated by the Pinelands Commission. As such, they have no bearing on the Commission's determination as to whether or not an application for development is consistent with the CMP.

If a Pinelands resident believes that a municipality has violated the Local Redevelopment and Housing Law, he or she should consider contacting an attorney to discuss potential legal options to address the matter.

Sincerely,

Susan R. Bropen

Susan R. Grogan, P.P., AICP Director of Planning



PHILIP D. MURPHY Governor SHEILA Y. OLIVER Lt. Governor

State of New Jersey

THE PINELANDS COMMISSION PO Box 359 New Lisbon, NJ 08064 (609) 894-7300 www.nj.gov/pinelands



RICHARD PRICKETT Chairman NANCY WITTENBERG Executive Director

General Information: Info@pinelands.nj.gov Application Specific Information: AppInfo@pinelands.nj.gov

February 7, 2020

Mr. Mark Demitroff 822 Main Avenue Vineland, N.J. 08360

Re: Municipal Redevelopment Plans in the Pinelands Area

Dear Mr. Demitroff:

I am writing in response to your letter inquiring as to the relationship between municipal "Redevelopment Plans" in the State of New Jersey and the Pinelands Comprehensive Management Plan (CMP).

Although your letter specifically inquires about Buena Vista Township, this letter addresses the relationship of all municipal Redevelopment Plans in the Pinelands Area, including Buena Vista Township's, to the CMP.

In the Pinelands Area, any municipal Redevelopment Plan is subject to the same Pinelands Commission review and certification (approval) process as any other Pinelands Area municipal land use or zoning ordinance. The Commission reviews any Redevelopment Plan for consistency with all requirements of the CMP. Until the Commission certifies (approves) a Redevelopment Plan, it does not take effect. In addition, no actual development that is proposed in a Redevelopment Plan can occur until a development application is approved by the Commission in accordance with the provisions of the CMP.

I also wanted to note that it remains necessary for a municipality/applicant to secure all other approvals or permits that may be required by other agencies in the State of New Jersey.

Except as applicable to the Commission's regulations, I do not have the expertise or knowledge to offer guidance on the role and requirements of the New Jersey Department of Community Affairs and New Jersey municipalities with respect to the designation of redevelopment areas or the adoption, review, approval and implementation of Redevelopment Plans.

I hope this letter clarifies the role of the Pinelands Commission with Redevelopment Plans in the Pinelands Area.

Please do not hesitate to contact me with any questions.

Sincerely Charles M. Horner, P.P.

Director of Regulatory Programs