Hunterdon County Cross-Acceptance

Public Meeting

August 27, 2007

Cross-Acceptance

- Process to Obtain Input on State Plan From Counties
 & Municipalities
- Addresses Policy Issues & State Plan Policy Map
- Meetings Regarding All 21 Counties
- Input From All State Departments & Agencies
- Extensive Meetings Before Tonight
 - Internal Meeting At OSG
 - Inter-agency Meeting with All Relevant State Agencies
 - Staff-to-Staff Meeting with County Planning Staff
 - Final Public Meeting
- No Final Decisions on Policies Before End of Process
- We Are Hear to Listen to County's Interests

County Negotiations

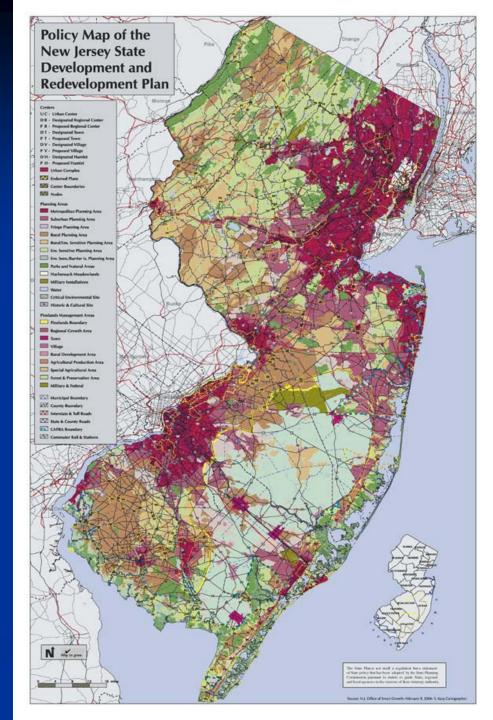
- Preliminary State Plan Map
- County Submissions for Proposed Changes
- Statement of Agreements & Disagreements
- Negotiation Agenda
- Final Resolution of Agreements & Disagreements
- Summary of Staff-to-Staff Meeting

CROSS-ACCEPTANCE III SCHEDULE

Dates	Internal OSG	Agency Meetings	Staff-to Staff Meetings	Public Meetings
	intornal coc	Agency meetings	otali to otali mootingo	T done meetings
08/14/06 To 09/08/06	(1) Bergen 08/15/06 (2) Passaic 08/15/06 (3) Hudson 08/22/06 (4) Essex 08/29/06 (5) Union 08/29/06	(1) Bergen 09/07/06 (2) Passaic 09/07/06		
09/11/06 To 10/13/06	(6) Middlesex 09/05/06 (7) Monmouth 09/05/06 (8) Cumberland 09/12/06 (9) Camden 09/12/06 (10) Atlantic 09/19/06 (11) Salem 09/19/06 (12) Cape May 09/26/06 (13) Gloucester 09/26/06 (14) Mercer 10/10/06 (15) Sussex 10/10/06	(3) Hudson 09/14/06 (4) Essex 09/21/06 (5) Union 09/21/06 (6) Middlesex 09/29/06 (7) Monmouth 09/29/06 (8) Cumberland 10/05/06 (9) Camden 10/05/06 (10) Atlantic 10/12/06 (11) Salem 10/12/06	(1) Passaic 09/22/06 (2) Hudson 09/29/06 (3) Essex 10/13/06	
10/16/06 To 12/01/06	(16) Somerset 10/17/06 (17) Ocean 10/17/06 (18) Warren 10/17/06 (19) Burlington 10/27/06 (20) Morris 11/17/06	(12) Gloucester 10/19/06 (13) Cape May 10/19/06 (14) Mercer 10/26/06 (15) Sussex 11/02/06 (16) Warren 11/09/06 (17) Somerset 11/30/06	(4) Union 10/23/06 (5) Atlantic 11/21/06 (6) Cumberland 11/29/06	
12/04/06 To 02/02/07		(18) Ocean 12/07/06 (19) Morris 12/07/06 (20) Burlington 12/14/06	(7) Warren 12/13/06 (8) Sussex 12/19/06 (9) Cape May 12/21/06 (10) Gloucester 01/29/07 (11) Middlesex 02/02/07	(1) Atlantic 01/29/07 (2) Hudson 01/31/07
02/05/07 To 03/09/07	(21) Hunterdon 02/16/07	(21) Hunterdon 03/08/07	(12) Salem 02/28/07	(3) Sussex 02/22/07 (4) Cumberland 02/28/07 (5) Passaic 03/07/07
03/10/07 To 04/30/07			(13) Bergen 03/20/07 (14) Burlington 03/22/07 (15) Mercer 03/29/07 (16) Ocean 04/12/07 (17) Monmouth 04/24/07 (18) Somerset 04/26/07	(6) Cape May 03/20/07 (7) Gloucester 03/29/07 (8) Union 04/03/07 (9) Salem 04/17/07 (10) Burlington 04/18/07
05/01/07 To 06/14/07			(19) Morris 05/23/07	(11) Essex 05/03/07 (12) Bergen 05/08/07 (13) Warren 05/16/07 (14) Somerset 05/30/07 (15) Middlesex 06/14/07
06/15/07 To 08/31/07			(20) Hunterdon 07/16/07 (21) Camden 08/01/07	(16) Mercer 07/11/07 (17) Ocean 08/16/07 (18) Monmouth 08/21/07 (19) Hunterdon 08/27/07 (20) Morris 08/29/07 Camden

The State Plan Policy Map

- Graphic Depiction of State
 Plan Policies Regarding
 Growth & Preservation
- Five Planning Areas
- Deal with Diversity of Planning Goals
- Meet Challenge of Preserving Diverse Resources
- Help Plan the Nation's Most Densely Populated State



New Jersey County Characteristics					
County	Population	Land	Density		
Atlantic	252,552	561	450		
Bergen	884,118	234	3,775		
Burlington	423,394	805	526		
Camden	508,932	222	2,289		

255

489

126

325

430

226

310

472

469

636

185

338

305

521

103

358

7,417

401

229

784

283

1,552

2,422

1,303

1,002

2,639

803

976

276

286

1,134

5,059

6,285

102,326

146,438

793,633

254,673

608,975

121,989

350,761

750,162

615,301

470,212

510,916

489,049

297,490

144,166

522,541

102,437

8,414,350

Essex

Cape May

Gloucester

Hunterdon

Middlesex

Monmouth

Mercer

Morris

Ocean

Passaic

Somerset

Sussex

Union

Warren

Total

Cumberland

State Plan Policies

- More Important Than Map
- Discussed Policies Will Become Part of State Plan Where There Is Consensus
- Policies Need To Be Broadly Applicable
- Cover Wide Range of Topics
- Largest Portion Of Staff-to-Staff Meetings Spent on Policies
- State Plan is Advisory
- Local Government Still Controls Local Zoning

Goals of State Plan Policies

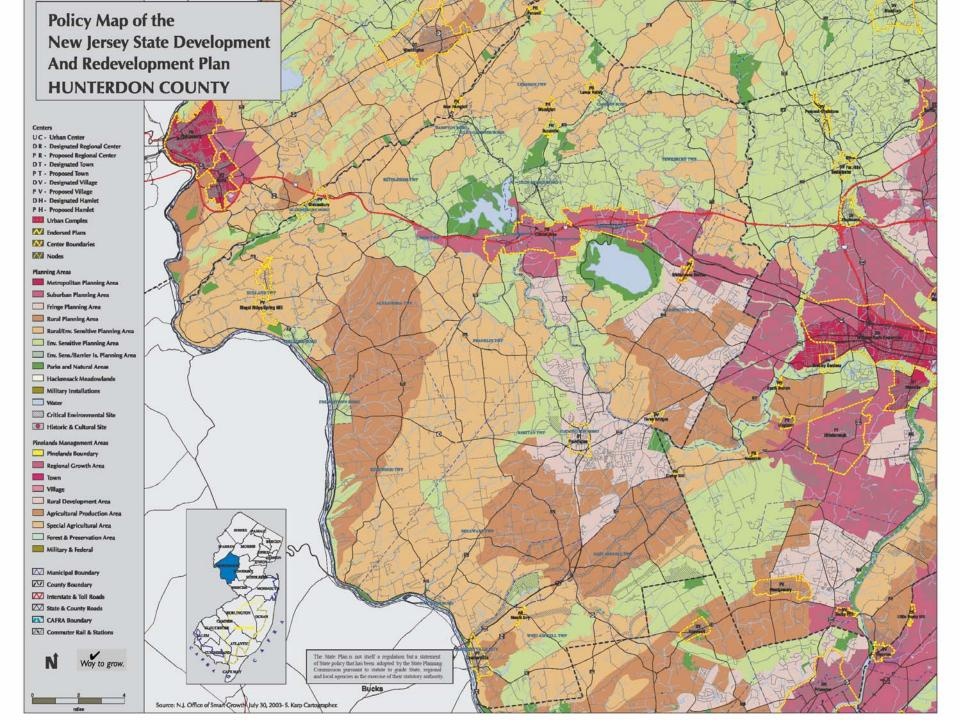
- Slow Sprawling Development
 - Traffic
 - Congestion
 - Pollution
 - Strain on Services
 - Increased Local Property Taxes
- Protect Natural Resources
- Direct Growth & Development to Appropriate Places
 - Revitalize Historic Towns & Cities
 - Compact Center-Based Development
 - Preserve Surrounding Rural Areas
- Balanced Land Use Policies
- Guide State's Investment of Resources
- Stabilize Costs & Taxes
- Protect Quality of Life

2007 State Development & Redevelopment Plan

- Currently Being Drafted By OSG
- New Format
 - Resemble Municipal Master Plan
 - More User Friendly
 - Contain Elements Related to State-wide Planning
 - Substantive Input From Relevant State Agencies
- Result of Broad Range of Input
- Designed to be Relevant for 10 Years
- Intended to Be Useful Tool for Implementation of the Policies & Goals Stated in the Plan

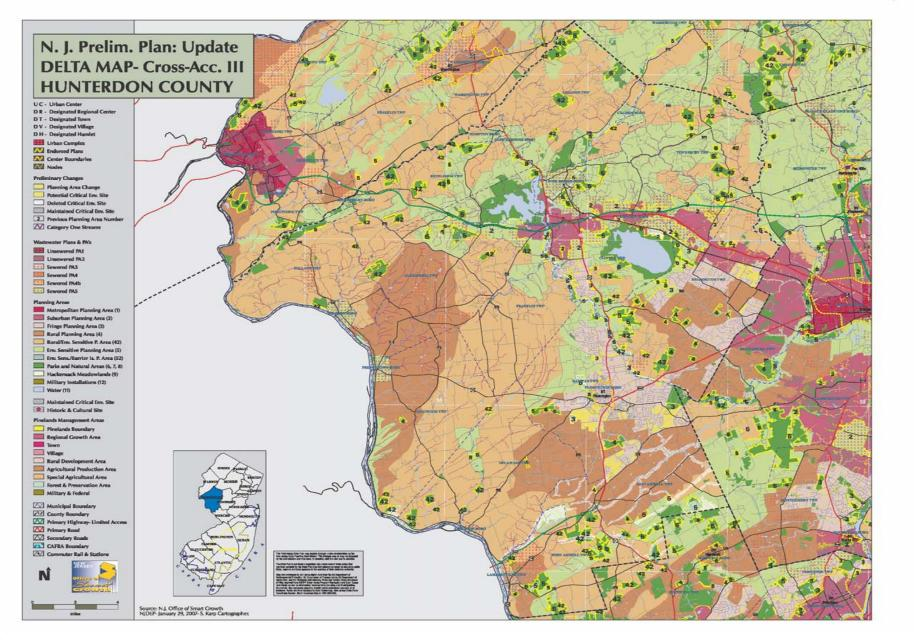
Hunterdon County Policy Issues

- COAH/Affordable Housing
- Center-Based Development/Directing Growth/Rapid Growth
- Transportation
 - Route 78/22 Corridor
 - Route 31
 - Mass Transit Opportunities (High Bridge Line Extension/Increase Service)
- Future Infrastructure
 - Water Supply
 - Sewer Capacity/Sewer Service Areas
- School Facility Use/School Costs
- Open Space Protection
- Agriculture Retention Policies
- Concern with Local Property Taxes
- Highlands



Hunterdon County Mapping Issues

- Identifying Appropriate areas for designation as Planning Area 4, 4B or 5
- Identifying Appropriate Areas for Growth
- Route 78/22 Corridor
- Identify Existing Preserved Lands
- Appropriately Locating COAH Projects



Next Steps

- Record & Incorporate Input From Counties & From Public
- Continue Process Until All 21 Counties Have Participated
- Finalize Draft of 2007 State Development and Redevelopment Plan
- Request Comment on Draft Plan
- Hold Six Public Hearings on Draft Plan
- Adopt New State Plan